


Shire of Northam Heritage, Commerce and Lifestyle

# Shire of Northam

Agenda Ordinary Council Meeting 17 October 2018





# NOTICE PAPER

# Ordinary Council Meeting

17 October 2018

President and Councillors

I inform you that an Ordinary Council meeting will be held in the Council Chambers, located at 395 Fitzgerald Street, Northam on 17 October 2018 at 5:30pm.

A Forum meeting was held in the Council Chambers on 10 October 2018 at 5:30pm to discuss the contents of this agenda.

Yours faithfully

Jason Whiteaker Chief Executive Officer





# DISCLAIMER

This agenda has yet to be dealt with by the Council. The Recommendations shown at the foot of each item have yet to be considered by the Council and are not to be interpreted as being the position of the Council. The minutes of the meeting held to discuss this agenda should be read to ascertain the decision of the Council.

In certain circumstances members of the public are not entitled to inspect material, which in the opinion of the Chief Executive Officer is confidential, and relates to a meeting or a part of a meeting that is likely to be closed to members of the public.

No responsibility whatsoever is implied or accepted by the Shire of Northam for any act, omission, statement or intimation occurring during Council or Committee meetings.

The Shire of Northam disclaims any liability for any loss whatsoever and howsoever caused arising out of reliance by any person or legal entity on any such act, omission or statement of intimation occurring during Council or Committee meetings.

Any person or legal entity who acts or fails to act in reliance upon any statement, act or omission made in a Council or Committee meeting does so at that person's or legal entity's own risk.

In particular and without derogating in any way from the broad disclaimer above, in any discussion regarding any planning application or application for a licence, any statement or intimation of approval made by any member or Officer of the Shire of Northam during the course of any meeting is not intended to be and is not taken as notice of approval from the Shire of Northam.

The Shire of Northam advises that anyone who has any application lodged with the Shire of Northam must obtain and should only rely on <u>WRITEN CONFIRMATION</u> of the outcome of the application and any conditions attaching to the decision made by the Shire of Northam in respect of the application.

The Shire of Northam advises that any plans or documents contained within this agenda may be subject to copyright law provisions (*Copyright Act 1968*, as amended) and that the express permission of the copyright owner(s) should be sought prior to their reproduction. It should be noted that copyright owners are entitled to take legal action against any persons who infringe their copyright. A reproduction of material that is protected by copyright may represent a copyright infringement.





# Contents

1.	DEC	LARATION OF OPENING	5				
2.	ATTENDANCE						
	2.1	APOLOGIES	5				
	2.2	APPROVED LEAVE OF ABSENCE	5				
3.	DISC	DISCLOSURE OF INTERESTS					
4.	ANN	OUNCEMENT BY THE PRESIDING MEMBER (WITHOUT DISCUSSION)	3				
5.	PUBL	IC QUESTION/STATEMENT TIME10	С				
	5.1	PUBLIC QUESTIONS	С				
	5.2	PUBLIC STATEMENTS	С				
6.	RESP	ONSE TO PREVIOUS PUBLIC QUESTIONS TAKEN ON NOTICE	С				
7.	REC	EIVING OF PETITIONS, PRESENTATIONS AND DEPUTATIONS10	C				
	7.1	PETITIONS	С				
	7.2	PRESENTATIONS	C				
	7.3	DEPUTATIONS10	С				
8.	APPL	ICATION FOR LEAVE OF ABSENCE10	С				
9.	CON	IFIRMATION OF MINUTES	С				
	9.1	ORDINARY COUNCIL MEETING HELD 19 SEPTEMBER 201810	С				
	9.2	NOTES FROM THE COUNCIL FORUM MEETING HELD 10 OCTOBER 201810	С				
10.		s brought forward for the convenience of those in the public Lery					
11.	REPC	DRTS OF COMMITTEE MEETINGS	2				
	11.1	ART ADVISORY COMMITTEE MEETING HELD ON 13 SEPTEMBER 2018	2				
	11.2	COMMUNITY SAFETY COMMITTEE MEETING HELD ON 17 AUGUST 2018 73	3				
	11.3	LOCAL EMERGENCY MANAGEMENT COMMITTEE MEETING HELD ON 20 SEPTEMBER 2018					
12.	OFFI	CER REPORTS	9				
	12.1	CEO'S Office	9				
		12.1.1 Communications and Social Media Policy99	9				
		12.1.2 Petition received at Council Forum Meeting held on 12 September 2018					
	12.2	ENGINEERING SERVICES	С				
		12.2.1 RFT 5 of 2018 – Reinstatement/Repairs to Flood damaged Infrastructure					
	12.3	DEVELOPMENT SERVICES	4				
		12.3.1 Request to Initiate Road Name Change Request – 'Christma Road' Grass Valley to 'Christmass Road'					



	12.3.2 Development of a Transfer Station and Tip Shop at Old Quarry Road Waste Management Facility152
	12.3.3 State Administrative Tribunal – Request for reconsideration - Development Application for Spencers Brook Quarry (Italia Stone Pty Ltd) - Lot 93 Spencers Brook Road, Muluckine
	12.3.4 Application for Development Approval for Construction of four (4) Classrooms, Oval and Associated Development – St Joseph's Secondary School
	12.3.5 Retail Trading Hours on New Year's Day
	12.4 CORPORATE SERVICES
	12.4.1 Accounts & Statements of Accounts – September 2018
	12.4.2 Financial Statement for the period ending 30 September 2018 .375
	12.4.3 Delegated Authority Reference F06
	12.4.4 Standing Orders Amendment Local Law 2018
	12.4.5 Customer Service Charter Review406
	12.5 COMMUNITY SERVICES
13.	MATTERS BEHIND CLOSED DOORS
	13.1 PROPOSED SALE OF LOT 881 YILGARN AVENUE, MALABAINE
	13.2 CHIEF EXECUTIVE OFFICER REVIEW COMMITTEE MEETING HELD 14 SEPTEMBER 2018
	13.3 CHIEF EXECUTIVE OFFICER REVIEW COMMITTEE MEETING HELD 10 OCTOBER 2018
14.	MOTIONS OF WHICH PREVIOUS NOTICE HAS BEEN GIVEN
15.	URGENT BUSINESS APPROVED BY PERSON PRESIDING OR BY DECISION
16.	DECLARATION OF CLOSURE



# 1. DECLARATION OF OPENING

- 2. ATTENDANCE
  - Council: President Deputy President Councillors

C R Antonio M P Ryan J E G Williams C L Davidson R W Tinetti S B Pollard A J Mencshelyi T M Little J Proud C P Della

Staff:

Chief Executive Officer Executive Manager Engineering Services Executive Manager Development Services Executive Manager Community Services Executive Manager Corporate Services Executive Assistant – CEO Coordinator Governance / Administration

J B Whiteaker C D Kleynhans C B Hunt R Rayson C Young A C Maxwell

C F Greenough

2.1 APOLOGIES

Nil.

# 2.2 APPROVED LEAVE OF ABSENCE

Cr J E G Williams has been granted leave of absence from 18 October to 25 November 2018 (inclusive).

# 3. DISCLOSURE OF INTERESTS

Item Name	Item	Name	Type of	Nature of Interest
	No.		Interest	
RFT 5 of 2018 <mark>-</mark>	<mark>12.2.1</mark>	<mark>Cr C R Antonio</mark>	Proximity	<mark>He is a Director of land</mark>
Reinstatement/Re				owning company for 2 of
<mark>pairs to Flood</mark>				<mark>the roads listed in the</mark>
damaged				<mark>report. Antonio Road and</mark>
Infrastructure				Southern Brook Road.
State	<mark>12.3.3</mark>	Cr C R Antonio	<b>Impartiality</b>	Directors of company who
Administrative				own land of this application
Tribunal – Request				are well known to him.
for		<mark>Cr J E G Williams</mark>	Impartiality	<mark>She is a member of</mark>
reconsideration -				Spencers Brook and



Item Name	Item No.	Name	Type of Interest	Nature of Interest
Development Application for Spencers Brook Quarry (Italia Stone Pty Ltd) - Lot 93 Spencers Brook Road, Muluckine				Clackline Progress Associations, and a regular user of Spencers Brook Road. Progress Associations lodged submissions against the proposal when first presented.
Application for Development Approval for Construction of	<mark>12.3.4</mark>	Cr C R Antonio	Impartiality Proximity	His old school, and where his children attended in the past. His residence is directly
four (4) Classrooms, Oval				opposing the development.
and Associated Development – St Joseph's Secondary School		Cr S B Pollard	Impartiality	His wife is employed by the Catholic Education Office (CEO) currently deployed to the Primary Northam Campus and some of his grandchildren attend the Primary campus.
		Cr M P Ryan	Impartiality	His two children attend the school and he was a previous board member.
		Cr T M Little	Impartiality	He has a grandchild who will attend St Jo's High School next year. Four of his other grandchildren have attended in the past.
		<mark>Cr A J Mencshelyi</mark>	Impartiality	He has grandchildren attending St Joseph's Primary School and is a Roman Catholic.
		Cr R W Tinetti	Impartiality	His grandchildren attend St Joseph's Primary and may attend their high school in the future.
		Mr C B Hunt	Impartiality	Both of his children attend the school and his wife is on the School Board and the Parents and Friends Committee.
		Mr J B Whiteaker	Impartiality	His children attend the school.
Customer Service Charter Review	<mark>12.4.5</mark>	Cr J E G Williams	Impartiality	Her daughter and daughter-in-law works for the Shire and will be covered by this Charter.



# 4. ANNOUNCEMENT BY THE PRESIDING MEMBER (WITHOUT DISCUSSION)

Visitations a	and Consultations
20/09/18	Local Emergency Management Committee Meeting
21/09/18	2018 Tidy Towns Community Awards Presentation - Kings Park
26/09/18	Living Longer Living Stronger anniversary event - Northam
26/09/18	Grass Valley Bush Fire Brigade Tour and Barbeque
28/09/18	Police Remembrance Day Ceremony
28/09/18	Grass Valley Brigade Spit Roast at Quellington Hall
01/10/18	AROC Meeting Toodyay
02/10/18	MMM Liver Radio Interview - Northam
03/10/18	Premier of Western Australia Media Event – Bakers Hill
03/10/18	Meet with WA Premier & MLA's Darren West and Laurie Graham
03/10/18	Local Government Grants Commission Meeting - Northam
04/10/18	Northam Chamber of Commerce Business After Hours
08/10/18	Northam PCYC Community Advisory Committee Meeting
10/10/18	Reconciliation Action Plan Group Meeting - Northam
11/10/18	Regional Capital Alliance WA Meeting - Perth
11/10/18	Local Health Advisory Group Meeting - Northam
12/10/18	Avon Valley Business Excellence Awards - Northam
13/10/18	Meckering Earthquake Anniversary Dinner
15/10/18	Effective Community Leadership Training - Leederville
Upcoming I	Events
18/10/18	Charles Sturt University Students Valedictorian Dinner - Jenna
20/10/18	Wundowie Iron Festival and Closing Ceremony
22/10/18	Integrated Strategic Planning. The Essentials Training Leederville
22/10/18	Northam Senior High School Year 12 graduation ceremony
23/10/18	Planning Practices- Advanced Training - Leederville
30/10/18	Infrastructure Asset Management Training - Leederville
01/11/18	Northam Chamber of Commerce Business After Hours
10/11/11	Northam RSL Anniversary Dinner
11/11/18	Northam RSL Anzac Day Services and events
15/11/18	Regional Capitals Alliance WA Meeting - Perth
20/11/18	Integrated Strategic Planning – Policy Training - Leederville



# Citizen of the Year Awards

The Shire is calling for nominations for Citizen of the year awards, which are presented every year on Australia Day. Ranging over a number of categories, these awards allow the Shire of Northam to acknowledge the great contribution made to the greater community. The nominations close on the 31<sup>st</sup> October, with included categories being, Citizen of the Year, Citizen of the Year – Youth, Citizen of the Year – Senior and a group Award for Active Citizenship.

# Extension to Retail Trading Hours

The Shire of Northam is seeking community feedback for the proposal to allow for a permanent extension of retail trading hours. This extension would allow for general retail shops within the Shire of Northam to trade on New Year's Day. Submission are due to be forwarded to the Shire of Northam by the 12<sup>th</sup> October 2018.

Strategic Matters:

### Major Projects

The Shire is currently in the process of submitting a tender for the Bushfire Centre of Excellence to be located within our boundaries, with proposed location being at Muresk Campus.

Work has started on the previously Shire approved service station project, which is located on Yilgarn Avenue / Great Eastern Highway corner. We can expect to see a large amount of work at this location over the ensuing months





# 5. PUBLIC QUESTION/STATEMENT TIME

- 5.1 PUBLIC QUESTIONS
- 5.2 PUBLIC STATEMENTS
- 6. RESPONSE TO PREVIOUS PUBLIC QUESTIONS TAKEN ON NOTICE

Nil.

- 7. RECEIVING OF PETITIONS, PRESENTATIONS AND DEPUTATIONS
  - 7.1 PETITIONS

Nil.

- 7.2 PRESENTATIONS
- Nil.
- 7.3 DEPUTATIONS NIL
- 8. APPLICATION FOR LEAVE OF ABSENCE

Nil.

- 9. CONFIRMATION OF MINUTES
  - 9.1 ORDINARY COUNCIL MEETING HELD 19 SEPTEMBER 2018

# RECOMMENDATION

That the minutes of the Ordinary Council meeting held on Wednesday, 19 September 2018 be confirmed as a true and correct record of that meeting.

# 9.2 NOTES FROM THE COUNCIL FORUM MEETING HELD 10 OCTOBER 2018

# RECOMMENDATION

That Council receive the notes from the Council Forum meeting held Wednesday, 10 October 2018



Attachment 1



Shire of Northam Heritage, Commerce and Lifestyle

# Shire of Northam

# Notes

Council Forum Meeting 10 October 2018







#### DISCLAIMER

These notes were taken at the Council Forum meeting on 10 October 2018 and are yet to be dealt with by the Council. The Recommendations shown at the foot of each item have yet to be considered by the Council and are not to be interpreted as being the position of the Council. The minutes of the meeting held to discuss this agenda should be read to ascertain the decision of the Council.

In certain circumstances members of the public are not entitled to inspect material, which in the opinion of the Chief Executive Officer is confidential, and relates to a meeting or a part of a meeting that is likely to be closed to members of the public.

No responsibility whatsoever is implied or accepted by the Shire of Northam for any act, omission, statement or intimation occurring during Council or Committee meetings.

The Shire of Northam disclaims any liability for any loss whatsoever and howsoever caused arising out of reliance by any person or legal entity on any such act, omission or statement of intimation occurring during Council or Committee meetings.

Any person or legal entity who acts or fails to act in reliance upon any statement, act or omission made in a Council or Committee meeting does so at that person's or legal entity's own risk.

In particular and without derogating in any way from the broad disclaimer above, in any discussion regarding any planning application or application for a licence, any statement or intimation of approval made by any member or Officer of the Shire of Northam during the course of any meeting is not intended to be and is not taken as notice of approval from the Shire of Northam.

The Shire of Northam advises that anyone who has any application lodged with the Shire of Northam must obtain and should only rely on <u>WRITTEN CONFIRMATION</u> of the outcome of the application and any conditions attaching to the decision made by the Shire of Northam in respect of the application.

The Shire of Northam advises that any plans or documents contained within this agenda may be subject to copyright law provisions (Copyright Act 1968, as amended) and that the express permission of the copyright owner(s) should be sought prior to their reproduction. It should be noted that copyright owners are entitled to take legal action against any persons who infringe their copyright. A reproduction of material that is protected by copyright may represent a copyright infringement.





Council Forum Meeting Notes	
10 October 2018	

#### Preface

When the Chief Executive Officer approves these Notes for distribution they are in essence "informal notes."

At the next Ordinary Meeting of Council the Notes will be received, subject to any amendments made by the Council. The "Received" Notes are then signed off by the Presiding Person.

Please refer to the Ordinary Council meeting agenda and minutes for further information and details in relation to the matters and items discussed at the Forum meeting.

#### **Unconfirmed Notes**

These notes were approved for distribution on 12 October 2018. 11

JASON WHITEAKER CHIEF EXECUTIVE OFFICER

#### Received Notes

These notes were received at an Ordinary Meeting of Council held on 17 October 2018.

Signed: .....

Note: The Presiding Member at the meeting at which the minutes were confirmed is the person who signs above.

#### Page | 3





#### Contents

1.	DECLARATION OF OPENING
2.	ATTENDANCE
	2.1 APOLOGIES
	2.2 APPROVED LEAVE OF ABSENCE
3.	DISCLOSURE OF INTERESTS
4.	ANNOUNCEMENT BY THE PRESIDING MEMBER (WITHOUT DISCUSSION)
5.	PUBLIC QUESTION/STATEMENT TIME9
	5.1 PUBLIC QUESTIONS
	5.2 PUBLIC STATEMENTS
6.	RESPONSE TO PREVIOUS PUBLIC QUESTIONS TAKEN ON NOTICE
7.	RECEIVING OF PETITIONS, PRESENTATIONS AND DEPUTATIONS
	7.1 PETITIONS
	7.2 PRESENTATIONS
	7.3 DEPUTATIONS
8.	APPLICATION FOR LEAVE OF ABSENCE
9.	CONFIRMATION OF MINUTES
	9.1 ORDINARY COUNCIL MEETING HELD 19 SEPTEMBER 2018
	9.2 NOTES FROM THE COUNCIL FORUM MEETING HELD 10 OCTOBER 201832
10.	ITEMS BROUGHT FORWARD FOR THE CONVENIENCE OF THOSE IN THE PUBLIC GALLERY
	12.1.2 Petition received at Council Forum Meeting held on 12 September 2018
	12.3.3 State Administrative Tribunal – Request for reconsideration - Development Application for Spencers Brook Quarry (Italia Stone Pty Ltd) - Lot 93 Spencers Brook Road, Muluckine
	12.3.4 Application for Development Approval for Construction of four (4) Classrooms, Oval and Associated Development – St Joseph's Secondary School
11.	REPORTS OF COMMITTEE MEETINGS
	11.1 ART ADVISORY COMMITTEE MEETING HELD ON 13 SEPTEMBER 2018
	11.2 COMMUNITY SAFETY COMMITTEE MEETING HELD ON 17 AUGUST 2018 37
	11.3 LOCAL EMERGENCY MANAGEMENT COMMITTEE MEETING HELD ON 20 SEPTEMBER 2018
12.	OFFICER REPORTS
	12.1 CEO'S Office
	12.1.1 Communications and Social Media Policy





100	ctober 2018	Shire of Nacinam
	12.2 ENGINEERING SERVICES	
	12.2.1 RFT 5 of 2018 – Reinstatement/Repairs Infrastructure	
	12.3 DEVELOPMENT SERVICES	
	12.3.1 Request to Initiate Road Name Change R Road' Grass Valley to 'Christmass Road'	
	12.3.2 Development of a Transfer Station and Tip Road Waste Management Facility	
	12.4 CORPORATE SERVICES	
	12.4.1 Accounts & Statements of Accounts – Septer	nber 201839
	12.4.2 Financial Statement for the period ending 30	September 2018 40
	12.4.3 Delegated Authority Reference F06	40
	12.4.4 Standing Orders Amendment Local Law 2018	340
	12.4.5 Customer Service Charter Review	
	12.5 COMMUNITY SERVICES	
13.	MATTERS BEHIND CLOSED DOORS	
	13.1 PROPOSED SALE OF LOT 881 YILGARN AVENUE, MAL	ABAINE41
	13.2 CHIEF EXECUTIVE OFFICER REVIEW COMMITTEE SEPTEMBER 2018	
	13.3 CHIEF EXECUTIVE OFFICER REVIEW COMMITTEE MEETII 2018	Contraction of a distribution
14.	MOTIONS OF WHICH PREVIOUS NOTICE HAS BEEN GIVEN	
15.	URGENT BUSINESS APPROVED BY PERSON PRESIDING OR B	Y DECISION
16.	DECLARATION OF CLOSURE	





A & C &

Council Forum Meeting Notes	
10 October 2018	Affile of No.(1) am

#### 1. DECLARATION OF OPENING

The Shire President, Cr C R Antonio declared the meeting open at 5:30pm.

The Shire President acknowledged that the anniversary of former Councillors Ray Head passing and recognised his contribution to the Shire of Northam.

#### 2. ATTENDANCE

Council:

President Deputy President Councillors C R Antonio M P Ryan J E G Williams R W Tinetti S B Pollard A J Mencshelyi T M Little C P Della

#### Staff:

Chief Executive Officer Executive Manager Engineering Services Executive Manager Development Services Executive Manager Community Services Executive Manager Corporate Services Executive Assistant – CEO Coordinator Governance / Administration Manager Planning Services Payroll Officer

#### Gallery:

Avon Valley Advocate Public J B Whiteaker C D Kleynhans C B Hunt R Rayson C Young A C Maxwell C F Greenough K Nieuwoudt Jodi White

Eliza Wynn Carolyn Smart Garry Orr Ulo Rumjantsev Patricia Rumjantsev Steven Lloyd Sandra Lloyd Ian Freeman-Smith Ed Freeman-Smith Bob Stockman Russel Huxham Peter Riley Michael Clark Cherry Alexander

Page | 6





**Richie Jasper Bob** Mellor Mary Mellor Gill Hugessen Brian Hugessen Gail Brown Michelle Allardyce Greg Beange Pat Lummis Maria Weibel Matt Letch Joy Daniels Brian Daniels Mathew Pavlinovich Sharron Williams Dee O'Driscol Pauline Jodrell Leonie Whisson Narelle Saulys Heather Meiklem **Tinus Nagel** Pam Catalano Steve Thompson Sylvia Barrand Douglas Barrand Nick Tighe Anne Letch Shannon Wilding Blair Wilding Sue Tighe Brent Teale Dawn Teale Ann Lance Michael Letch

2.1 APOLOGIES Councillors

C L Davidson J Proud

#### 2.2 APPROVED LEAVE OF ABSENCE

Cr J E G Williams has been granted leave of absence from 18 October to 25 November 2018 (inclusive).

The Coordinator Governance / Administration departed the Council Chambers at 5:36pm and returned at 5:37pm.







### 3. DISCLOSURE OF INTERESTS

Item Name	ltem No.	Name	Type of Interest	Nature of Interest	
RFT 5 of 2018 – Reinstatement/Re pairs to Flood damaged Infrastructure	12.2.1	Cr C R Antonio	Proximity	He is a Director of land owning company for 2 of the roads listed in the report. Antonio Road and Southern Brook Road.	
State Administrative Tribunal – Request	12.3.3	Cr C R Antonio	Impartiality	Directors of company who own land of this application are well known to him.	
for reconsideration = Development Application for Spencers Brook Quarry (Italia Stone Pty Ltd) - Lot 93 Spencers Brook Road, Muluckine		Cr J E G Williams	Impartiality	She is a member of Spencers Brook and Clackline Progress Associations, and a regular user of Spencers Brook Road, Progress Associations lodged submissions against the proposal when first presented.	
Application for Development Approval for	t for of (4) Oval iated t – St	Cr C R Antonio	Impartiality	His old school, and where his children attended in the past.	
		Cr C P Della	Proximity	His residence is directly opposing the development.	
and Associated Development – St Joseph's Secondary School		nent – St	Cr S B Pollard	Impartiality	His wife is employed by the Catholic Education Office (CEO) currently deployed to the Primary Northam Campus and some of his grandchildren attend the Primary campus.
		Cr M P Ryan	Impartiality	His two children attend the school and he was a previous board member.	
		CrTM Little	Impartiality	He has a grandchild who will attend St Jo's High School next year. Four of his other grandchildren have attended in the past.	
		Cr A J Mencshelyi	Impartiality	He has grandchildren attending St Joseph's Primary School and is a Roman Catholic.	
		Cr R W Tinetti	Impartiality	His grandchildren attend St Joseph's Primary and may attend their high school in the future.	
		Mr C B Hunt	Impartiality	Both of his children attend the school and his wife is on the School Board and the	





Silis at a

Council Forum Meeting Notes 10 October 2018

ltem Name	Item No.	Name Type Interest		Nature of Interest
				Parents and Friends Committee.
		Mr J B Whiteaker	Impartiality	His children attend the school.
Customer Service Charter Review	12.4.5	Cr J E G Williams	Impartiality	Her daughter and daughter-in-law works for the Shire and will be covered by this Charter.

#### 4. ANNOUNCEMENT BY THE PRESIDING MEMBER (WITHOUT DISCUSSION)

There were no questions or clarifications in relation to this item.

#### 5. PUBLIC QUESTION/STATEMENT TIME

#### 5.1 PUBLIC QUESTIONS

Name:	Cherry Alexander, Mokine.
-------	---------------------------

- Question 1: How can Council justify the rate increase when properties are decreasing in value? Reference was made to the correspondence sent by the Chief Executive Officer outlining that some had decreased however was not aware of anyone's that had decreased.
- Response 1: The Chief Executive Officer advised that rates are based on a rate in the dollar established by Council and the Valuation of land is undertaken by the Valuer General (not Council). The valuation of land is reviewed by the Valuer General's Officer every 4 years for GRV and every 12 months for UV rated properties. It is the valuations which would potentially pick up and land value movements.
- Name: Michelle Allardyce, Northam
- Question 1: What are the heights and dimensions of the building and wall along Duke Street?
- **Response 1:** The Chief Executive Officer advised that this will be confirmed prior to the Ordinary Council Meeting.

The height of the perimeter wall is 3m and the classroom has a roof ridge height of 6.6m (roof cap is 6.65m). Officers have included an additional Attachment 7 with the report

Page | 9



Council Forum Me 10 October 2018	eeting Notes
	to clearly outline the classroom height based on the scale provided on the publicly advertised plans. Officers have assessed the height as part of their technical assessmen of these structures which are in accordance with Loco Planning Scheme No. 6 (up to 9m height permitted for pitched roofs).
Question 2:	What is the impact if this comes to form, is there an precedent and why would they not use relocatable buildings as the proposal could be limiting their ability.
Response 2:	The Chief Executive Officer advised that this does not se a precedent as Council is only considering the application before them. If there are longer term plans (they are looking at 25-30 years) this cannot be considered of assessed and therefore the advice to the proponent wo to not include these elements as part of the application they are currently not being seriously entertained.
	In relation to the risk and limiting their ability for futur developments, this is for the proponents to consider as the risk and it is not within the realm of Council.
Name:	Sandra Lloyd, Northam
Question 1:	It has been raised that consultation is an issue, why is th not part of the process?
Response 1:	The Chief Executive Officer advised that Counc undertakes statutory consultation which is in accordance with legislation and Councils policy, this details the specifi- requirements and timeframes for consultation. Officer strongly encourage proponents to consult with the neighbours however this is not compulsory or enforceable
	In this particular case (as detailed under the Stakeholde Engagement/Consultation section staff have complied with the direction given by Council. It is clear in this case that the proponent did not undertake any consultation with the adjoining neighbours prior to formally submitting the plans to Council. As indicated above this is no something that Council can require prior to the application be lodged within the current statutor framework.
'age   10	





- Question 2: I understanding that Gordon Street is a Heritage Precinct (HP), I question why the 1.5m recommended street element is providing the car park at the rear of the Town Hall with more amenity than is offered to the residents of Duke Street. The fence on Gordon Street is offered a 1.5m set back, the double class room beige concrete wall has a 1.2m recommended set back. So a see thought fence gets a bigger set back than a concrete wall to make it more appealing. I don't imagine that the HP was designed to strip residents in the non-HP areas of their amenity. Why does a fence opposite a carpark get a better set back than a building? The setback of the wall of 1.2m provides minimal landscaping which was requested by the residents of Duke Street. The residents consider that it is reasonable to expect that landscaping on the school site on Wellington Street is far more reasonable set back about 3m. Why is the Woolworths wall on Wellington Street offered better amenity than is recommended by Planning to the residents of Duke Street?
- **Response 2:** The Chief Executive Officer advised that Officers have attempted to protect the elements of Gordon Street. Officers have assessed the application against the policy and determined that this does meet some requirements. It was advised that a detailed response would be provided.

It would be technically incorrect to refer to the requirement for a 1.5m wide vegetation strip along the proposed oval on Gordon Street (refer Condition #5 in the Officer's Recommendation) as a "setback" for the following reasons:

- The proposed retaining wall on Gordon Street will still be constructed on the legal boundary, albeit at an initial lower height;
- The rationale behind the request for a 1.5m wide vegetation strip on Gordon Street is to ameliorate / reduce the bulk and scale of a potentially 'dead wall' (i.e. wall without openings and without articulation) so close to the public realm;
- To provide larger and more mature vegetation species, a garden bed of 1.5m is provided as it allows for a larger variety of species between shrubs/small rooted trees and bushes. Officers note that the elevation means there would otherwise be







the loss of larger forms of vegetation on Gordon Street if a smaller separation is provided.

With regard to the issue of setbacks of other buildings on the property to other streets this application is being assessed with respect to the setback on Duke Street. In staffs opinion the wall proposed to be setback 1.2m is appropriate given its overall length in comparison to the length of the property, the, proposed landscaping and the existing development on either side.

The streetscape of Duke Street contains the Northam Fire Station building which provides a nil setback on Duke Street opposite the proposed development. This is also outlined within the report under Attachment 4, 4.31.2 (Amenity of Non-Residential Development / LPS No.6).

- Question 3: Planning recommend that the verge be landscaped, paid for, established and maintained by the Shire. The residents ask for a reasonable set back and vegetation and planning's solution was to impose the establishment and ongoing costs to the Shire. Why isn't the school being asked to set back, landscape, providing and covering the costs so as to not strip residents of their amenity?
- **Response 3:** The Chief Executive Officer advised that this is what has been recommended however Council can request that the applicant landscape the area. It was advised that a detailed response would be provided.

The proposed condition(8) require a landscaping plan to be submitted, which in this instance can include land both within the application area and within the road verge. In addition there is a condition (proposed 13) that requires ongoing maintenance of that landscaping area. The landscaping has been shown in the amended plans submitted.

With respect to the setback issue staff have detailed their reasoning for supporting the modified plans within the schedule of submissions contained within the agenda.

In essence Planning staff consider that the scale, nature, design (including front setback), general appearance and the impact of the use (school classrooms) is compatible





October 2018	SFILTes of NGCDrd Serings connects to (2044
	and complies with the objectives of the local scheme reserve and general purposes and aims of the Scheme.
Name:	Peter Riley, Bakers Hill.
Question 1:	His property backs onto Crown Land, trees from the reserve fell on his fence and it took 3 weeks for the Shire to undertake remedial works. A second occurrence resulted in tree being cut up and thrown over the fence onto the reserve which is now causing a fire hazard.
	Why on the first occasion did it take over three weeks for your maintenance crew to attend to removing the branches and foliage?
Response 1:	The Chief Executive Office advised that he is unsure of the details for this request and would need to investigate this
Question 2:	Why on the second occasion did your maintenance crew not totally remove the branches and foliage, They created a fire hazard by illegally dumping the branch and foliage over the fence onto the Crown land? If I was to do the same and dump branches and foliage illegally onto someone's land I would expect to be prosecuted.
Response 2:	In relation to the turnaround times, there are a number of issues that would impact this and Officers will make a assessment based on priorities, available resources etc.
Question 3:	I am required by law to provide a three meter fire brea around my property during the restricted fire season. If the is good enough for me then why does this not also appl to crown land where the fire risk is almost certainly mor- likely to occur because of the higher density of tre- population and where no burning has taken place is excess of 25 years.
Response 3:	The Chief Executive Officer advised that the Shire enacting legislation adopted by the State Governmen and cannot answer the question with respect to wh reserves do not require a firebreak.
and can con	uncil Forum meeting Officers have investigated the matte firm that the first request was a 3 week turnaround. This be acceptable given priorities and accessibility issues. Th



**Council Forum Meeting Notes** 10 October 2018 second request was a same day turnaround. Attached is correspondence from Mr Riley thanking us for being so prompt. The matter relating to the dumping of trees over the fence is still being investigated, however in thanking Council for 'finally' resolving the matter after 3 weeks and congratulating Council for the prompt action, the issue of the tree dumping was not raised, if it was it would have been able to be dealt with at the time. From: @iinet.net.au Sent: Tuesday, 12 June 2018 11:59 AM To: Marlene Plews Subject: 178547 - Thank You From Peter Rile To: Engineering Depot CC: Shire of Northam C.E.O. During Sundays heavy winds; a large branch from a tree growing growing on crown land dropped into my property, falling on two fences and completely blocking the firebreak Early Monday morning I called your office and requested for assistance to remove it. Within 1.25 hours of making this call two of your staff were on site and clearing up the branch. I would like to thank you for the prompt service. Your staff were very polite and worked well to clear away this problem for us. IWe were very surprised by the prompt attention. There was a similar problem a few months past and on that occasion. Your staff took over four weeks before they attended to the problem. I am not sure what has changed, but it is a change for the better. Keep it up. Perhaps this is the right time to mention that other trees on on the crown side of the boundary fence also overhang our property and we are sure that we will have similar problems again in the future if these are not attended to. Adain thanks for the prompt service Kindest Regards. Peter Riley Name: Brian Hugessen, Mokine. Question 1: Can Officers remind the meeting of the amount of bond that is required for this project? Is this bond associated only with remediation of the quarry or can it be applied to repair Spencers Brook Road if additional damage is incurred? Response 1: Should the application be approved there are two bonds required: 1. Rehabilitation bond (\$75,000) 2. Road Maintenance Bond (Initially \$42,857) and a \$0.50 per ton/annum contribution to road maintenance thereafter Question 2: Is the Shire aware that the recent upgrade to the road at the eastern end of Spencers Brook left the rail crossing Page | 14



uncil Forum Me October 2018	Sill(re at Notification Sill(re at Notification)
	section too narrow and that cars have been forced wide by heavy vehicles and have bent their rims when hitting the rail tracks?
Response 2:	The works completed near the railway crossing were in accordance with a design that was subject to a road safety audit in 2016. This was a pre-requisite to these work proceeding. The width of the rail crossing was no identified as a safety concern.
Question 3:	Has the Shire considered the risks on the bridge over the Avon River at Spencers Brook should a cyclist, a car and a heavy vehicle be on the bridge at the same time? If thi narrow bridge is deemed unsafe for this probability, wha will the cost be to upgrade the bridge and who will be the cost?
Response 3:	As Spencer Brook Road is already an approved RAV Route the risk has not been considered in context of thi application, as it was already considered when the road was assessed to be a RAV Route. The cost to upgrade the bridge is unknown.
Name:	Greg Beange, Spencers Brook.
Question 1:	The proponent's response to the construction of a road across the property to Northam / York Rd is based on a dual carriageway. Their consultant's report states that there would be only one truck in and out per hour. The requirement would therefore be only for a single carriage way with possibly one or two pull over bays. In light of this has the Shire asked the proponent to reassess its costing and viability for the internal road?
Response 1:	Yes - this query has been forwarded to the proponent fo a response.
	Since the Council Forum meeting the following advice ha been received:
	In relation to question 1, Italia advise the estimated cos would be around \$1.75 million. Most of the costs are in the western section to address engineering challenges and multiple crossings. A similar level of work is required for both a single carriageway, with pull over bays, compared to c



ctober 2018	SWUM DI NGCIDAR Geringen unterne skiskater
	dual carriageway. Due to the slopes, portions of the road would need to be sealed.
Question 2:	Italia Stone's proposal to restrict their trucks to 50km/hou on the approaches to Trimmer Road intersection does no reduce the accident risk at this location. Has the Shire considered the significant risk in trucks travelling a 50km/hour mixed with other vehicles travelling a 100km/hour with cyclists on the road where there is very limited visibility (double white lines and tight bends on the road)?
Response 2:	The vicinity of Trimmer Road Intersection and the winding bends have "80km" advisory signs posted. Provided road users drive to conditions there is not considered to be a significant risk.
Name:	Pat Lummis, Spencers Brook.
Question 1:	Can the Shire confirm that the Advance Traffic Management study that identifies the number of heavy vehicles using the Spencers Brook Road was undertaken a the time the Avon Bridge in Northam was closed for repairs? This would skew the study and affect the percentage increase that will be seen if the proponents are allowed to use the road?
Response 1:	The ATM study references traffic counts undertaken in May 2018, August-September 2017 and November-Decembe 2016.
	The Avon Bridge was closed from approximately December 2016 to August 2017 so this could have affected the traffic data, depending on the actual dates of the traffic counts.
Question 2:	Has the proponents data indicating it is not possible to pur a road from the quarry that will link up to Yilgarn Avenue as per the Shire proposal in June been assessed by the Shire engineers or an independent civil engineer?
Response 2:	Council staff have reviewed the submission from the applicant and has not been assessed by an independen engineer.



october 2018	Silie of Northon Generations and Aler
Question 3:	Can the risk related to moving product across the propert be reduced by running the trailers as semis rather than B doubles and forming up to B-double arrangements at the assembly areas at the top of Yilgarn Ave?
Response 3:	The use of smaller vehicles would potentially reduce the amount of upgrading required within the landowner property.
Name:	Michael Letch, Clackline.
Question 1:	We understand the proponent is proposing speed lim restrictions on Spencers Brook Road. Are these just for the heavy vehicles they propose to use it, will all traffic have to abide by these new speed limits? If it is just heavy vehicles who will police this? What risk is created if the truck an using differentiated speed restrictions if lighter vehicles attempt to overtake?
Response 1:	The applicant has proposed this for their heavy vehicle only. If agreed to then it would form part of their plannin approval and be part of a planning compliance matter.
	If lighter vehicle attempts to overtake a truck traveling on a reduced speed, any perceived risk will be reduced of the vehicle is using a lesser length of road to overtake.
	It is understood that GPS's will be fixed to the trucks which will be able to track the vehicle speed, this data can be requested by the Shire to monitor compliance with the planning conditions.
Question 2:	As Spencers Brook Road is a restricted RAV3 road, who criterion does the Shire use to assess applications for RAV permits to use the road?
Response 2:	The guidelines applied by both the Shire and Main Road is the Heavy Vehicle Services – Standard Route Assessmen Guidelines, it includes issues such as: • Traffic data • Structures • Overhead Clearances • Rural Road Widths • Urban and Town site Road Widths • Provision for overtaking



ncil Forum Me October 2018	SHILE BE NGUINAN
	<ul> <li>Steep Ascending Grades</li> <li>Turning at Intersections</li> <li>Railway Level Crossings</li> <li>Off-road parking</li> <li>Other road users</li> <li>Slowing and Stopping</li> <li>Noise</li> <li>Vibration</li> <li>Dust and Dirt</li> <li>Community Consultation</li> <li>Alternate Transport Modes</li> </ul> A full list can be found on the Main Roads Website via the following link: <ul> <li>https://www.mainroads.wa.gov.au/Documents/Standard</li> <li>%20Restricted%20Access%20Vehicle%20(RAV)%20Route%</li> <li>20Assessment%20Guidelines%20-</li> <li>%20As%20at%20September%202018.RCN-</li> <li>D18%5E23803147.PDF</li> </ul>
Name:	Ann Lance, Mokine.
Question 1:	Whose responsibility is it if there is an accident at the Trimmer and Spencers Brook Road intersection?
Response 1:	The Chief Executive Officer advised that there are a range of factors that could be present such as speeding, using the road appropriately etc. and is therefore unable to give a definitive answer.
	The road is currently approved as a RAV 3 and subject to assessments to allow for this to be used for this purpose and as such accidents could occur now as a result of truck movements on the road.
Name:	Anne Letch, Clackline.
Question 1:	The Shire has a responsibility for good governance for the Shire ratepayers. Given Spencers Brook Road is vested in the Shire and that the proponents are requesting the use of this asset for the transportation of their product, has a risk versus reward study been undertaken by the Shire to determine the benefits that will be accrued to the ratepayers, risks to the safety of the users and cost to
e   18	



ctober 2018	Stilles of Nothed Generation and Sector
	maintain or improve the quality of the road given the size of the vehicles, and the current poor state of the road ir many places?
Response 1:	A specific 'risk versus reward study' has not been undertaken. Council is required to determine the planning application in accordance with the requirements of the Planning and Development Act, Local Planning Scheme and policies. The matters to which Council assesses the application against are listed within the Council report in June 2018 (refer to attachment 9 from that meeting).
Question 2:	There is a significant amount of recent road survey work or Spencers Brook Road. Is this an assessment of the work tha will be required to maintain the road at a future date? so, when is that work scheduled and is it in the current of previous budgets?
Response 2:	Past, current and future works are part of normal programming, which is unrelated to the curren application. These works have been programmed ir accordance with the Main Roads 2030 strategy utilising Council, Regional Road Group, or Blackspot Funding.
Name:	Brian Daniels, Bakers Hill.
Question 1:	Can some witches hats/bollard/fencing be placed around a 1-2m trench on Greengage Court as this i believed to be a hazard?
Response 1:	The Chief Executive Officer advised that these works form part of the WANDRA funding and therefore significan remedial work is unable to commence. The matter will be investigated and if determined that it is a hazard/risk some appropriate action will be taken.
	Since the Council Forum Meeting, Customer Service. Request: ICS81915 has been raised to trigger this matte being investigated.
Name:	Mathew Pavlinovich, El Caballo.
Question 1:	The Officer's report references the Strategic Community Corporate Business Plan and uses the word 'transparent'



uncil Forum Me October 2018	SWITE STATES
	Why are all prices for the tenderers in agenda item 12.2 not listed if the Shire of Northam is 'transparent'? Comme was made in relation to complaints why staff had withhe these from the Council. It was further questioned wheth the Councillors would be willing to meet with concerner residents.
Response 1:	The Chief Executive Officer strongly refuted the allegation that staff were or would withholding anything from Council.
	The Chief Executive Officer advised that, in relation tenders, in some circumstance's information is of commercial nature and therefore information is require to be withheld from the public.
	The Shire President advised that he and the Depu President are happy to meet with residents howev cannot speak for other Councillors and requested an invi be provided.
	Note: The advice from Councils procurement speciali (WALGA) is that it is recommended to withhold th information from general public.
Name:	Cherry Alexander, Mokine.
Question 1:	Are the Councillors here to represent th community/residents?
Response 1:	The Shire President advised that they are with the electio being held every two years.
Questions prov	vided with notice:
Name:	Eddy Saulys, Northam
Question 1:	The Shire of Northam approved the development, the cause of immense harm and damage!
Response 1:	It is the understanding of staff that the issue of concern alleged damage to the property as a result development.





October 2018	SELLE DI NGCID Seringe comme sinchi
Question 2:	The Shire of Northam is responsible to find a way to de with how to have the damage made good!
Response 2:	The Shire of Northam has no statutory power to interver in this matter. The Chief Executive Officer has bee attempting to assist the complainant resolve the matt with the developer. This has included various discussio with the developer encouraging them to resolve the matter.
Question 3:	My daughter and I met with Northam Shire CEO in his offic on two occasions only, the first over a year ago seekir help and assistance in these matters. As for this curre proposal by the CEO and I quote: "The best advice I co provide is to lodge your concerns the Department Commerce" was never raised or ever suggested or eve put to my daughter and myself previously.
Response 3:	The initial meeting held with the Chief Executive Offic (CEO) in July 2017 was to raise a number of concerns with the yet to be completed shopping centre. These issue were the impact of lights from vehicles (at the time the was a wire fence), light spill from the shopping centre itse noise and an unresolved matter relating to fencing. The advice provided at the time was to hold off until the development was complete in relation to the light ar noise (as there was no evidence that these would be issue as the development was incomplete and not y operational). The understanding of the CEO is that the matter relating to the dividing fence was subsequent resolved.
	The next meeting with the CEO occurred some 10 mont later, at which the advice provided was that the noise ar light were not considered issues, whilst the fence matt had been resolved. However there was now damage the property which the owner was trying to resolve with the proponent. The Chief Executive Officer offered to try ar assist by talking with the proponent, indicating that he had found them to be reasonable to deal with in the past. If understood that various meetings and discussio occurred between the parties, however the matters we unable to be resolved. The owner was trying to secure copy of the dilapidation report which was not beir provided by the proponent – this was provided to the owner by Council. After some time the owner provided
ge   21	



šfi(fe bel No.c)ho.α Verbage onenessisk(βλαιο
more correspondence outlining concerns, at which time i was apparent that the matter was unlikely to be resolved amicably and hence the advice was provided to contac the Department of Commerce (Building Commission) a the appropriate authority for resolving the concerns.
So this now begs the question; why suddenly, NOW? (Ove one year later) does the CEO jump in and consider thi "The best advice I can provide" becomes the best way fo us to go?
As outlined in the previous response, this is simply because it is apparent that the situation cannot be progressed between the two parties and as such a formal complain and statutory authority intervention may be the only way of resolving – this statutory authority is not the Shire o Northam.
We are totally bemused and are left floundering and as the question? Do people struggle with reading or are the simply unable to comprehend the content within my letter?
Best attempts have been made to respond to the questions being asked.
Provide a written explanation to how the Northam Shire a the Responsible Authority believes it has protected and safe guarded my daughter's rights, interests and property so she was and/ or has in no way been disadvantaged o adversely affected by the decisions made by "JDAP" ir relation to approval of this development?
The Shire of Northam assessed (via officer report) this proposal for development within the statutory planning framework, as is required. The officer report was there assessed by an independent JDAP, made up of two elected members and three State Government appointed professional members. The issues being now raised are in regard to the alleged damage to property, which is not of planning matter, the Shire of Northam has no statutory authority to intervene in this matter. The Shire of Northam Chief Executive Officer has been attempting to assist the owner in reaching an amicable outcome with the



advice has been provided in relation to how the owner can progress their issues.

#### 5.2 PUBLIC STATEMENTS

Name: Greg Beange, Spencers Brook.

Agenda 12.3.3 - State Administrative Tribunal – Request for reconsideration - Development Application for Spencers Brook Quarry (Italia Stone Pty Ltd) - Lot 93 Spencers Brook Road, Muluckine.

**Statement:** Please don't be overawed by a consultant's report supporting the proponent and paid for by the proponent.

It would be extremely rare for a consultant not to provide a report that didn't support the position of the company that engaged them.

I am sure that with sufficient resources the community or indeed the Shire could engage an alternative consultant to provide a report that doesn't support Italia Stone's position on the alternative route through the property to the Northam York Rd.

Based on the information in the agenda there has been no independent engineering assessment of the viability and cost of that route.

This is a fundamental flaw in the assessment process.

Even from a non- engineering perspective, the report provided by Italia Stone contains incorrect or misleading information.

Within the report it refers to having to build a dual carriageway road for RAV3 vehicles. With only one truck in and one out per hour there is no need for a dual carriageway road. Nor is there a need for it to be RAV 3 standard. Italia Stone could operate semi-trailers to the heavy haulage area at the top of Yilgarn Ave and from there operate road trains if it so desired.

On page 149 of the agenda (page 11 of the consultant's report) it states that Spencers Brook Rd has a bitumen seal, generally a width of 7.7 metres.





October 2018	ští (re bi Noriho Veltage Tamana stál ble
	There are in fact numerous places where the seal is only 5 metres wide (in other words a lane width of 2.7metres) wi very limited shoulder width. This limited width is often on tigl bends.
	On that page it also quotes the May 2018 traffic count. A raised at earlier meetings these figures are not an accurat indication of normal traffic numbers. In May 2018 the numb- of heavy vehicles was still elevated above normal levels du to trucks continuing to use Spencers Brook Rd when the should have gone over the Newcastle St Bridge after it wa re-opened.
	On page 150 of the agenda the report states that the quar has operated for decades implying that for Italia Stone truc to use Spencers Brook Rd would be maintaining the state quo.
	This is clearly incorrect. The quarry may have existed for decades but has rarely operated. It has not operated for nearly a decade and apart from one period of about a year has had no significant operations for 25 years.
	I urge Councillors not to be swayed by the contents of the consultant's report provided by the proponent and to see an independent assessment by a competent authority.
Name:	Brian Daniels, Northam & Districts Community Voice.
Agenda Item:	12.1.2 - Petition received at Council Forum Meeting held c 12 September 2018.
Statement:	We are taking this opportunity to respond to the commen made by the CEO and published in the Shire of Northam website and listed in the Agenda for the Ordinary Counc meeting scheduled for the 17th October 2018.
	We would like to thank the CEO of the Shire of Northam for responding to the petition that was presented to the President and the CEO of the Northam Shire Council on the 12th September 2018.
	The comments made by the CEO are comprehensive but should be pointed out that in some instances they a
ie   24	





incorrect or have been wrongly interpreted. For instance on page 67 of the Agenda under the heading Considerations and Sub-Heading Governance and Leadership.

The statements made in this section are most impressive and are to be desired in any Business Plan. However, what is written on paper is a long way from what is practiced out in the field. I would like to draw to your attention in particular to Outcomes 6.2 and 6.3. It is in our opinion that the Shire Council is not transparent in making decisions affecting the community. Experience of past dealings with the council has shown that in most cases the council and their operating staff are reluctant to discuss their decisions with the residents.

It is noted that the council operates for guidance under the Local Government Act 1995. It is well known that this act is outdated and the Premier of Western Australia and the Minister for Local Government are actively trying to have this act reviewed and where appropriate changed, whether that will ever happen in my lifetime we can only hope. However it is current at this time so we have to live with it.

In the CEO's comments he mentions on page 69 that the petition is intimating that the rating methodology be adjusted back to Rural/Residential properties being rated on their unimproved value. This is not what was intended or implied, the Petition asked that the rates be reviewed and not adjusted back to UV, although, on reflection, this would be most acceptable.

It is mentioned in the Petition that residents living in the outlying districts of the Northam Shire receive little or no benefit from the increase in rates. This is more than apparent in the poor state of the roads and the many drainage problems that have been well documented in the past and are still ongoing. The comments by the CEO state that this Notion is Not Supported. This is not the case as the problems have been brought to the attention of the council over the past years with little action being taken. So how can the Notion Not be supported.

It is the comments on page 71 of the agenda that is causing concern. The council has intimated that the council through their annual budget are spending a considerable amount of funds in the Bakers Hill and Wundowie areas, according to the figures in the CEO's comments this amounts to a total of







\$ 2,161,392 by the way this figure is incorrect as the total should be \$ 3,641,992 of which \$ 2,007,000 is grants from Wandera and DFES. This raises the question that if the council cannot add up a simple list of figures just how accurate are the budgets and accounts.

It is also worth mentioning that while those that live in the outlying districts of the shire are suffering from poor drainage and dangerous roads and who are being constantly told that there is insufficient funds to carry out repairs

The council in their wisdom are calling for tenders to resurface the Northam hockey pitch with Astro turf at an estimated cost of around \$ 1 million. This is hardly good management of funds to be spent on Astro Turf when there are more important problems needing attention.

In general it is felt that the CEO's comments have not fully addressed the problems experienced by the community in the outlying districts of the Shire and in some instances within the town of Northam.

It is not the role of the residents to instruct the Council and the CEO on how to run the council business, that is the role of the elected councillors and the CEO but the residents have the right to provide feedback on how council decisions affect the community and in doing so we deserve the respect of those elected to serve the interests of the community. This can only be achieved by interactive dialogue and understanding.

In general the petition was drawing to the attention of the Shire of Northam councillors and the CEO to action the lack of services to all of the town sites outside of Northam town. These ratepayers are suffering from damage to their properties caused by the Shire in not supplying correct drainage. In addition the roads in Bakers Hill and the surrounding districts are in a deplorable state of repair and in many cases are dangerous. Photos of the key areas were included in the Petition.

It is the opinion of the residents that the Shire of Northam has not acted in the interests of the community by failing to employ the services of specialised engineering companies to provide correct design parameters for storm water drainage. In addition the Shire of Northam has failed the





Council Forum Meeting Notes 10 October 2018



community by refusing to accept any liability for the damages caused from its poor decisions to install storm water drainage without consultation with a reputable certified specialist company which in turn has caused the storm water drainage to fail repeatedly and subsequently to be repaired at a further cost to the rate payers.

Community meetings have been held over the past years which have only resulted in false promises being made with no action being taken to address the complaints raised at these meetings.

Whilst it is acknowledged that the shift from UV to GRV was largely the result of the actions and decisions of the previous CEO and those councillors sitting at that time, it remains a fact that the present councillors and CEO have made no genuine attempt to conduct proper public consultation with ordinary rate payers to determine what they wanted and thought was to be in their best interest. The Shire of Northam councillors and its CEO acted arbitrarily in making the decision to switch to GRV and the decision is proving overly burdensome and costly for many ratepayers whose position and best interest were not put forward nor considered by their councillors during the decision making progress or at any time since. This failure is in stark contravention of the obligations of these public officials and these failures have torn heavily at the fabric of social trust between residents and the Shire of Northam.

As the spokesperson for our group we find that the comments made by the CEO in relation to the petition are unfounded and not acceptable. The comments have not fully addressed the petition and have glossed over the real meaning of the document and hiding behind legal references i.e. NOT TRANSPARENT.

Lastly, Councillors should review the workings of the Shire Council forthwith and to be more transparent in their dealings with the residents of the Shire.

The management of available funds should be reviewed and allocation of these funds should be made to benefit the whole of the Shire rather than the collective few.

The residents of this Shire are not asking for special treatment we just want a Fair Go.



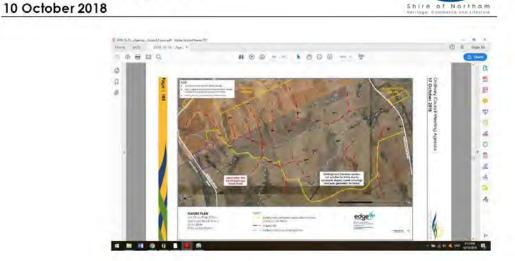


**Council Forum Meeting Notes** 10 October 2018 Name: Brian Hugessen, Mokine. Agenda 12.3.3 - State Administrative Tribunal - Request for reconsideration - Development Application for Spencers Item: Brook Quarry (Italia Stone Pty Ltd) - Lot 93 Spencers Brook Road, Muluckine. Statement: On page 119 of the agenda, the applicant refers to Option 2 - the haulage route that Council approved for this proposed quarry. The difficulty of steep slopes, creek crossings and inadequate width along the 11 km length is highlighted along with an estimate of \$ 2.5 million to make it safe for a RAV3 vehicle. I would like to point out that the property has recently undergone substantial works to establish a large poultry operation with associated road infrastructure that Council, the applicant and the landholder are obviously aware of. This aerial photograph, taken late last month, shows that rather than the applicant having to construct 11 km. of new expensive road, excellent access exists to within 700 m of the quarry. Option 2 Existing Re Attachment 9 on Page 189 shows the existing track, watercourses and an overlay of 2 m contours. Anyone who has worked in the spatial industry as I have knows that showing such dense contours over such a large scale map greatly exaggerates the steepness of the terrain and it certainly does in this map. Page | 28



**Council Forum Meeting Notes** 





Attachment 10 on Page 191 shows the cross-section AA in a STRAIGHT LINE between the proposed quarry and Northam-York Road. This is very disingenuous as the correct cross section required to assess this route is a cross section along the length of the existing track shown on Page 189 and a cross-section of the land from the quarry to this track.



The photographs provided in Attachment 11 make it clear to me that rather than "Being the equivalent of building the Sydney Harbour Bridge", Option 2 - as passed by Council will be relatively easy and cost effective to construct for haulage from this proposed quarry.

Thank you for your consideration.

Name: Michelle Allardyce, Northam.

Page | 29



october 2018	Sfille al NG(Ind) Verbuge common a bi(state
Agenda Item:	12.3.4 - Application for Development Approval for Construction of four (4) Classrooms, Oval and Associate Development – St Joseph's Secondary School.
Basis of Statement:	<ul> <li>Outlined that she was disappointed with the process however understand obligations and ramifications.</li> <li>Outlined importance of public consultation, raised the the proposal was planned for 2 years and no consultation was undertaken. Reference was made to the Village Square Shopping Centre and how smooth the development was as there was adequate consultation.</li> </ul>
Name:	Steve Thompson on behalf of Italia Stone.
Agenda Item:	12.3.3 - State Administrative Tribunal – Request for reconsideration - Development Application for Spencer Brook Quarry (Italia Stone Pty Ltd) - Lot 93 Spencers Broo Road, Muluckine.
	<ul> <li>Raised that the decision made needs to meet legal tests</li> <li>Large parts of the private road through the property armissing and not up to RAV3 standard.</li> <li>There is a RAV3 route along the property which approved for the use proposed by the proponent.</li> <li>Outlined that the proposal is campaign driven and restricted to certain hours and days which has been significantly reduced from the original proposal.</li> <li>Rehabilitation is estimated at \$500,000 and the proposal not sustainable if required to use a route through the property. The most suitable option is along Spencers Brook Road.</li> </ul>
Name:	Sandra Lloyd, Northam.
Agenda Item:	12.3.4 - Application for Development Approval for Construction of four (4) Classrooms, Oval and Associated Development – St Joseph's Secondary School.
Basis of Statement:	<ul> <li>Outlined she was excited about the Heritage Precinct and the fact her property was included.</li> <li>Raised why the see through fence set back is better that the wall.</li> <li>Outlined that Woolworths has been provided with better setbacks than the residents along Duke Street.</li> </ul>



october 2018	Neeting Notes
	<ul> <li>Raised why the Shire should landscape the verge and not the school.</li> <li>Raised that given there is limited space, why has creative architectural thinking not been undertaken.</li> <li>Raised the impacts of the amenity and why should the residents lose this because negotiation has not occurred between the School and Parish.</li> </ul>
Name:	Maria Weibel, Spencers Brook.
Agenda Item:	12.3.3 - State Administrative Tribunal – Request for reconsideration - Development Application for Spencers Brook Quarry (Italia Stone Pty Ltd) - Lot 93 Spencers Brook Road, Muluckine.
Basis of Statement:	<ul> <li>Advised that the community does not want the quarry full stop and believed the current decision is meeting halfway/win-win situation.</li> <li>Raised that 50 cents will not cover the cost for the road and questioned why the residents should have to foot the bill.</li> </ul>

6. RESPONSE TO PREVIOUS PUBLIC QUESTIONS TAKEN ON NOTICE

Nil.

- 7. RECEIVING OF PETITIONS, PRESENTATIONS AND DEPUTATIONS
  - 7.1 PETITIONS Nil.
    - 7.2 PRESENTATIONS

'NiL

- 7.3 DEPUTATIONS Nil.
- 8. APPLICATION FOR LEAVE OF ABSENCE

Nil.







Council Forum Meeting Notes 10 October 2018



#### 9. CONFIRMATION OF MINUTES

#### 9.1 ORDINARY COUNCIL MEETING HELD 19 SEPTEMBER 2018

There were no questions or clarifications in relation to this item,

**9.2 NOTES FROM THE COUNCIL FORUM MEETING HELD 10 OCTOBER 2018** There were no questions or clarifications in relation to this item.

#### 10. ITEMS BROUGHT FORWARD FOR THE CONVENIENCE OF THOSE IN THE PUBLIC GALLERY

The Shire President advised that the following agenda items would be brought forward in the order listed below:

- 12.1.2 Petition received at Council Forum Meeting held on 12 September 2018;
- 12.3.3 State Administrative Tribunal Request for reconsideration -Development Application for Spencers Brook Quarry (Italia Stone Pty Ltd) - Lot 93 Spencers Brook Road, Muluckine; and
- 12.3.4 Application for Development Approval for Construction of four (4) Classrooms, Oval and Associated Development – St Joseph's Secondary School.

#### 12.1.2 Petition received at Council Forum Meeting held on 12 September 2018

Clarification was sought in relation to the following:

- What would be involved with undertaking a rate review and how long would be required for this. The Chief Executive Officer advised that this would depend on the outcome Council was seeking, it is estimated that this would take approximately six months (minimum).
- Whether the petition can be included within the agenda. The Chief Executive Officer advised that this will be added to the Ordinary Council meeting agenda.
- The anomaly that was occurring with rural residential properties and whether this was the reason that resulted in the review with properties being changed from UV to GRV. This was confirmed as correct

Nineteen (19) members of the Gallery left the meeting at 6:59pm.

Cr C R Antonio declared an "Impartiality" interest in item 12.3.3 - State Administrative Tribunal – Request for reconsideration - Development Application for Spencers Brook Quarry (Italia Stone Pty Ltd) - Lot 93 Spencers Brook Road, Muluckine as the Directors of company who own land of this application are well known to him.





A. C. 1

	200
Council Forum Meeting Notes	
10 October 2018	Stiffe of Northam

Cr J E G Williams declared an "Impartiality" interest in item 12.3.3 - State Administrative Tribunal – Request for reconsideration - Development Application for Spencers Brook Quarry (Italia Stone Pty Ltd) - Lot 93 Spencers Brook Road, Muluckine as she is a member of Spencers Brook and Clackline Progress Associations, and a regular user of Spencers Brook Road. Progress Associations lodged submissions against the proposal when first presented.

#### 12.3.3 State Administrative Tribunal – Request for reconsideration -Development Application for Spencers Brook Quarry (Italia Stone Pty Ltd) - Lot 93 Spencers Brook Road, Muluckine

Clarification was sought in relation to the following:

- The approval process for a RAV route. The Executive Manager Engineering Services advised that it must meet an assessment criteria before being forwarded to Main Roads for their approval.
- If concerns were raised by Main Roads, would they have rejected the application. The Executive Manager Engineering Services advised that Main Roads can apply conditions if there were any concerns raised or potentially not approve the RAV route application.
- The charge per tonne. The Executive Manager Development Services stated that charge of 50 cents per tonne was adopted by Council as part of the Extractive Industry Policy. At the time the charge was an industry standard charge. This can be changed as the policy is only for guidance.
- Consideration to a split lane. The Executive Manager Development Services advised that Main Roads has approved the RAV route as is, this has not been considered.
- If a decision was made by Council at the next Ordinary Council meeting would this impact on the decision at the scheduled SAT meeting in November. The Executive Manager Development Services advised that this was correct and that Council's decision would be presented to SAT for further direction.
- Whether residents would be able to meet with Main Roads. The Chief Executive Officer advised that it would be up to Main Roads if they wanted to meet with the residents. The application has been presented to Main Roads and they have provided their comments. The Chief Executive Officer advised that he was unsure as to the benefit of residents meeting with Main Roads, as ultimately, this was a decision before Council requiring a determination.
- The process for determining planning applications. Cr Pollard advised that Council are delegated responsibility to make planning decisions in a planning framework. It was noted that if Council make a decision they need to be able to support this decisions with sound planning reasoning and evidence.





110

	31-
Council Forum Meeting Notes	
10 October 2018	Shire at Northam

• The reason for reducing the speed limit. Officer's liaised with the proponent in regards to the concerns of the public and worked though how best to attempt to alleviate these, speed limits were an outcome.

Two (2) members of the Gallery left the meeting at 7.16pm.

Fourteen (14) members of the Gallery left the meeting at 7.20pm.

The Shire president advised that there would be a short intermission at 7.20pm.

The meeting recommenced at 7.27pm.

Cr C R Antonio declared an "Impartiality" interest in item 12.3.4 - Application for Development Approval for Construction of four (4) Classrooms, Oval and Associated Development – St Joseph's Secondary School as his old school, and where his children attended in the past.

Cr C P Della declared a "Proximity" interest in item 12.3.4 - Application for Development Approval for Construction of four (4) Classrooms, Oval and Associated Development – St Joseph's Secondary School as his residence is directly opposing the development.

Cr S B Pollard declared an "Impartiality" interest in item 12.3.4 - Application for Development Approval for Construction of four (4) Classrooms, Oval and Associated Development – St Joseph's Secondary School as his wife is employed by the Catholic Education Office (CEO) currently deployed to the Primary Northam Campus and some of his grandchildren attend the Primary campus.

Cr M P Ryan declared an "Impartiality" interest in item 12.3.4 - Application for Development Approval for Construction of four (4) Classrooms, Oval and Associated Development – St Joseph's Secondary School as his two children attend the school and he was a previous board member.

CrT M Little declared an "Impartiality" interest in item 12.3.4 - Application for Development Approval for Construction of four (4) Classrooms, Oval and Associated Development – St Joseph's Secondary School as he has a grandchild who will attend St Jo's High School next year. Four of his other grandchildren have attended in the past.

Cr A J Mencshelyi declared an "Impartiality" interest in item 12.3.4 - Application for Development Approval for Construction of four (4) Classrooms, Oval and Associated Development – St Joseph's Secondary School as he has grandchildren attending St Joseph's Primary School and is a Roman Catholic.





Council Forum Meeting Notes 10 October 2018



Cr R W Tinetti declared an "Impartiality" interest in item 12.3.4 - Application for Development Approval for Construction of four (4) Classrooms, Oval and Associated Development – St Joseph's Secondary School as his grandchildren attend St Joseph's Primary and may attend their high school in the future.

Cr Della departed the Council Chambers at 7.27pm.

#### 12.3.4 Application for Development Approval for Construction of four (4) Classrooms, Oval and Associated Development – St Joseph's Secondary School

Clarification was sought in relation to the following:

- What consultations was carried out with residents of Duke Street. The Chief Executive Officer advised that the matter was originally planned to be presented to the September meeting of Full Council, however acknowledging some concerns of residents a decision was made to defer the matter to provide a better opportunity for the proponent to meet with and address concerns. Staff encouraged the proponent to hold a meeting or afternoon tea ont eh site and invite the residents (along with the CEO) to explain exactly the intent and detail of what was being proposed and provide an opportunity for open dialogue. Staff are of the understanding that this did not occur, however that the proponent did meet with one or two individuals. Staff also met with the proponent to discuss the concerns of community members and look for potential resolutions. This did result in the proposal being amended. Further to this it is also worth noting that the public comment period was undertaken in accordance with Council Policy and that the period was also extended when a resident indicated they were interstate and wanted more time to consider their submission. This being the case staff were of the view that Councils consultation was adequate, whether the proponent could have consulted more widely is not a matter for Council. The critical element is that all issues have an opportunity to be raised, which they have been.
- Whether the building is at street level. The Executive Manager Development Services advised that the building was at street level.
- The length of the building. The Manager Planning Services advised that the length of the building is approximately 15 metres and the overall height is 6.7 metres at the highest point. He also stated that the height of the wall facing Duke Street was 3 metres and the length was 8.8 metres. It will be 1.2 metres from the kerb side to the wall.
- Is there any lighting on the wall facing Duke Street. The Manager Planning Services advised that there was no lighting at present on the plans. The proponent was advised that if they were to install lighting that it would need to be baffled lighting so as to not shine towards the houses.





Council Forum Meeting Notes	
10 October 2018	Siline at No.

- Is there a landscape plan as part of the submission. The Chief Executive Officer advised that it was part of the conditions that they supply a landscape plan.
- The reasoning for the 1.2 metres instead of 1.5 metres setback. The Manager Planning Services advised that there was insufficient space at the back of the wall. The Chief Executive Officer stated that the proponent felt they were unable to provide any additional set back as this would impact the overall development as the building had to be located a certain distance from the proposed retaining wall at the bac for the development site (to satisfy structural engineering requirements).
- The reasoning for the wall facing Duke Street being so long in length. The Chief Executive Officer advised that the middle of the wall was the back of the store room and the two end of the wall were to shelter the classrooms from the street to provide privacy for students.
- Why couldn't the setback be greater. Council can require setbacks it feels are appropriate. The proponent was not supportive of greater setbacks for reasons outlined above.
- Why build up instead of staggering down below the oval level. The Chief Executive Officer advised that this was due to multiple reasons such as cost, presentation and to address the building to Duke Street. Ultimately the applicant was in control of what they applied for.
- The black box on the plans near the wall. The Manager Planning Services advised that it is a landscape box.
- The legislative requirement that a public consultation must take place. The Chief Executive Officer advised that once the development application is received the Council proceed through the statutory process for consultation and any policy of Council around this. The Shire can encourage the proponent to engage but cannot require them to engage with the community outside of statutory requirements.
- Whether the proponent can attend a Council meeting. The Chief Executive Officer advised that Officer's cannot force someone to attend a Council meeting however is encouraged.

The Executive Manager Corporate Services departed the Council Chambers at 7.50pm and returned at 7.51pm.

Eight (8) members of the Gallery left the meeting at 8.00pm.

Cr Della returned to the Council Chambers at 8.00pm.

#### **11. REPORTS OF COMMITTEE MEETINGS**

11.1 ART ADVISORY COMMITTEE MEETING HELD ON 13 SEPTEMBER 2018





A.C.

	31-
Council Forum Meeting Notes	
10 October 2018	sille at Northam
	Ven Angen - mennen in Anti-Au

Clarification was sought in relation to who was responsible if any items were damaged in relation to the 'hay bale trail'. Cr Pollard advised that the Shire would be responsible, staff advised that a risk assessment is been carried out as part of event proposals.

#### 11.2 COMMUNITY SAFETY COMMITTEE MEETING HELD ON 17 AUGUST 2018

Nil.

#### 11.3 LOCAL EMERGENCY MANAGEMENT COMMITTEE MEETING HELD ON 20 SEPTEMBER 2018

Clarification was sought in relation to the attendance of this meeting. Councillor Antonio advised that there was a sufficient attendance.

#### 12. OFFICER REPORTS

#### 12.1 CEO'S Office

#### 12.1.1 Communications and Social Media Policy

Clarification was sought in relation to distinguishing between personal and councillor social media accounts. The CEO advised that it is covered under the policy, while other uses of social media are also covered in the Councils code of conduct and the Rules of Conduct.

#### 12.2 ENGINEERING SERVICES

Cr C R Antonio declared a "Proximity" interest in item 12.2.1 - RFT 5 of 2018 – Reinstatement/Repairs to Flood damaged Infrastructure as he is a Director of land owning company for 2 of the roads listed in the report. Antonio Road and Southern Brook Road.

Cr Antonio departed the Council Chambers at 8.23pm.

#### 12.2.1 RFT 5 of 2018 - Reinstatement/Repairs to Flood damaged Infrastructure

Clarification was sought in relation to the following:

 Is the recommended Tenderer capable of carrying out all of the work in a timely manner. The Executive Manager Engineering Services advised that Officers were confident that the recommended tenderer was able to deliver the required level of quality work within the required time frame. The Chief Executive Officer stated that timeframes are provided in the tender submission and is generally incorporated into the contract.





Council Forum Meeting Notes
10 October 2018

- The expected timeframe for the work to be carried out. The Executive Manager Engineering Services advised that the expected timeframe is approximately 83 days (3 months).
- When can the work be expect to commence. The Chief Executive Officer advised that the work would commence approximately 4 to 6 weeks from when the tender is awarded.
- The need to engage an independent contract manager to oversee the work. The Executive Manager of Engineering Services advised that it would cost approximately \$35k to engage the contract manager which is fully claimable through WANDRRA. He also advised that there was the need to engage the contract manager to be available onsite to oversee the works being carried out.
- Whether the recommended tenderer is a local company. The Executive Manager Engineering Services advised that the recommended tenderer was not located in locally.
- It was asked whether a late tender submission could not be accepted The Executive Manager Engineering Services advised that Legislation states and WALGA confirmed that late submissions cannot be accepted

Cr Antonio returned to the Council Chambers at 8:30pm.

#### 12.3 DEVELOPMENT SERVICES

#### 12.3.1 Request to Initiate Road Name Change Request – 'Christmas Road' Grass Valley to 'Christmass Road'

There were no questions or clarifications raised in relation to this item.

The Chief Executive Officer departed chambers at 8.35pm and returned at 8.36pm.

#### 12.3.2 Development of a Transfer Station and Tip Shop at Old Quarry Road Waste Management Facility

Clarification was sought in relation to the following:

- The funds in the reserve, what can these funds be used for. The Executive Manager Corporate Services advised that the funds can be utilised on long term work such as refuse rehabilitation and capital works such as this proposal.
- The Executive Manager Development Services advised that the funds recommended will allow for detailed costings for design, construction and management of the tip shop and transfer station.





	114
Council Forum Meeting Notes	
10 October 2018	Stife at Northorn

- The option to have just the Transfer Station or alternately the Transfer Station as well as a Tip Shop? The Chief Executive Officer advised that this will form part of the detailed design.
- Whether reusable items will be processed at the tip. The Executive Manager Development Services advised that the development of tip shop would assist in fostering recycling in the community, as people will be able to see materials being separated and reusable products made available for purchase.
- Whether Inkpen Refuse Facility could also be considered. The Executive Manager Development Services advised that this business case was part of the Old Quarry Road Waste Management Facility Plan, may not be included in Inkpen's. However there is an opportunity to provide a similar service at Inkpen in the future.

The Executive Manager Engineering Services departed chambers at 8.36pm and returned at 8.38pm.

#### 12.4 CORPORATE SERVICES

Reference	Amount	Details Reference	Question	Query By	Answer
EFT30983	\$12,485	DS Agencies	Can I please have more details on the slim benches and where they are to be located	Cr Mencshelyi	This is for six benches that are located at the Avon Mal funded from the CBD street scaping budget
EF131036	\$17.600	Christmas 360	How big are the frees and where are they for	Cr Mencshelyi	The trees are between 4.5m and 6.5m in height. They are going in Wundowie, Bakers Hill. Clackline and Grass Valley. The Manager of Tourism and Events has been liaising with each Progress Association on the trees. They will be similar to this.
EFT30983	12,485	Mall sim bench	Where is this for?	Cr Della	As above

#### 12.4.1 Accounts & Statements of Accounts – September 2018



Council Forum Meeting Notes	
10 October 2018	



Reference	Amount	Details Reference	Question	Query By	Answer
EF131018	\$7,398-	Air tares- Shavn Kirby	Couple of round the world hips to get to Northam?	Cr Della	The full invoice costs are associated to the Interpretive display fit out for the BKB as follows: 1. Object assessment BKB-travet Expenses for 1 person (Shaun Kirby) for 3 days, including air travel, accommodation, Car hire, 2. Object installation BKB -Travel expenses for 2 people for 5 days, including air lares. Accommodation, car hire,
31075	\$759.00	Smith Sculptors - replace insignia, Thought we had purchased extra insignia	Was this vandalised again? Previously vandalised 2016? To mitigate cost at reproduction?	Cr Pollard	No. This was for the original vandal damage. The original invoice was not received and payment not followed up
31118	\$89471,64	Mitchell Ave works	Wasn't this going to be re-laid?	Cr Pollard	The sections which did not comply have been profiled and replaced (Eastbound lane near pool)
Cr Card	\$386.00	Town Team Movement Mt Hawthom	\$	Cr Polkard	Attendance of Community Development Officer at Town Team Conference in West Perth.
	\$2265048.6 1	CEO certification \$2265048.61	Should be \$1789726.97?	Cr Pollard	This has been corrected

#### 12.4.2 Financial Statement for the period ending 30 September 2018

Clarification was sought in relation to the Rates Outstanding report and whether this can be amended as the Year to Date figures are not totalling. The Executive Manager Corporate Services advised that will be updated in the Agenda.

The following queries were raised prior to the Forum Meeting:

#### 12.4.3 Delegated Authority Reference F06

Clarification was sought in relation to what is the current term for leases approved under delegated authority. The Coordinator Governance / Administration advised that the current term of the Delegated Authority is 5 years. This report seeks to extend this to 12 years for airport leases, this will alleviate the need to present to Council for every lease.

#### 12.4.4 Standing Orders Amendment Local Law 2018

Nil.





Council Forum Meeting Notes	
10 October 2018	SHITE AT NO.

Cr J E G Williams declared an "Impartiality" interest in item 12.4.5 - Customer Service Charter Review as her daughter and daughter-in-law works for the Shire and will be covered by this Charter.

#### 12.4.5 Customer Service Charter Review

Nil.

#### 12.5 COMMUNITY SERVICES

Nil.

#### 13. MATTERS BEHIND CLOSED DOORS

#### 13.1 PROPOSED SALE OF LOT 881 YILGARN AVENUE, MALABAINE

Refer to Confidential Addendum.

#### 13.2 CHIEF EXECUTIVE OFFICER REVIEW COMMITTEE MEETING HELD 14 SEPTEMBER 2018

There were no questions or clarifications raised in relation to this item.

#### 13.3 CHIEF EXECUTIVE OFFICER REVIEW COMMITTEE MEETING HELD 10 OCTOBER 2018

There were no questions or clarifications raised in relation to this item.

#### 14. MOTIONS OF WHICH PREVIOUS NOTICE HAS BEEN GIVEN

Nil.

#### 15. URGENT BUSINESS APPROVED BY PERSON PRESIDING OR BY DECISION

Nil.

#### 16. DECLARATION OF CLOSURE

The Shire President declared the meeting closed at 8:55pm.







## 10. ITEMS BROUGHT FORWARD FOR THE CONVENIENCE OF THOSE IN THE PUBLIC GALLERY

## 11. REPORTS OF COMMITTEE MEETINGS

## 11.1 ART ADVISORY COMMITTEE MEETING HELD ON 13 SEPTEMBER 2018

Receipt of Minutes:

### RECOMMENDATION

That Council receive the minutes from the Art Advisory Committee meeting held on 13 September 2018

## Adoption of Recommendations:

## RECOMMENDATION

That Council:

- 1. Provide in principal support for a hay bale art trail provided AVAS reach agreement with the Shire in relation to a number of conditions; including approval of proposed locations, public liability insurance, site safety and security and road safety considerations.
- 2. Approves a long term loan (minimum five years) of Catalogue Item Number 88 of the Art Collection, Dulcie Armstrong, 'Countryside at Northam' to the Northam Memorial Hall Board.
- 3. Accept the provided update on the progress of photographing and recording of the Art Collection.
- 4. Accept the provided update on the installation of hanging rails in the Northam Library.





Attachment 1



Shire of Northam Heritage, Commerce and Lifestyle

## Shire of Northam

## MINUTES ART ADVISORY COMMITTEE 13 September 2018





#### DISCLAIMER

This agenda has yet to be dealt with by the Council. The Recommendations shown at the foot of each item have yet to be considered by the Council and are not to be interpreted as being the position of the Council. The minutes of the meeting held to discuss this agenda should be read to ascertain the decision of the Council.

In certain circumstances members of the public are not entitled to inspect material, which in the opinion of the Chief Executive Officer is confidential, and relates to a meeting or a part of a meeting that is likely to be closed to members of the public.

No responsibility whatsoever is implied or accepted by the Shire of Northam for any act, omission, statement or intimation occurring during Council or Committee meetings.

The Shire of Northam disclaims any liability for any loss whatsoever and howsoever caused arising out of reliance by any person or legal entity on any such act, omission or statement of intimation occurring during Council or Committee meetings.

Any person or legal entity who acts or fails to act in reliance upon any statement, act or omission made in a Council or Committee meeting does so at that person's or legal entity's own risk.

In particular and without derogating in any way from the broad disclaimer above, in any discussion regarding any planning application or application for a licence, any statement or intimation of approval made by any member or Officer of the Shire of Northam during the course of any meeting is not intended to be and is not taken as notice of approval from the Shire of Northam.

The Shire of Northam advises that anyone who has any application lodged with the Shire of Northam must obtain and should only rely on <u>WRITTEN CONFIRMATION</u> of the outcome of the application and any conditions attaching to the decision made by the Shire of Northam in respect of the application.

The Shire of Northam advises that any plans or documents contained within this agenda may be subject to copyright law provisions (*Copyright Act 1968*, as amended) and that the express permission of the copyright owner(s) should be sought prior to their reproduction. It should be noted that copyright owners are entitled to take legal action against any persons who infringe their copyright. A reproduction of material that is protected by copyright may represent a copyright infringement.







## Contents

1.	DECLARATION OF OPENING
2.	ATTENDANCE
	2.1. APOLOGIES
	2.2. APPROVED LEAVE OF ABSENCE
З.	DISCLOSURE OF INTERESTS
4.	CONFIRMATION OF MINUTES
4.1.	COMMITTEE MEETING HELD
5.	COMMITTEE REPORTS
	5.1. AVAS HAY BALE ART & HAY BALE ART TRAIL PROPOSAL
	5.2. ARTWORK LOAN REQUEST FROM NORTHAM MEMORIAL HALL BOARD
6.	URGENT BUSINESS APPROVED BY PERSON PRESIDING OR BY DECISION . 18
7.	DATE OF NEXT MEETING
8.	DECLARATION OF CLOSURE







#### 1. DECLARATION OF OPENING

Chairperson Cr Steven Pollard declared the meeting open at 4:00pm

#### 2. ATTENDANCE

#### Committee:

Chairperson Councillor Councillor Community Member Avon Valley Arts Society Cr Steven Pollard Cr Julie Williams Cr Michael Ryan Ms Trìsh Hamilton Ms Anita Franklin

Staff:

Community Development Officer Executive Manager Community Services Community Services Administration

#### 2.1. APOLOGIES

Community Member

Mr Michael Letch

Jaime Hawkins

Ross Rayson

**Brooke Evans** 

## 2.2. APPROVED LEAVE OF ABSENCE

#### 3. DISCLOSURE OF INTERESTS

Item Name	ltem No.	Name	Type of Interest	Nature of Interest
AVAS Hay Bale Art & Hay Bale Art Trail Proposal	5.1	Anita Franklin	Impartiality	Member of AVAS

#### 4. CONFIRMATION OF MINUTES

#### 4.1. COMMITTEE MEETING HELD

RECOMMENDATION

Minute No: AR.087

That Council accept the minutes of the Northam Art Committee meeting held 26<sup>th</sup> July 2018 be confirmed as a true and correct record of that meeting.

MOVED: Cr Julie Williams SECONDED: Cr Michael Ryan

CARRIED 5/0

#### Page | 4





#### 5. COMMITTEE REPORTS

#### 5.1. AVAS HAY BALE ART & HAY BALE ART TRAIL PROPOSAL

Address:		
Owner:	Shire of Northam	
File Reference:		
Reporting Officer:	Jaime Hawkins, Community Development Officer	
Responsible Officer:	Ross Rayson, Executive Manager Community Service	
Voting Requirement		

#### BRIEF

A submission has been received for the consideration of the Art Advisory Committee from Avon Valley Art Society Inc. (AVAS). The proposal outlined in the submission is for a Hay Bale Art Competition and Trail between Northam and Clackline, via Spencers Brook.

#### ATTACHMENTS

Attachment A: Hay Bale Art and Hay Bale Trail Proposal

#### **BACKGROUND / DETAILS**

The Art Advisory Committee Terms of Reference state that the Committee is to "make recommendations to Council on all matters pertaining to art within the Shire of Northam's control". Therefore this proposal for a trail of temporary public art installations, in the form of hay bale art, has been referred to the Art Advisory Committee for its consideration.

Under the Shire Art Policy the following considerations are to be made in relation to the development of public art:

a. Artwork commissioned or acquired for the outdoors, such as a sculpture or built form, will be included as part of the Shire of Northam Art Collection.

b. Public art sites should be significant or strategically important public places, with visibility and/or accessibility and the site must be in public ownership. Sites that may be selected should be:

- Highly visible to the community
- Places of high pedestrian activity
- Places of high recreational activity
- Places of civic importance and/or cultural significance.
- c. Public art will be acquired either by acquisition, commission or bequest.
- d. Public artworks are to be robust in nature, needing minimal maintenance over the first 10 year period, except where a temporary installation work is specifically commissioned.

Being a temporary installation only points b. and d. are relevant.

The proposal from AVAS is for hay bales to be placed at the following locations:







- Clackline Post Office / Old Railway Carriage
- Lion Park, Clackline (near intersection of Spencers Brook Rd & Great Eastern Hwy)
- Spencers Brook town site, near the Spencers Brook Tavern
- Burlong Park
- Enright Park, Northam
- Old Northam railway platform (next to the Railway Museum), Fitzgerald St, Northam.
- Mall & Village Green, Northam
- Empty block between Beaurepairs and Domino's, Fitzgerald St, Northam
- Corner of oval precinct (opposite McDonald's), Peel Tce, Northam.

These proposed locations are subject to Shire or private land owner approval and the number of entries received. AVAS representatives inform that they have assessed the sites for public safety and the ability for vehicles to park safely.

Local farmers have agreed to donate the bales. Entrants in the competition will be assigned a location and will inform AVAS of the number of bales they require. Bales will be delivered to site and construction and decorating will take place over the weekend before the Flying 50, in late March/early April. The hay bale art pieces will be judged with prizes awarded to the winner. The art will remain for one month before AVAS will disassemble the art pieces and clean up the sites.

The proposal received by AVAS is at Attachment A.

#### CONSIDERATIONS

#### Strategic Community / Corporate Business Plan

Theme Area 2	Community Well Being
Outcome 2.2	There are a variety of recreation and leisure activities for all
	ages, across the Shire of Northam
Theme Area 6:	Governance and Leadership
Outcome 6.3:	The Shire of Northam council is a sustainable, responsive, innovative and transparent organisation.

Financial / Resource Implications

Legislative Compliance N/A

**Policy Implications** 







The Shire's Art Policy provides direction for the development and management of art in the Shire of Northam's control, including public art.

#### Public Art

- Artwork commissioned or acquired for the outdoors, such as a sculpture or built form, will be included as part of the Shire of Northam Art Collection.
- b. Public art sites should be significant or strategically important public places, with visibility and/or accessibility and the site must be in public ownership. Sites that may be selected should be:
  - Highly visible to the community
  - Places of high pedestrian activity
  - Places of high recreational activity
  - Places of civic importance and/or cultural significance.
- c. Public art will be acquired either by acquisition, commission or bequest.
- d. Public artworks are to be robust in nature, needing minimal maintenance over the first 10 year period, except where a temporary installation work is specifically commissioned.

#### Stakeholder Engagement / Consultation

Approval is yet to be granted from the Shire or private land owners of the proposed sites.

#### **Risk Implications**

There are a number of risks with this proposal. These include

- Potential damage/ destruction through vandalism
- Deterioration of the sculptures due to adverse weather over the proposed time period
- Patron safety accessing sites to view the sculptures

Each of the potential sites will need to be assessed and a plan put in place to minimise the potential risks identified above.

#### OFFICER'S COMMENT

Hay bale art displays can be a quirky and creative method of engaging the community and attracting tourists. Hay bale art has become increasingly popular in recent years, especially in small hay producing communities throughout Australia and overseas. There is currently a similar competition being run in York as part of the York Festival. With the cooperation of local land owners, Morongla in NSW has created a hay bale trail along the roadside leading to the showgrounds for the past 3 years, with the number of installations growing each year. These installations are located within private property







boundaries, but visible to the road. Tarrington in South West Victoria is another example of a very small rural town using hay bale art to put itself on the map. In the USA, the Montana Bale Trail started as a tongue-in-cheek competition between 2 neighbouring farmers in 1990 and has grown to become a 21 mile loop trail attracting around 50 entries and winning tourism awards.

In principal the concept is worthy of consideration and the examples above highlight its potential. It is evident that further planning and liaison with Shire Officers particularly in relation to public liability risks, suitability and approval of proposed locations from both the Shire and private land owners. Parameters in relation to the size, subject, materials used other than hay, and the sturdiness and security of the artwork will need to be addressed by AVAS. The prospect of arson and the potential spread of fire should also be taken into account in relation to the location of the artworks.

AVAS have also notified the Shire's Tourism and Events team of their intentions and are working through the event application process.

#### RECOMMENDATION

Minute No: AR.088

That Council provide in principal support for a hay bale art trail provided AVAS reach agreement with the Shire in relation to a number of conditions; including approval of proposed locations, public liability insurance, site safety and security and road safety considerations.

Moved: Cr Julie Williams Seconded: Cr Michael Ryan

CARRIED 5/0







Attachment A: Hay Bale Art Proposal

# AVON VALLEY ARTS SOCIETY INC





PREPARED BY JEANIE WILLIAMS Treasurer Phone: 0447 902 129









Page | 10

Page | 62

## CONCEPT

A competition run by the Avon Valley Arts Society Inc.

Hay Bales to be placed at various locations between <u>Clackline &</u> <u>Northam</u> (via Spencers Brook Rd)

#### **Proposed locations:**

- One bale near Clackline Post Office/ Old Railway Carriage
- In Park near public toilets in Clackline near intersection of Spencers Brook Rd & Great Eastern Highway.
- In Spencers Brook townsite near the Spencers Brook Tavern and the shed.
  - Burlong Park
  - Enright Park
  - Old Railway Station
  - Mall & Village Green
    - Old Holden site
  - Corner of oval precinct near McDonalds
  - Some others may be placed in sponsors yards. (Local

businesses)

The Sub-committee has driven the route and assessed the areas for the safety of participants, tourists and general traffic. All sites will be cleaned up at the conclusion of the competition.

Competition to be judged and set up the weekend before the flying 50 in late March/ early April and run for the month of April.

Entry Forms to be distributed in October. Deadline: 15<sup>th</sup> December, 2018





### PRIZE CATEGORIES

CATEGORY	
OVERALL	Judges Choice
PEOPLE'S CHOICE	
Community/ SPORTING GROUP	Not-for-profit Community & Sporting Groups
BUSINESS	
HIGH SCHOOL (Class or Year)	
PRIMARY SCHOOL (Class or Year)	ON.
FAMILY	
INDIVIDUAL	

An <u>award night</u> will be held to announce the winners on Friday 3rd May. This will be a catered event and tickets will be sold for the dinner.















## MARKETING

Hay Bale display at the Northam Agricultural Show

 31<sup>st</sup> August to 1<sup>st</sup> September, 2018
 Local papers
 Tourism committees

 Local radio stations- free community event timeslots
 Progress Associations- Spencers Brook & Clackline
 Northam Chamber of Commerce
 Northam Women in Business Group
 Facebook and website













## BENEFITS

Suitable for all ages and capabilities.

Encompasses Art and Tourism. Promotion of local Artists and Avon Valley Arts Society Inc

Is a bit of fun for all.

Promotion of other Art in the region such as the Silos and Murals.

Promotion of all local businesses involved.



## **Community Involvement**

- Community participation in the project
- Farmers could act as hosts if bales are near their property and assist.
  - · Promotion of local attractions such as
    - Spencers Brook Tavern
      - Morby Cottage
    - o Others in and around Northam





#### 5.2. ARTWORK LOAN REQUEST FROM NORTHAM MEMORIAL HALL BOARD

Address:		
Owner:	Shire of Northam	
File Reference:		
Reporting Officer:	Jaime Hawkins, Community Development Officer	
<b>Responsible Officer:</b>	ble Officer: Ross Rayson, Executive Manager Community Service	
Voting Requirement	ng Requirement Simple Majority	

#### BRIEF

The Northam Memorial Hall Board currently hold an indefinite loan of item number 2 of the Shire of Northam Art Collection, a Dulcie Armstrong oil painting, 'Avon Valley Country'. They previously also had loan of a second Dulcie Armstrong artwork, item number 88 of the Art Collection, titled 'Countryside at Northam'. The Northam Memorial Hall Board have requested that they once again loan this artwork.

#### ATTACHMENTS

Attachment B: 88. Dulcie Armstrong, 'Countryside at Northam'

#### BACKGROUND / DETAILS

When investigating the location of artworks listed as "unsighted" at the time of the last valuation, documents relating to the loan of Catalogue Item Number 2. Dulcie Armstrong, 'Avon Valley Country' to the Northam Memorial Hall Board (then known as the Northam Memorial Hall Advisory Committee) were discovered. The resulting discussions with the Memorial Hall Board led to them informing Shire Officers that they also used to have the loan of another Dulcie Armstrong artwork that they believed had gone missing. This piece is Item Number 88. Dulcie Armstrong, 'Countryside at Northam' valued at \$550.00. The chair of the Northam Memorial Hall Board requested that if this artwork is found that they may be able to hang it at the Northam Memorial Hall.

Our records indicate that this artwork is currently in storage at the Northam Recreation Centre.

The Shire Art Policy addresses the loaning of artwork: Loans

- The Shire of Northam will not accept permanent or indefinite loans, inwards or outwards.
- All loans will be for a fixed time and will be documented on a loans register.
- A Memorandum of Understanding will be drawn up between the Shire of Northam and the party wishing to loan the work to or from the Shire, outlining the terms and responsibilities of the loan.







#### CONSIDERATIONS

#### Strategic Community / Corporate Business Plan

Theme Area 2	Community Well Being
Outcome 2.2	There are a variety of recreation and leisure activities for all ages, across the Shire of Northam
Theme Area 6:	Governance and Leadership
Outcome 6.3:	The Shire of Northam council is a sustainable, responsive, innovative and transparent organisation.

#### Financial / Resource Implications

There is a budget allocation for the management of the art collection

#### Legislative Compliance

N/A

#### **Policy Implications**

Shire of Northam Art Policy Loans

- The Shire of Northam will not accept permanent or indefinite loans, inwards or outwards.
- All loans will be for a fixed time and will be documented on a loans register.
- A Memorandum of Understanding will be drawn up between the Shire of Northam and the party wishing to loan the work to or from the Shire, outlining the terms and responsibilities of the loan.

#### Stakeholder Engagement / Consultation

N/A

#### **Risk Implications**

There is a minor risk that the artwork could be damaged if relocated to the proposed location.

#### **OFFICER'S COMMENT**

The Northam Memorial Hall Board have been in possession of artwork Item 2 for a period of many years and it is our understanding that over these years the art has been well loved and cared for. Given the Memorial Hall Boards history with the artwork and the reliability and responsibility they have demonstrated, it is recommended that the loan of Item 88 be loaned to the Board in accordance with the Shire Art Policy for a period to be determined by the Art Advisory Committee.







#### DISCUSSION

Mr Ross Rayson advised that this item of artwork is currently in storage. Northam Memorial Hall Board have previously loaned this same item.

There hasn't been any security issues with another Shire of Northam pieces hanging in the same space.

#### RECOMMENDATION

Minute No: AR.089

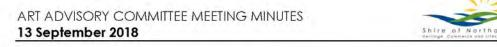
That Council approves a long term loan (minimum five years) of Catalogue Item Number 88 of the Art Collection, Dulcie Armstrong, 'Countryside at Northam' to the Northam Memorial Hall Board.

Moved: Ms Trish Hamilton Seconded: Cr Julie Williams

CARRIED 5/0







Attachment B: 88. Dulcie Armstrong, 'Countryside at Northam'.







#### 6. URGENT BUSINESS APPROVED BY PERSON PRESIDING OR BY DECISION

Update to be provided by Officers in relation to the photographing and recording of the Art Collection.

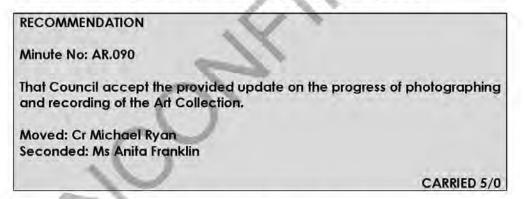
#### DISCUSSION

Mr Ross Rayson advised that we now have approximately 60 of the items from the Shire of Northam Art Collection on the Shire's website. Originally only 25 items on the website. Over half the collection is now on the website.

Once all items are uploaded the Officers will place the files in order, either numerically or alphabetically.

The items that have been deaccessioned from the Collection have been correctly photographed and these items are on the website. Cr Michael Ryan queried whether it will be made available to the public where these deaccessioned artworks have been moved to.

By the next meeting hopefully another 20 pieces will be uploaded.



Update to be provided by Officers in relation to the installation of hanging rails in the Northam Library.

Mr Ross Rayson advised that there is currently hanging rails in the Northam Library, with approximately 4-5 pieces from the Shire of Northam Art Collection on display.

Additional hanging rail needs to be purchased, the previous company that supplied this rail has closed for business. A new supplier will need to be selected.

Ms Anita Franklin queried how much additional rail was required, Mr Ross Rayson advised possibly an additional 8 metres.





RECOMMENDATION

Minute No: AR.090

That Council accept the provided update on the installation of hanging rails in the Northam Library.

Moved: Ms Anita Franklin Seconded: Cr Michael Ryan

CARRIED 5/0

#### **MEETING NOTES**

- Two items have been commissioned through the Bilya Koort Boodja Centre, with the originals being hung within the Centre. Should these be entered into the Shire of Northam Collection? Officers will bring images and add to the agenda on the next meeting.
- It has been decided not to proceed any further with the additional community member for the Committee at this time. Cr Julie Williams queried whether applications would still be received and considered. Mr Ross Rayson advised that this would be fine, they would need to submit something in writing to the Shire. Officer will add this item to the next agenda. No cost to leaving this open on the Website and Social Media.
- Meetings are open to the public, if people interested would like to attend as observers.
- AVAS AGM coming up 6pm at the Old Girls School.
- Cr Julie Williams has submitted an approved leave of absence through Council for the next meeting.

#### 7. DATE OF NEXT MEETING

Thursday 8th November 2018 4:00pm.

#### 8. DECLARATION OF CLOSURE

There being no further business the Chairperson, Cr Steven Pollard, declared the meeting closed at 4:25pm.





Shire of Northam

"I certify that the Minutes of the Northam Art Committee held on Thursday, 15<sup>th</sup> February 2018 have been confirmed as a true and correct record."

\_ Chairperson

\_\_\_ Date





### 11.2 COMMUNITY SAFETY COMMITTEE MEETING HELD ON 17 AUGUST 2018

Receipt of Minutes:

### RECOMMENDATION

That Council receive the minutes from the Community Safety Committee meeting held on 17 August 2018

Adoption of Recommendations:

### RECOMMENDATION

That Council accept that the next Community Safety Meeting be held on Tuesday the 16th of October at 12noon and are held bi-monthly following this.



Attachment 1



Shire of Northam Heritage, Commerce and Lifestyle

# Shire of Northam

Minutes

Community Safety Committee 17 August 2018





### DISCLAIMER

This agenda has yet to be dealt with by the Council. The Recommendations shown at the foot of each item have yet to be considered by the Council and are not to be interpreted as being the position of the Council. The minutes of the meeting held to discuss this agenda should be read to ascertain the decision of the Council.

In certain circumstances members of the public are not entitled to inspect material, which in the opinion of the Chief Executive Officer is confidential, and relates to a meeting or a part of a meeting that is likely to be closed to members of the public.

No responsibility whatsoever is implied or accepted by the Shire of Northam for any act, omission, statement or intimation occurring during Council or Committee meetings.

The Shire of Northam disclaims any liability for any loss whatsoever and howsoever caused arising out of reliance by any person or legal entity on any such act, omission or statement of intimation occurring during Council or Committee meetings.

Any person or legal entity who acts or fails to act in reliance upon any statement, act or omission made in a Council or Committee meeting does so at that person's or legal entity's own risk.

In particular and without derogating in any way from the broad disclaimer above, in any discussion regarding any planning application or application for a licence, any statement or intimation of approval made by any member or Officer of the Shire of Northam during the course of any meeting is not intended to be and is not taken as notice of approval from the Shire of Northam.

The Shire of Northam advises that anyone who has any application lodged with the Shire of Northam must obtain and should only rely on <u>WRITTEN CONFIRMATION</u> of the outcome of the application and any conditions attaching to the decision made by the Shire of Northam in respect of the application.

The Shire of Northam advises that any plans or documents contained within this agenda may be subject to copyright law provisions (Copyright Act 1968, as amended) and that the express permission of the copyright owner(s) should be sought prior to their reproduction. It should be noted that copyright owners are entitled to take legal action against any persons who infringe their copyright. A reproduction of material that is protected by copyright may represent a copyright infringement.





Community Safety Committee Meeting Min	utes
17 August 2018	



### Contents

1.	DECL	ARATION OF OPENING	4
2.	ATTEN	IDANCE	4
	2.1	APOLOGIES	4
	2.2	APPROVED LEAVE OF ABSENCE	4
3.	DISCL	OSURE OF INTERESTS	4
4.	CON	FIRMATION OF MINUTES	5
	4.1	COMMITTEE MEETING HELD 16 FEBRUARY 2018	5
5.	COM	MITTEE REPORTS	5
	5.1	COMMUNITY SAFETY AND CRIME PREVENTION PLAN UPDATE	5
	5.2	INFORMATION CAPTURE	9
	5.3	HIGH OCCUPANCY VEHICLES	11
	5.4	ATTENDANCE AT MEETINGS	13
6.	GENE	RAL BUSINESS	15
7.	URGENT BUSINESS APPROVED BY PERSON PRESIDING OR BY DECISION .15		
8.	DATE	OF NEXT MEETING	15
9.	DECL	ARATION OF CLOSURE	15





### 1. DECLARATION OF OPENING

Chairperson Cr Julie Williams declared the meeting open at 2.13pm.

### 2. ATTENDANCE

#### Committee Members:

Chairperson Wundowie Police Local Youth Services Representative Community Representative Health Representative Executive Manager Community Services Department Education

### Committee Ex-Officio Members:

Shire of Northam Shire of Northam Shire of Northam

### 2.1 APOLOGIES

Northam Police Holyoake Department of Sport and Recreation LDAG Northam Chamber of Commerce Northam Roadwise Committee Department of Housing Local Youth Services Representative Councillor

### 2.2 APPROVED LEAVE OF ABSENCE

Councillor

Cr Julie Williams SGT Jamie Cresswell Ms Jane Atterby Mr Denis Beresford Mr Greg Bentley Mr Ross Rayson Mrs Sharon Bray

Mrs Michelle Blackhurst Ms Brooke Evans Ms Jaime Hawkins

SSGT Geoff Dickson Ms Eloise Fewster Ms Emma Draper Mrs Rose Power Ms Esther Bliss Mr Cliff Simpson Mr Attila Mencshelyi Avon Youth Cr Michael Ryan

Cr Rob Tinetti

### 3. DISCLOSURE OF INTERESTS

Item Name	Item No.	Name	Type of Interest	Nature of Interes



### 4. CONFIRMATION OF MINUTES

### 4.1 COMMITTEE MEETING HELD 16 FEBRUARY 2018

RECOMMENDATION

Minute No: CSC.043

That Council accept the minutes of the Shire of Northam Community Safety Committee meeting held Friday, 16 February 2018 be confirmed as a true and correct record of that meeting.

Moved: Ms Jane Atterby Seconded: Mr Denis Beresford

CARRIED 7/0

#### 5. COMMITTEE REPORTS

### 5.1 COMMUNITY SAFETY AND CRIME PREVENTION PLAN UPDATE

Address:	
Owner:	Shire of Northam
File Reference:	1.3.12.1
Reporting Officer:	Community Development Officer
	Executive Manager Community Services
Voting Requirement	Simple or Absolute Majority

#### BRIEF

To update the Committee on the Community Safety and Crime Prevention Plan actions.

#### **BACKGROUND / DETAILS**

The Shire of Northam Community Safety and Crime Prevention (CSCP) Plan 2016-2020 is a four year strategic outlook for the Shire of Northam that aims to map the issues of primary concern to the community and document the strategies and partnerships to deal with these issues.

Together with key partners, the Shire of Northam is committed to ensuring continual improvements to community safety with a particular emphasis on minimising the occurrence and opportunity for antisocial and criminal activity.

The CSCP Plan 2016-2020 has brought all of the current data together to help the Committee to understand 'What is the Northam story'. This will help the Committee to reconcile where the facts and the perceptions differ.





### CONSIDERATIONS

#### Strategic Community / Corporate Business Plan

Objective: Create an environment that provides for a caring and healthy community.

Strategy: Provide community services to uphold public safety standards.

Action: Review and implement the Shire of Northam Community Safety and Crime Prevention Plan

Financial / Resource Implications

Legislative Compliance

Policy Implications

Stakeholder Engagement / Consultation N/A

Risk Implications

### OFFICER'S COMMENT

The Shire of Northam's Community Development Officer will provide an update on recent activities.

Criminal or Offending Behaviour

- Crime Statistics SGT Jamie Cresswell to provide update for Wundowie and Bakers Hill
- AODMP Committee Michelle Blackhurst to provide update

Community Awareness

 Community messages shared via Facebook, VMS Boards and through the Shire of Northam Newsletter. Messages include; 'If you see something, say something'; encouraging participation in the Adopt-a-Spot program; and sharing the 'Drop 5 to Save Lives' photo message board.

Building Partnerships

 Shire Collaboration project (Northam, Toodyay & York) – Michelle Blackhurst to provide update

### Community Design



Page | 79





- Youth Precinct Michelle Blackhurst to provide update.
- CCTV Project update and any future plans to improve network in conjunction with police and other interested parties – Michelle Blackhurst to provide update.
- Wundowie CCTV Project Ross Rayson to provide update.



 Traffic calming devices – Wundowie. The Shire is working with SGT Jaime Cresswell and preliminary designs are currently being developed.

### DISCUSSION

Mrs Michelle Blackhurst introduced Ms Jaime Hawkins, who will be the Shire of Northam representative for the Community Safety Committee moving forward.

Mrs Michelle Blackhurst handed out the Crime Statistics for the Shire of Northam comparing the 2016/17 financial year to the 2017/18. Mrs Sharon Bray advised that the Wheatbelt Crime Statistics have been presented and advised it is important to take into account how this is measured.

SGT Jamie Cresswell advised that within Northam and Wundowie crimes such as burglary were down, however drug offences were up. From Monday – Thursday night this week, the Organised Crime Squad have been in El Cabello for a drug transit zone (5km long and 100m either side of the Highway). Cr Julie Williams and Mrs Sharon Bray reported that they have seen a high amount of positive feedback in relation to current police initiatives including the Organised Crime Squad.







Mr Denis Beresford queried whether the drug offences were linked to the offence categories. SGT Jaime Creswell advised that while it is likely there is a link between the crimes there are no figures to show this.

Mrs Michelle Blackhurst queried whether the Committee should be focusing their efforts on the offence categories, such as assault, that have increased. SGT Jaime Cresswell advised that categories such as assault are difficult to tackle as they are often family matters. The local Police do have support for other agencies for Domestic Violence.

Mrs Michelle Blackhurst advised that the AODMP Committee have had a change of direction, rather than being focused on the community as a whole, they are focusing on youth. The committee now has a Youth Wellbeing Plan, which addresses alcohol, other drugs and mental health. However this means that there is now a gap with alcohol and other drugs in the community, and this is something the Community Safety Committee will need to be mindful of.

Youth Precinct tenders close next week. Following the assessment period, Council will make a decision. Expecting the project to be finished by the end of May 2019, in time for Youth Week.

Following a few delays, the CCTV project within the Northam town site is now complete. The next step is the data donor site, for the State Strategy. The Shire of Northam has received a substantial amount of funding to implement a similar project into the Wundowie town site over two years. Part of this grant will also cover the costs for a few additions and improvements for the Northam network. The Shire will need to work with SGT Jaime Cresswell to identify the needs of the Wundowie town site.

Mr Denis Beresford queried whether the Wundowie network will be linked to the Northam Police Station as Wundowie Police is not a 24 hour station. SGT Jamie Cresswell advised that the network will have the ability to record footage that can be reviewed.

Mrs Michelle Blackhurst advised that the Shire of Northam has provided the Wundowie Police with two covert cameras. SGT Jamie Cresswell reported that these cameras are being used for a variety of reasons and are working.

There are a few areas within Wundowie that traffic calming devices can be installed to slow down vehicles. SGT Jamie Cresswell has been out with Mr Clinton Kleynhans from the Shire of Northam to put together a plan.







### 5.2 INFORMATION CAPTURE

Address:		
Owner:	Shire of Northam	
File Reference:	1.3.12.1	
Reporting Officer:	Community Development Officer	
Responsible Officer:	Community Development Officer	
Voting Requirement	Simple or Absolute Majority	

#### BRIEF

Conduct an information capture so that we can better understand as a group what we already have available to support community safety and crime prevention and how we as a group we can use those existing services more effectively to achieve our targets.

### BACKGROUND / DETAILS

### CONSIDERATIONS

#### Strategic Community / Corporate Business Plan

Objective: Create an environment that provides for a caring and healthy community.

Strategy: Provide community services to uphold public safety standards.

## Financial / Resource Implications

N/A

# Legislative Compliance N/A

Policy Implications

Stakeholder Engagement / Consultation N/A

Risk Implications

### OFFICER'S COMMENT

An information capture will allow a plan to be developed to outline future direction of the committee to keep it a relevant and effective body.







### DISCUSSION

Mrs Michelle Blackhurst advised that the purpose of the Information Capture is to identify existing community safety initiatives, in order to direct the Committee's efforts to adding value to existing programs rather than creating new projects that are targeting the same thing.

Ms Jamie Hawkins will be in touch with the Committee members over the coming weeks in relation to existing programs to identify where the gaps are and where support from other agencies is required.







### 5.3 HIGH OCCUPANCY VEHICLES

Address:		
Owner:	Northam Roadwise Committee	
File Reference:	1.3.12.1	
Reporting Officer:	Cliff Simpson	
	Cliff Simpson	
Voting Requirement	Simple or Absolute Majority	

### BRIEF

The Northam Roadwise Committee has received a request from National Road Safety Partnership for some information regarding high occupancy vehicles (small buses etc).

### **BACKGROUND / DETAILS**

The National Road Safety Partnership Program (NRSPP) offers a collaborative network for Australian organisations to build and implement effective road safety strategies in the workplace.

The program offers organisations the resources to improve road safety that best fit their individual operations and, at the same time, improve business productivity through less time and money lost through safety incidents.

The program is not a prescriptive approach but aims to complement existing safety legislation by providing access to a 'knowledge bank' from a diverse network of organisations to given them the resources to implement their own initiatives. The tools will help make the business case for organisations shifting their safety focus from 'having' to safety to secure a contract to 'wanting' to because it is simply good business.

### CONSIDERATIONS

### Strategic Community / Corporate Business Plan

Objective: Create an environment that provides for a caring and healthy community.

Strategy: Provide community services to uphold public safety standards.

Financial / Resource Implications

Legislative Compliance

Policy Implications

Page | 11

Page | 84





Stakeholder Engagement / Consultation N/A

### **Risk Implications**

N/A

### OFFICER'S COMMENT

Are high occupancy vehicles (HOV) relevant as a road safety matter for Local Government or other agencies involved in the RoadWise network?

HOVs are defined (for this purpose) as small buses, people movers, troop carriers and other similar vehicles which typically have a seating capacity of between 12 – 20 people. These vehicles can operate in all sorts of terrain and organisational settings such as transporting personnel from mining, health care, retirement villages, tourists and school children and staff in remote communities. Some organisations have recognised that in terms of safety, while HOVs reduce exposure (ie the number of small vehicle movements) the type of risk has changed.

- Any hazards or risks associated with HOV
- Strategies organisations currently use to manage risk
- Experience of drivers (often a secondary component of their role)
- Management, condition and maintenance of vehicles
- Identified / potential risks
- Driver safety behaviour monitoring and management

### DISCUSSION

Mr Cliff Simpson advised he is gathering information in relation to the HOVs that the agencies represented on the Committee are using. Mr Cliff Simpson will contact each agency individually following the meeting.







#### 5.4 ATTENDANCE AT MEETINGS

Address:	
Owner:	Shire of Northam
File Reference:	1.3.12.1
Reporting Officer:	Community Development Officer
esponsible Officer: Executive Manager Community Services	
Voting Requirement	Simple or Absolute Majority

#### BRIEF

To seek Committee input increasing attendance at meetings.

### **BACKGROUND / DETAILS**

The Terms of Reference state that the Committee shall meet as least quarterly the Committee is currently scheduling bi-monthly meetings, however has not reached a quorum for the last two meetings.

### CONSIDERATIONS

### Strategic Community / Corporate Business Plan

- Objective: Create an environment that provides for a caring and healthy community.
- Provide community services to uphold public safety standards. Strategy:
- Review and implement the Shire of Northam Community Safety Action: and Crime Prevention Plan

## Financial / Resource Implications

N/A

#### Legislative Compliance N/A

**Policy Implications** N/A

Stakeholder Engagement / Consultation N/A

**Risk Implications** N/A

OFFICER'S COMMENT

Page | 13

Page | 86





By reducing the frequency of the Committee meetings from bi-monthly to quarterly and increase the email contact, the pressure on the Committee members may be reduced and attendance at meetings increased.

Setting a new day and time for the meetings based on the availability of the committee may also increase meeting attendance.

Improvement ideas?

#### DISCUSSION

Mr Ross Rayson advised that the past few meetings have not reached a quorum and therefore reducing the frequency of meetings or changing the time and day of the meetings may increase attendance at meetings.

Mr Denis Beresford queried whether it would be possible to have members of the Committee available at community events (such as markets) to increase the awareness of the Committee within the community. SGT Jamie Cresswell advised that the Wundowie Police would be interested in being involved in this. Mr Cliff Simpson advised that this approach has been quite successful for the RoadWise Committee.

Mrs Michelle Blackhurst advised that it is important for the community to know that this is not just a Shire of Northam initiative and that all agencies represented on the Committee are known. Mr Ross Rayson advised that a marketing campaign for the Committee can be developed and implemented.

RoadWise Committee meetings are every third Tuesday of the month at 11am. Mr Ross Rayson suggested scheduling the next meeting following this meeting on the 16<sup>th</sup> of October at 12noon and then bi-monthly following that.

RECOMMENDATION

Minute No: CSC.044

That Council accept that the next Community Safety Meeting be held on Tuesday the 16th of October at 12noon and are held bi-monthly following this.

Moved: Mr Greg Bentley Seconded: SGT Jamie Cresswell

CARRIED 7/0

Page | 14

Page | 87





### 6. GENERAL BUSINESS

Hon. Mia Davies MLA received a letter of complaint addressing the safety issues in Bernard Park. Mrs Michelle Blackhurst has responded, advising of the Community Safety Committees proposed actions.

 Mrs Michelle Blackhurst has been working with the Shire of Northam's Engineering Department to have signs installed in Bernard Park advising of the penalties for drinking in a public place. SSGT Geoff Dickson to provide correct wording.

#### DISCUSSIONS

Mrs Michelle Blackhurst advised that the signs are currently being installed in Bernard Park. Mr Ross Rayson advised that the public access to power in the Sound Shell has been removed.

### 7. URGENT BUSINESS APPROVED BY PERSON PRESIDING OR BY DECISION

Mr Denis Beresford queried whether Council had allocated a budget for Lock and Light in the 2018/19 budget. Mrs Michelle Blackhurst advised that a budget had not been allocated for Lock and Light, however the amount has been reallocated to a Community Safety budget.

Cr Julie Williams thanked Mrs Michelle Blackhurst for all her efforts as part of the Community Safety Committee.

### 8. DATE OF NEXT MEETING

Tuesday 16<sup>th</sup> of October 2018 at 12noon.

### 9. DECLARATION OF CLOSURE

There being no further business, Chairperson Cr Julie Williams declared the meeting closed at 3:07pm.

"I certify that the Minutes of the Community Safety Committee meeting held on 16 February 2018 have been confirmed as a true and correct record."

Chairperson

Date





### 11.3 LOCAL EMERGENCY MANAGEMENT COMMITTEE MEETING HELD ON 20 SEPTEMBER 2018

Receipt of Minutes:

### RECOMMENDATION

That Council receive the minutes from the Local Emergency Management Committee meeting held on 20 September 2018.

Adoption of Recommendations:

### RECOMMENDATION

That Council approach SERCO, Department of Border Protection and Department of Defence to undertake a desktop exercise for a bush fire incident at Yongah Hill Immigration Detention Centre and surrounds.



Attachment 1



Shire of Northam Heritage, Commerce and Lifestyle

# Shire of Northam

Minutes

Local Emergency Management Committee

20 September 2018







### DISCLAIMER

This agenda has yet to be dealt with by the Council. The Recommendations shown at the foot of each item have yet to be considered by the Council and are not to be interpreted as being the position of the Council. The minutes of the meeting held to discuss this agenda should be read to ascertain the decision of the Council.

In certain circumstances members of the public are not entitled to inspect material, which in the opinion of the Chief Executive Officer is confidential, and relates to a meeting or a part of a meeting that is likely to be closed to members of the public.

No responsibility whatsoever is implied or accepted by the Shire of Northam for any act, omission, statement or intimation occurring during Council or Committee meetings.

The Shire of Northam disclaims any liability for any loss whatsoever and howsoever caused arising out of reliance by any person or legal entity on any such act, omission or statement of intimation occurring during Council or Committee meetings.

Any person or legal entity who acts or fails to act in reliance upon any statement, act or omission made in a Council or Committee meeting does so at that person's or legal entity's own risk.

In particular and without derogating in any way from the broad disclaimer above, in any discussion regarding any planning application or application for a licence, any statement or intimation of approval made by any member or Officer of the Shire of Northam during the course of any meeting is not intended to be and is not taken as notice of approval from the Shire of Northam.

The Shire of Northam advises that anyone who has any application lodged with the Shire of Northam must obtain and should only rely on <u>WRITTEN CONFIRMATION</u> of the outcome of the application and any conditions attaching to the decision made by the Shire of Northam in respect of the application.

The Shire of Northam advises that any plans or documents contained within this agenda may be subject to copyright law provisions (Copyright Act 1968, as amended) and that the express permission of the copyright owner(s) should be sought prior to their reproduction. It should be noted that copyright owners are entitled to take legal action against any persons who infringe their copyright. A reproduction of material that is protected by copyright may represent a copyright infringement.





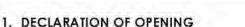


### Contents

1.	DEC	LARATIC	ON OF OPENING	4
2.	ATTE	NDANC	CE	4
	2.1	APOLO	DGIES	4
3.	DISC		E OF INTERESTS	4
4.	CO	FIRMAT	TION OF MINUTES	5
	4.1	COMM	AITTEE MEETING HELD 15 MARCH 2018	5
5.	CO	MMITTEE	REPORTS	5
	5.1	Agend	cy Reports and ISG Activations	5
	5.2	Updat	es / Items for Discussion from Members	6
		5.2,1	Emergency Evacuation arrangements for Yongah Hill	6
	5.3	Corres	pondence	8
6.	MOTIONS OF WHICH PREVIOUS NOTICE HAS BEEN GIVEN			8
7.	URGENT BUSINESS APPROVED BY PERSON PRESIDING OR BY DECISION8			
8.	SCHEDULED MEETINGS			
9.	DECLARATION OF CLOSURE			







The Shire President, Cr C R Antonio declared the meeting open at 5:32pm.

### 2. ATTENDANCE

### Voting Members:

Shire of Northam President Shire of Northam Local Recovery Coordinator Executive Manager Development Services Community Emergency Services Manager WA Police (Local Emergency Coordinator) WA Police (Local Emergency Coordinator) Department of Communities Northam Regional Hospital

### Non-voting Members:

WA Police Department of Primary Industries & Regional Development Australian Defence Force St John Ambulance Western Power

2.1 APOLOGIES Western Power

SEMC Secretariat Main Roads WA Wheatbelt Northam Airport Department of Fire and Emergency Service Public Health Nurse

### 3. DISCLOSURE OF INTERESTS

Nil.

Page | 93

Josh Smith entered the meeting at 3:05pm.

Jennifer Lee entered the meeting at 3:06pm.

Chris Antonio

Chadd Hunt Brendon Rutter Geoff Dickson Jamie Cresswell Jo Spadaccini Jennifer Lee at 3:06pm

Roy George

Josh Smith at 3:05pm Damian Powell Neil Robinson Brian Smith

Charlie Baxter Nathan McMahon Yvette Grigg Gren Putland Errol Croft Colin Brown Anne Foyer







### 4. CONFIRMATION OF MINUTES

4.1 COMMITTEE MEETING HELD 15 MARCH 2018

**RECOMMENDATION / COMMITTEE DECISION** 

Minute No: LEMC.41

Moved: Geoff Dickson Seconded: Jennifer Lee

That the minutes of the Local Emergency Management Committee meeting held 15 March 2018 be confirmed as a true and correct record of that meeting.

CARRIED 7/0

### 5. COMMITTEE REPORTS

### 5.1 Agency Reports and ISG Activations

For the committee to receive reports from agencies and discuss any issues on any emergencies that occurred since the previous meeting held on 15 March 2018.

Agencies listed may include: Shire of Northam Bush Fire Brigades, Northam SES, Northam Police, Wundowie Police, DFES, and Northam Hospital.

Reports were provided as follows:

### Northam Hospital

- Raised that the redevelopment has caused some issues.
- The Ambulance wing is due to open on 4 October 2018 with the Emergency Department and Theatre to be determined.
- Activity has been high in the Emergency Department.

Department of Primary Industries & Regional Development

- Raised that there have been a number of diseases they have been a number of pest, weeds and diseases.
- May become involved in the strawberries issue which is new to them as they have never dealt with sabotage of agriculture. Department of Health will likely take the lead as it is a public health issue and their role will be from an industry recovery point of view.

### Shire of Northam







- Discussed the Bush Fire Risk Management Program and the process being undertaken to identify land and reserves at risk. Once identified funding will be sourced to undertake work to manage the risk.
- Resource to Risk process is underway with the Brigades to identify the risks in their districts.

#### Wundowie Police

 Raised that there is a push to undertake exercises with other agencies, specifically for plane crash.

Northam Police

- Roy George was introduced as acting in Geoff Dickson's role, this was expected to be for a reasonable period of time until a permanent replacement has been recruited.
- Further discussed an exercise being undertaken and highlighted that a table top exercise was recently undertaken for the Balloon Championships.

#### Department of Defence

• Outlined that they are ready for the upcoming bush fire season.

#### Department of Communities - Child Protection & Family Support

- Advised that some desktop exercises with scenarios have been undertaken in Bruce Rock through the Local Government.
- Jo Spadaccini advised that she is being seconded to Perth. She is unsure who will be undertaking her role, however is likely that she will be 'floating' between these. An update will be provided once this is available.

### Western Power

Advised that it is business as usual.

#### St John Ambulance

 Raised that there is also a push for exercises with desktop exercises being undertaken annually.

### 5.2 Updates / Items for Discussion from Members

Nil.

### 5.2.1 Yongah Hill Detention Facility - Shire of Northam

The 2018 bushfire season is almost here, and with the recent incident at the Yongah Hill Detention Facility, Council staff believe that a review of the facilities emergency evacuation procedures should be undertaken should the facility







become under threat of bush fire or other emergency that requires evacuation.

It is understood that the facility now holds predominantly 501 detainees, that are either visa over stayers, or individuals that are awaiting their appeals process after terms of incarceration. Council staff are requesting information from the facility managers SERCO of what procedures are in place should the facility need to be evacuated, and if so how and where will the evacuation take place.

In the event of a mass evacuation during a declared level 2 or 3 emergency, the community welfare centre closest to the facility would be the Shire of Northam Recreation centre.

With this also being the evacuation point for the general public, it is important to understand what protocols and procedures are in place for the protection of both the detainees and the members of the public, and also the personnel who will be running the evacuation centre.

Is there a documented procedure that would identify a management plan for this scenario?

Discussion

- It was raised that we were unable to get a response for a representative from the Yongah Hill Immigration Detention Centre to attend the meeting.
- It was discussed that it needs to be clarified in relation to whether they should be involved and the committee/organisations of this committee aware of the procedures and their involvement if an incident occurs.
- Advice was provided that it is understood that there are contingency plans in place however these were not provided.
- Discussed that efforts should be made to identify a contact and representative to attend these meetings.
- Discussion was held around whether evacuation would occur in an incident or if they would remain on site. It was raised that there is a large buffer zone and currently the ability to relocate within the complex (dependent on the incident).
- The Police confirmed that the Northam Police may initially respond and support with the Perth/State Police however is the responsibility of the Australian Federal Police (State provides support). It was raised that they assist to restore order however do not take control of the incident.
- Other agencies confirmed that support is provided as required.







COMMITTEE DECISION

Minute No: LEMC.42

Moved: Geoff Dickson Seconded: Jennifer Lee

That Council approach SERCO, Department of Border Protection and Department of Defence to undertake a desktop exercise for a bush fire incident at Yongah Hill Immigration Detention Centre and surrounds.

CARRIED 7/0

### 5.3 Correspondence

IN:

1. Nil.

OUT:

1. Minutes from the Local Emergency Management Committee meeting held on 15 March 2018.

### 6. MOTIONS OF WHICH PREVIOUS NOTICE HAS BEEN GIVEN

Nil.

7. URGENT BUSINESS APPROVED BY PERSON PRESIDING OR BY DECISION

Nil.







### 8. SCHEDULED MEETINGS

Meeting schedule 2018:

15th	March	LEMC & LRCC
21s†	June	LEMC & LRCC
20th	September	LEMC & LRCC
6th	December	LEMC & LRCC

It was raised that the December meeting would be a good opportunity to further discuss the exercises.

### 9. DECLARATION OF CLOSURE

There being no further business the Presiding Member, Cr C R Antonio declared the meeting closed at 3:40pm.

"I certify that the Minutes of the Local Emergency Management Meeting held on 20 September 2018 have been confirmed as a true and correct record."

Presiding Member

Date





### 12. OFFICER REPORTS

### 12.1 **CEO'S** Office

### RECOMMENDATION

That Council raise agenda item 12.1.1 - Communications and Social Media Policy from the table.

### 12.1.1 Communications and Social Media Policy

Address:	N/A
Owner:	N/A
File Reference:	2.3.1.2
Reporting Officer:	Alysha Maxwell
	Executive Assistant - CEO
Responsible Officer:	Jason Whiteaker
	Chief Executive Officer
Voting Requirement	Simple Majority
Press release to be	No
issued:	

### BRIEF

For Council to consider adopting a Communications and Social Media Policy.

### ATTACHMENTS

Attachment 1: Draft Communications and Social Media Policy.

### BACKGROUND / DETAILS

This policy has been developed to provide a framework and guidance to Elected Members and staff in respect to communication and social media.

Social media use and misuse is becoming increasingly prevalent in the community, with Local Governments similarly experiencing increasing incidents where cyber communications negatively impact Local Government operations and governance as well as the health and safety of Elected Members and employees.

WALGA has provided a policy template which the recommended policy has been based upon.





This policy was presented to the Ordinary Council meeting held on 15 August 2018 where the matter was laid on the table. A workshop has since been held on 23 August 2018 for the draft policy where a number of Elected Members attended. Since the workshop, amendments have been made to the policy and these are marked accordingly to identify the changes since being presented to Council on 15 August 2018.

### CONSIDERATIONS

Strategic Community / Corporate Business Plan

Theme Area 6: Governance & Leadership

- Outcome 6.2: Residents and other stakeholders are actively listened to and their input into decision-making processes is valued.
  - Effective and efficient two-way communication between the Shire of Northam and stakeholders;
- Outcome 6.3: The Shire of Northam council is a sustainable, responsive, innovative and transparent organisation.
  - Implement systems and processes which deliver quality outcomes for our community;
  - Improve community access to information to ensure they are able to be informed of our activities; and
  - Encourage active community participation in our local government.

Financial / Resource Implications Nil.

Legislative Compliance

Shire of Northam Standing Orders Local Law.

Local Government (Rules of Conduct) Regulations 2007.

State Records Act 2000 - SRC Standard 8 – Managing Digital Information.

Policy Implications

This policy would be associated with Council's Code of Conduct.

Stakeholder Engagement / Consultation

WALGA's resources/policy template has been finalised through feedback and advice from local governments.

The Shire of Northam has not undertaken any engagement or consultation in relation to the draft policy.

Risk Implications

There is currently no guidance in relation to communication and social media which increases the risk of negatively impacting the local government. This





policy would assist in maintaining good governance practices when communicating with the community and also minimise any potential risk.

### OFFICER'S COMMENT

Given the significant increase of social media usage over past years and potential risks where communication may negatively impact local government operations and governance as well as the health and safety of Elected Members and employees, Officers are recommending that Council adopt a policy to provide some guidance around this area.

RECOMMENDATION

That Council adopt Policy G1.9 - Communications and Social Media Policy as presented in Attachment 1 of this report.





Attachment 1

Shire of Northam Planning Policy Manual (Section I) Policy G1.9 Communications and Social Media Policy

## GOVERNANCE

### G1.9 Communications and Social Media Policy

Responsible Department	CEO Office
Resolution Number	твс
Resolution Date	15/08/2018
Next Scheduled Review	2020
Related Shire Documents	Shire of Northam Standing Orders Local Law.
Related Legislation	Local Government (Rules of Conduct) Regulations 2007. State Records Act 2000 - SRC Standard 8 – Managing Digital Information.

### OBJECTIVE

This policy establishes protocols for the Shire of Northam's official communications with our community to ensure the Shire of Northam is professionally and accurately represented and to maximise a positive public perception of the Shire of Northam.

### SCOPE

This policy applies to:

- 1. Communications initiated or responded to by the Shire of Northam with our community; and
- Council Members when making comment in either their Shire of Northam role or in a personal capacity.

### POLICY

### 1. Official Communications

The purposes of the Shire of Northam's official communications include:

- · Sharing information required by law to be publicly available.
- · Sharing information that is of interest and benefit to the Community.
- · Promoting Shire of Northam events and services.
- Promoting Public Notices and community consultation / engagement opportunities.
- Answering questions and responding to requests for information relevant to the role of the Shire of Northam.







 Receiving and responding to community feedback, ideas, comments, compliments and complaints.

The Shire of Northam's official communications will be consistent with relevant legislation, policies, standards and the positions adopted by the Council. Our communications will always be respectful and professional.

The Shire of Northam will use a combination of different communication modes to suit the type of information to be communicated and the requirements of the community or specific audience, including:

- Website;
- Advertising and promotional materials;
- Media releases prepared for the Shire President and/or Chief Executive Officer, to promote specific Shire of Northam positions;
- Social media; and
- Community newsletters, letter drops and other modes of communications undertaken by the Shire's Administration at the discretion of the Chief Executive Officer.

### 2. Speaking on behalf of the Shire of Northam

The Shire President is the official spokesperson for the Shire of Northam and may represent the Shire in official communications, including; speeches, comment, print, electronic and social media. [s.2.8(1)(d) of the Local Government Act 1995]

 Where the Shire President / Mayor is unavailable, the Deputy Shire President may act as the spokesperson.
 [s.2.9 and s.5.34 of the Local Government Act 1995]

The CEO may speak on behalf of the Shire of Northam, where authorised to do so by the Shire President. [s.5.41(f) of the Local Government Act 1995]

The provisions of the *Local Government Act 1995* essentially direct that only the Shire President, or the CEO if authorised, may speak on behalf of the Local Government. It is respectful and courteous to the office of the Shire President to refrain from commenting publicly, particularly on recent decisions or contemporary issues, until such time as the Shire President has had opportunity to speak on behalf of the Shire of Northam. Elected Members commenting publicly are able to do so in accordance with Section 7 of this policy and once the Shire President has had the opportunity to speak on behalf of the Shire (if applicable). Reference should be made to reports within the Council agenda/minutes to ascertain whether an official media release will be issued for a particular matter prior to commenting publicly.

Communications by Council Members and employees, whether undertaken in an authorised official capacity or as a personal communication, must not:





- · bring the Shire of Northam into disrepute,
- compromise the person's effectiveness in their role with the Shire,
- · imply the Shire's endorsement of personal views,
- imply the Council Member or employee is speaking on behalf of the Shire, unless authorised to do so; or
- · disclose, without authorisation, confidential information.

Social media accounts or unsecured website forums must not be used to transact meetings which relate to the official business of the Shire of Northam.

Council member communications must comply with the Code of Conduct and the Local Government (Rules of Conduct) Regulations 2007.

#### 3. Responding to Media Enquiries

All enquiries from the Media for an official Shire of Northam comment, whether made to an individual Council Member or Employee, must be directed to the CEO or a person authorised by the CEO. Information will be coordinated to support the Shire President or CEO (where authorised) to make an official response on behalf of the Shire of Northam.

Council Members may make comments to the media in a personal capacity – refer to clause 7.1 below.

#### 4. Website

The Shire of Northam will maintain an official website, as our community's on-line resource to access to the Shire's official communications.

#### 5. Social Media

The Shire of Northam uses Social Media to facilitate interactive information sharing and to provide responsive feedback to our community. Social Media will not however, be used by the Shire to communicate or respond to matters that are complex or relate to a person's or entity's private affairs.

The Shire of Northam maintains the following Social Media accounts:

- Shire of Northam Facebook: www.facebook.com/shireofnortham
- Shire of Northam Instagram: www.instagram.com/shireofnortham
- Visit Northam Facebook: www.facebook.com/visitnortham
- Visit Northam Instagram: www.instagram.com/visitnortham
- Libraries Facebook: www.facebook.com/northamlibrary
- Rec Centre Facebook: www.facebook.com/northamrecreationcentre
- Pools Facebook: www.facebook.com/search/top/?g=shire%20of%20northam%20aquatics





- Shire Youtube:
  - https://www.youtube.com/channel/UC39z1LW\_yJoHgX27vOnKOow
- Bilya Koort Boodja Centre for Nyoongar Culture and Environmental Knowledge: www.facebook.com/bkbcentre

The Shire of Northam may also post and contribute to Social Media hosted by others, so as to ensure that the Shire's strategic objectives are appropriately represented and promoted.

The Shire actively seeks ideas, questions and feedback from our community however, we expect participants to behave in a respectful manner. The Shire of Northam will moderate its Social Media accounts to address and where necessary delete content deemed to be:

- · Offensive, abusive, defamatory, objectionable, inaccurate, false or misleading;
- · Promotional, soliciting or commercial in nature;
- Unlawful or incites others to break the law;
- Information which may compromise individual or community safety or security;
- Repetitive material copied and pasted or duplicated;
- Content that promotes or opposes any person campaigning for election to the Council, appointment to official office, or any ballot;
- Content that violates intellectual property rights or the legal ownership of interests or another party; and
- Any other inappropriate content or comments at the discretion of the Shire.

Where a third party contributor to a Shire of Northam's social media account is identified as posting content which is deleted is accordance with the above, the Shire may at its complete discretion block that contributor for a specific period of time or permanently.

#### SHIRE PRESIDENT SOCIAL MEDIA OFFICIAL ACCOUNTS

The Shire of Northam supports the Shire President in using official social media account/s to assist the Shire President in fulfilling their role under section 2.8 of the *Local Government Act*, to speak on behalf of the Local Government. The content will be administered and moderated in accordance with this policy.

These official Shire of Northam accounts must not be used by the Shire President for personal communications.

#### USE OF SOCIAL MEDIA IN EMERGENCY MANAGEMENT AND RESPONSE

The Shire of Northam will use the following channels to communicate and advise our community regarding Emergency Management:

Facebook;





- Instagram; and
- Twitter.

### 6. Record Keeping and Freedom of Information

Official communications undertaken on behalf of the Shire of Northam, including on the Shire's Social Media accounts and third party social media accounts must be created and retained as local government records in accordance with the Shire's Record Keeping Plan and the *State Records Act 2000*. These records are also subject to the *Freedom of Information Act 1992*.

Council Member communications that relate to their role as a Council Member are subject to the requirements of the Shire's Record Keeping Plan and the *State Records Act 2000*. Council Members are responsible for transferring these records to the Shire's administration. Council Member records are also subject to the *Freedom of Information Act 1992*.

#### 7. Personal Communications by Elected Members

Personal communications and statements made privately; in conversation, written, recorded emailed, texted or posted in personal social media, have the potential to be made public, whether intended or not.

On the basis that personal or private communications may be shared or become public at some point in the future, Council Members should ensure that their personal or private communications do not breach the requirements of this policy, the Code of Conduct and the *Local Government (Rules of Conduct) Regulations 2007*.

#### COUNCIL MEMBER STATEMENTS ON SHIRE MATTERS

A Council Member may choose to make a personal statement publicly on a matter related to the business of the Shire of Northam.

Any public statement made by a Council Member, whether made in a personal capacity or in their Local Government representative capacity, must:

- Clearly state that the comment or content is a personal view only, which does not necessarily represent the views of Shire of Northam.
- 2. Be made with reasonable care and diligence;
- Be lawful, including avoiding contravention of; copyright, defamation, discrimination or harassment laws;
- 4. Be factually correct;
- 5. Avoid damage to the reputation of the local government;
- 6. Not reflect adversely on a decision of the Council;





- Not reflect adversely on the character or actions of another Council Member or Employee;
- Maintain a respectful and positive tone and not use offensive or objectionable expressions in reference to any Council Member, Employee or community member.

A Council Member who is approached by the media for a personal statement may request the assistance of the CEO.

Comments which become public and which breach this policy, the Code of Conduct or the *Local Government (Rules of Conduct) Regulations 2007*, may constitute a minor breach of the *Local Government Act 1995* and may be referred for investigation.





### 12.1.2 Petition received at Council Forum Meeting held on 12 September 2018

Address:	N/A
Owner:	N/A
Applicant:	N/A
File Reference:	
Reporting Officer:	Jason Whiteaker
	Chief Executive Officer
Responsible Officer:	Jason Whiteaker
	Chief Executive Officer
Officer Declaration of	Impartiality, the subject of the petition is linked to the
Interest:	performance of the Chief Executive Officer
Voting Requirement:	Simple Majority
Press release to be	Yes
issued:	

### BRIEF

For Council to determine the action to take in relation to the petition which was received at the Council Forum meeting held 12 September 2018 and contained within the Forum Notes and minutes of the Ordinary Council meeting held on 19 September 2018.

### ATTACHMENTS

Attachment 1: Community meeting minutes (provided as a separate attachment to this agenda and minutes).

Attachment 2: Petition.

### BACKGROUND / DETAILS

A petition is a request for action from the community. It informs Council in a public way of the views of a section of the community and serves as a means of placing community concerns before Council.

A petition was presented by Brian Daniels on behalf of a number of community members at the Council Forum meeting held on 12 September 2018. The petition was against the Shire of Northam rate increase and the inadequate performance of the Shire of Northam in Bakers Hill, Wundowie, Clackline, Grass Valley and Spencers Brook.

At the Council Forum meeting, the Shire President accepted the petition as the Council is unable to formally receive a petition at a Forum meeting as it is not a decision making forum. It was advised at the Forum that a formal report will



be presented to Council to determine the course of action to take in relation to the matters raised within the petition.

CONSIDERATIONS

Strategic Community / Corporate Business Plan <u>Theme Area 6 Governance & Leadership</u>

Outcome 6.1: The Shire of Northam is recognised as a desirable place to live and residents are proud to live here.

Objectives:

- Positive internal and external perceptions about the Shire of Northam;
- Foster a sense of community pride.
- Outcome 6.2: Residents and other stakeholders are actively listened to and their input into decision-making processes is valued.

Objectives:

- Decisions made by the Shire of Northam are communicated and the reasoning clearly articulated to residents and stakeholders;
- Complaints are heard and resolved transparently;
- Effective and efficient two-way communication between the Shire of Northam and stakeholders.

Outcome 6.3: The Shire of Northam council is a sustainable, responsive, innovative and transparent organisation.

Objectives:

- Provide outstanding customer service;
- Ensure robust financial management;
- Implement systems and processes which deliver quality outcomes for our community;
- Maintain a high standard of corporate governance;
- Improve community access to information to ensure they are able to be informed of our activities;
- Encourage active community participation in our local government;
- Undertake our regulatory roles in a safe, open, accountable and respectful manner;

Outcome 6.4: The Elected Members of the Shire of Northam provide accountable, strong and effective community leadership.

Objectives:





- Open, accountable and effective decision making;
- Be a valued member and leader in our regional context;
- Develop clear policy settings to guide our organisation and community;
- Ensure effective and well-utilised long term planning.

Financial / Resource Implications Nil.

Legislative Compliance

The Local Government Act 1995 and subsidiary legislation doesn't provide any guidelines in relation to dealing with petitions. Details around the requirements and process for petitions is commonly included within the local governments Standing Orders Local Law, however the Shire of Northam's Standing Orders Local Law 2008 does not include guidelines in relation to petitions.

The Local Law has recently been subject to a review which will result in the local law being repealed and a new local law being made. The proposed new local law includes details relating to petitions however as this process is still underway, the draft local law cannot be enforced.

The petition itself covers a number of key areas, these include;

- Being against recent rate increases;
- Inadequate performance in Bakers Hill, Grass Valley, Wundowie, Clackline and Spencers Brook.
  - Citing that the residents in these areas receive limited or no benefit from the Shire other that rubbish pickups;
  - Citing roads in bakers hill and surrounding districts are in a deplorable state with large pot holes not being addressed and damaging vehicles
  - o Non-existent and dangerous road verges
  - Issues with drainage in and around Bakers Hill, false promises being made at Community meetings and a lack of action being taken
  - Lack of confidence in the Shire CEO to perform his duties in a satisfactory and adequate manner, stating he should be taken to task to explain why he has chosen to increase rates with no intention of increasing services to Bakers Hill and other town sites within the Shire of Northam

Policy Implications Nil.

Stakeholder Engagement / Consultation Nil.

**Risk Implications** 





#### • Financial – Moderate

Petition is intimating that the rating methodology be adjusted back rural residential properties being rated on their unimproved value. This would represent a significant challenge for the Council and potentially result in a significant increase to rating within other segments of the community – or a reduction in Council expenditure to offset any lost revenue which would have a flow on loss of services.

• Health & Safety – Low

Element of risk in relation to the general issues raised, however not considered significant as they are 'general' in nature. In the event more specific condition related risks are identified (such as poor road condition), this would result in the level of risk being increase

Mitigation – Council has a robust system and process in place for recording, assessing and actioning specific concerns emanating from asset condition.

• Reputational – Moderate

The petition has already been publicised and it is evident that the group intend to further develop the public profile. This being the case there is a moderate risk of ongoing reputational damage.

Mitigation – Issues and claims need to be responded to appropriately, which is occurring as part of this report. Council would be advised to ensure that its view is being heard by the general community and that it responds appropriately to any claims against the Council. Council should engage with 'interest' groups such as this one to ensure a clear understanding of the issues raised, their validity and any expectations in terms of outcomes.

• Service interruption – High

The issues around drainage have caused a significant impact to the Councils general service delivery as a result of an increased focus and recent storm damage.

Mitigation – staff are cognisant of ensuring our resources are managed as effectively as possible and in line with Council expectations (established though asset management plans and budgets). Staff will continue to monitor.

 Compliance – Low Council is compliant with its statutory obligations

Mitigation – matter has been reviewed internally to ensure compliance with Act and regulation requirements.



- Property N/A
- Environmental N/A

# OFFICER'S COMMENT

The following information is provided to clarify the major issues being raised;

1. Recent rate increases;

Council approved a general 2.5% rate increase in the 2018/19 budget. This was 1% less than the increase identified in the Councils long term financial plan.

A change in method of valuation in some areas from UV to GRV has occurred and this has obviously created some angst in the community. However, these changes were to address anomalies within the rating system and were widely advertised to the community – and at that point in time, Council received minimal negative feedback. This decision was first made by Council in 2010, and then approved for final implementation by Council in 2015 (August 19, 2015).

To manage the increases for properties transitioning from UV to GRV, the Council resolved in July 2016 to phase the increases in over three years (2018 being the last increase).

- 2. Inadequate performance in Bakers Hill, Grass Valley, Wundowie, Clackline and Spencers Brook.
  - a. Citing that residents in these areas receive limited or no benefit from the Shire other that rubbish pickups;

This notion is not supported.

Local Government rating is not developed on a fee for service basis. The rating system is structured around the capacity of an individual to pay, based on the framework provided for in the Local Government Act 1995. This framework requires rating to be established based on either gross rental value of unimproved value, these valuations are established independent of Council by the Valuer General. Council then establishes a rate in the dollar and applies this to the valuation.

There are a range of costs incurred by a local government which are required from a statutory perspective and hence individual ratepayers may feel they are not receiving a direct benefit.





In terms of the specific spend in the Bakers Hill/Wundowie area the following information sourced from the Councils current annual budget highlights the significant 'spend' in these area's;

(Note: the above it not presented as an exhaustive list, it is merely an indication of the commitment Council has to these areas. No consideration was given to general maintenance undertaken on roads, footpaths, or reserve).

b. Citing roads in Bakers Hill and surrounding districts are in a deplorable state with large pot holes not being addressed and damaging vehicles

Not supported by recent staff inspections or results of biannual road condition assessment undertaken independently on behalf of the Shire of Northam).

c. Non-existent and dangerous road verges

Difficult to respond to without specific detail. It is acknowledged that keeping on top of road verges throughout the entire Shire is



a challenge with over 1,500kms of verge in the Shire. In the rural areas, the Shire of Northam has however shown its commitment by increasing its staff resource and implementing a rural verge crew and a drainage crew for the first time.

d. Issues with drainage in and around Bakers Hill, false promises being made at Community meetings and a lack of action being taken

Not supported. Attached are the minutes of each community meeting held in these areas. Every outcome or action identified in the meetings is recorded in the internal customer request system for action.

If this reference is being made in relation to drainage concerns in these areas, staff have always been very clear that to resolve the issues associated with drainage in some rural residential subdivisions would take a considerable period, given evidence suggests these issues have been in place for, in some cases, 25 years. The Council over the last 2-3 years, on being made aware of the concerns, has taken significant action and committed significant resources to address drainage concerns. This has also included corresponding with landowners in writing, through meeting and verbally.

After community meetings, staff correspond formally with progress associations to highlight the main points coming from the meeting. These notes are also placed on Councils website.

e. Lack of confidence in the Shire CEO to perform his duties in a satisfactory and adequate manner, stating he should be taken to task to explain why he has chosen to increase rates with no intention of increasing services to Bakers Hill and other town sites within the Shire of Northam

It is not the Chief Executive Officers decision to increase or decrease rates, this is the responsibility of the Elected Council.

In relation to the services in Bakers Hill and other townsites, the notion that these areas are not being supported is not considered valid. This is evidenced with the expenditure outline provided above. In addition to this the Council, for the first time, is taking its Council meetings into these areas to provide greater access to Council decision making. The Council over the last three years has been holding biennial community meetings in these areas to hear concerns and garner input from these communities also. In



addition, the Shire of Northam is now also providing opportunity for ratepayers to pay rates at the Wundowie Library, and for the first time in over 15 years the Council has been engaging with these communities to develop clear Community Plans, which are now guiding Councils budget decisions in these areas. As one, of many, outcomes of the Community plans the Shire of Northam is offering access to heavily subsidised public transport into Northam from these areas, as well as assisting Wundowie Progress Association with planning around a potential \$1.5m community space.

#### RECOMMENDATION

That Council responds to the petition by advising that;

- Council acknowledges the significant increase in rates over the past three years for some 900 rural residential properties because of transitioning these properties from unimproved valuations to gross rental valuations;
- 2. Council will not be altering the current method of rating rural residential properties by their Gross Rental Value;
- 3. Council <u>does not</u> support the notion that the areas of Bakers Hill, Grass Valley, Wundowie, Clackline and Spencers Brook are not being supported.
- 4. Council encourages members of the community to register issues or work requests through the appropriate channel, being the Council customer request system (ICS).

Page | 116



Attachment 2

# PETITION TO SHIRE OF NORTHAM CALLING FOR A

# REVIEW OF THE RATES SYSTEM

12<sup>TH</sup> SEPTEMBER 2018



#### SIGN THIS PETITION AGAINST THE SHIRE OF NORTHAM RATES INCREASE AND THE INADEQUATE PERFORMANCE OF THE SHIRE OF NORTHAM IN BAKERS HILL, WUNDOWIE, CLACKLINE, GRASS VALLEY, SPENCERS BROOK

We the residents of the Shire of Northam whose names appear below, petition the Shire of Northam in respect to the vast increase in Rates for the 2018-2019 period. The rate increase is totally out of all proportion and it is essential that the method of rate evaluation be reviewed on a priority basis.

The residents of Bakers Hill and surrounding districts receive little or no benefit from the Shire apart from the collection of garbage bins which are paid for separately in the rates.

In the town site of Bakers Hill the roads are in a deplorable state with large potholes not being addressed and left to damage vehicles.

The road verges are in most cases non-existent and where they do exist are in a dangerous state. There are no footpaths or street lights but we are classified as Rural/Residential and the rates are based on our properties being rated Urban which they are not.

It is in our opinion that the Shire has not acted in the interests of the residents of the Shire, in particular to the problems of drainage in the town site of Bakers Hill and surrounding districts. Community meetings have been held which has only resulted in false promises being made with no action being taken to address the complaints raised at these meetings.

We therefore give notice that the residents of Bakers Hill and surrounding town sites no longer have any confidence in the Shire's CEO to perform his duties in a satisfactory and adequate manner and that he should be taken to task to explain why he has chosen to increase the rates while knowing that there was no intention to provide services to Bakers Hill and other town sites within the Shire of Northam.





Name	Address	Phone	Signature or Name	Email
L. FELSTED	TRUE WUNDOW	0417244204	Hagen &	
A. Sikaloski	264 COATES Boad Wundowic		Alex Shadash	
molbray	42 lobelin Ave wundowie	0437815407	t	in the second second
K. BOOTHET	PO BOX 486 WWNDOWIE	0439998399	KKboothey	
T MAHONY	PO BOF 3 WUNDOWIE		7 Maling	-
K-Williams	78 Hover Crs	0498121523	Dillas	
Ashanon	Contes for the largers Hill		al	
SBROOM	OLIVE LA	041793191	183	-
H.Overall	67 Horea	047517190	HOW	
T. Rogurs	84 Kuvingan B WUNDOWY		ARX /	tamia. vager , Dbigrand - 100
SCONE	CROWORK	0 848346	Kit	0 0
PAGALUSION	18 BURGAT AU	ai33380698	All I	1
HAWKE	HAWKE AVENU	0437156253	Altente -	hawkeyes a westnet.c
KColton	14 Orchid	0400488163	Æ.	-
M. Ryan	ave	95727131	MA	1-1-1
D.Feigo	3 Crowes	0435034	flog	
Carten	2 Femile,	04221964	tan	<u> </u>
B. Cideman	55 Acute Hill courte Hill 1 LOBERIA AVE	95760775	2	
5 TINGLEY	NUNDONIE BQUALU PLC	0409077590	Panne lingly	
J.QUINSER	www.saul	95736575	R.	-
2. Bigweet		09-11226188		
Hawser	36 St Ceoinge St Bakesili	041996599	S S	
CISHDNNON	ROBAKERS TOSERD		Ci	
VACIESON		0400146660	N A	

-



Name	Address	Phone	Signature or Name	Email
REMARCEV	BAKETS HUR	043419749	20 Baldi	
	Bakes Hill			6
M. Blustist	BAKERSHUL	040894368	MAS	
?.Roberts	BAKERSHILL	0434893302	pipert.	
D. GALLOWAY	WUNDAWE	041998700	inf.	
DBiglin	4	0417933097	OB	
- BIALIN	11	040744057	LB.	
		0407917610	ef.	
Palsons	Bilich	0432 262546	the	1
D. OFILVIE	WINDOW/E	089513638	Dogline	/
2. JACKSON	BAKERS HILL	0417172382	yallow	
N. CUNNINGHAM	NUNDOW LE	0428025544	BA	
Klenadan	bythe	0400564399	to	$\geq$
Koyson	Nurdavie	OUZSBESSUE	40005	-
	Bakers Hill	040106248	7AKQoney	8
THORNTON	MUNDOWIN	0424055169	thornto()	
(. TURNER.	BakersHill	0417960292	Kh	Km. turner abigpord. 4
S. METCOVE	HUNDONE	0729200378	Altage	þ.
Schutbelle		0438943271		
U. STEVAL	BAKERS HILL			
I Yath	KUNDOWIE		7 0	
J. plussell	Wundowie	95736489	gR.	-
\$ Mossa	www.sarie	0407249040	V	
A Camedie Have	1 1 1 Toodyan	0400989 853	at -	



NAME		Phone 043/427	Sign	Email
Sargh Jackson	82 O'driscol St	399	E.C.	
Emma Sinclair	27 Tamavillo Court	0433115082	Sindair	-
Rymu Berkers	415 woyike Lise	0499785077	AB	-
Suban Mistane	155 Carlin Read		J. m. m. Show	2
Gloria Doroszenko	LOT 221 ALMONDAV	0407110451	Barrow	K
R. Doloszeniko	LOT 221 ALMENTS AV	0458 360 880	R. Solokark	Ð
L. VOSE	34 TAMARILLO LLT	0438003525	(Mbr)	BIGANU, COM
TEBSARY	27 GREENCO	0456301249	20 mg	
K GBSARY	27 99104599	0456 301248	Kves	-
KEW COUPER	100 ALMEND AUE	0428831082	Alaler	
B Couper	a e	a u	BCarport	
A. Hawser	36 St Cleange	0419065975	Cha	
B. Poulton	9 Vates Street, Bakers Hill	0432 345 179	BARD	Bridgette psyllon@
APOULTON	gynins st	95741387	(/	
M. ENFANTZS	78 BERRY Blow LD	0411078539	me	7
M. BONS	78BENLY Blow RD	11	×,	No.
5 BOTH	Lot 275 Gregogage	0401420330	ASTE	en.
G BOTM	41 CLOMA	Li 041200085	1 Help	
RETILLIOOK	HOCCHANHRY		Mart	
2. alexander	1	64142626		
L Canill		0400265917	10	
C. Hasser	KAR IZIHW	0437895552	19th	
IAN ROBALE	19 JORDI RD BAKERS HILL	0419594770	ACADE	>
DAVE BEECH.	LOT 355 CILENIMONE DR. BAKERS HILL	0446242846	Cardack	
WENDY JONES	59 Jose rd BAKERS HELL	0413300490	Mont	
ANDREW JONES	59 JOSERS BALARS MILL	0411369072	de	1



ANTHONY CALIDUGU	102 Jack Cord	0422 836	launamen	cunchuellace e wester con an
JEAN CAU DUd	102 Jose Rd	042777 5683	Trandud	jeandmeildlive . con. an
c.eus	205 ALMOND AVE	0438 212	Opini	caroline. ellis O hotmail.com.au
iondy Graham	322 Glenmore Dilve	0417994309	Sept	sanily, grahim & 10 yahiro, rein . an
Jack Grahow	322 Glemore Drive	0029 992 627	USIC	woolcarolow 83 @ yohoo .com as
K. Ishemail	TAMMA Rd	0417905665	KIL	kimbakeshillogual con.
VA Durit		0417970102	from	
J.WILTSHIRE.	196 AUNOND.	0447325442	putilla	-
h WILTSHIP	AUE ALMONY	0418938711	Landad	
RSmith	Atmond N	0+0027400	R	Dan
PBEAADELLOW	CHACKLINE	04585770080	AlexanDellow	acdellowodbigpord.com
	WAY LANDOWIE	0459217482	Perent	MRJENRNS QLIVE.COM.
K Wrigm	352 George Min	04170120126	A	Kieran Tobenetscope. net
SHolley	204 ALMAND AVEBAKASSINI	04213-142	83 F.	Shiely hall by Quahorcom AL
(Maid	256 Colon Rul Balen hin	0413360217	en	continuteral autout con
E HAINES	\$3 O'dliscoll St Barost	0418 931 500	Ethones	elizabeth johaines Thotmail c
N. FLANAGA	28 BRIDGEMAN ED B/IN-L	0410026068	aff	
BARRINT	92 Ledouse data	042246100	- DA	treamster quail ion
EGIBSON	169 OLD COACH	042774144	ga	lizmayiar@gmail.com
Y. Scrivener	12 O'Driscoilst Bakers Hill	0417 096839	0	Scriv 3@ bigpond.com
K. Turner	PO Box 593 Bakers Hill	0400040634	J41	paul. Kristy@hotmail.rom au
	(*)			
			_	
			1	



			EM ANCA	STAN
P. GLENNY	GREAT MWY	0407087004	PCGLENNYS HERTAGY	Plethur
S. Pratt	SOL Almoral Ave BHill	0408570596	Strainest & 10	ABOUL
6 Olsen	21.6 Almoral	0407129761	Byson Ewind	Bolsen
Rew Pratt	A4 Kanyabh KC S/HI'll	04179+3573	rational abajon	an Brall
Wal Prest	HU TOUSOG	Contraction of the second s	ration 1000 R	
A TALBOT	18 SURACY	0414961688		Ada
m/wall.	36 Rose ter Spancers Binok	0497 148777	bizzy bayze ma	los uprot
K PORTLOCK.	23 RAMONY CRT CLACKLINE	0123676516	fizzizsehonoil.	
W. FREW		0417186055	WENDY FREINS C	W.Z=
R. FULTON	ZIZ CARLINR BANJAS HILL	0428 978 737	FULTERNMARYHTINN @ YAHOD: CONFI	A RADUCA
6 Annsinors	107 2478 HIL JOSERD 8 HIL		parjanding palive con an	adel
W. D'DONNELL		0427650410		MODon
K.Keenan	worthan	1	l'	State
M. Keenan	wartha.	_	-	MARE
T. GLENNY	BAKERS HIL	041845 4509	GLENWY QWN.COM.	1. the
			U	
				/
1			1	
	-			



Name	Address	Phone	Signature or Name	Email
PRATHELS	EL CABALLO.	0419444211	The Th	L'ECLUEC.ON. AU
Dense	Gooch Rol	042743634	5Ah	
Tyralik.	Grængage.	95740727	7. Jun	
Minchios	Greengage		ngminchin	
4. TYBALIK	GREENGAGE	95740727	M. Cynaik	
4. TRIELE	7311.	-	THEF	
1 SRICE	BALLERS	-	AN	
	- X.			
				- 4.
		~		

- 21



Name	Address	Phone	Signature or Name	Email
c Si anto	ILL& HYDE DRIVE	0#17962278	Cuja	
c Starton	DRIVS EURO HUDIE ORWE	0477758273.	Olym	Colin Stray a traisport we
D. Querall	Boronia Que	95734632	HÔ.	
I Arnold	Jose Rd	0490186762	IN	
m. Arnold	261 JOSE R1 Bakes Hill	0458447777	Bar	ianarnoldaz 2 yahoo .con
				4

~



ï

Name	Address	Phone	Signature or Name	Email	
eves	23 Tamarcelloc Bakers Hull	4	1	morymorate-bregmail.co	
RIJAND	Bakers Full 62 MAIRINGEN WYNDOWID	0409 082 8	20 11	9573RICHARD @ SMA nelch_cravi d@bigpor	INS
elen Begu	dr Windoniu	0407543	ation notes	releticiari de bigpor	nd.
		7	9		
			-		



Address	Phone	Signature or	Email
94 ODRISCOL	042245954	a Alles	
27 Hovers / Wind	241° 042991 782	off	
93 ACACIA RA	- 01007489	33 Man	for the grail a
40 ALMIND AND	95160110	Geblet .	
	94 ODRIGKOL	94 ODRIGOL 042245954	Address Phone Name




	Name	Addres	ss Phone	Signature or Name	Email
Joy Daniel	a 1 '	se Road s Hill	041960474	pinnels	danielsj@bdanda.com.au
MGI	NN RD	LTD COURT	0405474787	MI for	
B Joi	17. 01	Dusiole	0407478635	the contraction of the contracti	REAL STERIC MON. CO.
n mel	OR 127-	PHMMM D HILL	6497968304	Mi nou	bud nospic plesnet, coming
Rm		9. HILL	04979133	Rouin	0 2. 11 11
Resserves .		socialist es flice	0424645655	refers	rdegrysDgmail.com au
CALE JU	ISTING BAL	JUSE CO AS NUL	04385274	og Den	date Justis @ homaila
tune.	Jos 125 AC	Bales 161	048879444	SE !	baciance 1@ gmuiles

÷





COATES ROAD





HAWKE AVENUE

LOATES ROAD









COATES ROAD





## 12.2 ENGINEERING SERVICES

Cr C R Antonio declared a "Proximity" interest in item 12.2.1 - RFT 5 of 2018 – Reinstatement/Repairs to Flood damaged Infrastructure as he is a Director of Iand owning company for 2 of the roads listed in the report. Antonio Road and Southern Brook Road.

12.2.1 RFT 5 of 2018 - Reinstatement/Repairs to Flood damaged Infrastructure

Address:	Various locations
Owner:	Shire of Northam
Applicant:	N/A
File Reference:	8.2.9.1
Reporting Officer:	Nadeem Gul
	Projects Development Manager
Responsible Officer:	Clinton Kleynhans
	Executive Manager Engineering Services
Officer Declaration of	Nil
Interest:	
Voting Requirement:	Simple Majority
Press release to be	Yes
issued:	

#### BRIEF

For the Council to consider tenders received in response to the Request for Tender 5 of 2018 – Reinstatement/Repairs to Flood Damaged Infrastructure. This report provides details of the tenders received. The evaluation for the tenders and recommendations are attached with this document.

#### ATTACHMENTS

Attachment 1: Evaluation Matrix (provided as a separate confidential attachment to this agenda/minutes).

#### BACKGROUND / DETAILS

Damage was sustained on various roads within Shire of Northam during a flood event from 29<sup>th</sup> of Jan 2017 till 1<sup>st</sup> of Feb 2017. An assessment of the damage was conducted between 24<sup>th</sup> Feb till 3<sup>rd</sup> Mar 2017 and WANDRRA Funding submission was signed off on 28<sup>th</sup> of Mar 2017. Since the flood the Shire's own resources have been fully committed to capital and maintenance works so it was not possible to carry out the reinstatement and repairs without contracting out the works. The work has to be completed and the claim submitted before



30<sup>th</sup> June 2019. Subsequently RFT 5 of 2018 was advertised for the reinstatement/repairs to following roads:

- 1. Antonio Road
- 2. Boramin Road
- 3. Carter Street
- 4. Christmas Road
- 5. De Castilla Road
- 6. Frenches Road
- 7. Grass Valley South Road
- 8. Jennapullin Road
- 9. Katrine Road
- 10. Leaver Road
- 11. Meenaar South Road
- 12. Muluckine Road
- 13. Parker Road
- 14. Peacock Road
- 15. Quamkadine Road
- 16. Richter Road
- 17. Southern Brook Road
- 18. Spencers Brook York Road
- 19. Spencers Brook Road
- 20. Tank Road
- 21. Withers Street
- 22. Wongamine Road

#### CONSIDERATIONS

Strategic Community / Corporate Business Plan

Theme Area 5: Infrastructure and Service Delivery

Outcome 5.2: Environmental risks are proactively managed to minimise impact on residents.

Objectives:

- Focus on stormwater management in both urban and rural areas.
- Outcome 5.3: To have safe, well-maintained community infrastructure and services to a standard expected of a Regional Centre. Objectives:
  - Deliver infrastructure projects effectively, on budget and schedule, aligned with local community plans and infrastructure projects;
  - Build on community service delivery models to ensure services are continuously improved and modernised to meet community needs;
  - Maintain an efficient and safe regional road network.

Page | 131



### Financial / Resource Implications

The works under this contract are externally funded by WANDRRA with subject to provision of requisite documentation for the claims. This requirement has been addressed in the tender for Contractors to provide financial and photographic evidence of the repairs and reinstatement completed under the contract. This documentation will provide the basis for the claims towards WANDRRA (funding authority) for each site.

A designated Project Manager (external) will be appointed to supervise the works. The cost for hiring the Project Manager is approved as part of the WANDRRA funding and will be part of claim.

Legislative Compliance

Section 3.57 of the Local Government Act 1995 requires "a local government is required to invite tenders before it enters into a contract of a prescribed kind under which another person is to supply goods and services".

The Local Government (Functions & General) Regulations 1996 prescribe the manner in which Tenders are to be called and assessed.

Policy Implications

Policy F 4.2 – Purchasing and Tendering Policy.

Stakeholder Engagement / Consultation N/A.

Risk Implications

The major risk associated with this project is for the Contractor to deliver the required level of quality within the provided time frame. To mitigate the risk a designated project manager will be engaged to foresee day to day works and ensure timely delivery of project.

#### **OFFICER'S COMMENT**

In response to the advertised tender seven (7) submissions were received from the following tenderers:

- 1. Road Contractors
- 2. Palmer Civil
- 3. WCP Civil
- 4. River Hill Contracting
- 5. All Earth Group
- 6. BCP Contractors
- 7. Avon Valley Contractors (Late submission not assessed)

These submissions are assessed against the following pre-determined criteria's:

Page | 132



Compliance Criteria:

- Compliance with the conditions in the request;
- Compliance with Specification;
- Intent to Sub-Contract;
- Quality assurance;
- Occupational Health and Safety requirements;

Qualitative Criteria (Scored):

- Pricing 50%
  Relevant Experience 25%
  Timeliness of Delivery 15%
- Safety and Risk Management
   10%

The assessment determined ranking of tenders to be as follows (in order of preference)

- 1<sup>st</sup> Palmer Civil
- 2<sup>nd</sup> River Hill Contracting
- 3<sup>rd</sup> Road Contractors
- 4<sup>th</sup> BCP Contractors
- 5<sup>th</sup> WCP Civil
- 6<sup>th</sup> All Earth Group

Based on assessment the works are to be awarded to Palmer Civil for

Total value of works = \$824,183.00

Avon Valley Contractors submission was received late and therefore could not be evaluated due to this reason.

#### RECOMMENDATION

That Council:

- 1. Award Tender 5 of 2018 to Palmer Civil for the reinstatement/repairs to Flood damaged infrastructure contract value of \$824,183.00 ex. GST;
- 2. Engages an independent contract manager to oversee the works, to be funded through WANDDRA; and
- 3. Authorise the Chief Executive Officer to approve contract variations within 10% or \$20,000.



### 12.3 DEVELOPMENT SERVICES

#### 12.3.1 Request to Initiate Road Name Change Request – 'Christmas Road' Grass Valley to 'Christmass Road'

Address:	Christmas Road, Grass Valley / Muluckine
Owner:	N/A
Applicant:	Mr. Paul Christmass
File Reference:	6.1.1.61
Reporting Officer:	Benjamin Robins
	Planning Officer
Responsible Officer:	Chadd Hunt
	Executive Manager of Development Services
Officer Declaration of	Nil
Interest:	
Voting Requirement:	Simple Majority
Press release to be	No
issued:	

#### BRIEF

Council is requested to consider initiating a road name change request of 'Christmas Road' to 'Christmass Road' in Grass Valley by Mr. Paul Christmass. The request is made due to personal and historical association of the family name as early settlers within the District. (Attachment 1).

'Christmas Road' Grass Valley and 'Christmass Street' Northam are both discussed in this report due to naming conventions of the Geographic Names Committee and the implications the similar naming has on Council's decision.

#### ATTACHMENTS

Attachment 1:	Letter of Request to CEO.
Attachment 2:	Christmas Road Name Approval (GNC Record & Map).
Attachment 3:	Christmass Street Name Approval (GNC Record & Map).
Attachment 4:	Approved Names List – 1975.

#### BACKGROUND / DETAILS

Past Approval History:

Date	Matter/Determination	
29/9/1961	'Christmass Street' approved in the Northam Townsite	
	(Attachment 3)	

Page | 134



<<< TO 20/10/1975	Nomenclature Advisory Committee conducted Local Government consultation to consolidate a database of Western Australia's approved road names.
	Documentation was noted to have been provided to Shire of Northam (fmr) to ensure corrections for names occur.
	Spelling of Christmas Road, Grass Valley confirmed (no modifications were made to particular road name). (Attachment 4)
23/10/1975	Shire of Northam (fmr) Road Names approved (including Christmas Road).
	Local Government made no changes and the name was brought for approval by the Secretary of the Nomenclature Advisory Committee, and approved, by the 'Minister for Lands' (Attachment 2 & 4)

Present History:

nage. correct Road'. ristmas Road',
correct Road'. ristmas Road',
Road'. ristmas Road',
ristmas Road',
Road',
2014.
there
er than
astern
vith an
e. Item
hence
e and
equest

<u>Note</u>

- 'Christmas Road' Grass Valley has been approved in its current form for 43 years.
- 'Christmass Street' Northam has been approved in its current form for 57 years.

Page | 135



### CONSIDERATIONS

#### Strategic Community Plan

Theme Area: 4 – Environment & Heritage

- Outcome: 4.1 The Shire of Northam is visually pleasing and easy to find your way around.
- Objective: Information and way finding signage is clear, visible and easy to find.

Theme Area: 6 – Governance & Leadership

- Outcome: 6.2 Residents and other stakeholders are actively listened to and their input into decision-making processes is valued.
- Objective: Complaints are heard and resolved transparently.

#### Financial / Resource Implications

There are no direct financial and/or resource implications for the Shire of the recommendations of this report other than staff time and minor costs associated with any street furniture changes.

#### Legislative Compliance

The proposal does not comply with the 'Policies and Standards for Geographical Naming in Western Australia' (Geographic Names Committee (GNC)/Landgate):

SECTION	ASSESSMENT
2.3 Name Duplication There shall be no road name duplication within a local government, regardless of any differences of road types.	<ul> <li>The proposal is inconsistent with the Policies and Standards of the GNC, as 'Christmass Street' is an approved and gazetted road in Northam Townsite. (INCONSISTENT)</li> <li>The GNC is very clear that road type is not an appropriate separator for similar road names. (INCONSISTENT)</li> </ul>
<ul> <li>2.3.1 Existing duplicated or similar sounding names Road names submitted for approval cannot be: <ul> <li>homonymous, for example similar in spelling to an existing road name</li> <li>similar in sound to an existing road name</li> <li>in the same locality as an existing road name</li> </ul> </li> </ul>	<ul> <li>The proposal is:</li> <li>Similar in spelling to an existing road name within the Local Government. (INCONSISTENT)</li> <li>Similar in sound to an existing road name within the Local Government. (INCONSISTENT)</li> </ul>



<ul> <li>in an adjoining locality</li> <li>in the same local government area</li> <li>duplicated more than six times in the metropolitan area, three north and three south of the Swan River</li> <li>duplicated more than 15 times within Western Australia</li> <li>less than 10km from the existing duplication in the metropolitan area</li> <li>less than 50km from an existing duplication in rural areas.</li> </ul> These exclusions shall also apply to similar sounding or written names, and to those within similar sounding localities even if they are more than 10km away.	<ul> <li>Less than 50km from an existing road name duplication in a rural area. (INCONSISTENT)</li> <li>Less than 10km from an existing road name duplication from an urban area. (INCONSISTENT)</li> <li>In an adjoining locality (Northam adjoins Muluckine geographic boundary). (INCONSISTENT)</li> <li>Is located in the same local government as an existing approved road name (Christmass Street, Northam). (INCONSISTENT)</li> <li>The proposal does not:</li> <li>Appear to be duplicated more than 15 times within Western Australia. (COMPLIES)</li> <li>Appear to be located in the same locality as an existing road name (The locality contains a gazetted but unconstructed Christmass Road North to the North of Great Eastern Highway/Christmas Road intersection). (COMPLIES)</li> </ul>
2.4 Naming Amendments	Christmas Road has been approved
Road names are intended to be enduring. The renaming of any road is discouraged unless there are good reasons for a change of name.	according to the Geographic Names Committee Records as of 1975. The road renaming is counterintuitive:
<ul> <li>Reasons that may be considered in support of a name change are: <ul> <li>redesign of a road layout</li> <li>changed traffic flow</li> <li>mail delivery problems</li> <li>the misspelling of a name in the original application</li> <li>name duplication issues</li> <li>property street addressing issues.</li> </ul> </li> <li>2.4 Continued - Where a change to the name of a road is proposed, the new name selected shall conform to</li> </ul>	It would correct a misspelling of 'Christmas Road' to 'Christmass Road'. This would be consistent to support a road name change and in line with the consultation conducted with the Grass Valley Progress Association. However, the road name change would trigger a name duplication with 'Christmass Street' in the Northam Townsite to which as per 2.3.1, would not be supported. The proposal does not conform to road naming standards due to conflict with 2.3.



all the necessary naming policies and standards.	
2.4 Continued - For regional roads the change of name must have broad community support, and for local roads, there must be majority support from the affected land owners and residents.	Christmas Road (Access Road – MRWA Designation). Majority support required from affected landowners and residents.
2.4 Continued - The requirements of emergency service responders for clear, unambiguous road naming shall also be a consideration.	It is difficult to provide a professional review of this matter, given that both 'Christmas Road' and 'Christmass Street' are existing. The change to 'Christmass Road' would provide a duplication of the spelling, which while for local emergency responders may not be of particular concern, switchboard operators or non-local emergency services personnel may be affected. Simple queries like it is on 'Christmass' are an example of this, but Councils bearing on this particular matter should be limited due to the existing similar sound duplication.
2.4 Continued - Proposals normally require the support of local government, but the Minister is the final authority in all such matters.	The request seeks the Local Governments support.
2.4 Continued - Submissions for road name changes deemed to be non- essential or unnecessary shall incur a service charge.	Advice from the Geographic Names Committee received, a service charge shall be payable by the Local Government for initiating the request.

Policy Implications Nil.

Stakeholder Engagement / Consultation

Preliminary consultation has been undertaken by Officers with the Geographic Names Committee. Public consultation for the purpose of a road name change request must be conducted to the residents, businesses and ratepayers of lots affected, and this would occur should Council wish to proceed with the road renaming request.

Officers have consulted with Randle Beavis of the Grass Valley Progress Association, and the name 'Christmass' has historical importance as a family



of initial settlers of the Grass Valley/Muluckine area. It is noted that it was highly likely that the road was named prior to 1975 as 'Christmass', which would suggest the naming of the road was made in response to the 'Christmass' family as settlers from the Swan River Colony Establishment in the local area. The name 'Christmass' would therefore bear relevance in a historical context. There is a strong likelihood the road was named with the family name spelling ('Christmass') as early settlers in Grass Valley, and incorrectly recorded with the spelling of 'Christmas' before being approved as recorded in the 1975 approval as 'Christmas Road'.

#### **Risk Implications**

There is the risk that should the proposal to consider the road-renaming proceed, there is no guarantee it would be approved by the Geographic Names Committee. Road names when approved are to be enduring, hence why name modifications are only considered in specific circumstances (2.4 – Name Amendments).

GPS Units (Handheld/Vehicle Mount/Field Survey), Assisted-GPS (Mapping), Government Databases, Utility Providers, Online Mapping utilise 'Christmas Road', and an update to the address would also require all users of address data to update this information (if possible/non-cost prohibitive) to ensure data validity and therefore dataset integrity.

Road name changes have a societal (information interpretation, historical interpretation) and economic impact (road name/address data integration), and this must be carefully considered.

#### **OFFICER'S COMMENT**

The difficulty as explained by the Geographic Names Committee is that road names are expected to be enduring and it has been approved (since 1975) as 'Christmas Road' for 43 years and 'Christmass Street' has been approved for 57 years.

Whilst the grounds for the request is understood, staff consider it is unlikely that the change will be approved (on technical grounds being that it does not comply with the majority of key criteria considered by the Geographic Names Committee) and the historical association with the rod name is supported.

Should Council initiate the request, the following steps would need to be undertaken:

1. A formal request is made in writing to consider changing the road name from 'Christmas Road' to 'Christmass Road'. A resolution of Council in the affirmative would initiate the consultation process.



- 2. Consultation with those directly affected is undertaken, including letters and a survey to assess community support of the proposal, which is also considered by Landgate. It must be demonstrated that those residents affected by the proposed road name change support the proposal.
- 3. The matter is returned to Council for consideration, and where a decision is made by Council in the affirmative is then supplied with relevant information to Landgate (Geographic Names Committee) for consideration. Council may be required to pay a fee in making the application for change of road name as the Geographic Names Committee may consider such an application to be an unnecessary road name change.
- 4. Landgate (Geographic Names Committee) will consider the proposal and assess this against its Geographic Names Policy.
- 5. Landgate may approve or refuse the road naming proposal presented by Council based on the assessment of the proposal as per their guidelines.

#### RECOMMENDATION

That Council request the Geographic Names Committee to rename **"Christmas Road" to "Christmass Road" recognising the historical association** of the name to that road and locality, including consultation with affected parties as highlighted within this report.



Attachment 1

6<sup>th</sup> September 2018

Jason Whiteaker Chief Executive Officer Shire of Northam

Hi Jason,

I am writing this letter as a request for the consideration of Council to change the spelling of *Christmas Road* in Grass Valley.

Recently discussed with Northam Planning Office, I believe this road has had the incorrect spelling since 20<sup>th</sup> October 1975 when it was approved to be spelt as such with one S.

My understanding that this road was named back in the day as tribute to the Christmass family that had settled and pioneered farming in the Grass Valley area.

My heritage of pioneer farming in the Grass Valley dates back over 100 years and I believe that is why the road naming was to be as such, with our old family farm being on that road, unless I am mistaken.

Growing up in Northam the road in question was always sign posted as *Christmass Road* and was unique.



To my amazement, during a visit back to Northam a few months ago, I decided to go for a drive around old areas to reminisce, and was shocked to see new signage with the road name spelt as *Christmas Rd* 

I made a request to Shire of Northam back in June of this year, and was promptly given a reference number (ICS78977) for what my understanding was for the rectification of spelling of signage.

After phone calls over the past few months to check on up-date, I had a response from your Planning Office out-lining the spelling was indeed correct as *Christmas Rd* 



As I have stated earlier in this letter of my heritage to this area, I believe this spelling to be incorrect.

My request to Council is not for the name changing of signage but one of correcting spelling to signage.

Our Christmass family is one proud of the Northam region, with past being Shire Members, Business Managers and Business Owners.

This is our family heritage and history, one I do not want lost because of spelling,

I would appreciate an endorsement from Council for this request to proceed with the road name in Grass Valley to be corrected to *Christmass Rd* 

I understand that there will a process with Landgate in regards to the Geographic Naming Policy but I hope that with their understanding for local history, my request may be granted.

Regards, Paul Christmass





#### Attachment 2



# GEONOMA **Enquiry Details**

#### Main Details: Full Name

Christmas Road Type Road (RD) **Road Suffix** 

#### Feature Class Public Road (ROAD)

Date Approved Date Archived Date Recorded Name Type Security Class Derivation Code Feature Number 100087385 Name Id

23-OCT-1975 \*\* none specified \*\* \*\* none specified \*\* Approved Name (C) Complete Access (C) \*\* none specified \*\* 87385

#### Location Details:

Northam, Shire of (6730) Northam, Shire of (6730) Grass Valley (LOCB) Muluckine (LOCB)

Y

Map References: 2234 1 SW

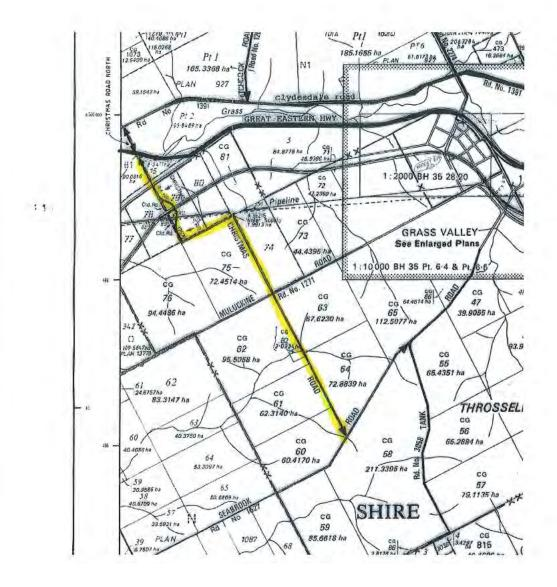
**Display Name:** Christmas

**Origins and History:** \*\* NO ORIGINS \*\*

> © WESTERN AUSTRALIAN LAND INFORMATION AUTHORITY ABN 86 574 793 30-Aug-2017 13:53:37 Report for LITXB06 1









### Attachment 3



# GEONOMA **Enquiry Details**

#### Main Details: **Full Name**

Road Type

**Road Suffix** 

Christmass Street (ST)

### Feature Class Public Road (ROAD)

Date Approved Date Archived Date Recorded Name Type Security Class Derivation Code Feature Number 100087228 Name Id

29-SEP-1961 \*\* none specified \*\* \*\* none specified \*\* Approved Name (C) Complete Access (C) \*\* none specified \*\* 87228

Location Details:

Northam, Shire of (6730)

Northam (LOCB)

Y

Map References: BH35/21.18

**Display Name:** Christmass

**Origins and History:** \*\* NO ORIGINS \*\*

> © WESTERN AUSTRALIAN LAND INFORMATION AUTHORITY ABN 86 574 793 30-Aug-2017 14:02:56 Report for LITXB06 1



Page | 146



7th March, 1961. 2054/180.2 alit; of Northam, ONTITA Dear Sir, Dedication of Christmass Street. With regard to your letter of 9th January 1961 (your reference 51/1) previously acknowledged, I enclose an extract from the Government Gazette of 3rd March 1961 containing a Proclamation dedicating the above mentioned street as a p blic highway. Yours faithfully, UNDER SEGUETARY FOR LANDS. FOF:

フトリー

TELL M 1

10.0.11

Page | 147

-----



TAN ST.

for the Executive Council B.H. s Excellency the Governor in Council be advised to proclamation, under Sections 223 and 225 of the cipal Corporations Act, 1906-1959", dedicating onristmass Street in the Municipality of Northam as described in the Schedule thereto to the public as a public highway. AND to sign the accompanying Proclamation accordingly. VERNMENT MINISTER  $=\int_{-\infty}^{\infty} \left( \frac{3e}{2} \right) \left( \frac{3e}{2} \right) \left( \frac{3e}{2} \right) \left( \frac{3e}{2} \right) \left( \frac{1}{2} \right$ 

Approved by His Excellency in Council and entered on the Minutes of the Executive Council accordingly.

Arting Clerk of the Council.





Page | 149



Attachment 4

2777704 SURVEYOR GENERAL AND CHAIRMAN, NOMENCLATURE ADVISORY COMMITTEE A full investigation into the road system 1. and names applicable to the Shire of Northam has now been completed details of which are set upon miscellaneous Plan No. 800 registered in the Plan Room. Your formal approval is requested for those names listed alphabetically at pages 63 and 64 herein so that the necessary gazettal 2. action may be undertaken. & poli SECRETARY NOMENCLATÚRE ADVISORY COMMITTEE October 20, 1975. MKS. 14 HONED shi fulongo 23. 10.75. Mr Sibley, Copies of mini plans have been obtained and distributed to the appropriate authorities. Jagettee carels have been filed. Like can now be passed to KYR for the recensory gagettal action Julie auton

# Ordinary Council Meeting Agenda 17 October 2018



	Road Names within the Shire of Miscellaneous Plan 801 as at	NORTHAM as sho	wn on	
	NAME	LITHO		COORD
ALCEN R <del>omp</del> y	ANDERSON ROAD /	2 A/40 2 A/40 2 A/40 TOODYAY 40 SH NORTHAM 40 SH	EET 4	B2 B1 B1 49•76
	BERRY BROW ROAD BORAMIN ROAD BUCKLAND ROAD BUNYTP ROAD	2 A/40 NORTHAM 40 SH NORTHAM 40 SH 2 A/40	EET 4 EET 1	B2 C2 B1 D3 D4 B1 A2
*	BURMA ROAD - BUSHELL ROAD - CARLIN ROAD - CASTILLA ROAD -	NORTHAM 40 SH 2 A/40 NORTHAM 40 SH TOODYAY 40 SH 2 A/40	EET 1 EET 4	E3 41 C2 46 75 C1
*		NORTHAM 40 SH NORTHAM 40 SH 2 A/40 2 A/40 NORTHAM 40 SH NORTHAM 40 SH	EET 4	D4 D3 A1 A2 C1
8.	CLASKLINE - SPENCERS BROOK ROAD	NORTHAM 40 SH	EET 3	D3 A4 B3 A4 A1 A3 B3
7.	COLGONGINE ROAD / COROLIN - MOKINE ROAD / CROWE ROAD - DOUGLAS ROAD - DOYS ROAD -	NORTHAM 40 SH 2 A/40 2 A/40 2 A/40 TOODYAY 40 SH 2 A/40 2 A/40 2 A/40	EET 4	B2 C1 42 74 A1 A2
7	DUCK POOL ROAD DUDLEY ROAD FERNIE ROAD FRENCHES SIDING ROAD GOLF LINKS ROAD	NORTHAM 40 SH NORTHAM 40 SH TOODYAY 40 SH NORTHAM 40 SH TOODYAY 40 SH	EET 2 EET 4 EET 1	E4 D2 40 76 B2 01
5.	GOODS ROAD - GOONGOON ROAD - GRASS VALLEY - JENNAPUELEN ROAD - GRASS VALLEY ROAD SOUTH -	2 D/40 NORTHAM 40 SH NORTHAM 40 SH NORTHAM 40 SH	EET 4 EET 2 EET 4	37 75 43 B3 51 42 D1 D2 D3 E4
HARDY.	GREAT EASTERN HIGHWAY ~ GREAT SOUTHERN HIGHWAY ~ HABGOOD ROAD ~ HADDRILL ROAD ~	NORTHAM 40 NORTHAM 40 SH 2 A/40 NORTHAM 40 SH NORTHAM 40 SH	SHEET 2 EET 3 EET 1 EET 1	A4 C3 A2 C2 C1 C2 B1
Æ	HAMERSLEY ROAD (Shire of Underdin) HAWKES AVENUE HEPBURN ROAD - HILL ROAD - HITCHCOCK ROAD -	NORTHAM 40 SH 2 A/40 2 A/40 2 A/40 NORTHAM 40 SH		F4 ≜1 B2 B1 D2
	INKPEN ROAD IRISHTOWN ROAD KIRISHTOWN - TOODYAY ROAD JOSE ROAD CUMBARTON-IRISHTOWN ROAD	2 A/40 NORTHAM 40 SH NORTHAM 40 SH TOODYAY 40 SH	EET 1 EET 1	A1 B2 B2 A2 B2 45 73
C	ANTONIO ROAD	NORTHAM 40 SH		E1 B 34

Page | 151



	NAME	LITEO	COORD
	KATRINE ROAD -	NORTHAM 40 SHEET 3	A3 B3
	KIRBY ROAD - MOORE ROAD.	NORTHAM 40 SHEET 2	E2
	LEAVER ROAD	2 A/40 NORTHAM 40 SHEET 2	C1 101-
	* LEFMING ROAD	NORTHAM 40 SHEET 4	D3
	TINTEY VALLEY POAD	NORTHAM 40 SHEET 4 2 A/40 NORTHAM 40 SHEET 4	AT
	LINLEY VALLEY ROAD - * MARWICK ROAD -		E3
C	MCMANUS ROAD -	NORTHAM 40 SHEET 2	D1 E1
0.	MCPHERSON ROAD	NORTHAM 40 SHEET 1 NORTHAM 40 SHEET 2	B1 E1 E2
	MEENAAR - SOUTHERN BROOK ROAD	NORTHAM 40 STEET 4	D3
ROAD.	NGANGURING ROAD	2 A/40	A2 C2
	NORTHAM - PITHARA ROAD	NORTHAM 40 SHEET 1	C1 C2
	NORTHAM - TOODYAY ROAD	NORTHAM 40 SHEET 3	A3 B3 C3 C4
	NORTHAM - YORK ROAD -	NORTHAM 40 SHEET 3 2 A/40	A1
	OWEN ROAD -	2 D/40	B3
	MCPHERSON ROAD - METENAAR - SCUTHERN BROOK ROAD - MULUCKINE ROAD - NGANGURING ROAD - NORTHAM - PITHARA ROAD - NORTHAM - TOODYAY ROAD - NORTHAM - YORK ROAD - OLIVE ROAD - OWEN ROAD - OYSTON ROAD - PARKER ROAD - PEACOCK ROAD - - OULAWKADINE ROAD -	2 A/40	B1
	> PARKER ROAD	NORTHAM 40 SHEET 4	E3 E4
	PEACOCK ROAD	NORTHAM 40 SHEET 4 NORTHAM 40 SHEET 4	三4 三3
	≁QUAMKADINE ROAD~ QUELLINGTON ROAD~	2  B/40	E9 F1
	REFRACTORY ROAD	TOODYAY 40 SHEET 4	50 77
	* RICHTER ROAD	NORTHAM 40 SHEET 4	D3
	ROCKVALE ROAD -	NORTHAM 40 SHEET 2	D1
	SCOTT ROAD ~	NORTHAM 40 SHEET 2 NORTHAM 40 SHEET 4	D1 D3
	SEABROOK ROAD - SMITH ROAD -	NORTHAM 40 SHEET 3	A3
	* SNOOKE ROAD	NORTHAM 40 SHEET 3 NORTHAM 40 SHEET 4	F3
	SPENCERS BROOK - YORK ROAD -	NORTHAM 40 SHEET 3 NORTHAM 40 SHEET 2	B4
	SOUTHERN BROOK ROAD -	NORTHAM 40 SHEET 2	D2 E1
	STATION ROAD	2 A/40 2 A/40	A1 B2
	TALBOT ROAD WEST /	NORTHAM 40 SHEET 4	D3
	TIGHE ROAD -	NORTHAN 40 SHEET 3	A4
	TRIMMER ROAD	NORTHAM 40 SHEET 3	B4
	TURKEY FARM ROAD	2 A/40	B2 A1
	VINEYARD ROAD ~ WAMBYN ROAD ~	2 A/40 2 A/40	C1
	WARIIN ROAD -	2 A/40	A2
	* WELLS ROAD /	NORTHAM 40 SHEET 4	D3
	WERRIBEE ROAD /	2 A/40	A1 DZ
	WHEAT BIN ROAD	NORTHAM 40 SHEET 4 NORTHAM 40 SHEET 1	D3 B1
	WONGAMINE ROAD ~ WOOTTATING ROAD ~	2 A/40	A2
	WUNDABINIRING ROAD -	2 A/40	B2
	YARRA ROAD -	2 A/40	B2
	YARRAMONY ROAD -	NORTHAM 40 SHEET 1	01 02
	YURING ROAD ~ * MINNEY ROAD	2 A/40 NORTHAM 40 SHEET 2	DI
	MEENAAR ROAD	NORTHAM 40 SHT 2 2A/40.	CI
	7. MOKINE ROAD	NORTHAM 40 SHT. 3.	
	B. SPENCERS BROOK ROAD		
	BROOKLYN ROAD	NORTHAM 40 SHT. 2	D.2
	DWYER ROAD	h in h h	E.2
	PATERSON ROAD	11 an m	E.2



12.3.2 Development of a Transfer Station and Tip Shop at Old Quarry Road Waste Management Facility

Address:	Old Quarry Road Waste Management Facility
Owner:	Shire of Northam
Applicant:	N/A
File Reference:	4.1.1.4
Reporting Officer:	Carmen Sadleir
	Manager Health and Environment
Responsible Officer:	Chadd Hunt
	Executive Manager Development Services
Officer Declaration of	Nil
Interest:	
Voting Requirement:	Simple
Press release to be	No
issued:	

### BRIEF

Council is requested to consider the business case for the development for a Transfer Station and Tip Shop at the Old Quarry Road Waste Management Facility.

### ATTACHMENTS

### Attachment 1: Scope of Works for Transfer Station and Tip Shop from Consultant IW Project (Ian Watkins)

- Concept Site Layout
- Facility Capital Cost Estimate
- Facility Operating Cost Estimate

### BACKGROUND / DETAILS

Council at its Ordinary Meeting on 17 May 2017 endorsed the Old Quarry Road Waste Management Facility Plan 2016 and also requested that the CEO investigate costs associated with improving the recycling area and the potential development of a tip shop at the premises.

The transfer station aspect of the proposed development has been included in the business case due to the many safety issues present with the general public accessing the tip face directly, whilst substantial earth moving machinery is within close proximity.

The Shire of Northam engaged IW Projects to undertake a business case for the development of both a transfer station and tip shop including, construction





and operation costings, a basic concept plan and various operating scenarios.

A brief discussion was held at the Strategic Council meeting held on 22 August 2018 which has resulted in this report being prepared for Council consideration.

### CONSIDERATIONS

Strategic Community / Corporate Business Plan

Theme Area 4: Environment and Heritage

Outcome: Residents and organisations within the Shire of Northam are supported to reduce their environmental impact.

Objective: Sustainable waste management with the aim of reducing and reusing waste effectively.

Old Quarry Road Facility Management Plan

Proposed Implantation Schedule 2018/2019

No.	Activity Implementation Solution
5	Consider the development of an improved recycling area and
	programs (hazardous household waste, tip shop, transfer station etc.).

<u>Strategic Waste Minimisation Plan 2015-2020 – Avon Regional Organisation of</u> <u>Council</u>

### Proposed Plan Activity Table

No.	Activity	Implementation Solution
18	Increase opportunities for recycling drop off	Develop a transfer station with recyclable disposal options and prevent direct access the landfill face to encourage active recycling.
20	Develop/improve tip shop facilities	Develop a tip shop to encourage recycling and reuse.

### Financial / Resource Implications

Attachments 2 and 3 of business case undertaken by IW Projects demonstrate costings for both the construction and management of the proposed tip shop and transfer station areas.

Option 2: Community Operation identified in Attachment 3 Transfer Station and Tip Shop Cost Estimate - Annual Operating Costs, is considered to roughly cover the cost of the proposed operation. These costs need to be verified including the Shire Staff and Management as this may be considered to be underestimated.



Funds from the Refuse Site Reserve of up to \$40,000 will be required to progress the transfer station and tip shop to the next phase. These funds will allow for detailed costings for design, construction and management of the tip shop and transfer station.

Funding opportunities may be available through entities such as the Waste Authority of Western Australia which can be investigated further by staff.

The Refuse site reserve is proposed to have a balance of \$666,139 at the end of the current financial year.

### Legislative Compliance

The Old Quarry Road Waste Management Facility is licenced under the Environmental Protection Regulations 1997. It is a requirement under this legislation that the Shire of Northam obtain a Category 61A licence addition and a Works Approval from the Department of Water and Environmental Regulation (DWER) to construct the Tip Shop and Transfer Station (Solid Waste Depot).

The construction of the Tip Shop and Transfer Station areas will be required to comply with the Occupational Safety and Health Regulations 1996 and relevant Australian Standards.

Policy Implications Nil.

Stakeholder Engagement / Consultation

No formal consultation for the proposed tip shop has been undertaken, however the development of a transfer station and tip shop has been raised by local residents directly to staff and only support for such an improvements and a tip facility has been received.

The Shire of Northam's contractor's Avon Waste who current manage the Old Quarry Road Waste Management Facility have also previously stated support for a transfer station to be utilised for the general public on the site. The indicated that a transfer station would enable closer supervision of the public and enhanced separation waste and recycling materials.

### **Risk Implications**

The proposed development has some risk implications including development and operational costs being greater than estimated. This risk has been minimised as much as possible by undertaking this business case, however it should be noted that until a final design has been developed the cost can only be considered estimates.



Alternately there is also a potential risk to the public and possible liability to Shire if a transfer station is not developed. Having the public accessing the landfill face is not considered best practice and challenging for the Shire's contractors to manage interactions between the general public, commercial trucks and heavy earth moving machinery.

## OFFICER'S COMMENT

The improvements to Old Quarry Road Waste Management Facility recycling area and a tip shop are in line with the Shire's Strategic Community/ Corporate Business Plan, the Old Quarry Road Facility Management Plan and the Avon Regional Organisation of Council's Strategic Waste Management Plan.

These plans have been commissioned over the past few years to ensure the Shire of Northam is developing its waste management practices and facilities in line with industry best practices, legislative requirements and strategic waste minimisation. The proposed improvements will assist the Shire in meeting the objectives of the plans.

The development of a transfer station is considered a priority in operating a waste management facility in accordance with best practice and occupational health and safety legislation. As Council requested information on a tip shop and improvements to the current recycling area, it is considered a perfect opportunity to incorporate the design a transfer station and tip shop together to prevent any double handling of materials and ensuring the best design for the available space and existing shed.

The Shire of Northam's kerbside recycling material is processed at the Southern Metropolitan Regional Council's (SMRC's) Materials Recovery Facility in Canningvale which currently has one of the best recovery rates in the state of approximately 85%. Whilst the use of the SMRC facility is appreciated in terms of recovery rates, the public do not always know about this aspect of their recycling and several questions have been raised with regard to the effectiveness of the kerbside collection service. The development of tip shop would assist in fostering recycling in the community, as people will be able to see materials being separated and reusable products made available for purchase.

The proposed transfer station area would be operated by the Shire's nominated waste management contract for the premises, however the overall management of the tip shop would need to be considered carefully. The current contract for the management of Old Quarry Road Waste Management Facility is for five (5) years with two (2) one (1) year options for renewal. The five (5) year term expires on 1 December 2018 enabling the ideal opportunity to negotiate the management of additional infrastructure such as the transfer station.



It would be beneficial to choose an option that reflects the overall objectives of a tip shop which is about fostering a positive attitude to reuse and recycling. The third proposed option that has been identified in Table 1 – Operational Methodology in the IW Projects business case reflects this objective. This option would bring together the shire and a chosen community group(s) whilst still giving the Shire some control over the shop and its direction.

It should be noted that this scenario will likely require additional Shire and waste contractor staff support to achieve this desired approach. Resources should be made available to ensure the tip shop community group's staff and volunteers are adequately managed and trained.

Although the costs of developing strategic waste infrastructure are relatively high the community benefits are longer term, provide valuable community resource and will assist in managing the site and safety of customers.

### RECOMMENDATION

That Council:

- 1. Authorise an unbudgeted expenditure of \$40,000 from the Refuse Site Reserve to obtain detailed costings for design, construction and management of a tip shop and transfer station at the Old Quarry Road Waste Management Facility.
- 2. Investigate grant funding opportunities for the tip shop and transfer station infrastructure.

ABSOLUTE MAJORITY SIX (6) REQUIRED



Attachment 1



6 Anembo Close DUNCRAIG WA 6023 iwatkins@iwprojects.com.au Mobile 0402 909 291

20 August 2018

Shire of Northam PO Box 613 NORTHAM WA 6401

Sent via email to emds@northam.wa.gov.au

Attention: Executive Manager Development Services - Chadd Hunt

#### Subject: Old Quarry Road Waste Management Facility – Transfer Station and Reuse Shop Development

Dear Chadd,

Page | 157

IW Projects was commissioned to undertake the following scope of work:

- Develop a concept plan for a transfer station and reuse shop (tip shop) at the entrance to the landfill site, indicating the typical layout and landform, including relative levels for the transfer station area; and,
- Investigation as to the options and cost implications for the development of the transfer station and reuse shop. This was to include the option of either the Facility Manager or a community group(s) running the reuse shop. The investigation was to assess potential facility capital and operational costs.

In progressing this project, **IW Projects** split the development into two stages, one being a stand-alone waste transfer station and the other being the development of both the waste transfer station and the reuse shop. This gives the Shire the option to assess the implication of developing the waste transfer station only, both facilities simultaneously or the waste transfer station first and then at some future stage, the reuse shop could be added.

#### Waste Transfer Station Development

The proposed waste transfer station has been developed in accordance with the following concepts:

- A facility at the entrance to the landfill, but after the gate house, where the community would drop off all waste and recycling material; hence, eliminating the need for them to enter the active landfill area;
- The facility would include an area for the drop-off of recycling and other material that was not to be landfilled (packaging materials, scrap metal, greenwaste, gas bottles, E-waste, hazardous household materials, problematic waste etc.);



- After the recycling drop-off, any remaining general waste would be deposited in bins for subsequent transfer to the active landfill area;
- Bulk recyclable materials (scrap metal and greenwaste) would be stockpiled away from the landfill area for subsequent processing or removal from site. Initially these materials would be dropped off at the transfer station and subsequently relocated by the facility operator to a bulk stockpile area, ideally to the north east of the proposed development, where they were easily accessible for processing and/or removal from site;
- With regards to safety, there is a legal requirement of providing a safe work and operating environment and hence any design needs consider the work and operating environment and ensure that the facility can be operated in a safe manner. Within the Occupational Safety and Health Act and Regulations, there is no prescribed maximum fall height that can be provided before a handrail or balustrade is required. However, the Building Code of Australia (BCA) requires balustrades for falls of 1 m or greater. The BCA requires balustrades to be a minimum of 1 m high and have infills of no greater than 125 mm apart. And the balustrade is to be able to withstand a point load of 0.75 kn/m. These are however deemed to be residential requirements, where children are present. Within a working environment, AS 1657-2013 sets out the requirements for safety balustrades, which typically consist of hand rails between 0.9 m and 1.1 m high, with an intermediate rail. The transfer station being a working environment (non-residential application), the AS 1657-2013 requirements are deemed applicable. Note - Any detailed design would need to consider the requirements of AS 1657-2013 (or other applicable regulations) and no children should be allowed to be in the transfer station area (to remain in vehicles);
- The facility has been designed with a reversing maneuvre; hence, traffic control and limiting child access to the facility is an important aspect;
- Where possible, it is preferable to eliminate all safety risks rather than try to design safety mechanisms to manage the safety risk. Consequently, it is recommended that the lower floor of the transfer station be a maximum of 0.99 m (< 1 m) below the drop off level. In this situation, there is then no need for a balustrade or other safety devices. With regards to the elimination of the vehicle reversing maneuver, space does not allow this. If it was essential to remove this, then the drop-off area would need to be redesigned to enable parallel parking while unloading, which requires substantially more infrastructure, both in the drop-off area and the bin collection area;</p>
- The facility has been designed to utilise front-lift bins, as this vehicle type is readily available in Northam and is highly efficient in transferring the waste from the transfer station to the landfill. In addition, the bins are picked up, emptied into the vehicles and immediately replaced in their original position; hence, no double handling of bins, which increases the facility operational efficiency and hence reduced operating costs;



- Large volume front-lift bins are typically 1.8 m high; hence, when in place at the transfer station, the bins would extend approximately 0.8 m aboveground. This acts as a "balustrade"; however, does require that the waste be lifted up 0.8 m to be placed in the waste bin (a typical table height is 0.75 m to 0.85 m). Although this is sometimes a problem for some facility uses (elderly), if the drop was made higher (to reduce the exposed bin height), there would then be a need for a formal balustrade, which would need to be a minimum of 0.9 m high; hence a worst situation. There are a number of options to overcome the lifting concern, either some or all of the front-lift bins could have a portion cut out of the front of the bin (+/- 200 mm) to reduce the lifting height down to approximately 600 mm or a mechanical lifting device be installed at one or two bins to assist in the loading process. A bin lifter can be installed for emptying wheelie bins if required;
- The facility layout has been designed to accommodate up to 10 front-lift bins. This provides ample drop-off bays for the community such that there should be minimal (if any) queuing and a single visit of a front-lift vehicle would be able to empty all bins; hence, optimised operating cost;
- The bins would only be emptied when the facility was closed to the general public (before or after facility opening hours);
- The front-lift access platform has been proposed as a concrete slab, as there
  will be substantial turning of the vehicle to maneuvre into position to pick up
  each front-lift bin; hence, a more robust surface has been provided. Asphalt
  or a spray seal type surface could be utilised, which would reduce the initial
  capital cost (estimated \$20,000 to \$35,000 saving); however, would increase
  the facility maintenance cost (occasional repair or complete resurfacing); and,
- A wheel stop has been provided 2.0 m from the edge of the drop-off. This is sufficient to ensure that vehicles cannot get too close to the drop-off such that someone could stand on the vehicle (Ute tray) and then fall from the vehicle down over the drop-off, which would then be a fall of greater than 1.0 m, which would require a balustrade.

Attachment No. 1 - Concept Site Layout provides the concept layout for the proposed facility.

Attachment No. 2 – Facility Capital Cost Estimate and Attachment No. 3 – Facility Operating Cost Estimate provide an estimate of the typical facility development and operating costs.

In summary, it is estimated that it would cost in the order of \$220,000 to construct the waste transfer station, which includes a concrete slab for the front-lift vehicle maneuvering area. Should this feature be omitted and only bitumen seal used, there would be a saving in the order of \$35,000; hence the construction cost would be approximately \$185,000.

With regards to the facility operating cost, this is based on the Facility Manager operating the facility and is estimated at approximately \$155,000 per year. The largest cost item being the staffing cost.

For additional information on the costing breakdown, refer to the attachment.



#### Reuse Shop Development

#### Reuse Shop Concept

An option for increased waste diversion from landfill is to develop a reuse shop on site to provide an opportunity to remove reusable items from the incoming waste stream and offering them for sale or giveaway to the local community. This type of recycling activity has successfully been developed in a number of shires throughout Western Australia, including the neighbouring Shire of Toodyay. The scale of operations is dependent on the enthusiasm of the operators and the size of the local community generating and subsequently purchasing reusable items. The success of the operation is a function of the quantity of material diverted from landfill and the cost of operating the facility. There is also the social benefit of providing a popular service to the community.

The ideal scenario is for the Shire to provide and maintain the basic infrastructure (possibly through Waste Authority funding) and then to hand over the operation of the facility to a local community group, where the community provide personnel to operate the facility and any revenue from the operation is spent on community activities and facilities. The benefit to the Shire is a reduction in the quantity of waste going to landfill, extended landfill life and potentially reduced landfill operating costs. It is unlikely that the revenue from the sale of reusable items would cover the operating costs for the Shire or Facility Manager to operate the facility; hence, the preference that a community group(s) operate the facility. This concept is however reliant on an active, long-term community involvement in the operation of the facility. It is important that the facility is operated and maintained in a neat, tidy and well-presented manner. This encourages community participation and subsequent success of the facility.

Typically the reuse shop would consist of a spacious shed with a front awning for the storage and display of reusable items as well as an unloading and loading area for the receival and removal of material. Some of the items which are unaffected by weather could be displayed externally to the shed; however, after-hours security needs to be considered.

With there being an existing shed in close proximity to the proposed waste transfer station, ideally, this shed should be incorporated into the facility design (cost saving). Initially, the facility could be operated out of the existing shed to gauge community utilisation of the service and if deemed successful, the size of the shed could be increased to accommodate an increased operation. In the more extreme case (more expensive), the existing shed could be removed and a completely new facility constructed. Although this would come at the greatest cost, it would provide the opportunity to design the facility layout from scratch and hence be the most fit-for-purpose solution.



The range of items available for reuse would be dependent on the involvement of the local community in providing and purchasing items. Typically these would range from large furniture and house construction items down to small collectable items and trinkets. The selection of items would fluctuate depending on the demand. Ideally a wide range of items would initially be displayed and then, as community utilisation increases, the operators would identify what items were more popular and thus become the point of focus.

The reuse shop has been located at the entrance to the site, in close proximity to the waste transfer station, as this provides an opportunity for the community to drop off reusable items before entering the waste disposal area; hence, maximising the opportunity for reuse/recycling of non-waste items.

The business case for the development of the reuse shop is a combination of a financial assessment of the benefit or cost to the Shire and the social benefit to the community. The benefit to the Shire would primarily be the potential cost saving in landfill disposal costs and the environmental benefit of reduced waste to landfill and hence extending the life of the landfill, while the community benefit would be around participation in a community activity, reasonably priced shopping opportunity, environmental and recycling awareness and the opportunity to raise money for other community projects (if the facility were operated by a community group).

#### Cost Benefit

The cost benefit to the Shire in having a reuse shop is the comparison between the cost of developing and operating the reuse shop and the saving is waste disposal costs. If the cost of the reuse shop is less than the saving in waste disposal costs, then the venture is cost beneficial or vice versa. The challenge is assessing the actual cost impact on the Shire's current waste disposal cost, by a small reduction in landfill tonnage. Ultimately, the true benefit will be in the extension of the life of the existing landfill facility (prolonging the current landfill disposal cost), as the future landfill disposal option is likely to be substantially more expensive in comparison to the current landfill disposal cost, which would include either a contracted-out service or the Shire developing its own lined landfill solution.

In reality, a reuse shop will only divert a small percentage of the waste that is currently going to landfill; hence, it will only have a minimal impact on extending the life of the existing landfill. The true benefit is the community benefit and a slight increase in the percentage of waste being recycled within the Shire, which is a Proposed Activity (Item 20) in the Shire's *Strategic Waste Management Plan 2015 to 2020*, which also happens to be a 2018/2019 activity.

#### Facility Infrastructure

The primary infrastructure requirement is for a spacious shed within which to store and display reusable items. The size of the shed would be determined by the degree of utilisation of the facility by the local community. Due to this item of infrastructure being the largest single cost item, the preference is to initially utilise the existing shed; however, in future, if the facility is well utilised, the shed could be expanded to suit the facility operational needs.



Traffic movements and parking also need to be considered, with adequate, easily accessible roadways and customer parking, with the design being based on space availability, functionality and safety. With there being community involvement in the facility, and that being in a typical shopping environment, consideration of for all ages needs to be included in the design and space allocation. With the existing shed having the potential for future expansion, the roadworks also needs to consider this possibility and be designed accordingly.

Services to the facility will also be a function of utilisation. Typically there will be a need to provide power, water and ablutions. Other infrastructure considerations could include security and fire detection. Power could be supplied from the existing site gatehouse. There are also ablutions at the gatehouse. Water supply would require a small water tank, pump and reticulation system.

Attachment No. 2 – Facility Capital Cost Estimate provides an estimate of the typical facility development costs.

In summary, it is estimated that it would cost in the order of \$180,000 to construct the reuse shop. This includes the expansion of the existing shed. Should this portion of the works be removed, the construction cost would reduce to approximately \$150,000. To construct both the waste transfer station and the reuse shop would cost in the order of \$400,000. Again, there would be a \$30,000 saving if the existing shed was not expanded.

There is the potential that the Shire or the community could source funding from the Waste Authority or other funding sources for the development of all or part of the initial infrastructure, which would consequently reduce the cost to the Shire.

For additional information on the costing breakdown, refer to the attachment.

#### Facility Operations

There are a number of staffing methodologies that could be utilised. These include:

- Shire employees only;
- Contractor operation (Facility Manager);
- Combination of Shire supervision and community volunteer assistance; and,
- Community volunteers only.



Each of these methodologies has benefits and dis-benefits. **Table 1 – Operational Methodology** sets out the various methodologies and provides comment on the benefits and dis-benefits thereof.

Operating Methodology	Benefits	Dis-Benefits
Shire Employees	Total control of operations. Influence to determine the extent of material extraction from the incoming waste stream.	Expensive staffing costs. No staff incentive to optimise the operation efficiency, with a reliance on management supervision to achieve desired level of material reuse.
Contractor Operation	Shire determines the facility operational requirements and sets contract conditions (will impact contract cost). Has a degree of control through effective contract management. Minimal community benefit. Flexibility for the Facility Manager to utilise transfer station or landfill staff spare capacity.	Minimal operational control. Relatively high contract cost. Contract administration requirements including tendering and governance. Generally, all revenue retained by the contractor as an incentive to increase material reuse.
Shire Supervision and Community Volunteers	Good control of operations and ability to determine the extent of material extraction from incoming waste stream. More community involvement and "community feel". Community get some or all benefit from facility revenue; hence, incentivised to optimise reuse.	Relatively expensive staffing costs. Anticipated high turnover of community volunteers. Less commitment from volunteers cause absenteeism and lower reliability. Some or all of the facility revenue should be returned to community facilities or services as an incentive to optimise material reuse.
Community Volunteers	Cheapest staffing cost option (managerial oversight by the Shire), Minimal control of operations and material extraction. Maximum "community feel". Community get all benefit from facility revenue.	Lack of facility control. All revenue returned to community projects. Heavily reliant on community commitment. Without this, the facility will not be operated well.

#### Table 1 - Operational Methodology

In all of the above operating methodologies, the Shire would need to provide the initial facility infrastructure as well as cover the facility maintenance costs.



#### **Potential Facility Costs**

The cost of developing and operating a reuse shop will be highly dependent on the staffing model adopted by the Shire. Ultimately, there would be the cost for the initial infrastructure development, which would be a one-off cost and beyond that, staffing and maintenance costs. Revenue received from the sale of reusable materials would then offset a portion of the costs incurred in operating the facility; however, the staffing model will determine whether the Shire was to receive the revenue or it was to go to the community or Facility Manager.

Typically, for a Shire or Facility Manager staffed facility, there would be a minimum requirement for one employee to be in attendance during the week and two during the busier weekend periods. Conceptually, the facility would be operated for three days per week, typically being one week day (Wednesday) and both days on a weekend. If the facility was operated by the community, then the facility opening hours and staffing levels would be determined by the community operators. In all situations, the waste transfer station operator would receive reusable materials from the community when the reuse shop was unattended. This material would simply be stockpiled in the shed or outside (depending on the material type) to be sorted out by the facility attendants when next on site.

There would be a difference between operating hours and opening hours, as there will be a need to organize the facility before opening to the public. If the Shire were to supervise the community operation of the facility, then there would only be a need for part-time involvement from the Shire staff. With the full community operation of the facility or Facility Manager operation, there would be no day to day operational requirements for the Shire; however, there would be a need for some managerial oversight to ensure that the operation was being carried out in accordance with the Shire expectation (functional and safety aspects) or contractual requirements.

Attachment No. 3 – Facility Operating Cost Estimate provides an estimate of the typical facility operating costs.

In summary, it is estimated that it would cost in the order of \$115,000 per year for a Facility Managed operation and approximately \$25,000 per year for a community operated facility. The main difference being the staffing cost that the Shire would have to pay the Facility Manager.



There has been no allowance for any revenue to offset the facility operating cost as this is an unknown aspect of the proposed activity, which would depend on the method of operation/contractual arrangements and the community utilisation (both disposal and purchasing) of the facility. Typically, there could be in excess of \$20,000 received from the sale of reusable items.

For additional information on the costing breakdown, refer to the attachment.

An important point to note is that a significant portion of the materials that are sold through the reuse shop would consist of metal and hence, prior to the reuse shop being developed, these items would be diverted to the scrap metal stockpile and not end up in landfill. Consequently, the diversion of these items to the reuse shop would not reduce the quantity of waste going to landfill and depending on the revenue generated from the sale of the items and the revenue sharing arrangements, the reuse shop may generate less revenue for the Shire than the current situation where the items were sold as scrap metal and the Shire received 100% of the revenue.

#### Reuse Shop Decision Matrix

There are a number of aspects that would influence the Shire's decision-making process when considering the development of a reuse shop, these would include:

- Waste diversion from landfill;
- Landfill operating cost savings;
- · Reuse shop development and maintenance costs;
- · Reuse shop ongoing operating cost;
- Recycling environmental benefits; and,
- Community facility.

It is not possible to accurately determine the true benefit of the waste diversion from landfill and the impact on the landfill operating costs other than to say that there will be a slight decrease in the quantity of material going to landfill and a consequential decrease in landfill operating costs, albeit very minor.

The facility development, maintenance and operating costs can be accurately assessed once the Shire has determined what scale of operation it wishes to develop and what operating methodology it will adopt.

Waste diversion from landfill is a fundamental environmental consideration and not necessarily carried out for financial gain; hence, a significant component of the Shire's decision making should be around its stance on recycling and waste diversion and to a lesser degree the cost benefit thereof. Having said that, there needs to be the economic consideration as to whether the costs that are likely to be incurred in developing and operating a reuse shop could be better utilised in another way and achieve more recycling and waste diversion than in a reuse shop.



A further important decision-making aspect is the overall community benefit that is gained by having a reuse shop. This is not necessarily limited to the community involvement and utilisation of the reuse shop facility and the subsequent revenue that can be used for community facilities and projects, but can also extend to enhancing the community awareness, perception and involvement of waste minimisation and recycling activities throughout the Shire. The more community awareness, the greater the success of all recycling activities and not just that of the reuse shop. From a community perspective, recycling should be a holistic approach to waste management, which could also include a reuse shop.

Should you require any additional information, please do not hesitate to contact the undersigned.

Yours Sincerely,

Ian Watkins Director IW Projects

End.

Attachment No. 1 – Concept Site Layout Attachment No. 2 – Facility Capital Cost Estimate Attachment No. 3 – Facility Operating Cost Estimate



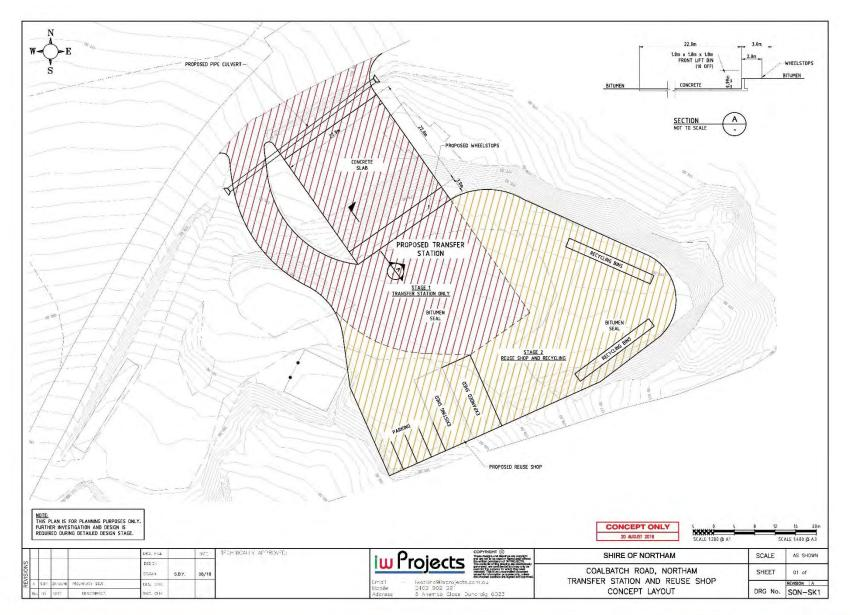


Attachment No. 1 – Concept Layout Plan

This page is intentionally left blank.











Attachment No. 2 – Facility Capital Cost Estimate

This page is intentionally left blank.





### Shire of Northam Transfer Station and Reuse Shop Cost Estimate - Capital Works

Item	Description Ser Station	Unit	Quantity	1	Rate		Cost
	ster Station mption - Transfer station may be developed without the tip sh	on hein	a included	in th	te works' h	ence	this is
	d as a stand-alone projects.	op bein	g monuoco	10.0	ic works, in	ence	-, una la
JUSIC	Detailed Design Drawings and Specification - To tender		1	1		1	
4	and construction level of suitability.	Item	411.6		15,000.00		15 000 0
-1		nem	-	1 4	15,000.00	P	15,000.0
	Environmental Approval - Works Approval and Licence	No.7	10000				
	Application process through the DWER.	Item			6,000.00	\$	6,000.0
3	Licence Application fee	Item		1 \$	2,000.00	\$	2,000.0
	Earthworks - Shaping of the existing area to accommodate			10			
	construction activities, including removal of the existing		1 P. C. C. C.	10		10	
4	vegetation and concrete slab in the works area.	Item		\$	15,000.00	\$	15,000.0
	Stormwater Control - 38.4 m x 600 mm pipe culvert and		-	1		1	
	headwalls under access road, including excavation,						
5	installation and compacted backfill.	Item	1.	e	11,000.00	æ	11 000 0
9	Limestone or road base at 200 mm thick below all concrete	nem	-		11,000.00	4	11,000.0
			100		00 00		
6	and bitumen sealed areas.	m2	185	1 \$	25.00	\$	46,250.0
	L Walls - Supply and installation, including excavation and		1.1			1.5	
7	compacted backfill behind the retaining wall.	Item		1 \$	10,000.00	\$	10,000.0
	slab, 22 m x 3 m x 0.2 m upper slab and tie-in to concrete L			1.1		1	
8	Walls.	Item	1	1 \$	43,750.00	\$	43,750.0
9	Wheel stops	m	2	2 \$	100.00	\$	2,200.0
_	Bitumen seal and aggregate chips.	m2	130	_	15.00	\$	19,500.0
	Kerbing - Allowance for some kerbing along the sealed		-			1	
11	access road.	m	R	5	40.00	\$	2,400.0
	Wheelie bin lifter	No.	_			\$	5,000.0
_			-			_	
	Signage	Item	-		3,000.00		3,000.0
13	Miscellaneous	Item		1 \$	10,000.00	\$	10,000.0
				_			
14	Contingency 15% Sub-Total					5	28,665.0
leus	Sub-Total					\$	219,765.0
Reus Assu	Sub-Total e Shop mption is that if the reuse shop is going to be developed, the	n it will c	occur at the	e sa	me time as	\$	219,765.0
Reus	Sub-Total e Shop mption is that if the reuse shop is going to be developed, the n and be a single project.	n it will c	pccur at the	e sa	me time as	\$	219,765.0
Reus	Sub-Total e Shop mption is that if the reuse shop is going to be developed, the n and be a single project. Detailed Design Drawings and Specification - To tender	n it will c	occur at the	e sa	me time as	\$	219,765.0
Reus Assu Itatio	Sub-Total e Shop mption is that if the reuse shop is going to be developed, the n and be a single project. Detailed Design Drawings and Specification - To tender and construction level of suitability. Shed to be included as	n it will c	occur at the	Ī		\$	219,765.0
Reus Assu statio	Sub-Total e Shop mption is that if the reuse shop is going to be developed, the n and be a single project. Detailed Design Drawings and Specification - To tender	n it will d	boccur at the	Ī	me time as 5,000.00	\$	219,765.0 transfer
Reus Assu Itatio	Sub-Total e Shop mption is that if the reuse shop is going to be developed, the n and be a single project. Detailed Design Drawings and Specification - To tender and construction level of suitability. Shed to be included as		occur at the	Ī		\$	219,765.0 transfer
Reus Assu tatio	Sub-Total e Shop mption is that if the reuse shop is going to be developed, the n and be a single project. Detailed Design Drawings and Specification - To tender and construction level of suitability. Shed to be included as a Design and Construct component in the tender.		occur at the	1 \$		\$	219,765.0 transfer 5,000.0
Reus Assu Itatio	Sub-Total e Shop mption is that if the reuse shop is going to be developed, the n and be a single project. Detailed Design Drawings and Specification - To tender and construction level of suitability. Shed to be included as a Design and Construct component in the tender. Environmental Approval - Works Approval and Licence Application process through the DWER.	Item	occur at the	1 \$	5,000.00	the s	219,765.0 transfer 5,000.0
Reus Assu Itatio	Sub-Total e Shop mption is that if the reuse shop is going to be developed, the n and be a single project. Detailed Design Drawings and Specification - To tender and construction level of suitability. Shed to be included as a Design and Construct component in the tender. Environmental Approval - Works Approval and Licence Application process through the DWER. Earthworks - Shaping of the existing area to accommodate	Item	occur at the	1 \$	5,000.00	the s	219,765.0 transfer 5,000.0
tatio	Sub-Total e Shop mption is that if the reuse shop is going to be developed, the n and be a single project. Detailed Design Drawings and Specification - To tender and construction level of suitability. Shed to be included as a Design and Construct component in the tender. Environmental Approval - Works Approval and Licence Application process through the DWER. Earthworks - Shaping of the existing area to accommodate construction activities, including vegetation clearing and	ltem Item		1 \$	5,000.00 2,000.00	the \$	219,765.0 transfer 5,000.0 2,000.0
tatio	Sub-Total <u>e Shop</u> mption is that if the reuse shop is going to be developed, the n and be a single project. Detailed Design Drawings and Specification - To tender and construction level of suitability. Shed to be included as a Design and Construct component in the tender. Environmental Approval - Works Approval and Licence Application process through the DWER. Earthworks - Shaping of the existing area to accommodate construction activities, including vegetation clearing and limited trimming/filling of perimeter slopes.	Item Item		1 \$	5,000.00 2,000.00 10,000.00	\$ \$ \$ \$	219,765.0 transfer 5,000.0 2,000.0 10,000.0
tatio	Sub-Total <u>e Shop</u> mption is that if the reuse shop is going to be developed, the n and be a single project. Detailed Design Drawings and Specification - To tender and construction level of suitability. Shed to be included as a Design and Construct component in the tender. Environmental Approval - Works Approval and Licence Application process through the DWER. Earthworks - Shaping of the existing area to accommodate construction activities, including vegetation clearing and limited trimming/filling of perimeter slopes. Stomwater Control - Minor stormwater diversion.	ltem Item		1 \$	5,000.00 2,000.00 10,000.00	the \$	219,765.0 transfer 5,000.0 2,000.0 10,000.0
Reus Assu 1 2 3 4	Sub-Total a Shop mption is that if the reuse shop is going to be developed, the n and be a single project. Detailed Design Drawings and Specification - To tender and construction level of suitability. Shed to be included as a Design and Construct component in the tender. Environmental Approval - Works Approval and Licence Application process through the DWER. Earthworks - Shaping of the existing area to accommodate construction activities, including vegetation clearing and limited trimming/filling of perimeter slopes. Stormwater Control - Minor stormwater diversion. Limestone or road base at 200 mm thick below all bitumen	Item Item Item Item		1 \$	5,000.00 2,000.00 10,000.00 5,000.00	\$ \$ \$ \$ \$	219,765.0 transfer 5,000.0 2,000.0 10,000.0 5,000.0
Reus Assu itatio 1 2 3 4	Sub-Total a Shop mption is that if the reuse shop is going to be developed, the n and be a single project. Detailed Design Drawings and Specification - To tender and construction level of suitability. Shed to be included as a Design and Construct component in the tender. Environmental Approval - Works Approval and Licence Application process through the DWER. Earthworks - Shaping of the existing area to accommodate construction activities, including vegetation clearing and limited trimming/filling of perimeter slopes. Stomwater Control - Minor stormwater diversion. Limestone or road base at 200 mm thick below all bitumen sealed areas.	Item Item		1 \$	5,000.00 2,000.00 10,000.00	\$ \$ \$ \$	219,765.0 transfer 5,000.0 2,000.0 10,000.0 5,000.0
Reus Assu 1 2 3 4 5	Sub-Total a Shop mption is that if the reuse shop is going to be developed, the n and be a single project. Detailed Design Drawings and Specification - To tender and construction level of suitability. Shed to be included as a Design and Construct component in the tender. Environmental Approval - Works Approval and Licence Application process through the DWER. Earthworks - Shaping of the existing area to accommodate construction activities, including vegetation clearing and limited trimming/filling of perimeter slopes. Stomwater Control - Minor stormwater diversion. Limestone or road base at 200 mm thick below all bitumen sealed areas. Shed expansion - Doubling of the size of the existing 6 m x	Item Item Item Item		1 \$	5,000.00 2,000.00 10,000.00 5,000.00	\$ \$ \$ \$ \$	219,765.0 transfer 5,000.0 2,000.0 10,000.0 5,000.0
Reussu tatio 1 2 3 4 5	Sub-Total a Shop mption is that if the reuse shop is going to be developed, the n and be a single project. Detailed Design Drawings and Specification - To tender and construction level of suitability. Shed to be included as a Design and Construct component in the tender. Environmental Approval - Works Approval and Licence Application process through the DWER. Earthworks - Shaping of the existing area to accommodate construction activities, including vegetation clearing and limited trimming/filling of perimeter slopes. Stormwater Control - Minor stormwater diversion. Limestone or road base at 200 mm thick below all bitumen sealed areas. Shed expansion - Doubling of the size of the existing 6 m x 15 m x 3 m shed, including tie-in to existing and limited	Item Item Item Item		1 \$	5,000.00 2,000.00 10,000.00 5,000.00	\$ \$ \$ \$ \$	219,765.0 transfer 5,000.0 2,000.0 10,000.0 5,000.0
Reus Issu tatio	Sub-Total a Shop mption is that if the reuse shop is going to be developed, the n and be a single project. Detailed Design Drawings and Specification - To tender and construction level of suitability. Shed to be included as a Design and Construct component in the tender. Environmental Approval - Works Approval and Licence Application process through the DWER. Earthworks - Shaping of the existing area to accommodate construction activities, including vegetation clearing and limited trimming/filling of perimeter slopes. Stormwater Control - Minor stormwater diversion. Limestone or road base at 200 mm thick below all bitumen sealed areas. Shed expansion - Doubling of the size of the existing 6 m x 15 m x 3 m shed, including tie-in to existing and limited services (power from gatehouse). 2 x 3 m sliding doors, roof	Item Item Item Item m2		1 \$ 1 \$ 1 \$	5,000.00 2,000.00 10,000.00 5,000.00 25.00	\$ \$ \$ \$ \$	219,765.0 transfer 5,000.0 2,000.0 10,000.0 5,000.0
Reus Issu tatio	Sub-Total e Shop mption is that if the reuse shop is going to be developed, the n and be a single project. Detailed Design Drawings and Specification - To tender and construction level of suitability. Shed to be included as a Design and Construct component in the tender. Environmental Approval - Works Approval and Licence Application process through the DWER. Earthworks - Shaping of the existing area to accommodate construction activities, including vegetation clearing and limited trimming/filling of perimeter slopes. Stomwater Control - Minor stormwater diversion. Limestone or road base at 200 mm thick below all bitumen sealed areas. Shed expansion - Doubling of the size of the existing 6 m x 15 m x 3 m shed, including tie-in to existing and limited services (power from gatehouse). 2 x 3 m sliding doors, roof ski-light.	Item Item Item Item	200	1 \$ 1 \$ 1 \$ 1 \$ 1 \$	5,000.00 2,000.00 10,000.00 5,000.00 25.00 35,000.00	\$ \$ \$ \$ \$ \$	219,765.0 transfer 5,000.0 2,000.0 5,000.0 50,000.0 35,000.0
Reus Issu tatio	Sub-Total e Shop mption is that if the reuse shop is going to be developed, the n and be a single project. Detailed Design Drawings and Specification - To tender and construction level of suitability. Shed to be included as a Design and Construct component in the tender. Environmental Approval - Works Approval and Licence Application process through the DWER. Earthworks - Shaping of the existing area to accommodate construction activities, including vegetation clearing and limited trimming/filling of perimeter slopes. Stomwater Control - Minor stormwater diversion. Limestone or road base at 200 mm thick below all bitumen sealed areas. Shed expansion - Doubling of the size of the existing 6 m x 15 m x 3 m shed, including tie-in to existing and limited services (power from gatehouse). 2 x 3 m sliding doors, roof ski-light. Bitumen seal and aggregate chips.	Item Item Item Item m2		1 \$ 1 \$ 1 \$ 1 \$ 1 \$	5,000.00 2,000.00 10,000.00 5,000.00 25.00	\$ \$ \$ \$ \$	219,765.0 transfer 5,000.0 2,000.0 5,000.0 50,000.0 35,000.0
Reus Assu 1 2 3 4 5 6	Sub-Total e Shop mption is that if the reuse shop is going to be developed, the n and be a single project. Detailed Design Drawings and Specification - To tender and construction level of suitability. Shed to be included as a Design and Construct component in the tender. Environmental Approval - Works Approval and Licence Application process through the DWER. Earthworks - Shaping of the existing area to accommodate construction activities, including vegetation clearing and limited trimming/filling of perimeter slopes. Stomwater Control - Minor stormwater diversion. Limestone or road base at 200 mm thick below all bitumen sealed areas. Shed expansion - Doubling of the size of the existing 6 m x 15 m x 3 m shed, including tie-in to existing and limited services (power from gatehouse). 2 x 3 m sliding doors, roof ski-light.	Item Item Item m2 Item	200	1 \$ 1 \$ 1 \$ 1 \$ 1 \$	5,000.00 2,000.00 10,000.00 5,000.00 25.00 35,000.00	\$ \$ \$ \$ \$ \$	219,765.0 transfer 5,000.0 2,000.0 10,000.0 5,000.0 50,000.0
Reussu Assu 1 2 3 4 5 5 6 7	Sub-Total e Shop mption is that if the reuse shop is going to be developed, the n and be a single project. Detailed Design Drawings and Specification - To tender and construction level of suitability. Shed to be included as a Design and Construct component in the tender. Environmental Approval - Works Approval and Licence Application process through the DWER. Earthworks - Shaping of the existing area to accommodate construction activities, including vegetation clearing and limited trimming/filling of perimeter slopes. Stomwater Control - Minor stormwater diversion. Limestone or road base at 200 mm thick below all bitumen sealed areas. Shed expansion - Doubling of the size of the existing 6 m x 15 m x 3 m shed, including tie-in to existing and limited services (power from gatehouse). 2 x 3 m sliding doors, roof ski-light. Bitumen seal and aggregate chips.	Item Item Item m2 Item	200	1 \$ 1 \$ 1 \$ 1 \$ 1 \$	5,000.00 2,000.00 10,000.00 5,000.00 25.00 35,000.00	\$ \$ \$ \$ \$ \$ \$ \$	219,765.0 transfer 5,000.0 2,000.0 5,000.0 50,000.0 35,000.0 30,000.0
Reussu tatio 1 2 3 4 5 5 6 7 8	Sub-Total e Shop mption is that if the reuse shop is going to be developed, the n and be a single project. Detailed Design Drawings and Specification - To tender and construction level of suitability. Shed to be included as a Design and Construct component in the tender. Environmental Approval - Works Approval and Licence Application process through the DWER. Earthworks - Shaping of the existing area to accommodate construction activities, including vegetation clearing and limited trimming/filling of perimeter slopes. Stomwater Control - Minor stormwater diversion. Limestone or road base at 200 mm thick below all bitumen sealed areas. Shed expansion - Doubling of the size of the existing 6 m x 15 m x 3 m shed, including tie-in to existing and limited services (power from gatehouse). 2 x 3 m sliding doors, roof ski-light. Bitumen seal and aggregate chips. Kerbing - Allowance for some kerbing along the sealed access road.	Item Item Item m2 Item m2 m	2000		5,000.00 2,000.00 10,000.00 5,000.00 25.00 35,000.00 15.00 40.00	\$ \$ \$ \$ \$ \$ \$ \$ \$ \$	219,765.0 transfer 5,000.0 2,000.0 5,000.0 50,000.0 35,000.0 30,000.0 2,400.0
Reussu tatio 1 2 3 4 5 5 6 7 7 8 9	Sub-Total         e Shop         mption is that if the reuse shop is going to be developed, the n and be a single project.         Detailed Design Drawings and Specification - To tender and construction level of suitability. Shed to be included as a Design and Construct component in the tender.         Environmental Approval - Works Approval and Licence Application process through the DWER.         Earthworks - Shaping of the existing area to accommodate construction activities, including vegetation clearing and limited trimming/filling of perimeter slopes.         Stomwater Control - Minor stormwater diversion.         Limestone or road base at 200 mm thick below all bitumen sealed areas.         Shed expansion - Doubling of the size of the existing 6 m x 15 m x 3 m shed, including tie-in to existing and limited services (power from gatehouse). 2 x 3 m sliding doors, roof ski-light.         Bitumen seal and aggregate chips.         Kerbing - Allowance for some kerbing along the sealed access road.         Road marking	Item Item Item m2 Item m2 Item	2000		5,000.00 2,000.00 10,000.00 5,000.00 25.00 35,000.00 15.00 40.00 2,000.00	\$ \$ \$ \$ \$ \$ \$ \$ \$ \$	219,765.0 transfer 5,000.0 2,000.0 5,000.0 50,000.0 35,000.0 30,000.0 2,400.0 2,000.0
Reus ssu tatio 1 2 3 4 5 5 6 7 7 8 9 10	Sub-Total         e Shop         mption is that if the reuse shop is going to be developed, the         n and be a single project.         Detailed Design Drawings and Specification - To tender         and construction level of suitability. Shed to be included as         a Design and Construct component in the tender.         Environmental Approval - Works Approval and Licence         Application process through the DWER.         Earthworks - Shaping of the existing area to accommodate         construction activities, including vegetation clearing and         limited trimming/filling of perimeter slopes.         Stomwater Control - Minor stormwater diversion.         Limestone or road base at 200 mm thick below all bitumen         sealed areas.         Shed expansion - Doubling of the size of the existing 6 m x         15 m X 3 m shed, including tie-in to existing and limited         services (power from gatehouse). 2 x 3 m sliding doors, roof         ski-light.         Bitumen seal and aggregate chips.         Kerbing - Allowance for some kerbing along the sealed         access road.         Road marking         Signage	Item Item Item m2 Item m2 Item Item	2000		5,000.00 2,000.00 10,000.00 5,000.00 25.00 35,000.00 15.00 40.00 2,000.00 3,000.00	\$ \$ \$ \$ \$ \$ \$ \$ \$ \$	219,765.0 transfer 5,000.0 2,000.0 10,000.0 5,000.0 5,000.0 35,000.0 35,000.0 2,400.0 2,000.0 3,000.0
Reus Assu 1 2 3 4 5 5 6 7 7 8 9 10 11	Sub-Total         e Shop         mption is that if the reuse shop is going to be developed, the         n and be a single project.         Detailed Design Drawings and Specification - To tender         and construction level of suitability. Shed to be included as         a Design and Construct component in the tender.         Environmental Approval - Works Approval and Licence         Application process through the DWER.         Earthworks - Shaping of the existing area to accommodate         construction activities, including vegetation clearing and         limited trimming/filling of perimeter slopes.         Stomwater Control - Minor stormwater diversion.         Limestone or road base at 200 mm thick below all bitumen         sealed areas.         Shed expansion - Doubling of the size of the existing 6 m x         15 m x 3 m shed, including tie-in to existing and limited         services (power from gatehouse). 2 x 3 m sliding doors, roof         ski-light.         Bitumen seal and aggregate chips.         Kerbing - Allowance for some kerbing along the sealed         access road.         Road marking         Signage         Water Supply - Tank, pump and distribution piping.	Item Item Item m2 Item m2 Item Item Item	2000		5,000.00 2,000.00 10,000.00 5,000.00 25.00 35,000.00 15.00 40.00 2,000.00 3,000.00 5,000.00	\$ \$ \$ \$ \$ \$ \$ \$ \$ \$ \$ \$ \$ \$ \$ \$ \$	219,765.0 transfer 5,000.0 2,000.0 10,000.0 5,000.0 50,000.0 35,000.0 30,000.0 2,400.0 2,000.0 3,000.0 5,000.0
Reus Assu 1 2 3 4 5 5 6 7 7 8 9 10 11 12	Sub-Total a Shop mption is that if the reuse shop is going to be developed, the n and be a single project. Detailed Design Drawings and Specification - To tender and construction level of suitability. Shed to be included as a Design and Construct component in the tender. Environmental Approval - Works Approval and Licence Application process through the DWER. Earthworks - Shaping of the existing area to accommodate construction activities, including vegetation clearing and limited trimming/filling of perimeter slopes. Stomwater Control - Minor stormwater diversion. Limestone or road base at 200 mm thick below all bitumen sealed areas. Shed expansion - Doubling of the size of the existing 6 m x 15 m x 3 m shed, including tie-in to existing and limited services (power from gatehouse). 2 x 3 m sliding doors, roof ski-light. Bitumen seal and aggregate chips. Kerbing - Allowance for some kerbing along the sealed access road. Road marking Signage Water Supply - Tank, pump and distribution piping. Miscellaneous	Item Item Item m2 Item m2 Item Item	2000		5,000.00 2,000.00 10,000.00 5,000.00 25.00 35,000.00 15.00 40.00 2,000.00 3,000.00	\$ \$ \$ \$ \$ \$ \$ \$ \$ \$ \$ \$ \$ \$ \$ \$ \$ \$ \$	219,765.0 transfer 5,000.0 2,000.0 2,000.0 5,000.0 5,000.0 30,000.0 2,400.0 2,000.0 3,000.0 5,000.0
Reus Assu tatio 1 2 3 4 5 6 7 7 8 9 10 11 12	Sub-Total         a Shop         mption is that if the reuse shop is going to be developed, the n and be a single project.         Detailed Design Drawings and Specification - To tender and construction level of suitability. Shed to be included as a Design and Construct component in the tender.         Environmental Approval - Works Approval and Licence Application process through the DWER.         Earthworks - Shaping of the existing area to accommodate construction activities, including vegetation clearing and limited trimming/filling of perimeter slopes.         Stomwater Control - Minor stormwater diversion.         Limestone or road base at 200 mm thick below all bitumen sealed areas.         Shed expansion - Doubling of the size of the existing 6 m x 15 m x 3 m shed, including tie-in to existing and limited services (power from gatehouse). 2 x 3 m sliding doors, roof ski-light.         Bitumen seal and aggregate chips.         Kerbing - Allowance for some kerbing along the sealed access road.         Road marking         Signage         Water Supply - Tank, pump and distribution piping.         Miscellaneous         Contingency 15%	Item Item Item m2 Item m2 Item Item Item	2000		5,000.00 2,000.00 10,000.00 5,000.00 25.00 35,000.00 15.00 40.00 2,000.00 3,000.00 5,000.00	\$ \$ \$ \$ \$ \$ \$ \$ \$ \$ \$ \$ \$ \$ \$ \$ \$ \$ \$	219,765.0 transfer 5,000.0 2,000.0 5,000.0 5,000.0 30,000.0 2,400.0 2,400.0 2,000.0 5,000.0 2,400.0 2,000.0 5,000.0 2,000.0 2,000.0
1 1 2 3 4 5 6 7 8 9 10	Sub-Total         e Shop         mption is that if the reuse shop is going to be developed, the         n and be a single project.         Detailed Design Drawings and Specification - To tender         and construction level of suitability. Shed to be included as         a Design and Construct component in the tender.         Environmental Approval - Works Approval and Licence         Application process through the DWER.         Earthworks - Shaping of the existing area to accommodate         construction activities, including vegetation clearing and         limited trimming/filling of perimeter slopes.         Stomwater Control - Minor stormwater diversion.         Limestone or road base at 200 mm thick below all bitumen         sealed areas.         Shed expansion - Doubling of the size of the existing 6 m x         15 m x 3 m shed, including tie-in to existing and limited         services (power from gatehouse). 2 x 3 m sliding doors, roof         ski-light.         Bitumen seal and aggregate chips.         Kerbing - Allowance for some kerbing along the sealed         access road.         Road marking         Signage         Water Supply - Tank, pump and distribution piping.	Item Item Item m2 Item m2 Item Item	2000		5,000.00 2,000.00 10,000.00 5,000.00 25.00 35,000.00 15.00 40.00 2,000.00 3,000.00 5,000.00	\$ \$ \$ \$ \$ \$ \$ \$ \$ \$	219,765.0 transfer 5,000.0 2,000.0 10,000.0 5,000.0 50,000.0 35,000.0 35,000.0 2,400.0 2,000.0 3,000.0 5,000.0
1 2 3 4 5 6 7 7 8 9 10 11 12	Sub-Total a Shop mption is that if the reuse shop is going to be developed, the n and be a single project. Detailed Design Drawings and Specification - To tender and construction level of suitability. Shed to be included as a Design and Construct component in the tender. Environmental Approval - Works Approval and Licence Application process through the DWER. Earthworks - Shaping of the existing area to accommodate construction activities, including vegetation clearing and limited trimming/filling of perimeter slopes. Stomwater Control - Minor stormwater diversion. Limestone or road base at 200 mm thick below all bitumen sealed areas. Shed expansion - Doubling of the size of the existing 6 m x 15 m x 3 m shed, including tie-in to existing and limited services (power from gatehouse). 2 x 3 m sliding doors, roof ski-light. Bitumen seal and aggregate chips. Kerbing - Allowance for some kerbing along the sealed access road. Road marking Signage Water Supply - Tank, pump and distribution piping. Miscellaneous	Item Item Item m2 Item m2 Item Item Item	2000		5,000.00 2,000.00 10,000.00 5,000.00 25.00 35,000.00 15.00 40.00 2,000.00 3,000.00 5,000.00	\$ \$ \$ \$ \$ \$ \$ \$ \$ \$ \$ \$ \$ \$ \$ \$ \$ \$ \$	219,765.0 transfer 5,000.0 2,000.0 2,000.0 5,000.0 5,000.0 30,000.0 2,400.0 2,000.0 3,000.0 5,000.0
1 1 2 3 4 5 6 7 8 9 10 11 12	Sub-Total a Shop mption is that if the reuse shop is going to be developed, the n and be a single project. Detailed Design Drawings and Specification - To tender and construction level of suitability. Shed to be included as a Design and Construct component in the tender. Environmental Approval - Works Approval and Licence Application process through the DWER. Earthworks - Shaping of the existing area to accommodate construction activities, including vegetation clearing and limited trimming/filling of perimeter slopes. Stomwater Control - Minor stormwater diversion. Limestone or road base at 200 mm thick below all bitumen sealed areas. Shed expansion - Doubling of the size of the existing 6 m x 15 m x 3 m shed, including tie-in to existing and limited services (power from gatehouse). 2 x 3 m sliding doors, roof ski-light. Bitumen seal and aggregate chips. Kerbing - Allowance for some kerbing along the sealed access road. Road marking Signage Water Supply - Tank, pump and distribution piping. Miscellaneous	Item Item Item m2 Item m2 Item Item Item	2000		5,000.00 2,000.00 10,000.00 5,000.00 25.00 35,000.00 15.00 40.00 2,000.00 3,000.00 5,000.00	\$ \$ \$ \$ \$ \$ \$ \$ \$ \$ \$ \$ \$ \$ \$ \$ \$ \$ \$	219,765.0 transfer 5,000.0 2,000.0 10,000.0 5,000.0 5,000.0 30,000.0 2,400.0 2,400.0 3,000.0 5,000.0



Attachment No. 3 – Facility Operating Cost Estimate

This page is intentionally left blank.





## Shire of Northam

## Transfer Station and Tip Shop Cost Estimate - Annual Operating Costs

Item	Description	Unit	Quantity	1.1	Rate		Cost
Trans	fer Station						
o the nove proxir small and t	mption - The transfer station will be included in the Facility Ma e transfer station. Waste bins will be provided by the Facility M d by the Facility Manager to the landfill. Bulk recyclables (met mity to the drop-off area and then the Facility Manager will reli- general recyclable materials will be removed from site by the he Shire will arrange for the material to be removed from site. Staff member	anager a al and g ocate the	and all mate reenwaste) e material to lanager. All	erial will a l oth	l collected in be stockpiled larger on-site	the d in sto vill b	bins will be close ckpile. Othe
	Bin hire - front-lift bins			\$	600.00		6,000.00
_	Waste Material Removal - to landfill daily (5 days/week)	No. Item	260	-	100.00		26,000.00
_	Bulk Recycling Material Removal - to stockpile weekly	Item		\$	200.00	\$	10,400.00
_	General Recycling Material Removal - off site monthly	Item		\$	1.000.00	\$	12,000.00
	E-Waste, tyres, used oil, drumMuster - to stockpiled weekly	Item	52	-	200.00	\$	10,400.00
	Miscellaneous/Maintenance	Item		\$	5,000.00	\$	5,000.00
-	Contingency 15%	nem	-	+*	5,000.00	\$	20,220.00
0	Sub-Total	1		-		_	155.020.00
Assui Sun).	hop - Option 1: Facility Manager Operation mption - That the tip shop will be managed by the Shire, and Two 0.6 FTE staff members cover all opening hours and afte bed off during the week when the facility is not manned will be	r hours a	organisation	1 of	the facility. N	Mate	erial that is
Assur Sun), dropp mater	mption - That the tip shop will be managed by the Shire, and Two 0.6 FTE staff members cover all opening hours and afte bed off during the week when the facility is not manned will be rial will be stockpiled in the shed until one of the Shire staff co	manage manage me to si	organisation ed by the tr te to organi	n of ans ise 1	the facility. N fer station at the material f	Mate ten for c	erial that is dant. The lisplay.
Assur Sun), dropp mater 1	mption - That the tip shop will be managed by the Shire, and Two 0.6 FTE staff members cover all opening hours and after bed off during the week when the facility is not manned will be rial will be stockpiled in the shed until one of the Shire staff co Facility Manager	manage me to si Item	organisation ed by the tr te to organi 1.2	n of ans ise t	the facility. M fer station at the material f 65,000.00	Materior of C	erial that is dant. The lisplay. 78,000.00
Assur Sun), dropp mater 1 2	mption - That the tip shop will be managed by the Shire, and Two 0.6 FTE staff members cover all opening hours and afte oed off during the week when the facility is not manned will be rial will be stockpiled in the shed until one of the Shire staff co Facility Manager Shire Management and Supervision	manage manage me to si Item FTE	organisation ed by the transition te to organi 1.2 0.1	n of ans ise 1 \$ \$	the facility. M fer station at the material f 65,000.00 100,000.00	Materior c	arial that is dant. The lisplay. 78,000.00 10,000.00
Assur Sun), dropp mater 1 2 3	mption - That the tip shop will be managed by the Shire, and Two 0.6 FTE staff members cover all opening hours and afte bed off during the week when the facility is not manned will be rial will be stockpiled in the shed until one of the Shire staff co Facility Manager Shire Management and Supervision Services - Electricity/water supply	manage me to si Item FTE Item	organisation ad by the tr te to organ 1.2 0.1 1	n of ans ise 1 \$ \$ \$	the facility. M fer station at the material f 65,000.00 100,000.00 6,000.00	Materior constructions	arial that is dant. The lisplay. 78,000.00 10,000.00 6,000.00
Assur Sun), dropp mater 1 2 3 4	mption - That the tip shop will be managed by the Shire, and Two 0.6 FTE staff members cover all opening hours and afte oed off during the week when the facility is not manned will be rial will be stockpiled in the shed until one of the Shire staff co Facility Manager Shire Management and Supervision Services - Electricity/water supply Miscellaneous/Maintenance	manage manage me to si Item FTE	organisation ad by the tr te to organ 1.2 0.1 1	n of ans ise 1 \$ \$	the facility. M fer station at the material f 65,000.00 100,000.00	Vate ten or c \$ \$ \$	arial that is dant. The lisplay. 78,000.00 10,000.00 6,000.00 5,000.00
Assur Sun), dropp mater 1 2 3	mption - That the tip shop will be managed by the Shire, and Two 0.6 FTE staff members cover all opening hours and afte bed off during the week when the facility is not manned will be rial will be stockpiled in the shed until one of the Shire staff co Facility Manager Shire Management and Supervision Services - Electricity/water supply	manage me to si Item FTE Item	organisation ad by the tr te to organ 1.2 0.1 1	n of ans ise 1 \$ \$ \$	the facility. M fer station at the material f 65,000.00 100,000.00 6,000.00	Vate for c \$ \$ \$ \$ \$ \$	erial that is dant. The lisplay. 78,000.00 10,000.00 6,000.00 5,000.00 14,850.00
Assur Sun). dropp mater 1 2 3 4 5 Tip S Assur be op that is The n	mption - That the tip shop will be managed by the Shire, and Two 0.6 FTE staff members cover all opening hours and afte bed off during the week when the facility is not manned will be rial will be stockpiled in the shed until one of the Shire staff co Facility Manager Shire Management and Supervision Services - Electricity/water supply Miscellaneous/Maintenance Contingency 15% Sub-Total hop - Option 2: Community Operation mption - That the tip shop will be managed by the community be as a minimum three days per week (Wed, Sat & Sun), but is dropped off during the week when the facility is not manned material will be stockpiled in the shed until one of the community	er hours of manage me to si Item FTE Item Item with min longer i will be r	organisation ed by the tr te to organi 1.2 0.1 1 1 1 1 1 1 1 1 1 1 1 1 1 1 1 1 1 1	emicunit	the facility. M fer station at the material f 65,000.00 100,000.00 5,000.00 5,000.00 ent from the y operators s e transfer sta	Mate ten for c \$ \$ \$ \$ \$ \$ \$ \$ \$ \$ \$ \$ \$ \$ \$ \$ \$ \$ \$	enal that is dant. The lisplay. 78,000.00 6,000.00 5,000.00 14,850.00 113,850.00 e, and will rish. Materia a attendant.
Assur Sun). dropp mate 1 2 3 4 5 5 5 5 5 5 5 5 5 5 5 5 5 5 5 5 5 5	mption - That the tip shop will be managed by the Shire, and Two 0.6 FTE staff members cover all opening hours and afte bed off during the week when the facility is not manned will be rial will be stockpiled in the shed until one of the Shire staff co Facility Manager Shire Management and Supervision Services - Electricity/water supply Miscellaneous/Maintenance Contingency 15% Sub-Total hop - Option 2: Community Operation mption - That the tip shop will be managed by the community ben as a minimum three days per week (Wed, Sat & Sun), but s dropped off during the week when the facility is not manned material will be stockpiled in the shed until one of the communi- splay.	with min longer i with or si ltem FTE ltem ltem	organisation ed by the tr te to organi 1.2 0.1 1 1 1 1 1 1 1 1 1 1 1 1 1 1 1 1 1 1	emicunit	the facility. M fer station at the material f 65,000.00 100,000.00 5,000.00 5,000.00 ent from the y operators s e transfer sta	Mate ten for c \$ \$ \$ \$ \$ \$ \$ \$ \$ \$ \$ \$ \$ \$ \$ \$ \$ \$ \$	enal that is dant. The lisplay. 78,000.00 6,000.00 5,000.00 14,850.00 113,850.00 e, and will rish. Materia a attendant.
Assur Sun). dropp mater 1 2 3 4 5 5 5 7 1 5 5 5 5 7 1 5 7 1 7 1 1	mption - That the tip shop will be managed by the Shire, and Two 0.6 FTE staff members cover all opening hours and afte bed off during the week when the facility is not manned will be rial will be stockpiled in the shed until one of the Shire staff co Facility Manager Shire Management and Supervision Services - Electricity/water supply Miscellaneous/Maintenance Contingency 15% Sub-Total hop - Option 2: Community Operation mption - That the tip shop will be managed by the community ben as a minimum three days per week (Wed, Sat & Sun), but s dropped off during the week when the facility is not manned material will be stockpiled in the shed until one of the community splay.	with min longer i with operation with mon longer i will be r ity operation	organisation ed by the tr te to organi 1.2 0.1 1 1 1 1 1 1 1 1 1 1 1 1 1 1 1 1 1 1	emounities of the second secon	the facility. M fer station at the material f 65,000.00 100,000.00 6,000.00 5,000.00 5,000.00 ent from the y operators s e transfer sta ite to organis	Mate ten for c \$ \$ \$ \$ \$ \$ \$ \$ \$ \$ \$ \$ \$ \$ \$ \$ \$ \$ \$	enal that is dant. The lisplay. 78,000.00 6,000.00 5,000.00 14,850.00 113,850.00 e, and will ish. Materia a attendant. re material
Assur Sun), droppp mater 1 2 3 4 5 5 5 5 5 5 5 5 5 5 5 5 5 5 5 5 5 5	mption - That the tip shop will be managed by the Shire, and Two 0.6 FTE staff members cover all opening hours and afte bed off during the week when the facility is not manned will be rial will be stockpiled in the shed until one of the Shire staff co Facility Manager Shire Management and Supervision Services - Electricity/water supply Miscellaneous/Maintenance Contingency 15% Sub-Total hop - Option 2: Community Operation mption - That the tip shop will be managed by the community ben as a minimum three days per week (Wed, Sat & Sun), but is dropped off during the week when the facility is not manned material will be stockpiled in the shed until one of the community play. Community operators Shire Management and Supervision	with min longer i with or si ltem FTE ltem ltem	imal managed by the communication of the communicat	eminito s	the facility. M fer station at the material f 65,000.00 100,000.00 5,000.00 5,000.00 ent from the y operators s e transfer sta ite to organis	Materian Mat	enal that is dant. The lisplay. 78,000.00 6,000.00 5,000.00 14,850.00 113,850.00 e, and will ish. Materia a tatendant re material 10,000.00
Assur Sun). droppp mater 1 2 3 4 5 5 5 5 5 5 5 5 5 5 5 5 5 5 5 5 5 5	mption - That the tip shop will be managed by the Shire, and Two 0.6 FTE staff members cover all opening hours and afte bed off during the week when the facility is not manned will be rial will be stockpiled in the shed until one of the Shire staff co Facility Manager Shire Management and Supervision Services - Electricity/water supply Miscellaneous/Maintenance Contingency 15% Sub-Total hop - Option 2: Community Operation mption - That the tip shop will be managed by the community ben as a minimum three days per week (Wed, Sat & Sun), but s dropped off during the week when the facility is not manned material will be stockpiled in the shed until one of the community splay.	with min longer i with operative No. FTE	imal managed by the communication of the communicat	eme on of ans set s s s s s s eme unit s s s s s s s s s s s s s s s s s s s	the facility. M fer station at the material f 65,000.00 100,000.00 6,000.00 5,000.00 5,000.00 ent from the y operators s e transfer sta ite to organis	Mate ten for c \$ \$ \$ \$ \$ \$ \$ \$ \$ \$ \$ \$ \$ \$ \$ \$ \$ \$ \$	enal that is dant. The lisplay. 78,000.00 6,000.00 5,000.00 14,850.00 113,850.00 e, and will rish. Materia a attendant.
Assun). Sun). droppmaten 1 2 3 4 5 5 1 1 5 5 5 5 5 5 5 5 5 5 5 5 5 5 5	mption - That the tip shop will be managed by the Shire, and Two 0.6 FTE staff members cover all opening hours and afte bed off during the week when the facility is not manned will be rial will be stockpiled in the shed until one of the Shire staff co Facility Manager Shire Management and Supervision Services - Electricity/water supply Miscellaneous/Maintenance Contingency 15% Sub-Total hop - Option 2: Community Operation mption - That the tip shop will be managed by the community been as a minimum three days per week (Wed, Sat & Sun), but s dropped off during the week when the facility is not manned material will be stockpiled in the shed until one of the communi- splay. Community operators Shire Management and Supervision Services - Electricity/water supply	with min longer i with min bonger i will be r ity opera	imal managed by the communication of the communicat	emounition s	the facility. M fer station at the material f 65,000.00 6,000.00 5,000.00 5,000.00 ent from the y operators s e transfer sta ite to organis	Materian Shill Shi	enal that is dant. The lisplay. 78,000.00 6,000.00 5,000.00 14,850.00 113,850.00 e, and will rish. Materia a tatendant. re material 10,000.00 6,000.00

FTE = Full Time Employee



Cr C R Antonio declared an "Impartiality" interest in item 12.3.3 - State Administrative Tribunal – Request for reconsideration - Development Application for Spencers Brook Quarry (Italia Stone Pty Ltd) - Lot 93 Spencers Brook Road, Muluckine as the Directors of company who own land of this application are well known to him.

Cr J E G Williams declared an "Impartiality" interest in item 12.3.3 - State Administrative Tribunal – Request for reconsideration - Development Application for Spencers Brook Quarry (Italia Stone Pty Ltd) - Lot 93 Spencers Brook Road, Muluckine as she is a member of Spencers Brook and Clackline Progress Associations, and a regular user of Spencers Brook Road. Progress Associations lodged submissions against the proposal when first presented.

12.3.3 State Administrative Tribunal – Request for reconsideration -Development Application for Spencers Brook Quarry (Italia Stone Pty Ltd) - Lot 93 Spencers Brook Road, Muluckine

Address:	Lot 93 Spencers Brook Road, Muluckine
Owner:	Zippo Pty Ltd
Applicant	Italia Stone Pty Ltd
File Reference:	P18003/A753
Reporting Officer:	Chadd Hunt
	Executive Manager Development Services
Responsible Officer:	Chadd Hunt
	Executive Manager Development Services
Officer Declaration	Nil
of Interest	
Voting Requirement	Simple Majority
Press release to be	No
issued	

### BRIEF

Council determined an application for an extractive industry on Lot 93 Spencers Brook Road, Muluckine (the subject site) at its meeting held on 20<sup>th</sup> June 2018.

Following that determination, the applicant subsequently lodged an application for a review of this decision with the State Administrative Tribunal (SAT). In accordance with SAT standard procedures a Directions hearing was held on 10<sup>th</sup> August 2018 which resulted in the matter being referred to a Mediation hearing.

A mediation hearing was held on 21<sup>st</sup> August 2018 involving staff, elected members, the landowner, applicant and their appointed consultant Edge



Planning and Property. The mediation involved a site inspection of the property and originally proposed haul route.

At the mediation hearing the member made the following orders-

1. By 14 September 2018 the applicant is to prepare and provide to the respondent and file with the Tribunal further submissions on transport routes. 2. Pursuant to s 31(1) of the State Administrative Tribunal Act 2004 (WA) the respondent, considering the applicant's further submissions, is invited to reconsider its decision on or before 17 October 2018.

3. The proceeding is adjourned to a further direction hearing at 9.30am on Friday 2 November 2018 at 565 Hay Street, Perth, Western Australia.

The applicant has now submitted further information to Council regarding the proposed access routes.

In accordance with the above order Council is requested to reconsider its decision regarding the proposed development.

### ATTACHMENTS

Attachment 1:	SAT Orders.
Attachment 2:	Submission from Edge Planning and Property.
Attachment 3:	Transport Routes Assessment prepared by Edge Planning
	and Property.
Attachment 4:	SAT Info Sheet 7- Invitation for an original decision maker to
	reconsider a decision.

### BACKGROUND / DETAILS

The application was determined at the ordinary Council Meeting held on the 20<sup>th</sup> June 2018 and significant background information is provided within the report and attachments.

In submitting the request for review the following conditions are the subject of the reconsideration request -6, 10, 11, 13, 14, 16, 22, 23, 25 and 26.

Of those conditions 6,13, 14, 16, 23 and 25 apply to the proposed transport route which is the main aspect of the appeal. The other conditions that are subject to review (10, 11, 22 and 26) staff believe that the **applicants'** submissions are valid.

In order to support their request for reconsideration of the transport route the applicant has submitted further information in the form of a Transport Routes Assessment report (please refer to Attachment 3).





The report initially considers four options for the transport of the materials as follows –

Option 1 – Applicants preferred route (Spencers Brook Road)

Option 2 - Councils preferred transport route (internal and Northam-York Road)

Option 3 – Spencers Brook/Trimmer Road

Option 4- Newcastle Road via Northam Town site

Following an initial assessment, the applicants have not supported the use of option 3 or 4 and have provided detailed information on Option 1 and 2.

Key submissions made within the Transport Routes Assessment report are – Option 1 (Spencers Brook Road)

Based on Attachment 7, it is concluded that Option 1 best addresses the range of criteria compared to the other transport options. There are no identified 'fatal flaws' that would preclude use of Spencers Brook Road between Clackline and the quarry. The applicant's preferred transport route is further considered in this report.

It is noted that Spencers Brook – York Road, which is a 'regional distributor', is an important connector road between Northam and York. Spencers Brook – York Road intersects with Spencers Brook Road at the Spencers Brook townsite. A considerable portion of heavy vehicle traffic, on the section of Spencers Brook Road between Clackline and the Spencers Brook townsite, either comes from or goes along the Spencers Brook - York Road. This is particularly the case during harvest.

Option 2 (internal and Northam-York Road)

There are a range of 'fatal flaws' with Option 2 including practicality, viability and not addressing legal tests.

Other than the existing track, there is no other realistic route between the quarry and Northam-York Road. This existing track, which often runs on or near the top of ridges, is not suitable for RAVs largely to due to topographical constraints in the western section.

Attachments 8, 9 and 10, along with site inspection, reveals the existing track is not practical for RAVs due in part to excessive slopes, dangerous crests, watercourse crossings, narrowness, not built to RAV standards, expense etc.

There is distance of approximately 11 kilometres using the winding track between the quarry and Northam-York Road.

As outlined in section 2.3, the land between the quarry and Northam-York Road is in parts steeply undulating. The area is characterised with having slopes that are well above the 3% slope that are suitable for a fully loaded RAV3 can **comfortably traverse, assuming at a low speed (with no 'run-up' speed), and** safely descend on unsealed routes. Considerably parts of the area have slopes around 6 – 7%, with some areas having slopes of around 12 – 14%.



Attachment 11 provides a series of photos between the quarry and Northam-York Road. The photos clearly show how challenging and unrealistic the topography is along financial implications for creek crossings etc.

The current track has inadequate width to cater for the two-way movement of heavy vehicles and is not suitably constructed to handle RAVs.

Even if there was a practical alignment, all the way between the quarry and Northam-York Road, Italia Stone estimate the cost to construct a private road to accommodate RAVs for a distance of approximately 11 kilometres would be significant (possibly upwards of \$2.5 million to address creek/watercourse crossings, widen to allow to two-way movement).

In addition to the above, Italia Stone's preliminary estimate to construct the intersection of the private road with the Northam-York Road is around \$200,000 to meet Main Roads Western Australia standards. This cost could be higher if services are required to be relocated.

Other constraints relating to Option 2 are set out in Attachments 6 and 7.

### CONSIDERATIONS

Strategic Community / Corporate Business Plan

Theme Area 1: Economic Growth

Outcome 1.1 The Shire of Northam is an attractive investment destination for a variety of economic sectors.

### Financial / Resource Implications

At this stage the only financial and resource implication has been staff time and resources. Should the matter proceed to a full hearing at SAT then additional costs will be incurred in engaging external consultants to assist in representing Council.

### Legislative Compliance

In accordance with the Info sheet provided by SAT Council is required to reconsider the matter under the provisions of the State Administrative Tribunal Act 2004 and then either –

- Reaffirm the decision
- Vary the decision
- Set aside the decision and substitute a new decision

### Policy Implications

**Council's Local Planning Policy 21**- Extractive Industry applies to all application for extractive industries within the Shire of Northam.

### Stakeholder Engagement / Consultation

As indicated previously within this report the mediation session was held with representatives from Council, staff, the applicant and landowner. It was indicated at the original Directions hearing that third-party representation was not supported for the mediation session.



Those residents that made a submission on the original application have been advised that an appeal has been lodged and that the matter was likely to be reconsidered at this round of council meetings.

**Risk Implications** 

As this proposal is now the subject of a SAT application, should Council resolve to amend the approval to comply with the request from the applicant, they may withdraw from further proceedings. However, should Council not agree to amend the conditions then the applicants still have the right to proceed to a full hearing. If this is the case, then the SAT will determine the matter in accordance with the Planning and Development Act and the State Administrative Tribunal Act 2004.

### OFFICER'S COMMENT

As indicated within the report the primary consideration for Council is the proposed access route. In staffs opinion the other matters raised within the SAT review can be addressed as per the table below:

Existing Condition No	Current Wording	Applicants submission	Staff Comment
6	A maximum of 10 outgoing loads (total of 20 vehicle movements) associated with the extractive industry are permitted along Yilgarn Avenue per day, for a combined maximum total of 180 days per year. If a variance to this condition is required by the applicant, a written request shall be made and considered for approval by Council.	The condition is generally acceptable, except to the extent that it references Yilgarn Avenue and not Spencers Brook Road. Spencers Brook Road is the closest public road, an approved Restricted Access Vehicle (RAV3) route and the applicant's preferred transport route. Refer to the response to Condition No. 25.	This condition is dependent on the outcome of Condition 25.
10	The applicant is to obtain a valid extractive industry licence from the local government under the Shire's Extractive Industries Local Law 2008.	This condition does not have a planning purpose and is superfluous as it relates to a separate approval required under the Shire's Extractive Industries	Agree – the applicant is required under the Shire f Northam Extractive Industry Local law to apply and obtain an extractive industry licence prior to



Existing			
Condition	Current Wording	Applicants submission	Staff Comment
		Local Law. Seek deletion of the condition.	commencing operations. The recommendation has been modified to include a statement that Council can issue an extractive industry licence.
	A blasting schedule to be provided to the satisfaction of the local government.	This condition does not serve a planning purpose and should be deleted. It also appears to duplicate the requirement for 'blasting management' under Condition number 12a.iii. Condition 12 in part states: 'An environmental management plan is to be prepared and provided to the satisfaction of the local government, and endorsed by the landowner, under the Shire's Extractive Industries Local Law 2008. The Environmental Management Plan shall detailBlasting Management'.	Agree – the matter can be addressed within the Environmental Management Plan and Section 6.4 of the Extractive Industry Local Law which states as follows- 6.4 Blasting (1) A person shall not carry out or permit to be carried out any blasting in the course of excavating unless— (a) the local government has otherwise given approval in respect of blasting generally or in the case of each blast; (b) subject to subclause (2), the blasting takes place only between the hours of 8.00am and 5.00pm, or as determined by the local government, on Mondays to Fridays inclusive; (c) the blasting is carried out in strict accordance with the AS2187 SAA Explosives Code, the



Existing			
Condition	Current Wording	Applicants submission	Staff Comment
No			
			Mines Safety and
			Inspection Act 1994,
			the Environmental
			Protection Act 1986,
			and all relevant local laws of
			the local government;
			and
			(d) in compliance with
			any other conditions
			imposed by the local
			government
			concerning—
			(i) the time and
			duration of blasting;
			(ii) the purposes for
			which the blasting
			may be used; and
			(iii) such other matters
			as the local
			government may
			reasonably require in the interests of
			the safety and
			protection of
			members of the public
			and of property within
			the district.
			Penalty \$5,000.00 for
			each offence, and if
			the offence is of a
			continuing nature, to
			a daily penalty not
			exceeding a fine of
			\$500.00 in respect of each day or part of a
			day during which the
			offence has
			continued.
			(2) A person shall not
			carry out or permit to
			be carried out any
			blasting on a
			Saturday, Sunday or
			Public Holiday except
			with the prior approval



Existing			
Condition	Current Wording	Applicants submission	Staff Comment
			of the local government. Penalty \$2,000
13	Prior to the extractive industry license being issued, a detailed technical plan, prepared by a suitably qualified civil engineer, showing exact road widths, direction of entry and exit, angles of entry and exit, any turning circles and any other relevant information of the proposed intersection of the entry and exit points Northam-York Road shall be submitted to the Shire of Northam for approval.	The condition is generally acceptable, except to the extent that it references Northam- York Road and not Spencers Brook Road (closest public road, approved RAV3 route and the applicant's preferred transport route). Refer to the response to Condition No. 25.	This condition will need to be modified should condition 25 be modified.
14	The applicant shall upgrade the entry and exit crossover points and the section of road at the Quarry/Northam-York Road interface to the satisfaction of Main Roads WA	The condition is generally acceptable, except to the extent that it references Northam- York Road and not Spencers Brook Road (closest public road, approved RAV3 route and the applicants preferred transport route) Refer t the response to Condition No. 25	This condition will need to be modified should condition 25 be modified.
16	The applicant shall pay a road maintenance contribution of 50 cents per tonne, to be utilised for the	The condition is generally acceptable, except to the extent that it references Yilgarn Avenue and not	This condition will need to be modified should condition 25 be modified.



Existing			
Condition	Current Wording	Applicants submission	Staff Comment
	purpose of maintaining the road condition of Yilgarn Avenue. (See Advice Note 16).	Spencers Brook Road (closest public road, approved RAV3 route and <b>the applicant's</b> preferred transport route). Refer to the response to Condition No. 25.	
22	The site is to be rehabilitated using local endemic species to the satisfaction of the Shire of Northam.	The condition is ambiguous and not precise enough. Clarification is needed as to what exactly is required by the Shire to satisfy this condition.	Further clarification will be provided to the applicant.
23	No permit vehicles from this extractive industry are to pass onto any road under control of the Shire of Northam unless the appropriate local government and Main Roads approvals are in place.	This condition requires the applicant to obtain authorisation from another body (Main Roads WA) and should not be imposed as it does not fulfil a planning purpose in the circumstances of the case. Seek deletion of the condition.	In this condition is attempting to ensure that appropriate vehicles operate on approved RAV Routes. Given that other legislation covers this staff have no objection to the deletion.
25	The approved transport route is to be from the quarry site, through adjoining properties being Lots 92, 94 and 13 onto Northam-York Road, Yilgarn Avenue and Great Eastern Highway and return to site along the same route.	See attached Transport Routes Assessment report.	See comments below
26	Failure to comply with any of the conditions outlined may result in the local government revoking this development approval or taking	This condition should be deleted given there is no express or implied provision in the Planning and Development Act 2005 that allows local	Agreed – should development occur outside the approved conditions action can be taken through the Planning and Development Act



Existing Condition No	Current Wording	Applicants submission	Staff Comment
	such other action as considered appropriate by the Shire of Northam as available under the existing legislation and Local Law.	government to revoke or vary development approvals when it has been formally given.	including issuing of Planning Infringements and/or prosecution.

# Transport Routes

Clearly the main issue raised through the initial consultation phase and this appeal has been the proposed use of Spencers Brook Road for the haulage route. The applicant has provided additional information and justification for the use of Spencers Brook Road as the haulage route including the following commitments-

- Limit the number of trucks per day to a maximum of 10 outgoing trips per day and 10 incoming trips per day (total of 20 heavy vehicle trips a day). This compares to the proposed 40 outgoing trips and 40 incoming trips a day (total of 80 heavy vehicle trips a day) in the previously publicly advertised development application;
- The quarry will operate from Monday to Friday and not on Saturdays as originally proposed. The hours of operation, on the quarry site, will be limited to between 0700 to 1700 hours, Monday to Friday, excluding public holidays;
- Heavy vehicle movements on Spencers Brook Road are to be prohibited during school bus operating hours between 0700 and 0830 hours and between 1500 and 1630 hours;
- Truck movements will be 'spaced' out to ensure convoys do not eventuate. It is expected that the quarry, when operating, will generate on average 1 truck per hour to the quarry and will generate on average 1 truck per hour from the quarry;
- Haulage will be campaign drive, therefore transportation of materials will be 'on demand'. This will result in considerable periods of little or no quarry activity and haulage. Over a 12 month period, the quarry will not operate more than 180 days a year;
- To comply with the RAV3 classification of Spencers Brook Road, Italia Stone will use trucks that are compliant with the RAV3 heavy vehicle combinations e.g. B doubles or other smaller prime mover and trailer truck combinations;
- A detailed technical plan, prepared by a suitably qualified civil engineer, will show exact road widths, direction of entry and exit, angles of entry and exit, any turning circles and any other relevant information of the proposed intersection of the entry and exit points onto Spencers Brook Road;
- To upgrade (seal and drain) the entry and exit crossover points and the upgrade (seal and drain) the section of road at the quarry/Spencers Brook Road interface;



- The Spencers Brook Road intersection, entry and exit points to the extraction area is to be maintained by Italia Stone to the Shire's specification during extractive operations;
- Italia Stone will install and maintain approved road signs along the transport route in consultation with the local government (including at the intersection of Spencers Brook Road/Trimmer Road), warning other road users of trucks entering and using the public road system;
- Italia Stone will pay an annual road maintenance contribution of 50 cents per tonne, to be utilised for the purpose of maintaining the condition of Spencers Brook Road. Based on current costs, this represents Italia Stone making an annual contribution of \$42,857.15 to the Shire;
- Heavy vehicles will drive at a reduced speed limit of 80km/h on Spencers Brook Road in general, a reduced speed of 60 km/h through the Spencers Brook townsite and an estimated maximum speed of 50 km/h near the intersection of Trimmer Road/Spencers Brook Road;
- It will formulate, implement and review a Drivers' Code of Conduct (the principles are set in Attachment 14);
- Undertake the noise mitigation commitments in section 6.2;
- Establish and maintain a monitoring program (see section 6.4);
- Trucks will be equipped with GPS tracking which can monitor in real time;
- Review and work with the Shire and community to minimise risks regarding operations during certain times of the year (e.g. harvest); and

# Council Options

As prescribed by the Tribunal Council has three options with regards to the manner in which to deal with the reconsideration.

# Option 1

Council can reaffirm its previous decision with respect to determining the application and require the transport of material through the landowners adjoining property. To effect this option Council would need to resolve that it has reconsidered the matter but reaffirms it resolution from 20<sup>th</sup> June 2018.

# Option 2

Council can, based on the additional information supplied, resolve to modify its approval in accordance with the request submitted. In order to effect this option Council would need to resolve to approve the application subject to conditions (generally in accordance with the resolution of 20<sup>th</sup> June 2018) with the deletion of conditions 10, 11 and 26 and modification to conditions 6, 13, 14, 16, 23 and 25. This in effect would be modifying its previous resolution on the matter.

# Option 3

Council could also resolve to set aside its original decision and substitute a new one. From a practical point of view this would likely mean refusing the application. In order to effect this option Council would be required to rescind



its previous resolution and resolve to refuse the application including reasons for refusal (similar to the unsuccessful motion at the June 20<sup>th</sup> 2018 meeting).

Given the additional information submitted and staff's previous recommendation on the matter it is recommended that Option 2 be implemented.

To assist with Council understanding the proposed modification they have been highlighted in yellow and delted conditions have been struck-through.

### RECOMMENDATION

That Council reconsider its decision of 18th April 2018 (C.3320) with specific reference to Conditions 6, 10, 11, 13, 14, 16, 22, 23, 25, and 26 as requested by the State Administrative Tribunal.

# RECOMMENDATION

That pursuant to the Orders made by the State Administrative Tribunal in accordance with Section 31 of the State Administrative Tribunal act 2004 (WA) the application for the **proposed 'Industry-Extractive' land use** and extractive industry licence at Lot 93 Spencers Brook Road, Muluckine (Lot 93 on Plan 23146) be approved subject to the following conditions:

- 1. This development approval is valid for 10 years from the date of approval and will expire on 20<sup>th</sup> June 2028.
- 2. The development hereby permitted must substantially commence within two years from the date of this determination notice.
- The development hereby permitted taking place in accordance with the approved plans dated 21<sup>st</sup> June 2018 in addition to any documentation endorsed with an 'Approved' stamp by the Shire of Northam.
- 4. Hours of operation on the site shall be limited to between 0700 to 1700 hours, Monday to Friday, excluding public holidays.
- 5. The new excavation area (blasting) is to be limited to the outlined area as per the approved plans (Blast Site Plan & Benching Plan)
- 6. A maximum of 10 outgoing loads (total of 20 vehicle movements) associated with the extractive industry are permitted along Spencers Brook Road <del>Yilgarn Avenue</del> per day, for a combined maximum total of 180 days per year. If a variance to this condition is required by the applicant, a written request shall be made and considered for approval by Council.
- 7. Heavy vehicle movements are to be prohibited during school bus operating hours between 0700 and 0830hrs and 1500 and 1630hrs.



	IONS TO BE MET PRIOR TO THE COMMENCEMENT OF THE WORKS/USE
	The applicant shall establish an initial road maintenance contribution
	of \$42,857.15. The contribution is to be utilised to maintain the road
	condition and will be conducted in compliance with Condition 14 <mark>16</mark> .
	The applicant to provide a rehabilitation amount for \$75,000 (seventy
	five thousand dollars) and such bond, security or bank guarantee to
	be unconditional (no expiry date).
	The applicant is to obtain a valid extractive industry licence from the
	local government under the Shire's Extractive Industries Local Law
	2008.
	A blasting plan and blasting schedule to be provided to the
	satisfaction of the local government.
	An environmental management plan is to be prepared and provided
	to the satisfaction of the local government, and endorsed by the
	landowner, under the Shire's Extractive Industries Local Law 2008. The
	Environmental Management Plan shall detail:
	a. Dust Mitigation
	i. Equipment Source Management
	ii. Internal Access Road Management
	iii. Blasting Management
	b. Drainage
	i. Denote the physical characteristics of any current on-site
	drainage for reinstatement
	ii. Management of drainage (works, surface flow -
	roads/access points)
	c. Rehabilitation
	i. Drainage Management & Reinstatement
	ii. Bund Removal
	iii. Access Road/Hardstand removal.
	iv. Vegetation Planting (Species & Vegetation Stand
	Locations) – Future Use Separation Grazing/Non-Grazing
	Areas
	v. Maintenance Plan – Reinstatement procedure upon
	completion of extractive industry program, or staged
	reinstatement program details.
	d. Other
	i. Denote the physical characteristics of vegetation
	complexes on-site where activities are proposes to be
	undertaken, or where they are to be affected by activities
11	to be undertaken (dust/works).
	Prior to the extractive industry license being issued, a detailed
	technical plan, prepared by a suitably qualified civil engineer,
	showing exact road widths, direction of entry and exit, angles of
	entry and exit, any turning circles and any other relevant information
	of the proposed intersection of the entry and exit points Spencers



Brook Road<del>Northam York</del> Road shall be submitted to the Shire of Northam for approval.

- 12. The applicant shall upgrade the entry and exit crossover points and the section of road at the Quarry/Northam York Spencers Brook Road interface to the satisfaction of the Shire of Northam.
- 13. Prior to commencement of the use, the applicant shall install and maintain approved road signs along the transport route in consultation with the local government, warning other road users of trucks entering and using the public road system.

# CONDITIONS REQUIRING ONGOING COMPLIANCE

- 14. The applicant shall pay a road maintenance contribution of 50 cents per tonne, to be utilised for the purpose of maintaining the road condition of Spencers Brook Road <del>Yilgarn Avenue</del>. (See Advice Note 16).
- 15. The intersection/entry and exit points into the extraction area is to be maintained to Council's specification during extractive operations.
- 16. The internal road infrastructure is to be maintained (smooth operating surfaces to reduce noise impact) and appropriately managed (dust suppression) to the satisfaction of the Shire during extractive operations on an ongoing basis.
- 17. Broadband reverse alarms are to be utilised for on-site equipment and transport vehicles of the applicant and/or their subcontractors **as per the applicant's proposal (See Advice** Note 17).
- 18. Should complaints about vibrations generated by the crusher be received, the applicant is to employ suitably qualified personnel to determine mitigation strategies which shall be submitted to the local government for approval prior to implementation.
- 19. Stock proof fencing is to be maintained along the perimeter of the extractive industry area the site shall be maintained to restrict grazing animals from accessing and damaging the site while the rehabilitation takes place.
- 20. The site is to be rehabilitated using local endemic species to the satisfaction of the Shire of Northam.
- 21. No permit vehicles from this extractive industry are to pass onto any road under control of the Shire of Northam unless the appropriate local government and Main Roads approvals are in place.
- 21. The facility is to operate in accordance with the requirements of Regulation 7 of the Environmental Protection (Noise) Regulations 1997. Should noise complaints be received it shall be the licensee's responsibility to employ a suitably qualified acoustic engineer to determine ascendances and remedies. Where the requirements of Regulation 7 of the Environmental Protection (Noise) Regulations 1997 cannot be satisfied, the licensee shall seek approval for the operation, in accordance with Regulation 17, of the same.



	proved transport route is to be from the quarry site, west along
	ers Brook Road through adjoining properties being Lots 92, 94
	onto Northam York Road, Yilgarn Avenue and Great Eastern
	<del>ay and return to site along the same route.</del>
	to comply with any of the conditions outlined may result in the
	government revoking this development approval or taking
	ther action as considered appropriate by the Shire of Northam
as ava	illable under the existing legislation and Local Law
	NCLUDED WITHIN THE TRAFFIC ROUTES ASSESSMENT
	oplicant is to undertake the commitments provided within the
	ort Routes Assessment, with particular reference to
(i)	The Spencers Brook Road intersection, entry and exit points to
	the extraction area is to be maintained by Italia Stone to the
7112	Shire's specification during extractive operations;
(ii)	Italia Stone will install and maintain approved road signs
	along the transport route in consultation with the local
	government (including at the intersection of Spencers Brook
	Road/Trimmer Road), warning other road users of trucks
71112	entering and using the public road system;
(iii)	Heavy vehicles will drive at a reduced speed limit of 80km/h
	on Spencers Brook Road in general, a reduced speed of 60
	km/h through the Spencers Brook townsite and an estimated
	maximum speed of 50 km/h near the intersection of Trimmer
( ) ) ( ) ( ) ( ) ( ) ( ) ( ) ( ) ( ) (	Road/Spencers Brook Road;
<mark>(i∨)</mark>	It will formulate, implement and review a Drivers' Code of
	Conduct (the principles are set in Attachment 14);
(∨)	Undertake the noise mitigation commitments in section 6.2;
<mark>(∨i)</mark>	Establish and maintain a monitoring program (see section
	6.4);
<mark>(∨ii)</mark>	Trucks will be equipped with GPS tracking which can monitor
· · · · · · · · · · · · · · · · · · ·	in real time;
<mark>(∨iii)</mark>	Review and work with the Shire and community to minimise
	risks regarding operations during certain times of the year
	(e.g. harvest); and
ADVICE NOTES	
	he development the subject of this approval is not substantially
	mmenced within a period of 2 years, or such other period as
	ecified in the approval after the date of the determination, the
	proval shall lapse and be of no further effect.
	ire Officer's will undertake a routine annual inspection of the
	e at the time the extractive industry licence renewal is applied
for	



NOTE 3:	Where an approval has so lapsed, no development shall be
	carried out without the further approval of the local government having first been sought and obtained.
NOTE 4:	If an applicant is aggrieved by this determination there is a right of appeal under the <i>Planning and Development Act 2005</i> . An appeal must be lodged with the State Administrative Tribunal
	within 28 days of the determination.
NOTE 5:	With respect to Condition 10 and 20, upon completion of the site rehabilitation, the applicant is to notify the local government in writing. At this time, local government Officers will conduct a site visit to ensure that the site has been rehabilitated to the satisfaction of the local government.
NOTE 6:	The maximum permitted size for heavy vehicles using the
	approved route (Condition 25) are not to exceed Main Roads WA RAV <mark>3</mark> requirements.
NOTE 7:	The extractive industry is to be carried out in accordance with <b>the Shire's</b> Extractive Industries Local Law 2008 at all times.
NOTE 8:	The extractive industry is to operate in accordance with the
	requirements of the Environmental (Noise) Protection Regulations 1997.
NOTE 9:	Approval for an Extractive Industry Licence is not transferable
	unless written approval is granted by the Shire of Northam, and provided all conditions of the existing approval are met.
NOTE 10:	Site operation to comply with the Mines Safety and Inspection Act 1994 at all times.
NOTE 11:	When the extractive industry ceases the local government may
	review the condition of Spencers Brook Road <del>Yilgarn Avenue</del>
	and, if necessary, draw on the bond/bank guarantee to pay for any work required to return the road to its present standard. Any
	balance of the bond/bank guarantee which thereafter remains
	will to be refunded to the applicant. The local government may
	require the applicant to enter into a legal agreement, prepared
	by the local government's solicitors at the applicant's cost, in
	order to deal with any additional matter of detail concerning the requirements of this approval.
NOTE 12:	With respect to Condition 11, blasting is to occur solely between
	the hours of 8:00AM and 5:00PM on Mondays to Fridays inclusive,
	unless otherwise approved by extraordinary application to, and
	authorisation granted, by the local government. The blasting
	plan shall detail the blasting proposed. The blasting schedule is to include the dates and times when the blasting will occur and
	methods for advising nearby neighbours and the general public.
	Any deviation from the approved schedule must be approved
	by Council.
NOTE 13:	The proposed extractive industry is located adjacent to the Avon
	River. As such, the DWER recommends that stormwater



	<ul> <li>management be in accordance with the Stormwater Management Manual of Western Australia (DWER, 2004-2007) and relevant Water Quality Protection Notes (WQPN) and guidelines including;</li> <li>WQPN 10: Contaminant spills – emergency response</li> <li>WQPN 56: Tanks for elevated chemical storage</li> <li>WQPN 58: Tanks for temporary elevated chemical storage WQPN 65: Toxic and hazardous substances</li> <li>WQPN 52: Stormwater management at industrial sites</li> </ul>
NOTE 14:	The fee payable under Condition 9 is calculated on the fee made payable by the prior applicant plus CPI inflation and rounding modelled to 2017/2018.
NOTE 15:	Approval from the Department of Water and Environmental Regulation for the crushing activities to be undertaken on the site <b>as a 'prescribed premise' from the Department of Environment</b> and Regulation under Part V of the Environmental Protection Act 1986 (Environmental Protection Regulations, 1987, Schedule 1).
NOTE 16:	With respect to Condition 14, the amount payable per financial year is to be based on estimated tonnage of material transported from the site and made in advance prior to the commencement of operations and thereafter on an annual basis. A report detailing all activities and tonnages of material transported to and from the site is be submitted to the shire of Northam for the financial year ending 30th and is to be submitted by 31st July each year (in accordance with Local Planning Policy 21). Where a shortfall in funding has occurred against the actual volumes transported from site, the applicant will provide additional funding to rectify the shortfall.
NOTE 17:	With respect to Condition 17, reversing alarms on vehicles and equipment must be managed on site to ensure they do not interfere with the amenity of nearby residential properties while complying with the Occupational Safety & Health Regulations 1996 and the Environmental Protection (Noise) Regulations 1997.
NOTE 18:	Blasting must be carried out in strict accordance with the AS2187 SAA Explosives Code, the Mines Safety and Inspection Act 1994, the Mines Safety and Inspection Regulations 1995; the Environmental Protection Act 1986, and all relevant local laws of the local government.



	Attachment 1
STATE ADMINIST TRIBUNA	
Jurisdiction:	Planning and Development (Local Planning Schemes) Regulations 2015
Application:	Review of a reviewable determination made by the local government
Parties:	Italia Stone Group (Applicant) Shire of Northam (Respondent)
Matter Number:	DR 173/2018
Application Lodged:	17 July 2018
Hearing Type:	Mediation Conference between parties to a matter
Date of Decision:	21 August 2018
Decision of:	Senior Sessional Member Brian Hunt
Outcome:	Adjourned

- 1. By 14 September 2018 the applicant is to prepare and provide to the respondent and file with the Tribunal further submissions on transport routes.
- 2. Pursuant to s 31(1) of the State Administrative Tribunal Act 2004 (WA) the respondent, considering the applicant's further submissions, is invited to reconsider its decision on or before 17 October 2018.
- 3. The proceeding is adjourned to a further directions hearing at 9.30am on Friday 2 November 2018 at 565 Hay Street, Perth, Western Australia.





Attachment 2



Jason Whiteaker Chief Executive Officer Shire of Northam ceo@northam.wa.gov.au

Dear Jason

Development Application for Extractive Industry – Spencers Brook Quarry – Lot 93 Spencers Brook Road, Muluckine

I refer to the orders issued by the State Administrative Tribunal on 21 August 2018 regarding the above.

In accordance with the order, and on behalf of the Italia Stone Group Pty Ltd, please see attached a Transport Routes Assessment. The Transport Routes Assessment particularly seeks the Council to reconsider Condition 25 of the development approval issued on 20 June 2018. Condition 25 states:

'The approved transport route is to be from the quarry site, through adjoining properties being Lots 92, 94 and 13 onto Northam-York Road, Yilgarn Avenue and Great Eastern Highway and return to site along the same route.'

It is requested that Council agrees to reword Condition 25 to state:

'The approved transport route is to be travelling west from the quarry on Spencers Brook Road to Clackline/Great Eastern Highway and east from Clackline/Great Eastern Highway to the quarry.'

As outlined in the Transport Routes Assessment, Spencers Brook Road is the most appropriate transport route between the quarry and Clackline. This is based on a range of planning and transport criteria including practicality, project viability, safety, community impacts and legal considerations. In comparison, the Council preferred transport route has a range of 'fatal flaws' including practicality, viability and not addressing legal tests.



www.edgeplanning.com.au 134 Hare Street, Mount Clarence, Albany, WA 6330 T: 9842 2269 M: 0409 107 336 E: steve@edgeplanning.com.au ABN: 51 473 192 534





In addition to Condition 25, our client also seeks Council reconsideration of the following conditions of the development approval issued on 20 June 2018 as follows:

6	A maximum of 10 outgoing loads (total of 20 vehicle movements) associated with the extractive Industry are permitted along Yilgarn Avenue per day, for a combined maximum total of 180 days per year. If a variance to this condition is required by the applicant, a written request shall be made and considered for approval by Council.	The condition is generally acceptable, except to the extent that it references Yilgarn Avenue and not Spencers Brook Road. Spencers Brook Road is the closest public road, an approved Restricted Access Vehicle (RAV3) route and the applicant's preferred transport route. Refer to the response to Condition No. 25.
10	The applicant is to obtain a valid extractive industry licence from the local government under the Shire's Extractive Industries Local Law 2008.	This condition does not have a planning purpose and is superfluous as it relates to a separate approval required under the Shire's Extractive Industries Local Law. Seek deletion of the condition.
11	A blasting plan and blasting schedule to be provided to the satisfaction of the local government,	This condition does not serve a planning purpose and should be deleted. It also appears to duplicate the requirement for 'blasting management' under Condition number 12a.lii. Condition 12 in part states:
		'An environmental management plan is to be prepared and provided to the satisfaction of the local government, and endorsed by the landowner, under the Shire's Extractive Industries Local Law 2008. The Environmental Management Plan shall detailBlasting Management'.
13	Prior to the extractive industry license being issued, a detailed technical plan, prepared by a suitably qualified civil engineer, showing exact road widths, direction of entry and exit, angles of entry and exit, any turning circles and any other relevant information of the proposed intersection of the entry and exit points Northam-York Road shall be submitted to the Shire of Northam for approval.	The condition is generally acceptable, except to the extent that it references Northam-York Road and not Spencers Brook Road (closest public road, approved RAV3 route and the applicant's preferred transport route). Refer to the response to Condition No. 25.
14	The applicant shall upgrade the entry and exit crossover points and the section of road at the Quarry/Northam-York Road	The condition is generally acceptable, except to the extent that it references Northam-York Road and not Spencers Brook Road (closest public road,

2



	interface to the satisfaction of Main Roads WA.	approved RAV3 route and the applicant's preferred transport route). Refer to the response to Condition No. 25.
16	The applicant shall pay a road maintenance contribution of 50 cents per tonne, to be utilised for the purpose of maintaining the road condition of Yilgarn Avenue. (See Advice Note 16).	The condition is generally acceptable, except to the extent that it references Yilgarn Avenue and not Spencers Brook Road (closest public road, approved RAV3 route and the applicant's preferred transport route). Refer to the response to Condition No. 25.
22	The site is to be rehabilitated using local endemic species to the satisfaction of the Shire of Northam.	The condition is ambiguous and not precise enough. Clarification is needed as to what exactly is required by the Shire to satisfy this condition.
23	No permit vehicles from this extractive industry are to pass onto any road under control of the Shire of Northam unless the appropriate local government and Main Roads approvals are in place.	This condition requires the applicant to obtain authorisation from another body (Main Roads WA) and should not be imposed as it does not fulfil a planning purpose in the circumstances of the case. Seek deletion of the condition.
25	The approved transport route is to be from the quarry site, through adjoining properties being Lots 92, 94 and 13 onto Northam-York Road, Yilgarn Avenue and Great Eastern Highway and return to site along the same route.	See attached Transport Routes Assessment report.
26	Failure to comply with any of the conditions outlined may result in the local government revoking this development approval or taking such other action as considered appropriate by the Shire of Northam as available under the existing legislation and Local Law.	This condition should be deleted given there is no express or implied provision in the Planning and Development Act 2005 that allows local government to revoke or vary development approvals when it has been formally given.

The basis of the Development Application remains generally the same, as submitted by Italia Stone to the Shire on 15 January 2018, including supporting information such as the Acoustic Assessment Report. This is complemented with the Road Safety Inspection report (dated 8 June 2018). While noting this, Italia Stone has clarified components of the proposal and set out a range of commitments relating to Iransport. This is outlined in the Transport Routes Assessment report.

Where commitments and additional information are provided in the Transport Routes Assessment, they replace the original submitted information on 15 January 2018. This includes that the number of trucks per day is now a <u>maximum of 10 outgoing trips and</u> <u>a maximum of 10 incoming trips a day</u> (total of 20 heavy vehicle trips a day).



By way of comparison, the development application submitted to the Shire on 15 January 2018 (which was subject to community and stakeholder comment), proposed 40 outgoing trips and 40 incoming trips a day (total of 80 heavy vehicle trips a day). This is a substantial reduction in the number of outgoing and incoming trips when the quarry is operating. As noted in the Transport Routes Assessment report, the quarry operations will be campaign-driven which will result in the quarry not being active tor periods of time or Italia Stone may utilise smaller hautage vehicles.

The commitments set out by Italia Stone, in the Transport Routes Assessment, are a generous and appropriate response which assist to minimise transport impacts on the community. Given the number of other Restricted Access Vehicles and other traffic using Spencers Brook Road, the commitments from Italia Stone are equitable and are based on accepted planning and legal principles.

The Council's reconsideration of the transport route (Condition 25 of the approval issued by the Council on 20 June 2018) will facilitate implementation of the project and will enable the quarty to be rehabilitated.

Should you wish to discuss or clarify, please do not hesitate to contact me on steve@edgeplanning.com.au.or.04091.07336.

On behalf of Italia Stone, Edge Planning & Property look forward to the Council's reconsideration of the development application which particularly ensures the transport route is Spencers Brook Road between Clackline and the quarry.

Yours sincerely

Steve Thompson PARTNER

14 September 2018

c.c. State Administrative Tribun al - DR/1 73/2018





Attachment 3



# **Transport Routes Assessment**

**Spencers Brook Quarry** 

# Lot 93 Spencers Brook Road, Muluckine

Prepared by Edge Planning & Property for Italia Stone Group Pty Ltd

www.edgeplanning.com.au

September 2018





#### Contents

Section No.	Heading	Page No
1.0	Introduction	3
2.0	Background	3
3.0	Planning and Transportation Framework	5
4.0	Transport Options and Assessment	7
5.0	Applicant's Proposal, Preferred Transport Route and Key Issues	9
6.0	Applicant's Commitments	16
7.0	Conclusion	19
Attachments		
1	Context Plan	
2	Extract from Roads 2030 Regional Strategies for Significant Local Government Roads – Wheatbelt North	
3	Extract from Transport Impact Assessment Guidelines	-
4	Traffic and Speed Data – Spencers Brook Road	
5	Transport Route Options	
6	Transport Route Comparison	
7	Transport Route Options and Summarised Assessment	
8	Topography	
9	Feature Plan	
10	Cross-Section	-
11	Photographs Associated with Council's Preferred Transport Route	
12	Extract from Model Subdivision Conditions Schedule – Validity of Conditions	
13	Italia Stone Group – Commitment Plan	
14	Principles for Spencer Brook Quarry Drivers' Code of Conduct	



#### TRANSPORT ROUTES ASSESSMENT - LOT 93 SPENCERS BROOK ROAD, MULUCKINE

#### 1.0 INTRODUCTION

This report supports the Development Application by Italia Stone Group Pty Ltd (to be called 'Italia Stone' or the 'applicant') to renew the approval for a hard rock quarry on Lot 93 Spencers Brook Road, Muluckine (to be called the 'quarry', 'the site' or 'Spencers Brook Quarry'). The site is shown in Attachment 1.

The purpose of this report is to:

- compare the applicant's preferred transport route to the Council's conditioned transport route along with considering other possible transport route options;
- set out the planning and transportation framework:
- outline and consider key issues; and
- outline Italia Stone's commitments to minimising transport impacts on the community.

#### 2.0 BACKGROUND

#### 2.1 Quarry Operation and Previous Approvals

A quarry has operated from the site for decades. Give the site adjoins Spencers Brook. Road, all haulage to and from the quarry has been via Spencers Brook Road.

More recently, the Council granted development approval to the quarry at a Special Council Meeting held on 7 April 2010 and amended the approval at its Ordinary Council Meeting held on 18 February 2015. In both instances, the Council supported Spencers Brook Road being the transport route.

Following the former quarry operator ceasing operations, Italia Stone undertook due diligence to take over the existing hard-rock quarry and to assume responsibility for the ultimate rehabilitation of the quarry site.

Italia Stone, on 15 January 2018, submitted a development application to the Shire seeking approval for screening and crushing of approximately 90,000 tonnes per annum of stockpiled hard-rock material (over a 7 year period). Following this, Italia Stone seek approval for decommissioning and phased rehabilitation of the site which will occur over a 3 year period.

Details originally submitted by the applicant (15 January 2018), along with the Road Safety Inspection report (dated 8 June 2018) provide background information which are not repeated in this report. Where commitments and additional information are provided in this report, they replace the original submitted information on 15 January 2018. This includes that the number of trucks per day is now a <u>maximum of 10 outgoing trips and a</u> <u>maximum of 10 incoming trips a day</u> (total of 20 heavy vehicle trips a day).

By way of comparison, the development application submitted to the Shire on 15 January 2018 (which was subject to community and stakeholder comment), proposed 40 outgoing trips and 40 incoming trips a day (total of 80 heavy vehicle trips a day). This is a substantial reduction in the number of outgoing and incoming trips when the quarry is operating. As noted in this report, the quarry operations will be campaign-driven which will result in the quarry not being active for periods of time or may utilise smaller haulage vehicles.



The Council, at its Ordinary Meeting on 20 June 2018, granted conditional development approval to the extractive-industry (quarry) use. The development approval was subject to 26 conditions. The Council did not accept the officer recommendation that the transport route continue to be Spencers Brook Road. Instead, the Council imposed Condition 25 which states:

'The approved transport route is to be from the quarry site, through adjoining properties being Lots 92, 94 and 13 anto Northam-York Road, Yilgarn Avenue and Great Eastern Highway and return to site along the same route.'

#### 2.2 Applicant review to the State Administrative Tribunal

Following the Council's decision, the applicant lodged a review to the State Administrative Tribunal. While the applicant accepted most of the 26 conditions imposed by the Council, the key concern raised by Italia Stone relates to Condition 25 for a number of reasons which are outlined in this report.

This report particularly seeks the Council to reconsider Condition 25 of the development approval issued on 20 June 2018. Italia Stone request that Council agrees to reword Condition 25 to state:

'The approved transport route is to be travelling west from the quarry on Spencers Brook Road to Clackline/Great Eastern Highway and east from Clackline/Great Eastern Highway to the quarry.'

#### 2.3 Site Context

The site's context is shown in Attachment 1. The site has practical and legal vehicular access to Spencers Brook Road.

The site and considerably portions of the land between the quarry and Northam-York Road are characterised by their undulating environment. As set out in Attachments 8, 9 and 10, the area varies in height between approximately 160 metres AHD and 260 metres AHD. The area contains numerous ridges, hills, watercourses and key drainage lines.

The area is characterised with having slopes that are well above the 3% slope that are suitable for a fully loaded Restricted Access Vehicle (RAV) can comfortably traverse, assuming at a low speed (with no 'run-up' speed), and safely descend on an unsealed road. Considerable portions of the area have slopes around 6 - 7%, with some slopes around 12 - 14%.



#### 3.0 PLANNING AND TRANSPORTATION FRAMEWORK

#### 3.1 Overview

There are a number of policies, guidelines and legislation that are of relevance to the development application and the transport routes. Some of these were set out in the development application submitted on 15 January 2018 and in the Shire's report to Council on 20 June 2018. Some of the key matters, from relevant documents, are summarised below:

- Shire of Northam Local Planning Strategy: acknowledges the importance and need to secure the long-term protection of mineral resources and basic raw materials in the Shire. Spencers Brook Road is designated as a 'major road'. Section 4.5.1 in part states 'Roads within the Shire carry significant volumes of heavy vehicles which haul a variety of products including grain and livestock, fuel, fertiliser, general freight, hazardous goods, farm and mining machinery, basic raw materials and minerals';
- Shire of Northam Local Planning Scheme No. 6: the site is zoned 'Rural' and Spencers Brook Road is designated as a 'major road' (Local Scheme Reserve);
- Shire of Northam Local Planning Policy Number 21 Extractive Industry: prescribes an annual road maintenance contribution, for recovery of expenses towards maintenance and repair of roads due to heavy and/or extraordinary traffic associated with the operation of an extractive industry;
- State Planning Policy 2.4 Basic Raw Materials: the policy is broadly facilitative of extracting raw materials. The site is identified as an 'Extraction Area' on the Policy Area – Resource Protection Map (Figure 2);
- State Planning Policy 2.5 Rural Planning: a key objective is to secure significant basic raw material resources and provide for their extraction;
- Rural Planning Guidelines (WAPC 2016): as part of assessing applications, section 5.6 states that consideration 'should include the suitability and capacity of the existing road network to handle the additional impacts created by the proposed land use' and 'the classification of the road in the road hierarchy' should be considered;
- Basic Raw Materials Applicants' Manual;
- Roads 2030 Regional Strategies for Significant Local Government Roads Wheatbelt North (2015): Spencers Brook Road is classified as a 'regional distributor' which assists to support and facilitate the development of Northam and the wider region. Attachment 2 provides an extract of the document which includes outlining the function, development need and development strategy for Spencers Brook Road. Details are also included for Spencers Brook – York Road which is a 'regional distributor' and an important connector road between Northam and York. Spencers Brook – York Road intersects with Spencers Brook Road at the Spencers Brook townsite;
- Standard Restricted Access Vehicle (RAV) Route Assessment Guidelines (Main Roads Western Australia, 2018);
- Guidelines for Approving RAV Access (Main Roads Western Australia, 2018); and
- Road Traffic Act 1974 and Road Traffic Code 2000.

The planning and transportation framework is broadly facilitative of extracting raw materials and Spencers Brook Road is identified as a 'major road', 'regional distributor' and 'significant local road'.



#### 3.2 Transport Impact Assessment Guidelines

The Transport Impact Assessment Guidelines (August 2016), prepared by the Western Australian Planning Commission, of are relevance to this report. The Guidelines can be viewed at <u>https://www.planning.wa.gov.au/publications/1197.aspx</u> with Volume 4 -Individual Developments of particular relevance.

An extract of the Guidelines is set out in Attachment 3. In summary, based on the Guidelines, there is no requirement for Italia Stone to prepare a traffic impact assessment (now referred to as a transport impact assessment). This is because the Spencers Brook Quarry is classified by the Guidelines as 'low impact' given there will be less than 10 vehicle trips in the development's peak hour.

While noting the above, this report addresses relevant planning, transport, safety and related matters for the development and the transport routes.



#### 4.0 TRANSPORT OPTIONS AND ASSESSMENT

#### 4.1 Transport Options

There are four identified transport routes between the quarry and Clackline:

- Option 1: Applicant's preferred transport route;
- Option 2: Council preferred transport route;
- Option 3: Spencers Brook Road / Trimmer Road transport route; and
- Option 4: Newcastle Road via Northam townsite transport options.

Attachment 5 shows the different transport routes.

#### 4.2 Assessment of Transport Options

Attachment 6 compares some of the key considerations relating to the transport routes. Attachment 7 assesses the transport routes against a range of criteria.

Option 1 - Applicant's preferred transport route

Based on Attachment 7, it is concluded that Option 1 best addresses the range of criteria compared to the other transport options. There are no identified 'fatal flaws' that would preclude use of Spencers Brook Road between Clackline and the quarry. The applicant's preferred transport route is further considered in this report.

It is noted that Spencers Brook – York Road, which is a 'regional distributor', is an important connector road between Northam and York. Spencers Brook – York Road intersects with Spencers Brook Road at the Spencers Brook townsite. A considerable portion of heavy vehicle traffic, on the section of Spencers Brook Road between Clackline and the Spencers Brook townsite, either comes from or goes along the Spencers Brook - York Road. This is particularly the case during harvest.

Option 2 - Council preferred transport route

There are a range of 'fatal flaws' with Option 2 including practicality, viability and not addressing legal tests.

Other than the existing track, there is no other realistic route between the quarry and Northam-York Road. This existing track, which often runs on or near the top of ridges, is not suitable for RAVs largely to due to topographical constraints in the western section.

Attachments 8, 9 and 10, along with site inspection, reveals the existing track is not practical for RAVs due in part to excessive slopes, dangerous crests, watercourse crossings, narrowness, not built to RAV standards, expense etc.

There is distance of approximately 11 kilometres using the winding track between the quarry and Northam-York Road.

As outlined in section 2.3, the land between the quarry and Northam-York Road is in parts steeply undulating. The area is characterised with having slopes that are well above the 3% slope that are suitable for a fully loaded RAV3 can comfortably traverse, assuming at a low speed (with no 'run-up' speed), and safely descend on unsealed routes. Considerably parts of the area have slopes around 6 - 7%, with some areas having slopes of around 12 - 14%.





Attachment 11 provides a series of photos between the quarry and Northam-York Road. The photos clearly show how challenging and unrealistic the topography is along financial implications for creek crossings etc.

The current track has inadequate width to cater for the two-way movement of heavy vehicles and is not suitably constructed to handle RAVs.

Even if there was a practical alignment, all the way between the quarry and Northam-York Road, Italia Stone estimate the cost to construct a private road to accommodate RAVs for a distance of approximately 11 kilometres would be significant (possibly upwards of \$2.5 million to address creek/watercourse crossings, widen to allow to two-way movement).

In addition to the above, Italia Stone's preliminary estimate to construct the intersection of the private road with the Northam-York Road is around \$200,000 to meet Main Roads Westem Australia standards. This cost could be higher if services are required to be relocated.

Other constraints relating to Option 2 are set out in Attachments 6 and 7.

Option 3 - Spencers Brook Road / Trimmer Road

In summary, Option 3 creates greater safety impacts than Option 1 and is expected to be opposed by Trimmer Road landowners. Further details are in Attachment 7.

Option 4 - Newcastle Road - via Northam townsite

Option 4 is not considered a realistic option for a number of reasons and is not expected to gain relevant approvals. Further details are in Attachment 7.

#### 4.3 Validity of Conditions

Attachment 12 provides an extract from the Model Subdivision Conditions Schedule relating to the validity of conditions (which include development conditions). The courts have established that in order to be a valid planning condition, the condition must:

- be imposed for a planning purpose;
- fairly and reasonably relate to the development for which permission is given; and
- be reasonable, that is, be a condition which a reasonable planning authority, properly advised, might impose.



#### 5.0 APPLICANT'S PROPOSAL, PREFERRED TRANSPORT ROUTE AND KEY ISSUES

#### 5.1 Applicant's Proposal

The development application submitted on 15 January 2018 sets out key components of the proposal. Since then, Italia Stone have further clarified the proposal and support the following:

- limit the number of trucks per day to a maximum of 10 outgoing trips per day and 10 incoming trips per day (total of 20 heavy vehicle trips a day). This compares to the proposed 40 outgoing trips and 40 incoming trips a day (total of 80 heavy vehicle trips a day) in the previously publicly advertised development application;
- the quarry will operate from Monday to Friday and not on Saturdays as originally proposed. The hours of operation, on the quarry site, will be limited to between 0700 to 1700 hours, Monday to Friday, excluding public holidays;
- heavy vehicle movements on Spencers Brook Road are to be prohibited during school bus operating hours between 0700 and 0830 hours and 1500 and 1630 hours;
- it is expected that truck movements will be staggered/well-spaced to fit with operational requirements;
- it is expected that the quarry, when operating, will generate on average 1 truck per hour to the quarry and will generate on average 1 truck per hour from the quarry;
- haulage will be campaign drive, therefore transportation of materials will be 'on demand'. This will result in considerable periods of little or no quarry activity and haulage. Over a 12 month period, the quarry will not operate more than 180 days a year. Italia Stone estimate that a campaign may have a length of 1 to 2 months;
- to comply with the RAV3 classification of Spencers Brook Road, Italia Stone will use trucks that are compliant with the RAV3 heavy vehicle combinations e.g. B doubles or other smaller prime mover and trailer truck combinations. There will be up to 50 tonnes of granite if a B double is used;
- the types and volumes of the rocks to be transported are in two categories. The first type is armour rock which will be transported in B doubles with loads ranging from 40 tonnes to 50 tonnes depending on configuration (rock sizes are between 60kg to 4 tonnes). The second type is crushed rock which will be in B double loads of up to 50 tonnes and semi loads of up to approximately 30 tonnes (size range from 7mm to 300mm);
- a detailed technical plan, prepared by a suitably qualified civil engineer, will show exact road widths, direction of entry and exit, angles of entry and exit, any turning circles and any other relevant information of the proposed intersection of the entry and exit points onto Spencers Brook Road;
- to upgrade (seal and drain) the entry and exit crossover points and the upgrade (seal and drain) the section of road at the quarry/Spencers Brook Road interface;
- the Spencers Brook Road intersection, entry and exit points to the extraction area will be maintained by Italia Stone to the Shire's specification during extractive operations;
- Italia Stone will install and maintain approved road signs along the transport route in consultation with the local government, warning other road users of trucks entering and using the public road system; and
- Italia Stone will pay an annual road maintenance contribution of 50 cents per tonne, to be utilised for the purpose of maintaining the condition of Spencers Brook Road. Based on current costs, this represents Italia Stone making an annual contribution of \$42,857,15 to the Shire.



Italia Stone are committed to rehabilitating the site. The costs to rehabilitate will however be substantial which could be in the order of \$500,000. There is a requirement for a viable quarry business to later enable the site to be rehabilitated. It is understood the Shire and the local community have long sought for the site to be rehabilitated.

Italia Stone make further commitments in section 6.0 and in Attachment 13.

#### 5.2 Applicant's Preferred Transport Route

Italia Stone anticipate that the vast majority of the quarry products will be transported to the Perth metropolitan region, although there may on occasions be demand in the Shire of Northam and in other places. Italia Stone seek that the approved transport route is Spencers Brook Road between Clackline (intersection of Great Eastern Highway/Spencers Brook Road) and the quarry.

In support of the proposal to use Spencers Brook Road, the applicant engaged Advanced Traffic Management to prepare a Road Safety Inspection (also called a 'road safety audit') for Spencers Brook Road between the Northam townsite and the Great Eastern Highway/Spencers Brook Road intersection. Advanced Traffic Management concluded that road safety can be effectively managed on Spencers Brook Road including associated with quarry RAV traffic.

A number of recommendations were made in the Road Safety Inspection report which are largely the responsibility of the Shire.

It is noted that Spencers Brook Road is being progressively being upgraded as set out in Roads 2030 Regional Strategies for Significant Local Government Roads – Wheatbelt North. State Government funding, via Regional Road Groups, assists to maintain and as required rebuild/reconstruct significant local government roads such as Spencers Brook Road.

As outlined in this report, Italia Stone support an annual road maintenance contribution for the maintenance of Spencers Brook Road.

Spencers Brook Road is a practical and appropriate transport route given it is a RAV3 route.

Given Spencers Brook Road has always been the transport route for the quarry, it is not clear what factors have changed and on what rationale the Council's decision was made to impose Condition 25 on 20 June 2018.

#### 5.3 Spencers Brook Road

5.3.1 Current situation

Spencers Brooks Road is a RAV3 route. As noted in this report, Spencers Brook Road is identified as a 'major road', 'regional distributor' and 'significant local road'. Spencers Brook Road is characterised by mostly free traffic flow, with few disruptions. Spencers Brook Road is used by range of heavy vehicles including carting grain, livestock and other uses.

Spencers Brook Road is a road of regional significance and eligible for regional road funding.



Spencers Brook Road has a bitumen seal, generally a width of 7.7 metres, and is overall suitably constructed for use by heavy vehicles as evidenced by its RAV3 classification. It has a posted speed limit of 110km/h, which reduces to 80km/h near the Spencers Brook townsite.

It is the Shire's responsibility to ensure that Spencers Brook Road is suitably maintained as it does for other roads in its care, control and management,

Advanced Traffic Management set out traffic and speed data for Spencers Brook Road which are outlined in Attachment 4. Additionally, the Shire undertook road traffic counts in May 2018. This revealed there were:

- an average of 104 heavy vehicles per day 600 metres south of the quarry;
- an average of 125 heavy vehicles per day 1.3 kilometres east of the Trimmer Road/Spencers Brook Road intersection; and
- an average of 112 heavy vehicles per day 100 metres south-east of Old Spencers Brook Road.

It is expected there would be a higher number of heavy vehicle per day during harvest, especially in the section of Spencers Brook Road between Clackline and the Spencers Brook townsite. This section of road has considerable non-local traffic including during harvesting. This is due to the connection of the Spencers Brook – York Road connecting with it at the Spencers Brook townsite. Spencers Brook – York Road results in considerable heavy vehicle traffic, associated with farming and associated activities in the area and in areas further to the east and south, utilising the western section of Spencers Brook Road.

Spencers Brook Road recently operated as a RAV4 route, for approximately an 8 month period, due to the Avon Bridge Upgrade. There were no incidents of significance reported during this time. This provides confidence that the RAV3 use is appropriate for Spencers Brook Road.

Other than the Spencers Brook townsite. Spencers Brook Road between Clackline and the quarry is predominantly farming. The predominant land uses are cropping, grazing and the agistment of horses. The existing amenity along Spencers Brook Road between the quarry and Clackline is rural, characterised by open agricultural land with houses overall generally well set back from Spencers Brook Road. Land adjoining Spencers Brook Road is predominantly zoned 'Rural' under the *Shire of Northam Local Planning Scheme No.* 6. The intent of the Rural zone is for primary production (including extractive industry) and conservation.

Other than in the Spencers Brook townsite, there appears to be limited pedestrian use on or near Spencers Brook Road between the quarry and the intersection of Great Eastern Highway / Spencers Brook Road. Spencers Brook Road is used on occasions for cycling for skilled riders. Cyclists have a responsibility to follow the traffic code and use their discretion when riding.

Access to and from the quarry is provided directly off Spencers Brook Road. The northern crossover to the site provides good visibility and clear sightlines in both directions.

#### 5.3.2 Traffic impacts and safety

The quarry, when operating, will generate on average 1 truck per hour to the quarry and will generate on average 1 truck per hour from the quarry. Given this modest amount of traffic, Spencers Brook Road is suitable and capable of handling the additional traffic



created by the quarry operations. The modest increase of traffic from the quarry (which has operated for decades) would have been reasonably contemplated by the current planning and transportation framework. Additionally, there will be no traffic congestion as a result of quarry operations and it should have minimal impact on the operation of Spencers Brook Road.

All truck haulage of product, in the Shire of Northam, from the Spencers Brook Quarry has occurred and will continue to occur via the significant local road network (Spencers Brook Road) and the State road network (Great Eastern Highway).

It is highlighted that proposed quarry traffic is only a small percentage of the overall traffic and associated impacts on Spencers Brook Road. Grain trucks and other uses generate considerably more heavy vehicle traffic than will be generated by the quarry operations.

Main Roads Western Australia recently reassessed Spencers Brook Road and confirmed it is suitable for RAV3's. Accordingly, Main Roads Western Australia are satisfied with safety considerations of RAV's using Spencer Brook Road, including from the quarry. As part of this, the reassessment included public safety, the condition of the road, road capacity, risk assessment, public amenity, community impacts and environmental impacts. Related considerations included efficiency, connectivity, sustainability and asset protection.

In the report to Council on 20 June 2018, the officer assessment set out that the application was 'compliant' regarding access and traffic impacts.

Advanced Traffic Management, commenting on the proposed quarry traffic impacts, state 'the risk associated with additional trucks is Low' (page 12).

The report to Council on 20 June 2018, in response to the road safety audit findings/recommendations, highlighted that the vast majority of responses are the responsibility of the Shire with some responses the responsibility of Main Roads Western Australia. The only identified responsibility for Italia Stone related to quarry access.

The Shire has a current program to address the road safety audit. There is Shire acknowledgment and support to progressively implement the road safety audit. This will progressively improve the existing road environment and assist to minimise the risk of crash occurrence and reduce potential crash severity. This includes:

- the Shire has commenced implementing barrier protection;
- there are already identified future widening opportunities, with specific locations
  of concern being the primary focus; and
- a works program to update signage, vegetation maintenance, road maintenance and line-marking.

Given the Shire is responsible for maintaining Spencers Brook Road, and the quarry will only add modest impacts. Italia Stone is clearly not responsible for addressing most of the recommendations raised in the road safety audit.

Based on the above, the Shire is responsible for upgrading the section of Spencers Brook Road within the vicinity of the Trimmer Road / Spencers Brook Road intersection (other than Italia Stone meeting the costs of relevant warning signs near the intersection).

The quarry will create some impacts on Spencers Brook Road. However, due to the range of commitments from Italia Stone (see section 6.0), it will not place a financial burden on the Shire. Italia Stone accept that it should contribute towards the maintenance of



Spencers Brook Road provided it is undertaken in an equitable manner based on accepted planning and legal principles. The contribution (road maintenance bond) will be paid on an annual basis which is used to repair Spencers Brook Road in the event of damage.

It is highlighted that all vehicles must comply with the *Road Traffic Code 2000*. In regard to safety, it is noted that human behaviour with respect to overtaking is not a valid planning consideration and is addressed through other legislation.

Some of the ways in which safety will be promoted include:

- vehicle circulation will be designed to enable vehicles to enter and leave the quarry site in a forward gear;
- the crossover/s to Spencers Brook Road will be appropriately designed, sealed and drained: and
- heavy vehicles drivers should anticipate cyclists and be alert to their presence. Drivers are to ensure that when passing pedestrians / cyclists a safe separation distance exists between trucks and pedestrian / cyclists as well as a reduction in speed if appropriate.

In the event that the previous applicant had to fulfil their rehabilitation obligations, the operators would have had to use Spencers Brook Road to remove this excess material.

#### 5.3.3 Amenity

Italia Stone will limit the number of trucks per day to a maximum of 10 outgoing trips per day and 10 incoming trips per day (total of 20 heavy vehicle trips a day). This compares to the proposed 40 outgoing trips and 40 incoming trips a day (total of 80 heavy vehicle trips a day) in the previously publicly advertised development application.

The revised proposal will result in the quarry, when operating, will generate on average 1 truck per hour to the quarry and will generate on average 1 truck per hour from the quarry. This will have manageable impacts on the amenity of those landholdings within the locality.

There are no sensitive uses such as schools or hospitals along Spencers Brook Road.

Rural areas, especially those adjoining a major road, are not immune from noise and related issues. There is considerable case law that sets out that a person cannot expect to reside in a rural environment and necessarily expect a quiet and serene rural environment.

Truck noise does not fall within the ambit of the *Environmental Protection (Noise) Regulations 1997.* Vehicles must however comply with the relevant Australian Design requirements which deals with external noise and emission controls.

Compared to carting gravel, limestone and sand, there is considerably less potential for dust from hard rock.

Regarding school buses, Italia Stone accept that trucks will not operate on Spencers Brook Road between 0700 and 0830 and between 1500 and 1630 hours. Should Council again impose this condition, it is suggested that the Shire request Main Roads Western Australia to apply RAV network restrictions to all heavy vehicle users – rather than just applying to Italia Stone.



#### 5.4 Spencers Brook Road / Great Eastern Highway Intersection

The Shire specifically requested advice from Main Roads Western Australia as part of its assessment of the development application with respect to the Spencers Brook Road/Great Eastern Highway intersection. Main Roads Western Australia advise as follows:

'I have reviewed the documentation provided for the proposed extractive industry.

The development application is proposing to use an already defined RAV 3 route of Shire Roads until it gains access to Great Eastern Highway.

The intersection of Great Eastern Highway is already approved on the route. The current layout and design of the intersection is to the correct standard for these type of vehicles. The intersection includes a right turn bay and left turn bay on GEH. The intersection contains scheme lighting to highlight the intersection at night.

The proposed extractive industry vehicle movements as provided in the documentation is not expected to have an adverse impact on the intersection of Great Eastern Highway and Spencers Brook Road.'

It is noted that the assessment of Main Roads Western Australia was based on a higher number of trucks per day (80 in total) compared to the current proposal from Italia Stone for 20 trucks in total per day.

Main Roads Western Australia advise that there have been recent upgrades to the intersection. Accordingly, the Spencers Brook Road / Great Eastern Highway intersection is suitable and capable of supporting the modest number of truck movements to and from the quarry and addressing associated safety.

There is an opportunity for overtaking within 5km on either approach to the intersection at Bakers Hill-Northam and Northam-Bakers Hill.

#### 5.5 Condition 25 Considered Invalid by the Applicant

Condition 25, issued by the Council on 20 June 2018, is considered invalid by the applicant because:

- it is not possible for the applicant to reasonably comply with the condition;
- the ban on using Spencers Brook Road as the principal transport route (an approved RAV3 route) effectively nullifies the benefit of the approval in that it requires the applicant to construct and maintain an internal road over private land that does not relate to the land the subject of the application. The construction and maintenance cost together with impact on transport cost, cause the application to be unviable;
- the condition is not reasonably within the 'gift' of the applicant;
- it changes the character of the application;
- it is so unreasonable that no reasonable body or persons could have imposed the condition; and
- in the event that the previous applicant had to fulfil their rehabilitation obligations, they would have had to use Spencers Brook Road to remove this excess material.



In addition to the above:

- Main Roads Western Australia have advised the Shire that the interface of Spencers Brook Road and Great Eastern Highway are compliant for the proposed RAV movement numbers;
- it is unfair to treat Italia Stone, a ratepayer to the Shire of Northam, different to other ratepayers given the vast majority of RAVs on Spencers Brook Road, both now and with the inclusion of the quarry traffic, are associated with farming, primary production and related activities;
- the Road Safety Inspection, undertaken by Advanced Traffic Management, concluded that road safety can be effectively managed on Spencers Brook Road including associated with quarry RAV traffic;
- the campaign driven extraction will result in the quarry not being active for periods of time or may utilise smaller haulage vehicles;
- the zoning of land along the Spencers Brook Road transport route is predominantly 'Rural';
- other legislation and regulations address matters including driver behaviour; and
- the applicant supports development conditions relating to road maintenance contributions (if they apply to Spencers Brook Road).



#### 6.0 APPLICANT'S COMMITMENTS

#### 6.1 Italia Stone Commitments

Italia Stone makes the following commitments relating to transport:

- limit the number of trucks per day to a maximum of 10 outgoing trips per day and 10 incoming trips per day (total of 20 heavy vehicle trips a day). This compares to the proposed 40 outgoing trips and 40 incoming trips a day (total of 80 heavy vehicle trips a day) in the previously publicly advertised development application:
- the quarry will operate from Monday to Friday and not on Saturdays as originally proposed. The hours of operation, on the quarry site, will be limited to between 0700 to 1700 hours, Monday to Friday, excluding public holidays;
- heavy vehicle movements on Spencers Brook Road are to be prohibited during school bus operating hours between 0700 and 0830 hours and between 1500 and 1630 hours;
- truck movements will be 'spaced' out to ensure convoys do not eventuate. It is
  expected that the quarry, when operating, will generate on average 1 truck per
  hour to the quarry and will generate on average 1 truck per hour from the quarry;
- haulage will be campaign drive, therefore transportation of materials will be 'on demand'. This will result in considerable periods of little or no quarry activity and haulage. Over a 12 month period, the quarry will not operate more than 180 days a year;
- to comply with the RAV3 classification of Spencers Brook Road, Italia Stone will use trucks that are compliant with the RAV3 heavy vehicle combinations e.g. B doubles or other smaller prime mover and trailer truck combinations;
- a detailed technical plan, prepared by a suitably qualified civil engineer, will show
  exact road widths, direction of entry and exit, angles of entry and exit, any turning
  circles and any other relevant information of the proposed intersection of the entry
  and exit points onto Spencers Brook Road;
- to upgrade (seal and drain) the entry and exit crossover points and the upgrade (seal and drain) the section of road at the quarry/Spencers Brook Road interface;
- the Spencers Brook Road intersection, entry and exit points to the extraction area is to be maintained by Italia Stone to the Shire's specification during extractive operations;
- Italia Stone will install and maintain approved road signs along the transport route in consultation with the local government (including at the intersection of Spencers Brook Road/Trimmer Road), warning other road users of trucks entering and using the public road system;
- Italia Stone will pay an annual road maintenance contribution of 50 cents per tonne, to be utilised for the purpose of maintaining the condition of Spencers Brook Road. Based on current costs, this represents Italia Stone making an annual contribution of \$42,857.15 to the Shire;
- heavy vehicles will drive at a reduced speed limit of 80km/h on Spencers Brook Road in general, a reduced speed of 60 km/h through the Spencers Brook townsite and an estimated maximum speed of 50 km/h near the intersection of Trimmer Road/Spencers Brook Road;
- it will formulate, implement and review a Drivers' Code of Conduct (the principles are set in Attachment 14);
- undertake the noise mitigation commitments in section 6.2;
- establish and maintain a monitoring program (see section 6.4);
- trucks will be equipped with GPS tracking which can monitor in real time; and
- review and work with the Shire and community to minimise risks regarding operations during certain times of the year (e.g. harvest).



The above represents a generous and appropriate response from Italia Stone which assists to minimise transport impacts on the community. The commitments put forward by Italia Stone will also assist to reduce potential accident rates.

#### 6.2 Noise Mitigation

Italia Stone makes the following commitments relating to noise mitigation measures which must be adhered to at all times:

- adherence to the approved operating hours of the quarry as specified in the development approval;
- Spencers Brook Quarry will only operate during day times which means that noise from passing heavy vehicles will have lower impacts on residents compared to the sensitive night period (when Italia are not operating) when noise travels further than during the day;
- heavy vehicles will drive at a reduced speed limit of 80km/h on Spencers Brook Road in general and a reduced speed of 60 km/h through the Spencers Brook townsite;
- use of truck's compression or exhaust brakes outside of the quarry to be restricted unless required for safety reasons;
- tailgates must be secure and locked to avoid noise or spillage;
- loads must be compliant with relevant Western Australian road rules;
- all loaded vehicles must be cleaned of materials before leaving the quarry site;
- GPS are fitted to all trucks; and
- keeping trucks well maintained. Regular inspections of trucks, specifically for noise sources such as mufflers and exhaust brakes will be carried out.

These and other noise minimisation measures, will be set out in the Drivers' Code of Conduct.

#### 6.3 Secured Loads

All laden trucks leaving the quarry shall be inspected by Italia Stone to ensure that loads are appropriately secured and trucks are clean of quarry materials. The inspection will be undertaken in accordance with Italia Stone's written safe work method statements.

All care is to be taken to ensure that all loose debris from the vehicle body and wheels are removed prior to leaving the site. Italia Stone will monitor loose material on the side of the transport route and take appropriate action (removal or suppression) regularly.

Drivers must ensure that when travelling to and from the quarry that the tailgate is locked.

#### 6.4 Monitoring

Italia Stone makes the following commitments:

- keep accurate records of the regional destination of quarry products transported from the site;
- keep accurate records of all laden truck movements (i.e. dispatch of trucks carrying quarry products) from the site (hourly, daily, weekly, monthly and annually); and
- provide information as requested to the Shire or on a quarterly basis.



#### 6.5 Complaints / Compliments Register

A complaints and compliments register detailing matters such as truck driver behaviour and truck related noise issues for the Spencers Brook Quarry will be established and maintained by Italia Stone. All complaints and compliments will be recorded and managed through systems operated by Italia Stone.

The register is reviewed periodically to determine if any systemic issues are arising from the implementation of the ISG Drivers' Code of Contact.

To assist in the orderly resolution of complaints, Italia Stone will keep a register itemising all reported incidents relating to complaints in regard to heavy vehicle driver conduct external to the quarry site. The incident register is to include (where possible):

- date;
- location(s);
- the driver / heavy vehicle details;
- contact details of the person lodging the complaint;
- what / when actions were taken to resolve the issue; and
- the reply to the person / organisation that made the complaint.

The incident register is to be audited at three monthly intervals, by quarry management, and made available, upon request, to an authorised Shire officer.

In addition to the register, Italia Stone will undertake formal observations of compliance at three monthly intervals and will document and undertake any remedial actions with employees, heavy vehicle drivers or haulage companies that may be necessary as a result of these observations.

18



#### 7.0 CONCLUSION

This report confirms that the applicant's transport route is consistent with the planning and transportation framework. Option 1 (Spencers Brook Road between Clackline and the quarry) best addresses the range of criteria. In comparison, there are a range of 'fatal flaws' including practicality, viability and not addressing legal tests with the Council's preferred transport route to the Northam-York Road.

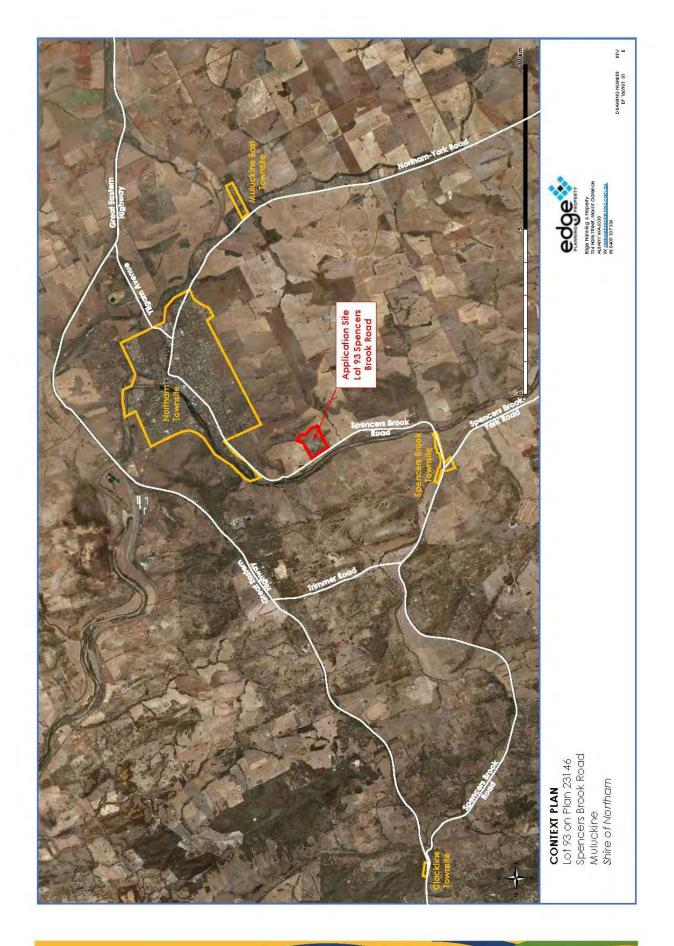
The Council's reconsideration of the transport route (Condition 25 of the approval issued by the Council on 20 June 2018) will facilitate implementation of the project and will enable the site to be rehabilitated.



# **ATTACHMENT 1**









# **ATTACHMENT 2**





# **ROADS 2030 Regional Strategies for** Significant Local **Government Roads** 2013 (Amended 2015) neatbelt Nort WALGA



1

#### ROADS 2030 ROAD DEVELOPMENT STRATEGY

Roads 2030 documents a strategic review of regionally significant Local Government roads and the development strategies for them. This is the second review of regional road development strategies and is intended to respond to the changes in demand on the road network.

The first editions, Roads 2020 Regional Road Development Strategies, were released during 1997 and 1998, as an initiative of the 1992 Memorandum of Understanding between the State Government and the Western Australian Local Government Association (then known as the Western Australian Municipal Association). The Memorandum of Understanding requires that the road development strategies be reviewed at five yearly intervals to incorporate the impact of changing circumstances. This document updates and supersedes Roads 2025.

Local Governments (via Regional Road Groups) have worked collaboratively to review and update Roads 2025 to produce this latest strategy, Roads 2030. This provides an agreed, strategic approach to allocation of limited funding across the extensive road network in the Great Southern. Only projects on local roads included in Roads 2030 will be eligible for *Road Project Grant* funding under the *State Road Funds to Local Government Agreement 2011/12* – 2015/16. The Guidelines for the development of Roads 2030 are included in the Annexure.

#### CHANGES AND AMENDMENTS

The five yearly reviews balance the need for a strategic approach to funding allocation with changes in demand on the road network within the region. Should a Regional Road Group agree to seek an amendment to the endorsed road development strategy this should be documented and endorsed by the *State Road Funds to Local Government Advisory Committee*. If an affected road crosses into another Region, agreement should be reached with the adjoining Regional Road Group on the proposed change. A separate Main Roads WA process is required to amend the Functional Road Hierarchy category to reflect proposed changes to Roads 2030.

#### THE WHEATBELT (NORTH) REGION

The Wheatbelt has the economic advantage of being close to the Perth Metropolitan Area, the State's largest market. Industrial diversification and locally initiated economic activities are broadening the economic base of the Region and having a positive influence on its stability and growth.

The Wheatbelt (North) region incorporates 25 local governments and contains the majority of the State's grain growing areas. The Region covers an area of 100,134 square kilometres, which includes 6,760 km of sealed and 17,873 km of unsealed roads, and has a resident population of approximately 52,000, concentrated in the key centres of Chittering, Cunderdin,

Dalwallinu, Dandaragan, Dowerin, Gingin, Goomalling, Kellerberrin, Koorda, Merredin, Moora, Mount Marshall, Mukinbudin, Northam Shire, Northam Town, Nungarin, Tammin, Toodyay, Trayning, Victoria Plains, Westonia, Wongan-Ballidu, Wyalkatchem, Yilgarn and York.

The Wheatbelt's economy is based on agriculture, with cropping being the most dominant industry in the Region. Other major agricultural commodities include livestock (disposal) and wool. A strong retail and wholesale trade industry services the agricultural sector.

The Region's manufacturing sector is largely based on supplying and servicing the agricultural sector and in processing local produce.

The mining sector plays an important role in the Wheatbelt's economy with key commodities being heavy mineral sands, gold, iron ore and nickel. A range of commercial activities occurs across the Region, mainly concentrating in the centres of Northam, Merredin and Moora. The Region's building and construction industry continues to operate at a high level.

Roads 2030 Strategies for Significant Local Government Roads - Wheatbell (North) Region



The Region also has a dynamic fishing industry, dominated (in terms of value) by the rock lobster catch.

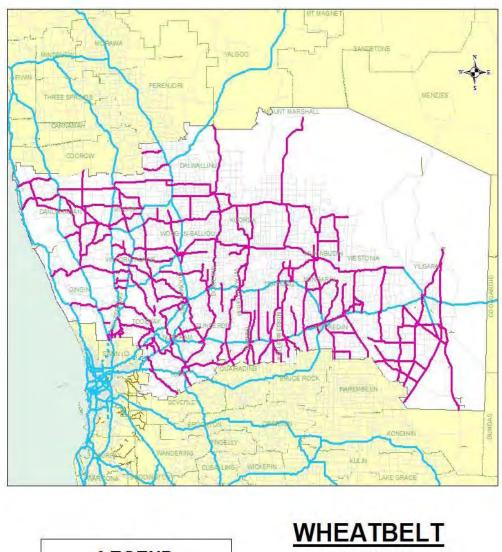
The tourism industry makes notable contribution to the Wheatbelt's economy with a growing number of domestic and international visitors to the Region. Commercial timber production in the Wheatbelt Region is of a relatively small scale and is concentrated mainly in logging hardwood plantations.

The aim of the Roads 2030 Regional Road Development Strategy is to identify and develop a significant road network to support and facilitate the development of the Wheatbelt Region.

Roads 2030 Strategies for Significant Local Government Roads - Wheatbell (North) Region













#### SPENCERS BROOK ROAD

#### Road No. 4211020 Regional Distributor

#### **Northam Shire**

#### Last Reviewed: May 2013

#### ROAD FUNCTION

Spencers Brook Road is a transit route to Spencers Brook – York Road and on to York Road. It is also a transit route to Southern Brook townsite.

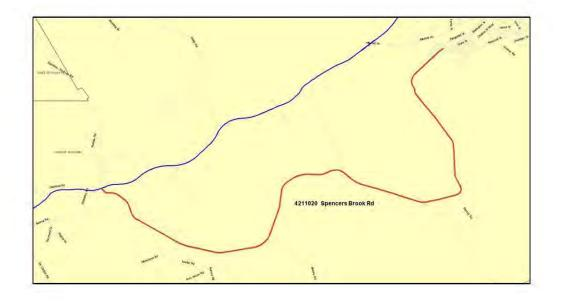
#### ROAD DEVELOPMENT NEED

Realignment, reseal and drainage improvements are required.

#### ROAD DEVELOPMENT STRATEGY

RRG funding has been obtained for resealing 3km of road.

Obtain RRG funding for each year to complete road improvements.



Roads 2030 Strategies for Significant Local Government Roads – Wheatbelt (North) Region





#### SPENCERS BROOK - YORK ROAD

#### Road No. 4211046 and 4330004 Regional Distributor

#### Northam and York Shires

#### Last Reviewed: May 2013

#### **ROAD FUNCTION**

Spencers Brook Road is a connector road between York and Northam which also provides access to Muresk Agricultural College and a link to Great Eastern Highway, as well for general commuting, tourism, commercial and social activities.

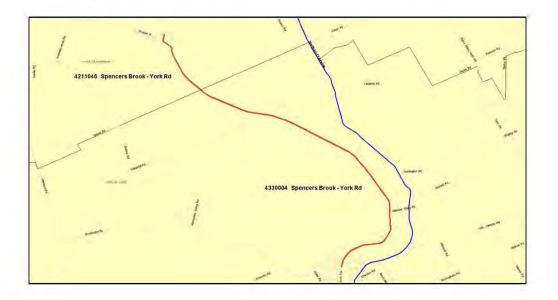
The road provides access to a large tourist activity, Skydive Express, and it is an access road to York Racecourse, a fertiliser facility and the York waste transfer station.

#### ROAD DEVELOPMENT NEED

The road is to be upgraded to a minimum pavement width of 9m with a 7m seal and crests will be widened. Road is to be white lined for traffic safety. Drainage improvements are required.

#### ROAD DEVELOPMENT STRATEGY

RRG funding has been obtained to enable improvement works will be completed.



Roads 2030 Strategies for Significant Local Government Roads – Wheatbelt (North) Region









# TRANSPORT IMPACT ASSESSMENT GUIDELINES

### VOLUME 4 INDIVIDUAL DEVELOPMENTS

REVISED AUGUST 2016







### TRANSPORT IMPACT ASSESSMENT GUIDELINES

#### 6 Level of assessment

#### 6.1 Size of development

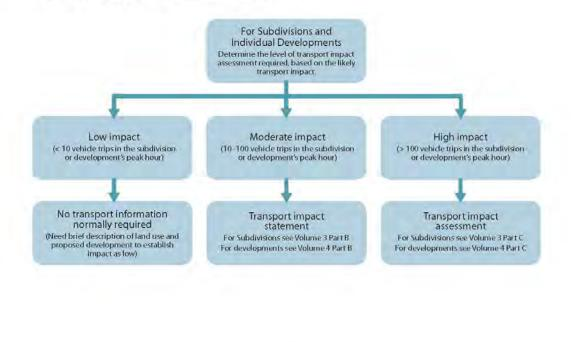
Individual developments can range from very large scale with either a single land use (for example, retail) or a range of land uses, (for example, mixed use residential/commercial/ retail) down to the development of a single dwelling or small shop. Obviously, each would have widely different transport implications and a 'one size fits all' assessment process would not be appropriate.

Therefore, under these guidelines, the level of TIA required is related to the level of transport impact the proposed development would be likely to have on the surrounding land uses and transport networks. This depends upon a number of factors including type and quantities of land uses, location and catchment, the surrounding road and public transport networks and accessibility for pedestrians, cyclists and people with disabilities.

#### 6.2 Assessment levels

A three level assessment process has been developed to accommodate this diversity. This process is essentially the same as for subdivisions, although the level of detail required and area of assessment will be different.

The process for determining the level of assessment required is illustrated in **Figure 2**.



10

#### Figure 2: Level of assessment required

**VOLUME 4** 



### TRANSPORT IMPACT ASSESSMENT GUIDELINES

Table I presents these levels in terms ofland use units, (for example, number ofdwellings or retail floor space), for the mainland use categories, based on indicative tripgeneration rates.

See **Volume 5, Part B** for the derivation of the threshold values in **Table I**.

Note that the level of traffic generated relates to the number of vehicle trips generated by the development during its busiest hour(s) of operation. This peak hour(s) may or may not occur at the same time as the peak periods of the surrounding roads.

#### 6.3 Vehicle trips versus person trips

The use of vehicle trips generated to determine the level of assessment required should be seen as a proxy for person trips as there are no land use types that generate high volumes of non-car trips but very low volumes of car trips.

There may be a specific development in a specific location that would generate high person trips but low car trips, for example, a retail development in the CBD. Typically, however, retail generates high levels of car trips.

Take, for example, two retail developments of 2,000m<sup>2</sup>, one in a suburban shopping centre and one in the Perth CBD. Both would require a full assessment under the

	MODERATE IMPACT	HIGH IMPACT	
LAND USE	Transport Impact Statement required	Transport Impact Assessment required > 100 vehicle trips in the peak hour	
	10 – 100 vehicle trips in the peak hour		
Residential	10–100 dwellings	>100 dwellings	
Schools	10–100 students	>100 students	
Entertainment venues, restaurants, etc.	100–1000 persons (seats) OR 200–2000 m² gross floor area	>1000 persons (seats) OR >2000 m² gross floor area	
Fast food restaurants	50–500 m² gross floor area	>500 m² gross floor area	
Food retail/Shopping centres with a significant food retail content	100–1000 m² gross floor area	>1000 m² gross floor area	
Non-food retail	250–2500 m² gross floor area	>2500 m² gross floor area	
Offices	.500–5000 m² gross floor area	>5000 m² gross floor area	
Service Station	I –7 refuelling positions	>7 refuelling positions	
Industrial/Warehouse	1000–10,000 m² gross floor area	>10,000 m² gross floor area	
Other Uses	Discuss with approving authority	Discuss with approving authorit	

11

#### Table I: Level of TIA required by land use and size

**VOLUME 4** 



### TRANSPORT IMPACT ASSESSMENT GUIDELINES

guidelines. The suburban development would be likely to generate mainly car trips and (in most cases) typical retail car trip rates would be used in the TIA.

The CBD development would be likely to generate a (much) lower number of car trips but a (much) higher number of public transport trips and walking trips (from people already in the CBD). The CBD development TIA would adopt a lower car trip rate and would also need to address the higher than normal non-car mode share.

By applying standard vehicle trip generation rates for the land use within the development (retail in this case), the appropriate level of assessment required will be identified.

For reductions in vehicle trip generation rates, travel demand management measures should be considered in line with **Section 6**, **Volume 2**.

#### 6.4 Advice from approving authority

While the level of assessment should generally be in accordance with these guidelines, it is recommended that the level required be **confirmed by the approving authority**.

Advice from the approving authority to proponents on the level of assessment required is to be given, and taken, on a 'without prejudice' basis. This does not preclude the approving authority requesting further information at its discretion.

This particularly applies to transport impact statements where the information provided may indicate that specific issues require more detailed assessment or that the impact is greater than initially anticipated and a more detailed TIA is required. While this may result in a degree of uncertainty for the proponent, it is considered that some flexibility is required to allow approving authorities to ask for further information, when the preliminary assessment raises additional issues or concerns.

If approving authorities were to be bound by their initial advice on the level and extent of assessment and the parameters for the assessment, they would be likely to use a conservative approach. For example, they may ask for a larger study area just in case the impacts extend beyond what would normally be expected. This would result in unnecessary work for the proponent in many cases.

By allowing approving authorities some powers to request additional information after the initial assessment, it is considered that their initial requests for assessment will be more reasonable, thereby reducing the level of unnecessary work required to be undertaken by proponents.

#### 6.5 Application of table

The levels in **Table 1** are to be applied to the ultimate development so that the full potential impact is assessed. For large developments where staging is proposed, it may be appropriate to also assess each stage individually to determine when various aspects of transport infrastructure may be required. The level of assessment required is, however, to be determined by the size of the ultimate development.

For developments smaller in size than those in the transport impact statement column, no transport information will generally be required. The applicant is nevertheless recommended to confirm this with the relevant approving authority prior to submitting the application.

12

VOLUME 4









#### 1.6.2 Traffic and Speed Data

A summary of recent traffic data is provided below.

Location	Vehicles per day (% classed as heavy)	Date	Source
Spencers Brook Road Slk 4.0	732 AVG (14.4%)	May 2018	LGA
Spencers Brook Road Slk 4.0	778 AVG (8.9%)	November – December 2016	LGA
Spencers Brook Road Slk 8.2	322 AVG (15.3%)	August – September 2017	LGA
Spencers Brook 437 AVG Road Slk 10.4 (29%)		May 2018	LGA
Spencers Brook Road Slk 22.8	446 AVG (25.8%)	May 2018	LGA

Recent speed data is provided below.

ClassMatrix-477

Site: Description: Filter time: Scheme: Filter:

Spencers Brook 4.0.1NS Spencers Brook Road SLK4.00 (600m South of Quarry) 0:00 Saturday, 5 May 2018 => 0:00 Friday, 18 May 2018 Vehicle classification (AustRoads94) Cls(1 2 3 4 5 6 7 8 9 10 11 12 ) Dir(NESW) Sp(10.160) Hoadway(>0)

Speed (km/h)

Contra Alorend cold	-												all a second	Portane.
1.1.1				-		Claim	1.12			-				
1.0 00.0-	- 2		- 1	4	2		(	R		10	-11	12		10.000
0 - 20			. A.	- 3	14.1	0	- 1	÷ .			- 1 - I		5	0.14
0 - 30	2.4	1		-	-	-			-	-	-	-1	14	0.2
0 - 40	0.0	1.1	12.1		-							- 1	14	0.2
0 - 50	1.14	1.1			-							-1	17	0.2
0 - 60	-37	4.	¢-		-				-			-1	36	0.4
0 - 70	101	1.0	- 2	1.12	1.1		- 2	1.1			- E	210	133	1.4
0 - 80	450	25	1.64	12		3	5	- A-	6	1.5	1.4		602	6.5
0 - 90	0315	157	5.971	30			1.6		1.1		100	1.1	1679	15.0
0 - 100 1	2187	0.5	324	1.0	- é -	1.01	1.0	18	10	3	15.		2603	28.0
0 - 110	2858	18	335	10	8		1.8	18	1.1	1.1		- 21	2745	29.5
0 - 120 1	=p.4±	1	1.94		- 2	1.54	- 2					201	1211	13.0
0 - 130	164						- 22	- 21					188	2.01
0 - 140	45	- 30			- S					- 3			50	0.5
0 - 150					- 2		- 21			- 2		1	9	0.1
0 - 150		- 3			- S.		- 10	- 0		- 0		- 31	5	0.1
									-				10.00	
- 6	7734	231	1098	58	12	35	5ê	23	29	5	46	01	9311	
	93.14	2.51	11.8%	0.6%	0.11	0.41	0.45	0.26	0.30	0.11	0.5%	0.011		
					C	uses Tok	ala							

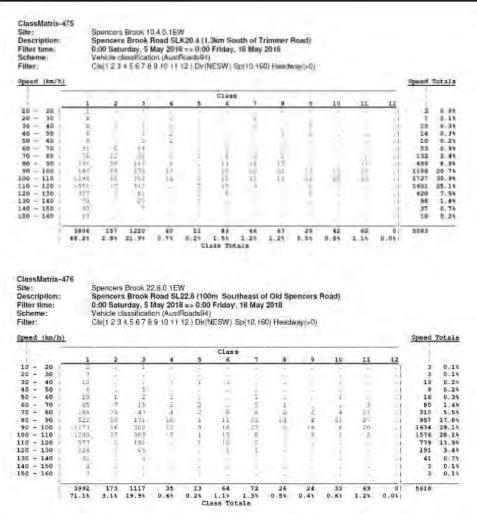
Spencers Brook Road Slk 3.26 - 23.87 Road Safety Inspection

10|Page

Speed Totals







#### 1.6.3 Increased heavy vehicle movement statement

Section 1.6.2 indicates that Heavy Vehicle traffic has varied between 9% and 29% between 2016 and 2018 at various locations along Spencers Brook Rd, increasing heavy vehicle movements by 20 trips per day equates to a heavy vehicle component of around 33% at Slk 10.4. It is expected that Spencers Brook Rd already carries additional heavy vehicle movements during harvest season.

The crash record states that there has been one reported crash involving heavy vehicles in the 5 year reporting period to end of 2017.

Spencers Brook Road Slk 3.26 - 23.87 Road Safety Inspection

11|Page





The crash history (Section 1.6.2) indicates that Spencers Brook Rd can continue to experience less than 1 heavy vehicle crash every five to ten years, i.e. a frequency of 'Occasional' (Table 4.1 AGRS06).

In 2013 (the latest HV data sourced), the HV crash record was 320 with 259 PDO (81%), 6 killed and 55 injured (19%), i.e. a severity of 'Minor' (Table 4.1 AGRS06). This results in a risk level of 'Low' (Table 4.1 AGRS06).

The crash history (Section 1.6.2) indicates that without intervention Spencers Brook Rd can continue to experience 13 light vehicle crashes every five years, i.e. a frequency of 'Probable' (Table 4.1 AGRS06).

The crash history record is 1 Fatal, 3 Hospital, 2 Medical (43%) i.e. a severity of between 'Minor' and 'Serious' (Table 4.1 AGRS06). This results in a risk level of between 'High' and 'Intolerable' (Table 4.1 AGRS06).

Based on the above, the accepted risk management process indicates that the risk associated with additional trucks is Low, and less than that associated with additional cars.

1.6.4 Appendices

Appendix A – Road Safety Inspection Findings Location Plan Appendix B – Road Safety Inspection Photographs Appendix C – Crash Reports Appendix D – Corrective Action Report (CAR)

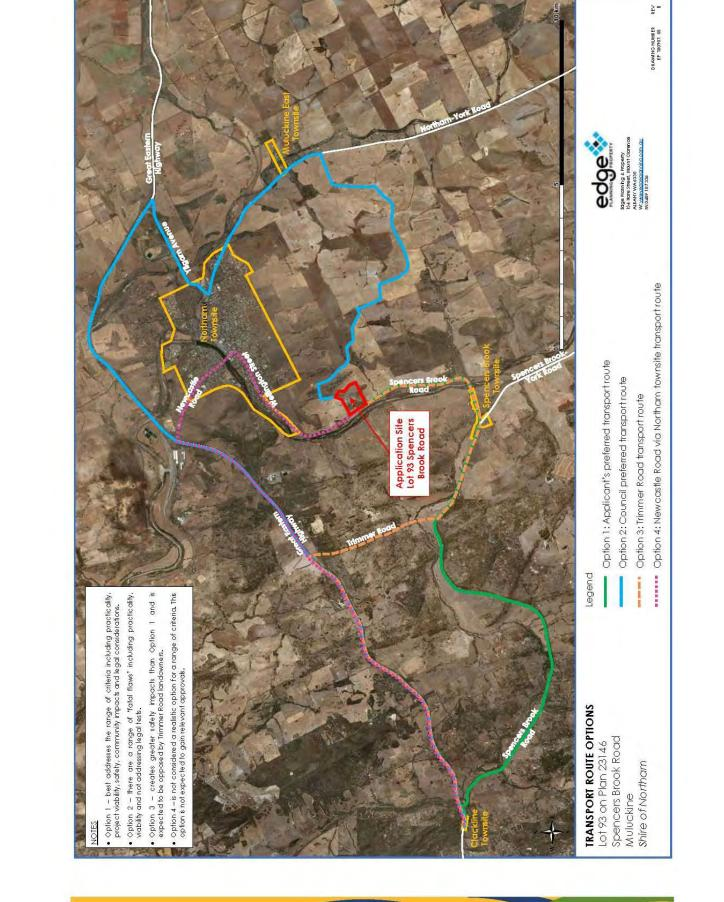
Spencers Brook Road Slk 3.26 - 23.87 Road Safety Inspection

12 Page





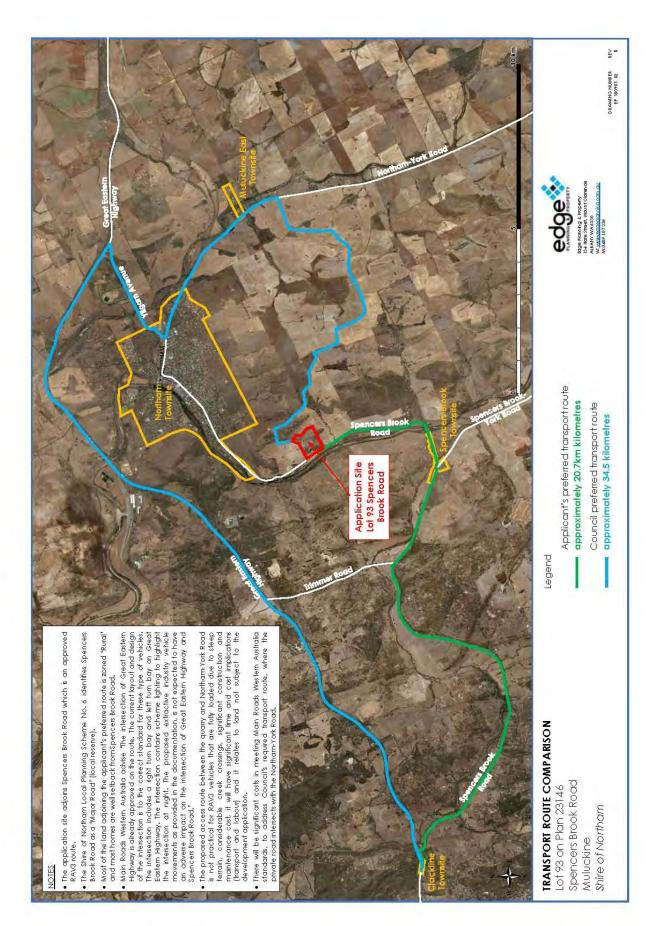




















Criteria	Option 1: Applicant's Preferred Transport Route	Option 2: Council Preferred Transport Route	Option 3: Spencers Brook Road / Trimmer Road Transport Route	Option 4: Newcastle Road – via Northam Townsite Transport Route
Distance and time	Direct route and efficient time- wise.	Longest route – the time component would see the loss of a trip between Perth-Northam each day. It would create significant additional time (labour) and transport costs. Rather than a driver being able to complete 2 return trips between the quarry and the Perth metropolitan region a day. It is expected that a driver would only be able to complete 1.5 trips a day.	due to no right turn bay and no left turn bay at the intersection of Trimmer Road /	Expect considerable time delays getting trucks through the Northam townsite.
Practicality of RAV access	Addressed, given the quarry adjoins Spencers Brook Road which is a RAV3 route.	Not practical due to slopes between the quarry and Northam-York Road and inadequate geometry.	Trimmer Road is a RAV2 route.	While noting there is some existing RAV routes in the town at the moment, it is unlikely that Main Roads Western Australia would approve an additional RAV route through the Northam townsite.
Project viability for applicant	The most viable option.	Not viable – the project would not proceed due to excessive costs to construct a lengthy private road of 11 kilometres to RAV	Possibly viable if RAV3 were available.	Not viable – as limited to only as- of-right vehicles. This would create significant additional time (labour) and transport costs.



standards and to meet Main Roads Western Australia intersection requirements.	There are economic imperatives of using RAVs including fewer trips and
There is no practical alignment between the quarry and Northam-York Road that is suitable for a fully laden RAV3 vehicle.	considerably lower transport costs. Limiting the use to semi-trailers would approximately double transport costs and make the project unviable.
Even if there was a practical and safe alignment, then Italia Stone estimate the costs could be upwards of \$2.5 million to provide a private road with a length of around 11 kilometres built to RAV standards that addresses the range of engineering challenges including multiple creek crossings.	
Italia Stone estimate that construction of an intersection onto Northam-York Road would cost at least \$200,000 to address Main Roads Western Australia standards.	
It would create significant additional time (labour) and transport costs (fuel, wear and tear), Rather than a driver being	



		able to complete 2 return trips between the quarry and the Perth metropolitan region a day, it is expected that a driver would only be able to complete 1.5 trips a day. Utilising this route would prevent the operation of the quarry as it would not be feasible.		
Safety considerations	Main Roads Western Australia's preferred route and support the use of the Spencers Brook Road/Great Eastern Highway intersection. This includes there is a right turn bay and a left turn bay on Great Eastern Highway. The intersection contains lighting to highlight the intersection at night. It is appreciated there is a need for drivers to drive with caution through the Spencers Brook townsite and near the intersection of Trimmer Road. Spencers Brook Road is a designated RAV3 route.	Will exasperate safety at the Yilgarn Avenue and Northam-York Road intersection adjacent to the railway which has no RAV stacking distance.	Main Roads Western Australia consider the intersection of Trimmer Road/Great Eastern Highway is not as safe as the intersection of Spencers Brook Road/Great Eastern Highway. Will create additional safety issues at the intersection of Spencers Brook Road/Trimmer Road compared to Option 1.	considerations with heavy vehicles going



Community impacts	Community concerns are acknowledged which in part relate to the original proposal which proposed 40 outgoing trips a day and 40 incoming trips a day (total of 80 heavy vehicle trips a day). Now only 10 outgoing trips and 10 incoming trips are proposed per day. It is highlighted that Spencers Brook Road is a RAV3 route, a road classified as 'major' in Council's planning documents and a designated significant local	Will create additional traffic through the Muluckine East townsite and in the southern part of the Northam townsite.	It is expected that landowners along Trimmer Road would object to the proposal.	Would create significant impacts through the Northam fownsite. Unlikely to be accepted by the community or by Council.
Legal tests for validity of condition	Complies	Does not comply given: • it is not possible for the applicant to reasonably comply with the condition; • the ban on using Spencers Brook Road as the principal transport route (an approved RAV3 route) effectively nullifies the benefit of the approval in that it requires the applicant to construct and maintain an internal road	Does not comply.	Does not comply.



		over private land that does not relate to the land the subject of the application. The construction and maintenance cost together with impact on transport cost, cause the application to be unviable; the condition is not reasonable; within the 'gift' of the applicant; it changes the character of the application; and it is so unreasonable that no reasonable body or persons could have imposed the condition. Italia Stone do not own the quarry site and have no agreement to go through other		
Conclusion	Option 1 best addresses the range of criteria including practicality, project viability, safety, community impacts and legal considerations.	titles. There are a range of 'fatal flaws' including practicality, viability and not addressing legal tests.	Creates. greater safety impacts than Option I and is expected to be opposed by Trimmer Road landowners.	Is not considered a realistic option for a range of criteria. This option is not expected to gain relevant approvals for an additional RAV route through the Northam townsite.





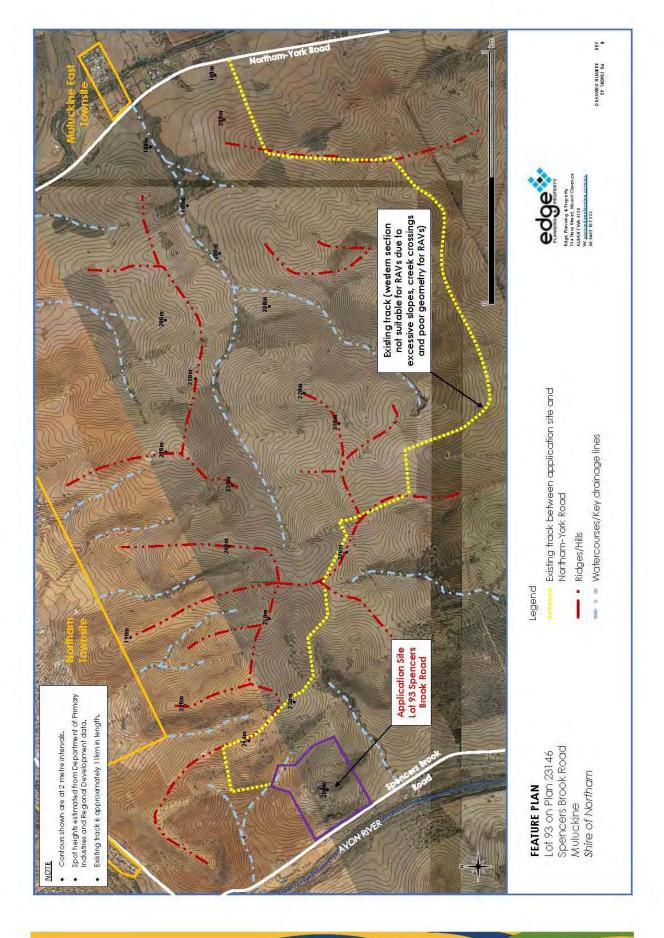








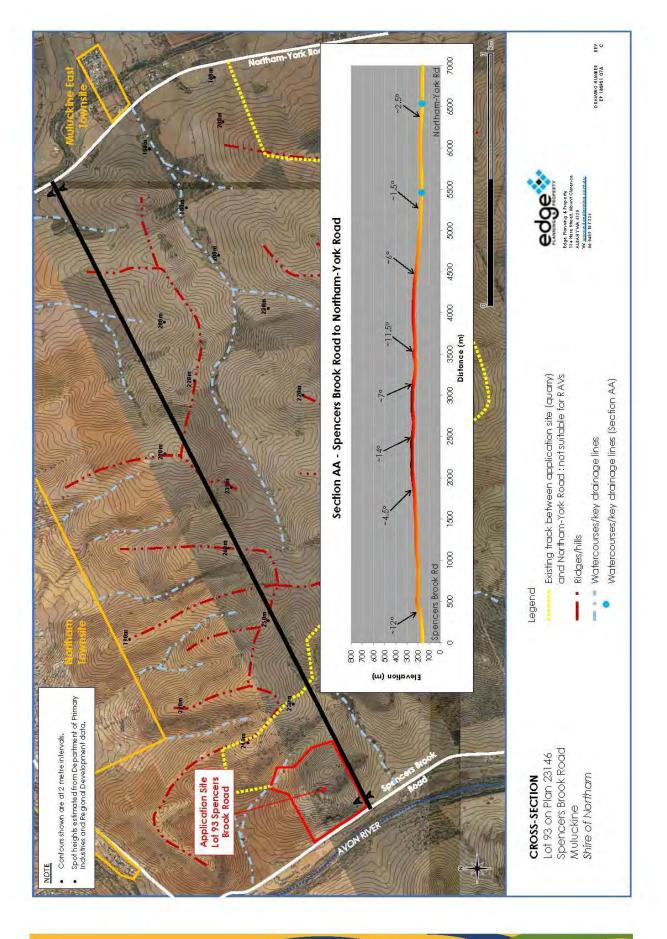

























Photo 1: View from application site looking north



Photo 2: View from application site outlining topography in the western section





Photo 3: Creek crossing and slopes not suitable for fully loaded RAVs



Photo 4: Creek crossing near quarry highlighting cost implications





Photo 5: Portion of existing track showing slopes not suitable for RAVs



Photo 6: Portion of existing track highlighting engineering and cost implications





Photo 7: Portion of existing track



Photo 8: Standard topography in the western section





Photo 9: Standard topography in the western section



Photo 10: Portion of existing track





Photo 11: Current standard of crossover onto Northam-York Road



# ATTACHMENT 12





# Validity of conditions

The State Administrative Tribunal (SAT), and other appeal bodies in Australia have adopted the approach taken in *Newbury DC v Secretary of State for the Environment* (1981) AC578 when considering the validity of specific conditions. That decision held that, in order to be valid, a condition must:

- · be imposed for a planning purpose;
- fairly and reasonably relate to the development for which permission is given; and
- be reasonable, that is, be a condition which a reasonable planning authority, properly advised, might impose.

The principles considered by the High Court have been adopted and generally applied in relation to development and subdivision approval in Western Australia: see in particular *Renstone Nominees Pty Ltd v the Metropolitan Region Planning Authority* (TPAT 32/84 and 57/84).

This section discusses the tests of conditions and makes reference to both subdivision and development conditions, to provide a comprehensive overview.

#### **Planning purpose**

The first requirement is that a condition must have a planning purpose. The then Town Planning Appeals Tribunal (TPAT) in *Ross M Love v Western Australian Planning Commission* (No. 68/98) observed that this has two aspects. The first is whether the condition bears a relationship to planning theory and policy. In this case TPAT concluded that the ceding of land for open space within a subdivision is *ipso facto*<sup>1</sup> a planning purpose because, among other things, it is WAPC policy and was contemplated under the *Town Planning and Development Act 1928*.

<sup>1</sup> by the fact itself which means that a certain phenomenon is a direct consequence, a resultant effect, of the action in question, instead of being brought about by a subsequent action. The second aspect is to determine whether the condition, in the particular circumstances of the case, fulfils the proper planning purpose. A condition that is an aspect of usual planning practice may not fulfil a planning purpose in the circumstances of the case if the ceding of open space is unnecessary for the orderly and proper planning of the locality of which the subdivision is a part.

In considering whether a particular condition is necessary, the question should be asked as to whether approval would have to be refused if that condition were not to be imposed. If it would not, then the condition would need special and precise justification. The argument that a condition will do no harm is no justification for its imposition. As a matter of policy a condition ought not to be imposed unless it is necessary to fulfil a planning purpose in the circumstances of the case.

A condition which duplicates controls under separate legislation would not normally be necessary and may not fulfil a planning purpose. Where other controls are available, however, a condition may be needed to address the land use impacts of the proposed development. For example, a condition would not normally be appropriate to control the level of emissions from a proposed development where these are subject to control under the *Environmental Protection Act*, but may be needed to address the impact of the emissions on land use (for example, separation distances) which are not controlled by the Environmental Protection Authority. A condition which conflicts with the jurisdiction of another agency is likely to be found to be unreasonable.

#### Relevance

The second test of validity is that the condition fairly and reasonably relates to the application. Unless a condition fairly and reasonably relates to the development to be approved it will be *ultra vires*.

It is not sufficient that a condition is related to planning objectives. It must also be justified by the nature of the development and the effect on its surroundings. For example, if subdivision approval is being granted subject to a condition requiring



Model Subdivision Conditions Schedule | October 2017





the upgrading of adjacent roads then it would be necessary to demonstrate that the upgrading arises out of the effects of the subdivision or development rather than being primarily directed to the public benefit.

In some instances, the nexus between the condition and the effect of the development is capable of being quantified – for example, the proportion of traffic which is generated by regional demands as opposed to the demands of a particular subdivision or development.

A condition does not fail because it is also incidentally of public benefit. This principle was recognised by TPAT in *Perrymead Pty Ltd v WAPC* (1996). However, as observed by the tribunal in *Ross M Love v WAPC* (68/98), if a condition is, because of the scale of the contribution imposed primarily directed to the public benefit, it may no longer be said to "fairly and reasonably relate" to the development.

This distinction was also foremost in the decision of the High Court in *Lloyd v Robinson* (1962) where the High Court stated:

"The assumption must be accepted that the statutory power to annex conditions to an approval of a subdivision does not extend to requiring the setting aside for public recreation of land which is so unrelated to the land to be subdivided, because of remoteness from it or some other circumstance, that there is no real connection with the provision of open space and the contemplated development of the area to be subdivided."

The open space contribution was allowed in this landmark decision because it was justified to "satisfy the reasonable requirements in respect of the total area".

There must, therefore, be some nexus between the condition and the effect of the subdivision or development and, if a nexus can be established, a condition is valid even if the imposition of the condition is also for the public benefit. Where a condition requiring works that are for the benefit of the subdivider and the general community the costs of the requirement may be shared, if nexus can be demonstrated (e.g. road upgradings).

#### Reasonableness

The third test of the validity of a condition is that it should be reasonable or not be found to be unreasonable.

The underlying concept of reasonableness derives from the *Wednesbury*<sup>2</sup> decision and is used to determine if a condition should not be imposed because it is so unreasonable that no reasonable body or persons could have made the decision.

The issue of reasonableness arose in the decision of the tribunal in Renstone Nominees. In that planning appeal, a condition of development approval required a foreshore reserve under the MRS to be ceded to the Crown free of cost. TPAT accepted as appropriate a policy by the former Metropolitan Region Planning Authority that land might be so ceded where the planning objective can be achieved without disadvantage to the developer on the basis that the value of the remaining land would not be adversely affected but may well be enhanced by reason of the ceding of the reserved land free of cost. The tribunal went on to observe that such a policy requires an assessment to be made of the advantages or disadvantages to the developer to determine whether the requirement to cede land free of cost is reasonable in the circumstances of the particular appeal. In Renstone Nominees, TPAT ultimately found that, on the evidence before it, the existence of a regional reservation had led to a substantial detriment or disadvantage to the appellant and, in the circumstances of that case, that detriment would be compounded by a requirement that the reserved land be ceded free of cost. While such a condition. if upheld, would confer a substantial benefit on the community, there is no corresponding, balancing or compensating advantage or benefit to the appellant. For those reasons, TPAT deleted the condition requiring the ceding of the reserved land free of cost.

<sup>2</sup> Associated Provincial Picture Houses Limited v Wednesbury Corporation (1947) 2 All ER 680.



In Swick Holdings Pty Ltd v the State Planning Commission (7/91) TPAT upheld conditions requiring 19 per cent of a residential subdivision site being ceded free of cost for public open space in addition to a foreshore reserve on the Helena River. In this case TPAT took into account the special topographical features of the site which limited subdivision of the land, the existence of a regional reservation and two gas easements across the site. TPAT found that the conditions were reasonable because they not only conferred a benefit on the community (because acquisition of a foreshore reserve would be achieved without payment) but the appellant also received a balancing or compensating advantage arising out of the residential subdivision of the land.

A condition may be unreasonable because it is unduly restrictive. A condition may in principle impose a continuing restriction on the use of land (providing there are good planning reasons for that restriction) but should not be imposed if the restriction effectively nullifies the benefit of the approval. For example, it may be reasonable to limit the hours during which an entertainment venue may be open so as not to affect the amenities of the locality. It would be unreasonable, however, to do so to such an extent as to make it impossible for the owner to run the business properly. If it appears that an approval could only be given subject to conditions that effectively remove the benefit of the approval, then the proposed development should be refused.

It is also unreasonable to impose a condition worded in a positive form which developers are unable to comply with themselves, or which they can only comply with following the consent or authorisation of a third party (e.g. a condition which requires a developer to close a road in order to provide alternative access to a site). Similarly, conditions which require the applicant to obtain an authorisation from another body (such as the Environmental Protection Authority) should not be imposed.

It may, however, be possible to achieve a similar result by a condition worded in a negative form, by prohibiting development until a specified action has been taken. For example, it might be reasonable to impose a condition requiring that a development should not commence until a particular road is closed if there were reasons to suppose that the local government would be willing and able to take the necessary action. Subdivision approvals are a form of outline approvals where third party clearance of conditions is a standard convention. As such it is necessary to ensure (through the consultation process) that the condition can be cleared prior to granting preliminary approval.

An unreasonable condition does not become reasonable because an applicant suggests it or agrees to its terms. The condition will normally run with the land and may, therefore, still be operative long after the landowner/applicant has moved on. (This would ordinarily be the case for development conditions but not generally for subdivision conditions that in the main cease to have effect once they are fulfilled.) Conditions should always be justified on their planning merits.

#### Other practical considerations in imposing planning conditions

There are other practical considerations in considering the imposition of planning conditions.

The framing of conditions requires care to ensure that the condition is enforceable. A condition, for example, limiting the number of persons using a particular development at any one time would be impractical to monitor and pose severe difficulties in enforcement. To be enforceable, conditions should be capable of being monitored and there should be clear evidence of any breaches.

In order to be enforceable conditions must be precise. This means the condition must be complete and must be clear and free from any ambiguity leading to possible differences of interpretation. A condition, for example, requiring "the submission and approval of a landscaping scheme" would be incomplete as it does not clearly state when the scheme is to be submitted, who is to approve the scheme and when the scheme is to be completed.

Vague expressions — for example, "the proposed development is not to cause annoyance to nearby residents" — should be avoided because they give little idea of what is to be expected of the applicant. Conditions subject to qualifications that do not provide any specific criteria for the applicant should be also avoided — for example, "the proposed access to be closed if the growth of traffic makes it necessary".

Model Subdivision Conditions Schedule | October 2017

Page | 259

6



#### Conditions reserving other matters

Sometimes, an application may contain insufficient details of an aspect of the development (such as car parking or landscaping) or there may be a need to modify that particular aspect. In this case, approval may be granted subject to a condition requiring that further details of the specified aspect of the development be submitted for approval before the development is commenced.

# Time limits for endorsement of deposited plan

Section 145(2) of the *Planning and Development* Act 2005 provides that a person to whom approval of a plan of subdivision or survey-strata has been issued may request that the WAPC endorse a diagram or plan of survey of subdivision or appropriate form. Such a request must be lodged:

- within four years if the plan of subdivision or survey-strata proposes the creation of more than five lots (excluding any common property lots); or
- within three years in any other case.

No statutory timeframe is specified for strata plan approvals issued by the WAPC. However, it is the practice of the WAPC to issue its approval for a period of two years.

# Conditions modifying a proposed subdivision, survey-strata or strata design

If a particular aspect of an application is unacceptable in planning terms, the best course may be for the applicant to modify the application prior to determination. This would require the submission of an amended plan (Form 2A). However, if the modification is substantial it may not be accepted as an amended plan and would require the submission of a new application, Generally, a condition of this kind should only be imposed following discussion with the landowner/applicant. Such a condition cannot be imposed if it would make the approved subdivision substantially different from that proposed in the application,

#### Ambulatory conditions

An ambulatory condition is a condition imposed by the WAPC in approving a subdivision which requires an applicant to undertake action to the satisfaction of a third party (clearing authority) with the clearing authonty responsible for certifying compliance with those conditions. There is both some uncertainty as to the validity of such conditions as well as general acknowledgement of the importance of such conditions in ensuring effective operation of the subdivision process.

While referral agencies may recommend the imposition of conditions and may also be nominated to provide written confirmation that a condition has been fulfilled, responsibility ultimately rests with the WAPC.

This is reflected in determination notice preambles (see Determination Notice Schedule – Freehold, Survey-Strata & Strata available at www.planning.wa.gov.au). It has been the established practice that subdivision applications are referred to referral agencies and the WAPC is responsible (per s.145 of the Planning and Development Act 2005) for the imposition and satisfaction of any condition recommended by referral agencies. The WAPC utilises the professional advice from referral agencies as to whether applicants have complied with conditions.

In *Hill v State Planning Commission* TPAT considered the matter of ambulatory conditions. The relevant Judgements are as follows.

1 The State Planning Commission has the power to impose such conditions as it sees fit consistent with the application of sound town planning principles. The limitation on this power is that the conditions must not be ultravires, must "fairly and reasonably relate to the permitted development", must be "reasonably capable of being regarded as relevant to the implementation of planning policy" and must not be so unreasonable that no reasonable planning authority could have imposed them. As the extension of the doctrine of proportionality to the process of judicial review has not been established in this state, proportionality will not be used by the Tribunal as a test for the validity of a planning condition.





- 2 The ground of finality differs from the ground of uncertainty. A condition will be void for lack of finality if the State Planning Commission or local authority has abdicated its duty to exercise its discretion as required by the Act.
- 3 A condition which purports to leave a matter to the satisfaction of another authority is not ipso facto invalid. However, a condition will be invalid if it requires a future determination by another authority pertaining to an essential element in the application, where that determination could alter the proposed development significantly.
- 4 As a general principle, landowners cannot reasonably be expected to comply with conditions with regards to subdivision approvals when the conditions are expressed to be subject to the satisfaction of a local government authority or other third party. Ambulatory conditions are the antithesis of valid contractual arrangements between an applicant for approval and the approving authority.

#### **Clearance of Subdivision Conditions**

The timing for the implementation of subdivision conditions, including some subdivisional works, may not be practicable prior to the issuing of a clearance of subdivision conditions. Accordingly, alternative clearance arrangements may be negotiated between the landowner/applicant and the clearance agency. Ultimately the WAPC makes the final decision in this regard, considering the advice of the clearance agency when a request to endorse a diagram or plan of survey of subdivision is made by a landowner/applicant in accordance with Section 145 of the Planning and Development Act 2005.

#### **Review of the Model Subdivision** Conditions

The Model Subdivision Conditions will be periodically reviewed by the Department, to ensure that the conditions continue to be robust and address current planning policy and practice.

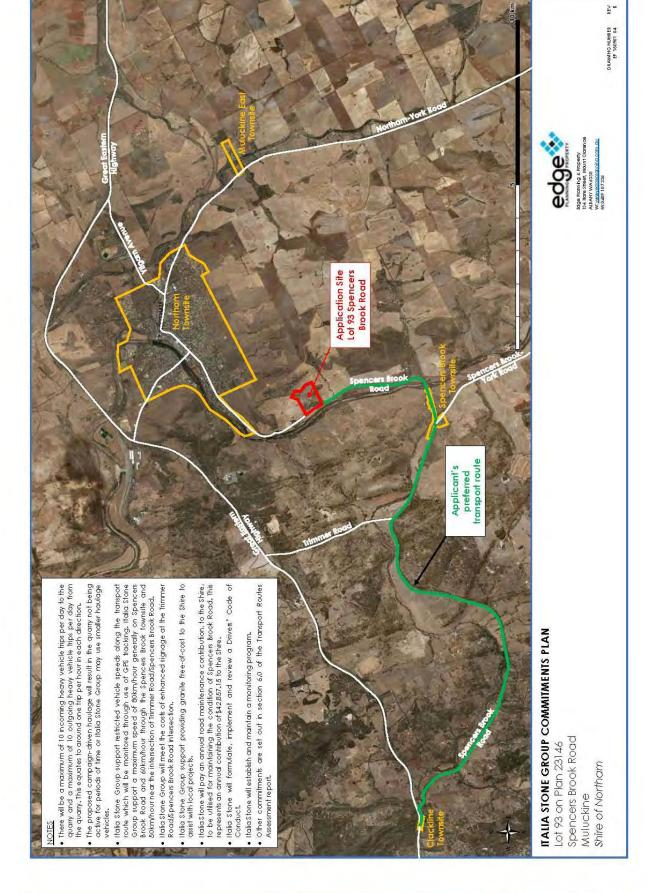


8



# ATTACHMENT 13









# ATTACHMENT 14





#### PRINCIPLES FOR SPENCERS BROOK QUARRY DRIVERS' CODE OF CONDUCT

#### A) Background

It is proposed that the Drivers' Code of Conduct is developed and refined in conjunction with the Shire prior to the commencement of haulage operations.

The Code to include driver behaviour requirements relating to:

- site access / haulage routes;
- communication etiquette;
- driving to the conditions including below posted speed limits;
- noise minimisation and driving practices; and
- securing loads.

#### B) Induction

It is envisaged that the Drivers' Code of Conduct would form part of the overall quarry induction program. Truck drivers would be required to read, understand and pledge to uphold the behaviour expected by a truck driver accessing or leaving the Spencers Brook Quarry.

The Drivers' Code of Conduct shall be included with all new site inductions and truck driver registrations. All existing drivers shall be provided the Drivers' Code of Conduct.

Italia Stone have a range of policies in line with their ISO accreditation (ISO 14001, AS4801 and ISO9001) which, amongst matters, assess and address risks. These policies are also to be implemented by the drivers.

#### C) General Requirements

Heavy vehicle drivers hauling from Spencers Brook Quarry must:

- have undertaken a site induction carried out by an approved member of the quarry staff or suitably qualified person under the direction of the quarry management;
- hold a valid driver's licence for the class of vehicle that they operate;
- operate the vehicle in a safe manner within and external to the quarry site;
- comply with the direction of authorised site personnel when within the site;
- comply with the Western Australian road rules external to the site; and
- switch on their headlights at all times.

#### D) Vehicle Speeds and Responsible Driving

While noting the posted speed limits, drivers to ensure they have a reduced speed limit of 80km/h on Spencers Brook Road in general, a reduced speed of 60 km/h through the Spencers Brook townsite and an estimated maximum speed of 50 km/h near the intersection of Trimmer Road/Spencers Brook Road. Additionally, speeds may need to be lower and adjusted appropriately to suit the road environment and prevailing weather conditions and to comply with the Western Australian road rules. The vehicle speed must be appropriate to ensure the safe movements of the vehicle based on the vehicle configuration.

Spencers Brook Road is used on occasions for cycling. Accordingly, heavy vehicles drivers should anticipate cyclists and be alert to their presence. Drivers are to ensure that when passing cyclists, a safe separation distance exists between trucks and cyclists as well as a reduction in speed if appropriate.



#### E) Vehicle Departure and Arrival

Heavy vehicles entering and leaving the quarry should be separated by adequate intervals.

When a driver becomes aware, through visual contact or two-way contact between trucks, that they will arrive at approximately the same time, then they are to ensure that there is a suitable gap between vehicles when on Spencers Brook Road.

#### F) Incident/Breakdown Management and Reporting

Should an incident occur, the Drivers' Code of Conduct to set out procedures for drivers to report, inform and warn relevant personnel or people that may be at risk.

In the event of an incident, drivers are to contact their supervisors immediately and in turn their supervisors are to take action and advise Italia Stone of the issue.

If there is product spillage while loading or en route, the driver must immediately inform and warn persons in the area that maybe at risk. The driver must then inform quarry staff or their supervisor of the spillage. All spills must be cleaned up and waste disposed of in an acceptable and environmental manner. Place warning signs where it is fit to do so.

In the case of a breakdown, the vehicle must be towed to the nearest breakdown point as soon as possible. All breakdowns must be reported to Italia Stone and the vehicle protected in accordance with the Heavy Vehicle Drivers handbook.

#### G) Monitoring

The following monitoring program shall be implemented to ensure that the Drivers' Code of Conduct is performing effectively and meeting consent conditions:

- reviewed after 6 months of operation. Following this, it will be reviewed annually or as required;
- monitoring will be based on feedback provided by the surrounding community via formal and informal complaints and positive messages; and
- positive and negative feedback will be documented, and Italia Stone will decide on appropriate action, if any, according to the feedback received. Appropriate action may include arranging a meeting to discuss and / or resolve issues, calling Client to acknowledge feedback or writing a letter responding to the feedback.



Cr C R Antonio declared an "Impartiality" interest in item 12.3.4 - Application for Development Approval for Construction of four (4) Classrooms, Oval and Associated Development – St Joseph's Secondary School as his old school, and where his children attended in the past.

Cr C P Della declared a "Proximity" interest in item 12.3.4 - Application for Development Approval for Construction of four (4) Classrooms, Oval and Associated Development – St Joseph's Secondary School as his residence is directly opposing the development.

Cr S B Pollard declared an "Impartiality" interest in item 12.3.4 - Application for Development Approval for Construction of four (4) Classrooms, Oval and Associated Development – St Joseph's Secondary School as his wife is employed by the Catholic Education Office (CEO) currently deployed to the Primary Northam Campus and some of his grandchildren attend the Primary campus.

Cr M P Ryan declared an "Impartiality" interest in item 12.3.4 - Application for Development Approval for Construction of four (4) Classrooms, Oval and Associated Development – St Joseph's Secondary School as his two children attend the school and he was a previous board member.

Cr T M Little declared an "Impartiality" interest in item 12.3.4 - Application for Development Approval for Construction of four (4) Classrooms, Oval and Associated Development – St Joseph's Secondary School as he has a grandchild who will attend St Jo's High School next year. Four of his other grandchildren have attended in the past.

Cr A J Mencshelyi declared an "Impartiality" interest in item 12.3.4 - Application for Development Approval for Construction of four (4) Classrooms, Oval and Associated Development – St Joseph's Secondary School as he has grandchildren attending St Joseph's Primary School and is a Roman Catholic.

Cr R W Tinetti declared an "Impartiality" interest in item 12.3.4 - Application for Development Approval for Construction of four (4) Classrooms, Oval and Associated Development – St Joseph's Secondary School as his grandchildren attend St Joseph's Primary and may attend their high school in the future.



12.3.4 Application for Development Approval for Construction of four (4) Classrooms, Oval and Associated Development – **St Joseph's** Secondary School

Address:	77 Wellington Street, Northam WA 6401
Owner:	Roman Catholic Archbishop of Perth
Applicant:	Santelli Architects
File Reference:	A15185 / P18057
Reporting Officer:	Benjamin Robins
	Planning Officer
Responsible Officer:	Chadd Hunt
	Executive Manager of Development Services
Officer Declaration	The Chief Executive Officer, Jason Whiteaker has
of Interest:	declared an interest as his children attend the school.
	The Executive Manager of Development Services has
	declared an interest as both of his children attend the
	school and his wife is on the School Board and the
	Parents and Friends Committee.
Voting Requirement	Simple Majority
Press release to be	No
issued:	

#### BRIEF

Council is required to consider a Development Application for St Joseph's Secondary School which is a Local Reserve zoned 'Public Purpose – Church'. The development application consists of:

- Construction of retaining and oval space adjacent to Duke Street East/Gordon Street intersection;
- Modified entrance location; and
- The construction of 4 block classrooms and ancillary paths/retaining/landscaping.

While the applicant has provided plans indicating Stages 10 (Administration Building & Remote Staff Room) and 11 (Gymnasium), these are not elements being applied for and are therefore not subject to the application before Council.

# ATTACHMENTS

Page | 268

Attachment 1:	Proposed Plans.
Attachment 2:	Parking Assessment.
Attachment 3:	Access Street B/Neighbourhood Connector B (Diagram).
Attachment 4:	Officer Technical Assessment.
Attachment 5:	Summary of Submissions.



Attachment 6:Modifications to plans from advertising period.Attachment 7:Plans detailing height of classroom and wall and wall<br/>permeability.

# BACKGROUND / DETAILS

Santelli Architects acting on behalf of St Joseph's School, submitted plans for Stage 9a and 9b of the St Joseph's Secondary School development at 77 Wellington Street, Northam, which consists of as follows:

- Construction of a new classroom block (4 classrooms) with attached storerooms and internal functional space;
- New universal access ramps and stairs from the existing Classroom Block and the existing carpark to the proposed classroom block;
- Fenced (2.4m link mesh) & reticulated grassed area extending along from the corner of Duke & Gordon Street with stepped retaining. Maximum extent of retaining is 1.09m with 2.4m fence located on top of retaining wall.
- Tree removal at the corner of Duke & Gordon Street (13 trees) and adjacent to hardcourt area (8) and proposed landscaping;
- Relocation of existing crossover on Duke Street, to north-east of existing crossover along Duke Street;
- Reduction in hardcourt area to maximise grass area.

Plans of the proposal are attached. Refer Attachment 1 – Proposed Plans.

It should be noted that the plans originally submitted included proposed stages 10 and 11 which included the proposed Administration Centre and Gymnasium. These do not form part of this application or assessment.

Ancillary works which are proposed are internal to the development, and are compliant (internal retaining and landscaping). The proposal has been assessed by the reporting Officer, to which a technical assessment is provided (Attachment 4).

#### CONSIDERATIONS

Theme Area 6: Governance & Leadership.

- Outcome 6.1: The Shire of Northam is recognised as a desirable place to live and residents are proud to live here.
- Objective(s): Positive internal and external perceptions about the Shire of Northam.

# Financial / Resource Implications

There are no financial implications or resource implications in making the recommendation.



## Legislative Compliance

The land on which the existing school is located is zoned Reserve-Public Purposes (Church) under Local Planning Scheme No 6. Under this zoning the following clauses of the scheme are applicable to which the proposal is compliant in making the application for development approval for where land is situated on a 'Local Reserve' (Section 2.2 & 2.3 of Shire of Northam Local Planning Scheme No.6).

The applicable legislation the proposal is also required to be considered against is the Planning and Development (Local Planning Scheme) Regulations 2015 & overall provisions of the Shire of Northam Local Planning Scheme No.6.

Refer Attachment 4 – Officer Technical Assessment.

Policy Implications Liveable Neighbourhoods (2015 Draft); Development Control Policy 2.4 – School Sites (1998); and Designing out Crime Planning Guidelines (2006).

See Attachment 4 – Officer Technical Assessment.

Stakeholder Engagement / Consultation

The Shire of Northam conducted public advertising in accordance with Local Planning Policy No. 20 – Advertising of Planning Proposals, including advertising to all adjoining properties adjacent to the development proposal site and making the submission available online to the public. Links to the full plans on **the Shire's website for** the proposal was supplied in correspondence.

Advertising occurred from the 31<sup>st</sup> of July 2018 until the 17<sup>th</sup> of August 2018 (14 days required, 18 days provided). The advertising of the proposal was also conducted in accordance with the *Planning and Development Act 2005*.

The Shire received a total of ten (10) submissions citing concerns with the development proposal.

It is noted on the basis of submissions that, while concerns have been raised to the level of engagement the Applicant / Owner has made with concerned members of the public, there is no statutory requirement of the applicant to provide a public consultation period prior to applying for development approval to the Shire.

Following additional consultation with the applicant, new plans have been provided which provide amended landscape planning and site works (retaining, ramps). Major revisions are denoted in Attachment 6.



# **Risk Implications**

There are no risk implications for the Shire in relation to the recommendations of this report. Officers have considered a reputational risk in regards to the public perception of the proposal and communication of the proposal, however the Shire has conducted advertising in accordance with the *Planning and Development Act 2005*, its subsidiary regulations and in accordance with **Council's Local Planning Policy 20** - Advertising of Planning Proposals. Additional time was granted in reviewing the application in excess of the original 18 days provided (14 required) and this risk is therefore mitigated. The Shire also consulted with the proponents if they have conducted consultation with adjoining landowners. While there is no statutory requirement to do so, this advice was taken on board by the proponents.

# **OFFICER'S COMMENT**

As stated under Stakeholder engagement / consultation section of this report, 10 Public Submissions were received in relation to the proposal. The primary concerns related to the development proposal raised are addressed as follows:

# Traffic & Public Safety:

Several submissions noted that Duke Street East, in terms of traffic is not of a sufficient width, submissions highlighted access and pedestrian / vehicle interface concerns with development occurring alongside Duke Street East (intensification of development on-street). This included the safety of children being picked up / dropped off by parents and buses, increased vehicle traffic and the ability for residents to safely access and egress Duke Street East and Gordon Street.

Advice was requested from internal staff and the proposal assessed internally in relation to the bus turning radius for Gordon Street onto and off of Duke Street East, and minor modifications need to be made to provide safe and effective manoeuvring for existing bus utilisation. This is an element which can occur as a component of standard capital works upgrade programs. This element does not require the formation of a condition on the development.

In terms of the ability to conduct road safety improvements, Duke Street East is 10m in width with a formal road reserve width of 20m, which is sufficient width to support future upgrades to an Access Street B or Neighbourhood Connector B Standard (Partial or Full Upgrade) – refer Attachment 3. This width can support on street parking and line marked bus embayment areas, and staged improvements works are capable of occurring over time to enhance road safety elements.

It is recommended that Duke Street East is modified to contain designated School Zone signage, speed zone restrictions to address safety concerns and



include improvements to line marking to assist in the safe access and egress of pedestrians and vehicles within the general locality of the proposal. At present, Duke Street East does not contain LED School Zone signage and considering its present use for pick-up/drop-off requires action. The pedestrian path alongside Duke Street East adjacent to Gordon Street requires construction to formalise pedestrian connection which can be conducted as part of standard capital works upgrade programs. This element does not require the formation of a condition on the development. During this phase, verge plantings can be installed to provide additional screening and improved streetscaping elements.

The proposed vehicle driveway access modification contains electronic gates, and the Officer recommends that the entrance is appropriately truncated 1.5m for pedestrian safety.

Notwithstanding some of the additional works required for Duke Street East, these in no way limit the capability of Stage 9a and 9b in being considered at present, however these would be primary concerns in the context of future staged works (Stage 10 – Administration).

## Setback (Amenity):

The majority of submissions raised concerns regarding the current setback of 1.2m of the classrooms and the proposed wall of the classroom/gate area of the proposal. The external wall adjoining the classroom is a common wall/boundary wall. That is, the wall is the structural wall for a length of the storerooms of the classrooms. Concerns raised included the risk of graffiti, impact on views, and impact on the streetscape.

Under clause 67 of the deemed provisions for local planning schemes, ownership of views is not a valid planning consideration, as no person can own views. Where concerns have been made to overshadowing, the respective overshadowing calculation which is used on R-Coded properties to assess impacts on other R-Coded properties shows that in the 1.2m position, the development is compliant with the overshadowing provisions. Therefore, notwithstanding the proposed development is not R-Coded, it would still be compliant.

The setback of Local Reserves is at the discretion of the Local Government, and a nil setback can be considered (abutting the property boundary). As the storeroom is the initial roof element, the setback of the storeroom is 1.2m (3 degrees roof pitch) while the classrooms are located 3.7m from the boundary (15deg roof pitch).

The initial 1.2m setback and further 3.7m setback to the classroom block is appropriate and considers the nearby Residential zoning where the Residential



R40 properties permit a setback of 4m which may be reduced by half where space can be offset within side setbacks (can be varied to 2m where adjoining land can compensate the variation). While the proposal is not zoned <u>Residential</u>, the setback distance of 1.2m is considered to be in accordance with the development standards within the locality, and that it adjoins land in the Mixed Use and Commercial zones where nil (0.0m) setback distances can also be considered.

## Noise Pollution (Amenity):

While complaints have been made in relation to noise in the proposal (on-site with children and offsite with traffic), it is considered that on-site elements such as vegetation buffering will assist in providing elements of sound deflection and absorption. In addition, road traffic is required to comply with Australian Design Standards, however the level and traffic and noise generated as a result is not considered detrimental in relation to the proposal as demand induced traffic is during short peak periods (school pick-up and drop-off) and is located during school hours (7:30AM-9:00AM and 3:00PM-4:30PM).

## Light Pollution (Amenity):

A number of submissions raised concerns regarding light pollution. While primarily a concern in industrial/commercial developments that interface residential/mixed use areas, it is a valid concern. It is recommended as a Condition of development approval by Officers that lighting where external to premises of the proposal is baffled (downward directed illumination) and shielded lighting fixtures to reduce light spill.

# Lack of Consultation:

A number of submissions raised the lack of consultation by St Joseph's Secondary School and the applicant in relation to the development proposal. While recognised a lack of community consultation may have been conducted by the applicant, they have no statutory requirement under the 'Planning and Development Act 2005' or the 'Planning and Development (Local Planning Scheme) Regulations 2015' to do so. The Shire of Northam has provided all documentation for resident's perusal and electronic access to all information online and has advertised the application in accordance with the Planning and Development (Local Planning Scheme) Regulations 2015 and Shire of Northam Local Planning Policy 20 – Advertising of Planning Proposals.

Following additional consultation with the applicant, new plans have been provided which provide amended landscape planning and site works (retaining, ramps). Major revisions are denoted in Attachment 6. These address a number of concerns including amenity and the impact of the proposal on the streetscape.

Officers Key Recommendation (Modifications):





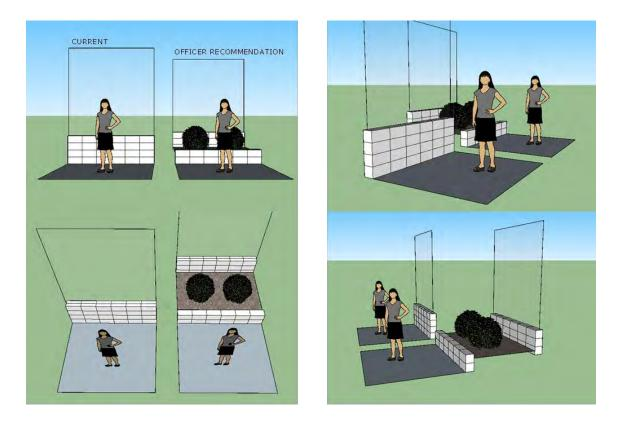
1. It is recommended that a 1.5m strip of vegetation be provided along the Gordon Street property boundary. Stepped retaining should occur on both a horizontal and vertical axis (vertical access stepping to half the overall retaining height required), with the stepped retaining containing the 1.5m vegetation buffer:

# OFFICER RECOMMENDED STREET ELEMENT:



EXAMPLE OF STREET INTERFACE (PROPOSED & OFFICER RECOMMENDED):





2. Truncated traffic entrance via vehicle driveway. The use of the electronic gate on the proposed driveway requires further truncated to provide 1.5m truncation or alternative. The plan is recommended to be modified as such to ensure the cone of vision to the pedestrian environment is established.

# RECOMMENDATION

That Council grants Development Approval to Santelli Architects on behalf of **St. Joseph's School** for the construction of new additions (retaining and oval space, modified entrance location, construction of 4 block classrooms and ancillary paths/retaining/landscaping) at Lot 54 (#77) Wellington Street, Northam as outlined in the Application received 29 June 2018 (Application No. P18057), subject to the following conditions:

## General Conditions

- 1. The development hereby permitted must substantially commence within two years from the date of this decision letter.
- 2. The development hereby permitted taking place in accordance with the approved plans.
- 3. Security lighting is to be designed, baffled and located to prevent any increase in light spill onto opposite residential properties.
- 4. The stormwater shall be discharged in a manner so that there is no discharge onto the adjoining properties to the satisfaction of the local government.



- 5. An amended plan being provided showing the provision of a 1.5m wide vegetation strip along the proposed oval on Gordon Street. The vegetation strip shall be located between an initial retaining wall on the property boundary and the retaining of the oval. The height of the retaining wall from the street interface to the oval interface shall be shared between each retaining wall.
- 6. The chain-link mesh fence surrounding the proposed oval is to be located atop the retaining wall of the oval and not located on the retaining wall of the street;
- 7. The proposed driveway electronic gate and associated fencing be truncated 1.5m to ensure cone of vision is established to the pedestrian path of Duke Street East.

Conditions to be met prior to commencement of development

- 8. Prior to commencement of development, a detailed landscaping plan is to be submitted to and approved by the local government.
- 9. Prior to the commencement of development, detailed drainage plans shall be submitted to the satisfaction of the local government.

Conditions to be met prior to occupation of development

- 10. Prior to the occupation of the development, vehicle crossover(s) shall be constructed to the specification and satisfaction of the local government.
- 11. Prior to occupation, landscaping is to be completed in accordance with the approved plans or any approved modifications thereto to the satisfaction of the local government.
- 12. Prior to occupation, stormwater drainage works must be completed in accordance with the approved plans to the satisfaction of the local government.

Conditions requiring ongoing compliance

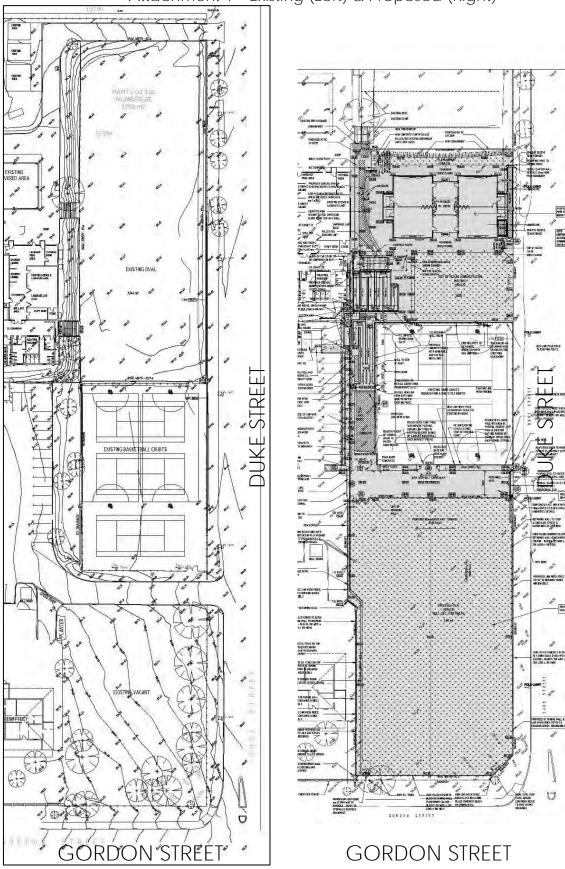
- 13. All landscaped areas are to be maintained on an ongoing basis to the satisfaction of the local government.
- 14. The on-site drainage system shall be maintained on an ongoing basis to the satisfaction of the local government.

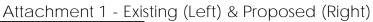


SOTS CONTRA AGREEL STORM REFER 1

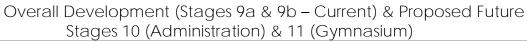
1900

U





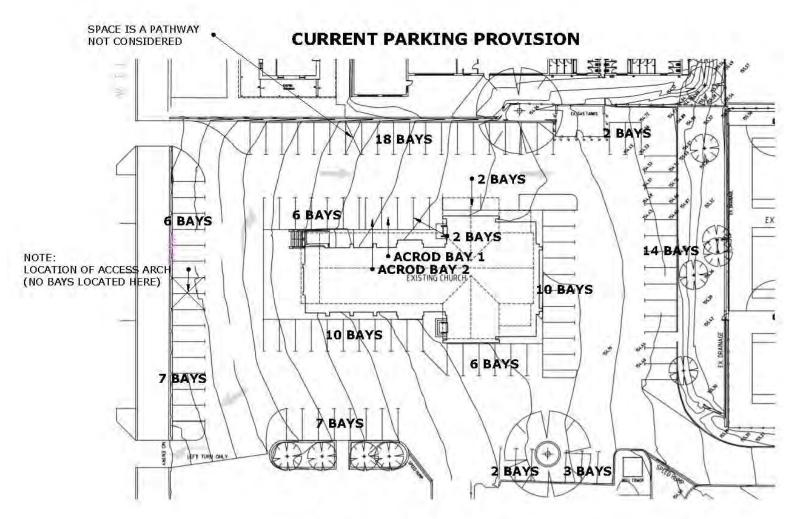








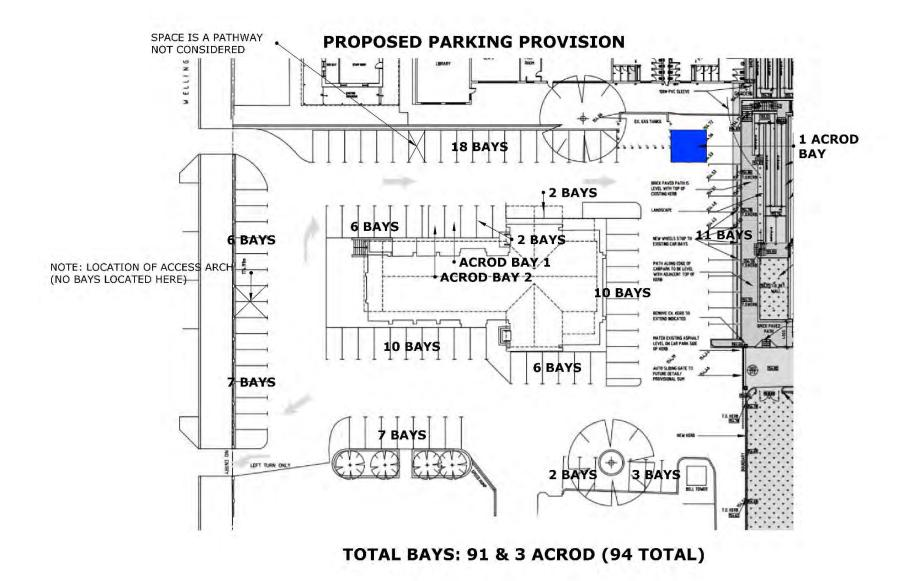
Attachment 2



TOTAL BAYS: 95 & 2 ACROD (97 TOTAL)





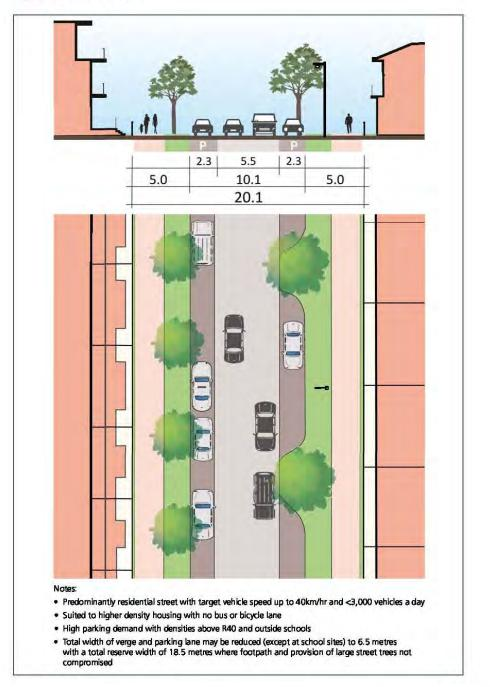




# Attachment 3



Figure 20: Access street B



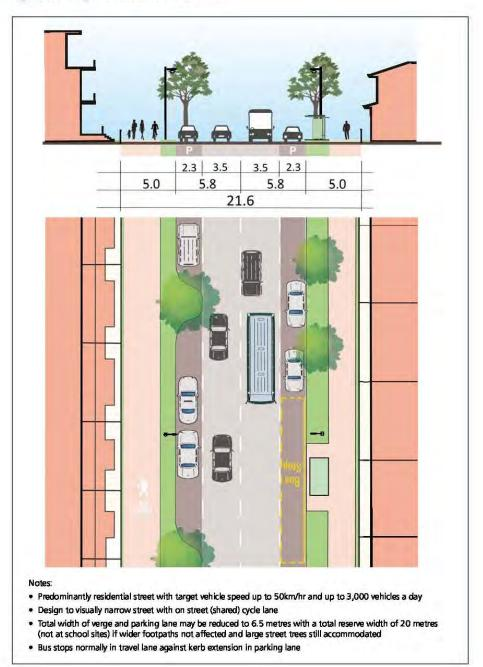
**DRAFT 2015** Page 51





# Liveable Neighbourhoods ELEMENT 2 MOVEMENT





#### Figure 17: Neighbourhood Connector B

**DRAFT 2015** 

Page 47



# Attachment 4

Officer Technical Assessment:

#### Liveable Neighbourhoods – Element 2 Movement Network

<ul> <li>PEDESTRIAN REQUIREMENTS</li> <li>1.5 - A footpath on at least one side of a local access street; and a footpath or shared path on both sides of integrator arterials and local access streets where pedestrian and cyclist activity is high (e.g. where the street forms part of a designated pedestrian or cycling network and connects to schools, centres and stations).</li> <li>1.6 - All footpaths to be a minimum of: <ul> <li>1.5 metres wide; offset a minimum of 0.3 metres from property boundaries;</li> <li>1.8 metres wide if abutting property boundaries;</li> <li>2.0 metres wide within 400 metres of school sites; and</li> <li>2.5 metres wide within 400 metres of activity centres.</li> </ul> </li> </ul>	<ul> <li>1.5: Pedestrian footpaths provided adjacent to the proposed Stage 9a and 9b development, with dual paths provided to both Gordon Street and Duke Street East.</li> <li>1.6: Width of existing footpaths on both verges of Duke Street East are above 2m. Minor upgrades are necessary to complete dual verge path access on the intersection of Duke Street East and Gordon Street adjacent to the St Joseph's Secondary School boundary.</li> <li>COMPLIES</li> </ul>
<ul> <li>BICYCLE NETWORK REQUIREMENTS</li> <li>1.8 - On routes with a projected traffic volume less than 3,000 vehicles per day, on-street cycling is acceptable.</li> <li>1.9 - On routes with projected traffic volumes of more than 3,000 vehicles per day and within 800 metres of schools, transit stations, activity centres or where long-distance commuter cycling and recreational cycling is likely, shared paths and or on-street cycle lanes to be provided. An additional shared path may also be required particularly along streets with higher traffic volumes and speeds.</li> </ul>	<ul><li>1.8 - &amp; 1.9: On-street and off-street cycling is acceptable with shared use paths (pedestrian &amp; bicycle) compliant with section 1.6 (2m paths).</li><li>COMPLIES</li></ul>

## Liveable Neighbourhoods – Element 6 Education

STREET NETWORK DESIGN FOR SCHOOLS REQUIREMENTS	
11.1 - Access streets fronting educational	COMPLIES
facilities should be designed to create safe and	
efficient cyclist, pedestrian and public	11.1 – Duke Street East is an access street and
transport priority environments. Pedestrian-	complies with the requirements for street
prioritised street environment may comprise,	network design under the provisions of Liveable
low speed zones, raised paving, median islands,	Neighbourhoods. It can be upgraded at a later
trees, bollards, on-street parking and bus bays,	date to Neighbourhood Connector B (Partial



drop off and pick up facilities and designated pedestrian crossings.	Standard (Parking/Drop Off & Bus Stop facilities to Northern side of Duke Street East).
11.2 - All streets fronting educational facilities	COMPLIES
are to be through streets (no culs-de-sac) and	
designed to provide safe and adequate on-	11.2 – Modifications to Duke Street East can
street embayment parking, preferably, on the	provide enhanced accessibility and safety in a
school site side.	shared use zone (vehicles, pedestrians, cyclists,
	school use and local residents). All abutting
	roads are through streets.
<b>11.3</b> - Educational facilities sited to facilitate	COMPLIANT – FUTURE MODIFICATIONS
public transport servicing with bus drop off and	NECESSARY
pick up of students (preferably on the school	
side of a street) at stops in close proximity to	11.3 – Embayment area presently located on
main entrances.	Duke Street East for buses adjacent to Stage 9a
	& 9b. Future works recommended in upgrade to
	Access Street B/Neighbourhood Connector B
11.4 - Secondary schools to be bounded by a	standard. COMPLIANT – FUTURE MODIFICATIONS
minimum of three streets including not more	NECESSARY
than one integrator arterial / neighbourhood	NECESSART
connector and a minimum two local access	11.4 – The site is compliant, bound by 3 streets
streets, including an Access B street.	of the applicable types denoted.
11.6 - The longest boundaries of the school	COMPLIES
should be along local access streets to	
maximise the length of the street that can	11.6 – The site is compliant, elongated
accommodate on-street parking and access to	boundaries are located along Duke Street East
on-site parking.	and Wellington Street East as key longitudinal
	linkages.
11.7 - The provision of staff and visitor on-site	COMPLIES
car parking is supported as part of an	11.7 Staff and visitor parking is provided on
integrated development of the school site and co-location with other community and other	11.7 – Staff and visitor parking is provided on- site and on-street parking is available.
open space facilities. The provision of large	Assessment of the parking provisions conducted
scale on-site car parking is generally	under the Shire of Northam Local Planning
discouraged.	Scheme No.6.
11.8 - On street parking and access for off-	COMPLIANT - FUTURE MODIFICATIONS
street parking for student drop off/pick-up to	NECESSARY
be designed and located to allow for	
pedestrian-priority and maximise safety,	11.8 – Notwithstanding the on street parking
preferably on local access streets with low	available on Wellington Street, on-street parking
traffic volumes.	and design of bus embayment area to be worked
	on further. Notwithstanding there is appropriate
	access provided to on-site parking and on-street parking.
11. 9 - Provide and facilitate shared use of	COMPLIES
parking facilities and secure end of trip facilities	
for cyclists between education sites, co-located	11.9 – Current parking provides for school,
community facilities and public open space.	church and civic uses.
Development Control Policy 2.4 – School Sites	



#### 3.5: Access Issues

<b>3.5.1</b> - School and TAFE college sites should be provided with frontage access to through roads constructed on at least two sides. These roads must be designed (with an appropriate carriageway width and traffic management devices as set out in Policy DC 2.6 - Residential Road Planning) to allow for the safe pick-up and set-down of students from both private cars and public transport systems within the road reserve. Culs-de-sac or underwidth roads are not acceptable for this purpose.	Frontage is provided to St Joseph's Secondary School via Wellington Street and Duke Street East. Wellington Street which adjoins the Northam CBD contains on-street parking for pick up and drop off, and the school site contains off-street parking. Duke Street East provides sufficient space to be upgraded to Access Street B/Neighbourhood Connector B standard. COMPLIANT – FUTURE MODIFICATIONS NECESSARY
<b>3.5.2</b> While facilities to pick up and set down should be within the road reserve, any additional associated land requirement should be provided from the land allocated for the school site and provided by the school authority. On site parking may need to be provided within the school site or on an adjacent reserve.	On-site parking and off-site parking is provided to the existing St Joseph's Secondary School. Stage 9a & 9b does not require additional on- street parking. Duke Street East provides sufficient space to be upgraded to Access Street B/Neighbourhood Connector B standard, which would provide additional on-street parking and additional bus embayment areas. COMPLIANT – FUTURE MODIFICATIONS NECESSARY
3.5.4 Apart from accessibility by road, school sites should also provide a strong local focus for pedestrian and cycleway systems in the neighbourhood. Preferably these systems should lead as directly, conveniently and safely as possible to the school. Where there is a need to cross significant distributor roads, careful consideration should be given to the nature of the crossing, whether it be by grade separation, controlled lights, intersection separation, manned crossing or other acceptable alternatives.	Stage 9a &9b contains pedestrian and cycleway access to the central spine (Gordon Street) which has dual path access to Duke Street (both road verges have paths). Minor upgrades to the Gordon Street/Duke Street East corner would provide formal dual path access on Duke Street East (current path not provided to extent of driveway exit/entry to intersection of Gordon Street). The proposed development would address Duke Street East and strengthen the use of existing connections. As an established school site, St Josephs Secondary School is located within an area of strong established pedestrian linkages. COMPLIANT – FUTURE MODIFICATIONS NECESSARY

## 3.6: Relationship To Nearby Land Uses

3.6.1 Common boundaries of school sites with	St Joseph's Secondary Campus and ancillary
residential uses should be avoided whenever	facilities are bound by land zoned Commercial
possible. There are a number of activities	(Gordon Street & Wellington Street East),
conducted on school sites which can adversely	Mixed Use (North-East of Site) and Residential
affect the amenity of residential properties,	R40 (Duke Street from Gordon Street to Grey
· · · ·	Street). Stage 9a & 9b proposes development



to a school site. This is a growing problem with the trend towards increased community use of school facilities after hours. To avoid potential conflict with residential properties it is therefore preferable that school sites be surrounded by a combination of roads and amenities generally, including public open space and other compatible community, cultural recreation and sporting facilities.	on the Duke Street East interface which provides a 20m buffer (road reserve) and a general residential setback of 9-10m~. The buffer of 28-30m~from existing dwellings to the proposed development is considered appropriate. To ensure a well-co-ordinated streetscape, it is recommended that Stage 9a & 9b contain stepped retaining to Gordon Street offering a landscaping space adjacent to the oval, and where the proposed classrooms and boundary wall is located, to contain advanced vegetation (hedging or similar) to break up the visual effect of the boundary wall.
	COMPLIES – CONDITIONAL REQUIREMENT RECOMMENDED

## Shire of Northam Local Planning Scheme No.6

<ul> <li>2.3 USE AND DEVELOPMENT OF LOCAL RESERVES</li> <li>2.31 - A person must not – <ul> <li>a) - use a Local Reserve; or</li> <li>b) - commence or carry out development on a Local Reserve, without first having obtained development approval under Part 7 of the deemed provisions.</li> </ul> </li> <li>2.3.2 - In determining an application for development approval the local government is to have due regard to – <ul> <li>a) - the matters set out in clause 67 of the deemed provisions.</li> <li>b) - the ultimate purpose intended for the Reserve.</li> </ul> </li> </ul>	2.3.1 & 2.3.2 – The location of proposed development Stage 9a & 9b are on Local Scheme Reserve land zoned 'Public Purpose – Church'. St Joseph's Secondary School is a Private School and is linked to the applicable Reserve purpose. A development application has been submitted to which development approval is sought. COMPLIES
<ul> <li>4.5 SITE AND DEVELOPMENT STANDARDS AND REQUIREMENTS</li> <li>4.5.1 - Table 2 sets out the site and development requirements for each of the zones which may be varied and/or supplemented by the local government at its discretion to suit any specific requirements.</li> <li>4.5.2 - The local government in determining applications for any development may require such development to comply generally with the</li> </ul>	4.5.1 & 4.5.2 No setback is provided for land zoned 'Public Purpose'. The proposed development is considered appropriate subject to modification to provide a landscaping buffer to the proposed oval (via stepped retaining) and the setback of the classrooms and solid boundary wall of 1.2m with the installation of vegetation screening in this location assists in reducing visual impact.



standards required for the relevant zone as stipulated in Table 2 to ensure that the scale, nature, design, general appearance and impact of any proposed use/s is compatible with the objectives of the zone in which the development is proposed and the general purposes and aims of the Scheme. 4.6 VARIATIONS TO SITE AND DEVELOPMENT ST 4.6.1 - Except for development in respect of which the Residential Design Codes apply, if a development is the subject of an application for development approval and does not comply with a standard or requirement prescribed under the Scheme, the local government may, despite the non-compliance, approve the application unconditionally or subject to such conditions as the local government thinks fit. 4.6.2 - In considering an application for development approval under this clause, where, in the opinion of the local government, the variation is likely to affect any owners or occupiers in the general locality or adjoining the site which is the subject of consideration for the variation, the local government is to – a) - consult the affected parties by following one or more of the provisions for advertising uses under clause 64 of the deemed provisions; and b) - have regard to any expressed views prior to making its determination to grant the	COMPLIES – CONDITIONAL REQUIREMENT RECOMMENDED ANDARDS AND REQUIREMENTS 4.6.1 – The development application shall be subject of conditions, being a Local Reserve to which standards or requirements for matters such as setbacks do not generally apply. 4.6.2 – Advertised in accordance with the Planning And Development Act (Local Planning Scheme) Regulations 2015 and Local Planning Policy No.20. The Summary Of Submissions are provided as an attachment to Council's Report with the Assessing Officer's comments in relation to the proposal.
variation.	
4.11 RETAINING WALLS	
property shall alter the contours of the natural surface by more than 0.5 metres without the prior development approval of the local government and the local government in granting such development approval is satisfied that the proposal will not adversely impact on the amenity of surrounding land and developments, occupants or the streetscape.	4.11.1 – Retaining and fill of the property is required in accordance with the fall in elevation towards Wellington Street from Duke Street East. The oval presents the visually significant aspect of retaining visible from the streetscape, and it is recommended as a condition of approval that stepped retaining be utilised incorporating a 1.5m vegetation buffer to be located outside of the proposed 1.8m link mesh fence where the retaining is significant. This is considered appropriate to soften the interface between the retaining wall height and fill required.
4.11.2 - In granting development approval for a retaining wall or the filling of property the local government may impose such conditions as it thinks appropriate to address matters including (but not limited to) –	4.11.2 – As per the abovementioned comments, it is recommended that the shape (c), location (e), height (f) and use of retained land (g) be as follows where the proposed oval is located:



<ul> <li>a) the engineering design;</li> <li>b) materials;</li> <li>c) shape;</li> <li>d) colours;</li> <li>e) location;</li> <li>f) height; and</li> <li>g) use of land retained.</li> </ul> 4.1.2 – LANDSCAPING	c, e: that split level retaining be provided to the proposed oval/property boundary interface, incorporating a vegetation buffer between the wall retained for the oval and the retaining wall which initiates at the property boundary interface. f, g: the height of the retaining in the public interface is the greatest at the intersecting point of Gordon Street and the midline of the property boundary on Gordon Street. While internal retaining adjacent to existing campus buildings is above 500mm, these aspects do not pose a detrimental impact to amenity, and are visually obstructed from the streetscape by the proposed classrooms. COMPLIES – CONDITIONAL REQUIREMENT RECOMMENDED
4.12.1 - The local government may require an application for development approval to be accompanied by landscaping plans. Prior to the occupation of premises for the purposes of the development approval, landscaping is to be planted and is thereafter to be maintained to the satisfaction of the local government in accordance with the landscaping plan approved by the local government.	4.12.1 – It is recommended as a Condition that a landscaping plan is provided and implemented for screening vegetation to be installed at the oval interface and between the property boundary and classroom perimeter wall.
4.12.3 - With the exception of areas around which authorised screen walls have been erected, landscaping shall be planted and maintained by the owners, to the satisfaction of the local government, on all portions of lots that are not covered by approved buildings, storage areas, access ways or parking spaces. 4.13 – CAR PARKING	4.12.3 - A supplementary condition shall be implemented requiring the ongoing maintenance of vegetation for screening purposes.
<ul> <li>4.13 - CAR PARKING</li> <li>4.13.1 - A person shall not develop or use any land or erect, use or adapt any building unless a suitable number of car parking spaces are provided on site and in accordance with the car parking requirements for particular developments and land uses as listed in 'Table 3: Car Parking Guidelines' or as varied by the provisions of this Scheme.</li> <li>4.13.2 - The dimensions of parking spaces required under the provisions of the Scheme, shall be as per the Australian Standards.</li> </ul>	4.13.1 & 4.13.2– The applicable parking bay requirements for the proposal must be assessed as 'Use Not Listed', as parking provisions are not otherwise provided for the purpose of an educational establishment. Current student numbers are 254 students and 24 staff including administration. Stage 9a & 9b advises an additional 46 student placements would be available and an additional 2 staff would be required for 300 students and 26 staff in total. The School utilises the parking facilities of the Church Car Park (On-Site) which presently has 95 bays and two Church universal access bays (97 Total). The proposal seeks to vary the driveway



	alignment from Duke Street East, which will result in the loss of three parking spaces from 95 to 92 bays and 2 universal access bays (92 bays, 2 universal access bays for 94 Total). Universal access parking is now proposed directly adjacent to the proposed ramp in Stage 9a & 9b, and therefore it is recommended that the 2 bay parking area adjacent to the gas tanks be modified to provide 1 universal access bay with level pathway to the ramp (4.13.6). This would modify parking to 91 bays and 3 universal access bays, 2 being associated with the Church and 1 directly accessible by means of universal access to St Joseph's Secondary School.
	It is noted that when taking into account staffing numbers, that on the proposed parking variation 71% of bays would be available (65 bays). Where student numbers are taken into account at a ratio of 1bay for every 10 students, 30 additional bays would be occupied. If assessed as per the ratio of 1bay for every 5 students, 60 additional bays would be occupied This would equate to the use respective to staff numbers and the ratio on student numbers as 38% of parking remaining available (35 bays remaining) or on the higher ratio as 5.4% remaining available (5 bays).
	Based on the assessment of available on-site bays, the provided parking is considered appropriate for the proposed development subject to modifications for disabled access. As on-street parking is presently available, it is noted that the development application for Stage 9a & 9b does not trigger the requirement for additional on-site or street parking spaces.
4.13.3 - For open car parking facilities with 20 or more parking spaces, a minimum area equivalent to one parking space shall be provided in suitable locations for every 20 parking spaces for garden and planting of native plants and trees to provide visual relief and, so long as these garden and planting areas are maintained in good order, those areas provided for this purpose shall be included in calculations as landscaping and not as car parking.	4.13.3 – It is noted that the car-park grounds already provide the required 1 in 20 bays of landscaping, with sufficient space already incorporated into the overall car park area for the purposes of landscaping.
4.13.5 - Where an applicant for development approval can demonstrate that other off-street	4.13.5 – There is the applicable amount of parking available on-site, and based on the land



parking facilities are available to be shared with other land uses operating at different times, the local government may approve a development with less than the required number of on-site car bays provided. a) the local government is satisfied that no conflict will occur in the operation of land uses for which the joint use of parking facilities is proposed; and b) landowners who request sharing of parking facilities enter into a legal agreement to the local government's satisfaction for reciprocal access to parking facilities.	use it is expected that peak and non-peak periods of demand shall exist and may occupy on-street areas where permitted (pick-up/drop- off times).
4.13.6 - Where the owner can demonstrate to the satisfaction of the local government that there is not the demand for the number of parking spaces specified in the 'Table 3: Car Parking Guidelines', landscaping may be provided in lieu of car parking spaces not constructed and the landscaping shall be included in calculations as car parking but not as landscaping, provided that the local government may from time to time require that additional parking spaces be provided by the owner.	<ul> <li>4.13.6 – This is not listed as a use in Table 3 (Parking). See other relevant parking assessment criteria.</li> <li>NOT APPLICABLE</li> </ul>
<ul> <li>4.13.8 When considering an application to commence development the local government shall have regard to, and may impose conditions in respect of –</li> <li>a) the location and design of the required car parking spaces;</li> <li>b) natural planting;</li> <li>c) pedestrian spaces on the lot; and</li> <li>d) any other matter deemed relevant.</li> </ul>	<ul> <li>4.13.8 – The applicant has now provided amended plans for universal access bay parking directly adjacent to the proposed ramp in Stage 9a &amp; 9b, and therefore it is recommended that the 2 bay parking area adjacent to the gas tanks be modified to provide 1 universal access bay with level pathway to the ramp. This would modify parking to 91 bays and 3 universal access bay, 2 being associated with the Church and 1 directly accessible by means of universal access to St Joseph's Secondary School.</li> <li>The purpose of this variation is considered appropriate to provide safe egress and access for persons who may require a wheelchair who would be of decreased visibility in a seated position within a carpark, thereby creating an undue risk to a person's safety.</li> </ul>
<ul> <li>4.13.9 - In determining the requirements of subclause 4.13.8, the local government may consider matters including –</li> <li>a) the proportion of car spaces to be roofed or covered;</li> <li>b) the proportion of car spaces to be below natural ground level;</li> </ul>	4.13.9 – Access for an additional universal access bay is to be a Condition of development approval as per 4.13.8.



c) the means of access to each car space and the adequacy of any vehicular manoeuvring area; d) the location of the car spaces on the site and their effect on the amenity of adjoining development, including the potential effect if those spaces should later be roofed or covered; e) the extent to which car spaces are located within required building setback areas; f) the locations of proposed public footpaths, vehicular crossings, or private footpaths within the lot, and the effect on both pedestrians and vehicular traffic movement and safety; and g) the suitability and adequacy of elevated structural deck for development and service as a proportion of the required area for natural planting and pedestrian space. 4.14 – TRAFFIC ENTRANCES 4.14.1 - The local government may refuse to permit more than one vehicle entrance or exit to or from any lot, may require separate entrances and exits, or may require that entrances and exits be placed in positions nominated by it, if it considers such provision	4.14 – The proposal seeks to modify the internal access road to Duke Street East and the remove and replace the existing crossover on Duke Street East further to the North of. A Condition is required that the crossover is constructed in accordance with the advice of the Shire of Northam Engineering Services Department.
necessary to avoid or to reduce traffic hazards.	
<ul> <li>4.15 - VISUAL TRUNCATIONS - CORNER LOTS AND VEHICLE ACCESS WAYS</li> <li>4.15.1 - Except with the approval of the local government, no building, wall, fence or other form of visual obstruction greater than 0.75 metres in height, measured from the natural ground level at the boundary, shall be constructed or placed on a lot within a 3 metre by 3 metre truncation of a street corner or within a 1.5 metre by 1.5 metre truncation of a vehicular access way.</li> </ul>	4.15.1 – An electronic gate is proposed on the internal parking access area as well as positioned in direct proximity to the pedestrian path on Duke Street East. It is recommended that manual overrides exist in the event of a fault/electrical failure or fire, and that the proposed gate and the fencing is appropriately truncated to minimise risk to pedestrians adjacent to this interface with vehicles.
<ul> <li>4.3.1 AMENITY OF NON-RESIDENTIAL DEVELOPMENT</li> <li>4.31.1 - The amenity of non-residential development shall be determined in the context of each proposed development and site conditions, but shall generally be in accordance with the following: <ul> <li>a) - the form and scale of the development is to be compatible with surrounding land uses;</li> <li>b) - buildings are to have coordinated or complementary materials, colours and styles</li> </ul> </li> </ul>	4.3.1.1 & 4.3.1.2 – The position of the classrooms is appropriate in the context of the newly provided plans, which demonstrate the inclusion of additional screening vegetation. Notwithstanding this provision, it is consider that the boundary wall and classroom wall is appropriate in bulk and scale given surrounding zoning. The vegetation and initial 1.2m set out followed by the 3.7m set out from the boundary, and the overall height profile of the classrooms provides a sloping aspect from the street which assists in blending roofline elements as visible from the street. The recommendation for



and be reflective of the character of the locality;

c) - visual impacts are to be minimised by the use of vegetation screening and tree retention.

4.31.2 - In exercising its direction under this clause, the local government shall have regard to the following when assessing any applications for development approval –

a) - the external appearance of the building and any associated structures and landscaping;

b) - the dimensions and proportions of the building or structure;

c) - the materials used in the construction of the building taking into consideration texture, scale, shape and colour;

d) - the effect of the building or works on nearby properties, and on the occupants of those buildings;

e) - the effect on the landscape and environment generally; and

f) - any other matter which in the opinion of the local government is relevant to the amenity of the locality. provision of vegetation in this location is made in respect to 4.31.1.c and 4.31.2.a & b.

It is noted that with the present setback of 1.2m a setback of between 26m-30m exists to the common built property line of building to the opposite side of Duke Street East from the proposed development. Whilst the residential properties here have a common setback of 9.5m, the standard R-Code setback for these properties is 4m from the front boundary where a front setback can be varied to less than 2m. In addition, the sites North-East of St Joseph's Secondary School are zoned Mixed Use, where again the setback is determined at the discretion of the local government. The provision of 1.2m to the storeroom and 3.7m to the classrooms is considered appropriate in this respect for St Joseph's Secondary School, as well as in respect to Mixed Use & zoned properties along Duke Street East for the element of the proposal being no less than half the setback of R40 properties located adjacent. The R40 zoned properties which are located opposite the school are able to have their maximum street setback reduced by half where compensating open space is provided, and therefore the recommendation of the setback in this location of 1.2m and 3.7m for the classrooms ensures that the neighbourhood is developed in accordance with the zoning allowance of the adjoining properties. The proposed setback provides 1.2m to the storeroom (3degree roof pitch) and 3.7m to the classroom (15degree roof pitch). In addition, the streetscape of Duke Street East contains the Northam Fire Station building (State Heritage Register & Municipal Heritage Inventory) Listed buildings which provide a nil setback on Duke Street East opposite Stage 9a & 9b.

Elements including universal access ramps and internal vegetation surrounding the classrooms and dual purpose courts are constructed in a manner to address the fall in elevation, and are considered appropriate in scale and aspect. 2.4 link mesh fencing is proposed around the oval and existing court area adjacent to the driveway. This is a visually permeable element which provides security and mitigates the bulk/scale of a solid wall.



The proposed oval as per the plans indicates a nil setback on the property boundary and retaining, and it is recommended that in accordance with the provision of vegetation, that stepped retaining be utilised to provide a 1.5m visual landscaping buffer alongside Gordon Street and future vegetation installed on the verge on Duke Street. The stepped retaining is recommended to be constructed to half the gain of the elevation required (eg: 1m elevation gain will include two 50cm stepped retaining walls), thereby providing visual landscaping outside the proposed 2.4m link mesh fencing and reducing the scale and bulk of the proposed retaining wall to the street.

#### Planning And Development (Local Planning Schemes) Regulations 2015 (Sch2, Part 9, Clause 67.)

(a) the aims and provisions of this Scheme and any other local planning scheme operating within the Scheme area;	Shire of Northam Local Planning Scheme No.6 (See Abovementioned Assessment)
(b) the requirements of orderly and proper planning including any proposed local planning scheme or amendment to this Scheme that has been advertised under the Planning and Development (Local Planning Schemes) Regulations 2015 or any other proposed planning instrument that the local government is seriously considering adopting or approving;	Shire of Northam Local Planning Scheme No.6 (See Abovementioned Assessment)
(c) any approved State planning policy;	Nil.
(d) any environmental protection policy approved under the Environmental Protection Act 1986 section 31(d);	Nil.
(e) any policy of the Commission;	Liveable Neighbourhoods Draft 2015 (See Abovementioned Assessment) Development Control Policy 2.4: School Sites (See Abovementioned Assessment)
(f) any policy of the State;	Nil.
(g) any local planning policy for the Scheme area;	Local Planning Policy 18: Heritage Precincts (Gordon Street Residential Heritage Precinct) – (See Abovementioned Assessment)
(h) any structure plan, activity centre plan or local development plan that relates to the development;	Nil.
(i) any report of the review of the local planning scheme that has been published under the	Nil.



Planning and Development (Local Planning Schemes) Regulations 2015;		
(j) in the case of land reserved under this Scheme, the objectives for the reserve and the additional and permitted uses identified in this Scheme for the reserve;	Shire of Northam Local Planning Scheme No.6 (See Abovementioned Assessment)	
(k) the built heritage conservation of any place that is of cultural significance;	The development application for Stage 9a & 9b does not impact upon any heritage fabric directly. It is noted the following State Registered/Municipal Heritage Inventory & Other Listed building are located adjacent or are present on-site:	
	On-Site:	
	<ul> <li>ST JOSEPHS CONVENT (OTHER LISTING) Place No.01888</li> <li>ST JOSEPHS CATHOLIC CHURCH, HALL &amp; PRESBYTERY (MHI &amp; CATHOLIC CHURCH INVENTORY) Place No.01897</li> </ul>	
	Adjacent Properties:	
	<ul> <li>NORTHAM FIRE STATION NO 2 &amp; QUARTERS (FMR) (STATE REGISTER &amp; MHI) Place No.01852</li> <li>ST PAUL'S PRESBYTERIAN CHURCH (FMR) (MHI) Place No.01854</li> <li>OLD MASONIC HALL (MHI) Place No.10890</li> <li>NORTHAM TOWN HALL/LESSER HALL (STATE REGISTER &amp; MHI) Place No.01877</li> </ul>	
	Assessment of Heritage is undertaken through Local Planning Policy 18 (See Abovementioned Assessment).	
(I) the effect of the proposal on the cultural heritage significance of the area in which the development is located;	Assessment of heritage is undertaken through Local Planning Policy 18 (See Abovementioned Assessment).	
(m) the compatibility of the development with its setting including the relationship of the development to development on adjoining land or on other land in the locality including, but not limited to, the likely effect of the height, bulk, scale, orientation and appearance of the development;	The location of proposed Stage 9a & 9b is in direct proximity to St Joseph's Secondary School, and is by means an extension to the classroom area of the existing premises. The pitched roof of the classroom block provides an element of architectural relief visible from the streetscape (sloped roofline aspect). The proposed setback provides 1.2m to the storeroom (3degree roof pitch) and 3.7m to the classroom (15degree roof pitch) which is compliant with the surrounding R-Code setbacks and development standards.	



(n) the amenity of the locality including the	Vegetation removal is occurring as a component
following —	of on-site works proposed and the relocation of
(i) environmental impacts of the development;	the oval to the Gordon Street/Duke Street East
(ii) the character of the locality;	is an element of impact to existing vegetation
(iii) social impacts of the development;	which is visible from the street. It is
	recommended that vegetation be provided
	surrounding this interface in the form of
	retaining wall, and stepped retaining as
	proposed in this location be provided.
	Where the electroom is proposed vegetation is
	Where the classroom is proposed, vegetation is recommended to be provided within the 1.2m
	setback to assist in reducing the visual scale and
	bulk of the solid wall panels.
	buik of the solid wai parters.
	As a condition of the development, it should be
	recommended where any external lighting is
	proposed, that recessed down lighting or
	capping of lighting be utilised to ensure that light
	is directed to ground level.
	It is noted that impacts related to traffic have
	been raised, and it is recommended that the
	street be maintained or upgraded to provide a
	Neighbourhood Connector B Standard or Access
	Street B Standard as per the Liveable
	Neighbourhoods Design Guidelines (Draft 2015). This will assist in formalising the bus embayment
	area, and in addition, help to formalise the
	requirement to introduce school zone speed
	reduction (School Zone LED Signage) to mitigate
	safety concerns. On street parking in the form of
	pick up and drop off is recommended to be
	limited within linemarked areas on the street, to
	assist in the movement network of the street
	and reduce banking of buses on Gordon Street.
(o) the likely effect of the development on the	
natural environment or water resources and	
any means that are proposed to protect or to	Not Applicable.
mitigate impacts on the natural environment or	
the water resource; (p) whether adequate provision has been made	The development application for Stage 9a & 9b
for the landscaping of the land to which the	provides elements of landscaping, however
application relates and whether any trees or	consideration is required to be given to the
other vegetation on the land should be	impact of amenity of the proposed areas of
preserved;	retaining and boundary walls, and the
	vegetation proposed.
	While the Scheme does not provide the
	authority to direct specific plantings, it is



	may represent potential hazard to persons/property in the event of established vegetation dropping limbs. The officer considers the proposed removal of existing vegetation at the proposed oval site, together with proposed retaining walls and fencing, necessitates the provision of 1.5m vegetation along the property boundary of Gordon Street the form of stepped retaining.
	Vegetation alongside the proposed oval will provide enhanced amenity for those directly abutting the oval development (Heritage Listed Properties) and offset the loss of mature trees.
(q) the suitability of the land for the development taking into account the possible risk of flooding, tidal inundation, subsidence, landslip, bush fire, soil erosion, land degradation or any other risk;	Not Applicable. Relevant considerations are made by Engineering and Building Departments such as footings, wind classification, retaining and earthquake hazard in construction requirements (No Planning Related Concerns).
(r) the suitability of the land for the development taking into account the possible risk to human health or safety;	Not Applicable. Use is not a hazardous land use.
<ul> <li>(s) the adequacy of —</li> <li>(i) the proposed means of access to and egress from the site; and</li> <li>(ii) arrangements for the loading, unloading, manoeuvring and parking of vehicles;</li> </ul>	Shire of Northam Local Planning Scheme No.6 (See Abovementioned Assessment)
(t) the amount of traffic likely to be generated by the development, particularly in relation to the capacity of the road system in the locality and the probable effect on traffic flow and safety;	Shire of Northam Local Planning Scheme No.6 (See Abovementioned Assessment)
<ul> <li>(u) the availability and adequacy for the development of the following —</li> <li>(i) public transport services;</li> <li>(ii) public utility services;</li> <li>(iii) storage, management and collection of waste;</li> <li>(iv) access for pedestrians and cyclists (including end of trip storage, toilet and shower facilities);</li> <li>(v) access by older people and people with disability;</li> </ul>	Shire of Northam Local Planning Scheme No.6 (See Abovementioned Assessment)
(v) the potential loss of any community service or benefit resulting from the development other than potential loss that may result from economic competition between new and existing businesses;	Not Applicable.



(w) the history of the site where the development is to be located;	Not Applicable. Development areas do not contain any sites on the Aboriginal Heritage Register of the State Heritage Register.
(x) the impact of the development on the community as a whole notwithstanding the impact of the development on particular individuals;	Shire of Northam Local Planning Scheme No.6 (See Abovementioned Assessment)
(y) any submissions received on the application;	See Attachment: Summary Of Submissions.
(za) the comments or submissions received from any authority consulted under clause 66;	Not Applicable.
(zb) any other planning consideration the local government considers appropriate.	Assessment conducted against components of Liveable Neighbourhoods & Development Control Policy 2.4 (School Sites). The assessment against these guidelines and policies has been conducted in accordance with those elements specifically related to constructed or established schools.

## Local Planning Policy 18 – Heritage Precincts (Note: Located Adjacent To Gordon Street Residential Heritage Precinct – Not In LPP18 Heritage Precinct)

<ul> <li>2. CONSERVATION PRINCIPLES:</li> <li>The following principles should be applied to all works affecting the street facades of contributory buildings:</li> <li>f) - New building fabric should be discernable at close inspection, and should not obscure an understanding of the original scale and design of the place.</li> </ul>	2.f - The proposed structure will be clearly recognised, and the use of vegetation and stepped retaining as a screening element will assist in reducing the visual impact on State Register or Municipal Heritage Inventory (MHI) listed properties.
3. KEY FEATURES / ELEMENTS OF THE GORDON STREET RESIDENTIAL HERITAGE PRECINCT 3.2 KEY NEGATIVE ELEMENTS AND CHARACTERISTICS The following elements do not necessarily reflect poor design, but are not sympathetic to the traditional character of the streetscape (as	3.2.b – It is recommended that street plantings are not eucalyptus.
defined by the pre-1940 development): b - More recent street plantings of eucalypts and callistemon;	
5. DEVELOPMENT GUIDELINES 5.4 NEW DEVELOPMENT b) - New buildings and additions to non- contributory places should not adversely	5.4.b – The visual aspect of significance in relation to the proposal is the classrooms, to which provide architectural relief to the street by means of a sloping roofline from the street. This thereby limits the impact to the Northam



impact on public views to any near-by contributory building(s).	addition, the heritage structures located on-site are similarly respected by providing commonly utilised architectural elements such as verandah roofs, sloping rooflines and materials matching common eras of nearby development. The proposed classrooms are in-keeping with recent extensions to the North East of the site (Computer Block/Home Economics Area).
5.4.2 ORIENTATION AND SETBACKS	5.4.2.a – The roofline of the proposed classroom
a) Where visible from the street, the	block is in-keeping with the traditional orientation of nearby Northam Theatre &
<ul> <li>a) Where visible from the street, the orientation of new buildings (or prominent additions to non-contributory places) must match the traditional orientation of nearby contributory buildings.</li> <li>b) If intersecting streets are both included in a Residential Heritage Precinct, any new development or major additions on a corner block shall respect the traditional pattern of development and streetscape character of both frontages (acknowledging the traditional development of a primary and secondary façade).</li> <li>c) New buildings should be constructed with</li> </ul>	Northam Fire Shed & Quarters as seen from the streetscape. 5.4.2.b & c – The development of the oval is in closest proximity to contributory buildings, and the location of the proposed classrooms is distal to this location. As the contributory or heritage listed buildings contain setbacks which vary between nil setback, 3m, 8.5m and 9m, the provision of vegetation surrounding the oval
setbacks from the front boundaries similar to the typical setbacks of nearby contributory	Street Heritage Precinct) consisting of buildings and structures where proposed for Stage 9a &
buildings.	9b is appropriate in respect to this clause.
5.5 BOUNDARY FENCES	5.5.a – The proposed fencing surrounding the oval will be varied in height to 2.4m, however
The treatment of the front boundary and of the	the material is consistent with the current
return boundaries (back to the front walls of the house) makes a major impact on the	material used (link mesh fencing). 5.5.b – No consistent fencing style is used at the
streetscape character of a Residential Heritage Precinct.	
<ul> <li>a) Fencing is required where this has been a traditional development characteristic of the streetscape.</li> <li>b) All new fences shall be designed to complement the style of the existing building and the traditional streetscape character. Fences in traditional styles (appropriate to the age, style and scale of the building) are preferred for contributory buildings. Modern fence styles of a simple design are preferred for non-contributory buildings.</li> <li>c) New fences should be designed to retain clear public views to the front of each house and open streetscape views.</li> </ul>	Gordon Street and Duke Street East is clear. 5.5.d & $g$ – This element is not regarded in respect to this application, where the development proposed is not located within the Heritage Precinct and provides no solid wall above the retaining in respect to the oval.



d) Boundary walls or fences that are located	
forward of the building line shall be no more	
than 1.2 metres high.	
g) High masonry walls and high solid panels are	
not permitted along the front and return	
boundaries in a Residential Heritage Precinct.	



	Attachment 5		
	Proposed Education	Planning and Development Shire of Northam Local Planning onal Establishment (4 Classrooms + Oval) Schedule of Submissi	Scheme No. 6 – 77 Wellington Street Northam (P18057)
Number	Summary of Submissions	Applicant(s)' / Proponent(s)' Responses	Assessing Officer's Response
1 - Duke Street Landowner Name & Address Provided Received: 15/08/2018	Objection           1. Proposed design is not in keeping with the objectives of the heritage buildings located on Duke Street opposite the school site between Gordon and Grey Street.	The design is in keeping with the existing buildings on the campus. Some of these are older than the existing buildings on Duke St.	1. Noted.
	<ol> <li>The proposed buildings will block sunlight in the late afternoon and cause overshadowing across a great proportion of that section of Duke Street.</li> </ol>	The shading does not affect the properties on the opposite side of Duke Street	2. Noted. The setback of the building is appropriate and considers the nearby Residential zoning which permits a setback of 4m which may be reduced by half where space can be offset within side setbacks. While the proposal is not zoned Residential, it is considered to be in accordance with the general development standards within the locality, and that it adjoins land in the Mixed Use and Commercial zones where nil (0.0m) setback distances can also be considered and that the development can consider a nil setback. Where overshadowing would be assessable under the Residential Design Codes (if the School land were zoned as such), it complies with the overshadowing provisions of State Planning Policy 3.1 – Residential Design Codes of Western Australia (not assessable element for proposal but examined on behalf of objection raised). The building height is consistent with the Shire of Northam Local Planning Scheme No.6 limits, and building heights up to 9m are allowable on adjoining Residential lots and the site itself. The site contains an elevation fall across the property and the existing building are located on a separate elevation as a result. The classrooms address the street elevation of Duke Street East which is appropriate.
	<ol> <li>Devaluation of property due to increase in traffic volumes and increased student numbers.</li> </ol>	No extra traffic is expected as busses currently drop off & pick up from Duke Street. Vehicle drop -off & pick up will occur as it presently does in the church carpark where it can be supervised/controlled by teachers. The school has existed for some time and people either chose to live near schools or not. The status will not change as it remains a school.	3. Noted. Property values are not a valid planning consideration. Duke Street East is 10m in width with a formal road reserve width of 20m which is sufficient width to support upgrades to an Access Street B or Neighbourhood Connector B Standard (Partial or Full Upgrade) if required in the future.
	<ol> <li>Erecting the buildings at the corner of Duke and Gordon Street would be a better outcome.</li> </ol>	This is not possible. This land is not owned the school.	4. Noted.



	<ol> <li>The need for traffic- calming devices on Duke Street is imperative.</li> </ol>	This is a matter for the Shire. The school supports a 40km school zone in Duke St.	5. Noted. The Shire is requesting Main Roads Western Australia consider the introduction of a School Zone on Duke Street East, and all relevant signage applicable to school zones (LED Speed Signage).
	<ol> <li>Noise, dust and traffic during the construction- phase of the proposed development may cause health and safety issues for those who live nearby.</li> </ol>	Construction is a necessary part of the development of the school and as any owner it has that right. These issues are related to all construction not just this project.	6. Noted. On-site works are required to comply with State Occupational Health and Safety Legislation and requirements of Building Codes and Acts.
2 - Duke Street Landowner Name & Address Provided Received: 30/08/2018	Objection 1. 1.2m setback of proposed classroom building is insufficient to maintain residential amenity of Duke Street.	The proposed setback represents only 8.8% of the length of the school property facing Duke Street. The school was conscious of minimizing the scale of the buildings along the streetscape, hence the brief permitted only single level buildings because they needed to be at the level of the footpath. Because existing ground conditions are Class M - moderately reactive clay soils it is prudent to add clean sand fill on top to enable footings to be built within the clean sand fill in preference to the clay to minimise the risks of cracking. As a result of this which enabled us to relate to the footpath level it produces a potential issue of overshadowing the existing buildings on the lower level, which also resulted in the need to reduce the street setback, so we could keep the buildings away from the retaining wall so as not to further overwhelm the outlook from the existing buildings. Even though it meant reducing the open space around buildings. Further to the above, the street setback was determined by trying to create a balance between the setback and the outlook from the existing Language laboratory at the lower level given the oppressive nature of a 3-meter-high limestone wall with a further 1.2 m high limestone wall at the upper level. Hence the curved wall to reduce the visual severity of the retaining wall. In addition, for safety reasons we added a landscape strip along the upper level and a wider path to mitigate the risk aspects of the 3-meter drop. Also, the structural engineer didn't want the Classroom block building adding a surcharge on the retaining wall, so he indicated we could only move the building 500 mm away from the setback line keeping footings at the same level. The school are strongly against moving	7. Noted. As per Officer Response 2.





			the building any closer to the retaining wall due to their safety concerns.	
	2.	Consideration should be given to altering the proposed design to avoid parking issues on Duke Street when Stage 10 (administrative building) come to pass in 2021 – 2022.	Currently parents use the church carpark to enter the school. It is expected that there will be no change. Parents will have ample parking in the church carpark and enter via a designated entry as they always have. They will walk directly from the carpark to the administration foyer. This would be considerable shorter that walking along Duke St to access it given that the Foyer is intended to be in the western corner of the future Administration building. This is at the school end on the building facing the hardcourt.	8. Noted. The applicant has provided upgraded means of access and egress from the existing carpark as per the provided plans via both staircase access and via proposed ramp access. Duke Street East is 10m in width with a formal road reserve width of 20m which is sufficient width to support upgrades to an Access Street B or Neighbourhood Connector B Standard (Partial or Full Upgrade) if required in the future.
3 - Duke Street Landowner Name & Address Provided Received: 30/08/2018	<u>Obje</u> 1.	ection Construction of the classrooms in the proposed location will impede the view of the horizon and of Mount Ommaney as viewed from the front of the submitter's residence on Duke Street.	Unfortunately, owners do not own the right to views.	9. Noted. Not a valid planning consideration. Persons cannot take ownership of views and the proposal does not affect overshadowing principles on the Duke Street properties.
	2.	The front façade of the proposed classroom building is not in keeping with the existing streetscape and character of the older style houses on Duke Street.	The classroom is not a residential building, it is a Class 9b (Public building) The church building opposite is taller, and we believe the classroom block will be less imposing particularly as we propose providing landscape screening along the landscape strip on the Duke Street verge along the boundary including two trees to match the existing along the same verge strip. In addition to this there will be a 1.2-meter-wide landscape strip along the face of the classroom wall.	10. Noted. As per Officer Response 2. The applicant proposes vegetation which introduces visual screening which limits the impact upon the streetscape. The proposal addresses the streetscape and the street elevation.
	3.	The bulk and scale of the proposed classroom building so close to the Duke Street boundary (1.23m setback) will create an imposing view in the streetscape.	We don't believe so and have provided a fly through 3d of the streetscape which will hopefully assist in imagining the impact on the streetscape.	11. Noted. As per Officer Response 2 & 10.
	4.	The additional lighting in the street will cause a nuisance.	There will only be security lighting used around the classroom block as required. IE no flood lighting, hence we don't believe will be a nuisance.	12. Noted. A condition shall be applied to ensure that lighting is appropriately baffled to provide directed illumination.
	5.	The rendered images submitted as part of the application show no landscaping on the Duke Street side that would soften the visual impact of building. Suggests that proximity of the	We agree and have taken that on board and we propose providing landscape screening along the landscape strip on the Duke Street verge with Shire approval. This extends along the face of the classroom block. It will include two trees to match the existing ones along the same verge strip, along with shrubs & groundcovers. In addition to this there will	13. Noted. As per Officer Response 10.





		proposed classroom building to the road would not make landscaping possible.	be a 1.2-meter-wide landscape strip along the face of the classroom wall within the school boundary. See the fly through.	
	6.	The proximity of the proposed classroom building to the road will increase the risk of damage and vandalism, and result in anti-social behaviour. This, in turn, may increase the risk of the submitter's house being targeted by offenders.	We believe that the security lighting and the fact that it is closer to the road will heighten the security aspect as it is very visible.	14. Noted. The vegetation planting is consistent with the Western Australiar Planning Commission 'Designing Out Crime Planning Guidelines' in creating greer screening to reduce the potential for graffiti occurring along with appropriate security lighting.
	7.	The level of the proposed classroom building is inappropriate and should be lowered to lessen the visual impact of the classrooms.	The scale of the classroom block is lower than a 2 - storey residence and we have sloped the roof away from the street	15. Noted. The building height is consistent with the Shire of Northam Local Planning Scheme No.6 limits, and building heights up to 9m are allowable on adjoining Residential lots and the site itself. The site contains an elevation fall across the property and the existing building are located on a separate elevation as a result The classrooms address the street elevation of Duke Street East which is appropriate.
	8.	The increase in students and the current use of Duke Street for school bus and parent drop offs and pick-ups will increase the risk of injury.	Any growth in student numbers will occur gradually. Also, the aim of the exercise is to try to retain students in Northam who would otherwise go to boarding schools in Perth of elsewhere. The overall number of families is not expected to increase appreciably.	16. Noted. As per Officer Response 5 and 8.
	9.	The section of Duke Street between Gordon and Grey Streets does not have the capability to provide safe school bus bays.	We don't expect any change to the current bus drop off & pick-up.	17. Noted. Bus Embayment Area already exists and the street is of a sufficient width should upgrades be required.
	10.	Laments the lack of neighbourhood consultation by St Joseph's School before the planning proposal was lodged.	This was acknowledged at the meeting with the neighbours. However, the school did not feel that the four classrooms would ever be an issue. The school also understood that consultation was part of the Shire process.	18. Noted. While recognised a lack of community consultation may have beer conducted by the applicant, they have no statutory requirement under the 'Planning and Development Act 2005' to do so.
4 - Duke Street Landowner Name & Address Provided Received: 27/08/2013 & 30/08/2018	Obje 1.	ction The proposed development will diminish the submitter's view of Mt Ommaney, the skyline and developing weather over the hills due to the construction of the boundary wall and 1.23m setback of the proposed classroom building.	Unfortunately, owners do not own the right to views.	19. Noted. As per Officer Response 9.
	2.	The proposed development is not in keeping with the surrounding built environment.	The development is an addition to a Secondary school or Class 9b (Public building). The school have decided to keep the building as a single storey to minimize the impact on the street.	20. Noted. As per Officer Response 10.





		The design is in keeping with the existing buildings on the campus. Some of these are older than the existing buildings on Duke St.	
3.	The additional lighting in the street will cause a nuisance.	We believe that the security lighting and the fact that it is closer to the road will heighten the security aspect as it is very visible.	21. Noted. As per Officer Response 12.
4.	The proximity of the proposed classroom building to the road will increase the risk of damage and vandalism, and result in anti-social behaviour. This, in turn, may increase the risk of the submitter's house being targeted by offenders.	We believe that the security lighting and the fact that it is closer to the road will heighten the security aspect as it is very visible.	22. Noted. As per Officer Response 14.
5.	The proposed design (walls and buildings) is incompatible with the design and character of buildings located on that part of Duke Street.	The classroom is not a residential building, it is a Class 9b (Public building) The building opposite on Duke St is taller that the classroom block and we believe the classroom block will be less imposing particularly as we propose provide landscape screening along the landscape strip within the Duke Street verge. This would include two trees to match the existing along the same verge strip. In addition to this there will be a 1.2-meter-wide landscape strip along the face of the classroom wall inside the school property. The design is in keeping with the existing buildings on the campus. Some of these are older than the existing buildings on Duke St.	23. Noted. As per Officer Response 2.
6.	The proposed development coupled with the development proposed for future Stage 10 (administrative building) will lead to increased traffic congestion on Duke Street which, in turn, will cause health and safety concerns for residents who live across the road from the school, and block access to their properties.	Any growth in student numbers will occur gradually. Also, the aim of the exercise is to try to retain students in Northam who would otherwise go to boarding schools in Perth of elsewhere. The overall number of families is not expected to increase appreciably. Hence it is not envisaged that traffic flow will change or increase.	24. Noted. As per Officer Response 5 and 8.
7.	• •	This was acknowledged at the meeting with the neighbours. However, the school did not feel that the four classrooms would ever be an issue. The consultation process forms part of the Development Application process. We are in that consultation process and responding to concerns.	25. Noted. As per Officer Response 18.





5 - Gordon Street Landowner Name & Address Provided Received: 31/08/2018	<u>Obje</u> 1.	Ection The residents on the opposite side of the school will suffer the close proximity of the proposed classrooms building which will affect their amenity. Suggests the building needs to be set back at least by 7 - 10 metres such as that which applies to each residence in Duke Street.	The proposed setback represents only 8.8% of the length of the school property facing Duke Street. The school was conscious of minimizing the scale of the buildings along the streetscape, hence the brief permitted only single level buildings because they needed to be at the level of the footpath. Even though it meant reducing the open space around buildings.	26. Noted. As per Officer Response 2 & 10.
	2.	There is the potential for vandalism due to the close proximity of the classrooms to the footpath.	We believe that the security lighting and the fact that it is closer to the road will heighten the security aspect as the facade is very visible from the street. Usually with the buildings further from the boundary there would be a boundary fence & landscape tin he area between the buildings & the fence. This would in fact be a more susceptible situation to vandalism as the vandals would be screened from view from the street.	27. Noted. As per Officer Response 12 & 14.
	3.	Duke Street is too narrow for parking and dangerous for buses and parents dropping off and picking up students each day.	We don't believe the current situation will change appreciably, hence it is not envisaged that traffic flow will change or increase.	28. Noted. As per Officer Response 5 & 8.
	4.	Disappointed by the lack of landscaping on the roadside. More trees and shrubs on the road side would be more attractive.	We agree and have taken that on board and we propose providing landscape screening along the landscape strip on the Duke Street verge with Shire approval. This extends along the face of the classroom block. It will include two trees to match the existing ones along the same verge strip, along with shrubs & groundcovers. In addition to this there will be a 1.2-meter-wide landscape strip along the face of the classroom wall within the school boundary.	29. Noted. As per Officer Response 12.
	5.	The additional lighting in the street will cause a nuisance.	There will only be security lighting used around the classroom block as required. IE no flood lighting, hence we don't believe will be a nuisance.	30. Noted. As per Officer Response 12 & 14.
	6.	Concerns regarding the potential for noise pollution caused by traffic and school siren.	We don't believe the situation will change appreciably and generally sirens are directed internally to the school. There are no external sirens on the Classroom block.	31. Noted.
6 - Duke Street Landowner Name & Address Provided	<u>Obje</u> 1.	Ection The increased traffic on Duke Street and Gordon Street will make it dangerous at school closing time as there is anecdotal evidence that buses already line up in Gordon	Pick-up times represent a 15-minute window of time over the day and would not change appreciably. The buses do line up, but this is due to the short length of the current bus bay. The school is in favour of extending the bus bay should the shire desire to do this.	32. Noted. As per Officer Response 5.





Received: 30/08/2018		Street waiting to turn into Duke Street.		
	2.	The setback of the classroom building less than 1.5m from the footpath will be dangerous especially as there is no verge and just a painted white line for a bus bay. It will adversely affect road users, pedestrians, Day Care children from 75 Duke Street, Northam Primary School students, Men's Shed people, Link Theatre people and home owners.	There is a verge landscape strip in front of the proposed classroom block which will be planted as discussed with the Shire's Planning Department. In addition, as a further screen from the footpath we have added a landscape strip the full length of the wall.	33. Noted. As per Officer Response 2 & 10.
	3.	The wall on the footpath will be an eyesore and too big in scale and not in keeping with the look of Duke Street.	We propose providing landscape screening along the landscape strip on the Duke Street verge with Shire approval. This extends along the face of the classroom block. It will include two trees to match the existing ones along the same verge strip, along with shrubs & groundcovers. In addition to this there will be a 1.2-meter-wide landscape strip along the face of the classroom wall within the school boundary. See the fly-through	34. Noted. As per Officer Response 2 & 10.
	4.	The additional lighting in the street will cause a nuisance.	There will only be security lighting used around the classroom block as required. IE no flood lighting, hence we don't believe will be a nuisance.	35. Noted. As per Officer Response 12 & 14.
7 - Duke Street Landowner Name & Address Provided Received: 27/08/2018	<u>Obje</u> 1.	Action Loss of Amenity; Light & Noise pollution (siren in front of residence); Buses & Traffic impact; No setback; No landscaping; Health & Safety Issues for road users & pedestrians.	The proposal to relocate the oval to the corner of Duke & Gordon St and the addition of buildings in the current oval location will result in less noise in that section of Duke Street. Security lighting only will be incorporated, no floodlights. Bus and traffic impact would remain the same due to same drop off and pick- up off church carpark and same situation with buses.	36. Noted. As per Officer Response 2, 5, 6, 10, 12, 14
	2.	Have no objections to the betterment of the school, however, laments the lack of neighbourhood consultation by St Joseph's School before the planning proposal was lodged.	The consultation process forms part of the Development Application process. We are in that consultation process and responding to concerns.	37. Noted. As per Officer Response 18.
8 - Duke Street Landowner Name & Address Provided	<u>Obje</u> 1.	Action Have, in principle, no opposition to the proposed development. Disappointed however with lack of adequate consultation (and the limited	The consultation process forms part of the Development Application process. We are in that consultation process and responding to concerns.	38. Noted. As per Officer Response 18.



Received: 27/08/2018	information supplied) with landholders affected by the proposal.		
	<ol> <li>Proposed development will affect the submitters' and the other landowners along Duke Street from 69 to corner of Duke and Gordon Streets' amenity and views from their properties.</li> </ol>	Unfortunately, owners do not have the right to views. The set back of the building would not change the views.	39. Noted. As per Officer Response 9.
	<ol> <li>Seeking to have the proposed classroom building setback from the Duke Street boundary so as to reduce the roof sightline from the submitters' (and others') property in order to retain views.</li> </ol>	Unfortunately, owners do not have the right to views. The set back of the building would not change the views.	40. Noted. As per Officer Response 9.
	4. Although the proposed gymnasium forms part of the next stage of development, requests it be relocated towards the western end of the school premises to enable the submitters to retain their amenity, views and property values.	The gymnasium does not form a part of the next stage. There is no current plan for the construction of the Gym. Property values would not be affected because it is not the changing in status from its current Secondary School status (Class 9b – Public Buildings). Unfortunately, the owners do not have the right to views. The western end at the corner of Duke & Gordon Sts. is not school land.	41. Dismissed.
9 - Duke Street Landowner Name & Address Provided Received: 17/08/2018	Objection 1. Noise levels – students near built up area of homes and extra traffic flow.	There should be no increased traffic flow as students' numbers will not significantly increase from the current numbers. Typically, the same number of families. Students are being directed away from the current oval, so noise level should be less for the neighbours directly opposite the current oval.	42. Noted. As per Officer Response 5.
	2. The additional lighting in the street will cause a nuisance.	There will only be security lighting used around the classroom block as required. IE no flood lighting, hence we don't believe will be a nuisance.	43. Noted. As per Officer Response 12.
	<ol> <li>Height of proposed buildings causing shade and shadows.</li> </ol>	There will be no overshadowing of properties on the opposite side of the street.	44. Noted. As per Officer Response 2.
10 - Duke Street Landowner Name & Address Provided	Objection1.Cars regularly park on the verge in front of the submitter's property during drop off and pick-up times, and submits Duke Street	Drop-off times are staggered and less of a problem. Pick-up times represent a 15-minute window of time over the day and would not change appreciably.	45. Noted. As per Officer Response 5 & 8.



Received: 22/08/2018		becomes a bottleneck of vehicles during drop off and pick-up times, resulting in traffic issues.		
	2.	Questions as to why the proposed development is not being built on the vacant land on the corner of Gordon and Duke Street. Also questions as to why a good oval area is to be moved to a busy corner.	The school does not own this land.	46. Dismissed.

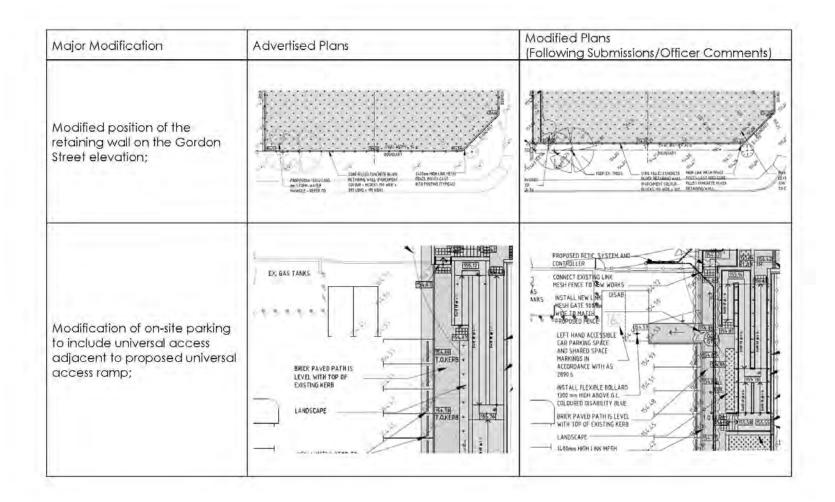




Major Modification	Advertised Plans	Modified Plans (Following Submissions/Officer Comments)	
Proposed landscaping betweer the property boundary and the		Sever GRADE Sever GRADE NEW FILE DOST TO EXITING FENCE DEP & PLANTER WALL SETBACK 20mm NOM FROM BOUNDARY 3700/NOM Second	
I.2m setback;		LANDSCAPE	
	156550         15665         TOP OF THE           156550         15665         15665           156500         15665         15665	See 35         Control           Big #         Contro           Big #	











Major Modification	Advertised Plans	Modified Plans (Following Submissions/Officer Comments)
Modified end-point of ramp and stair layout;		

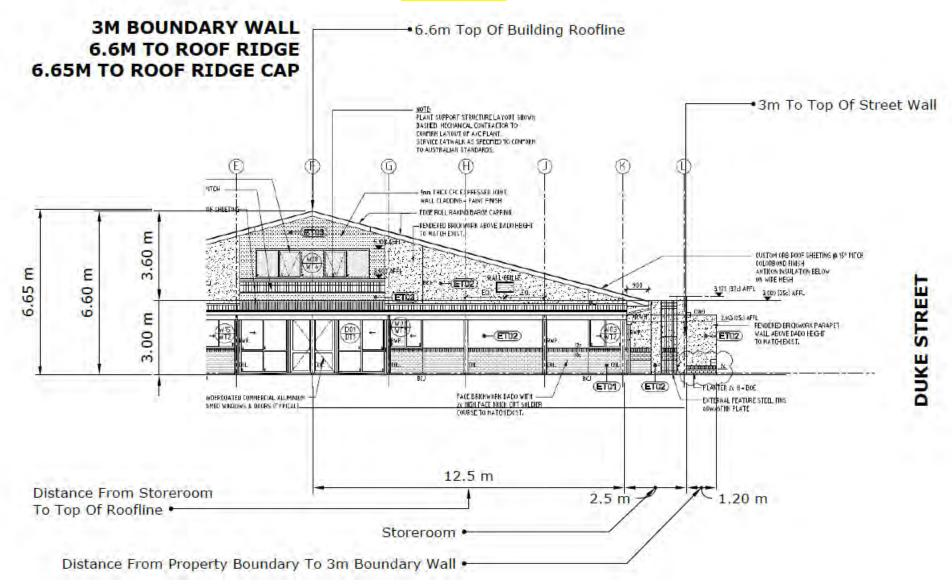




Major Modification	Advertised Plans	Modified Plans (Following Submissions/Officer Comments)
Modified car park landscaped area;	Image: State in the state i	

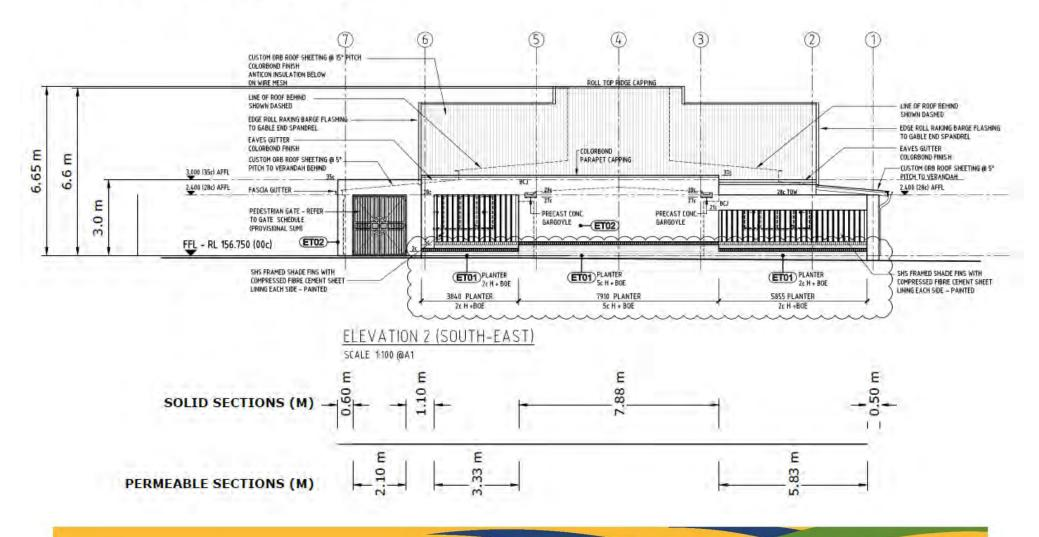








# 3M BOUNDARY WALL 6.6M TO ROOF RIDGE 6.65M TO ROOF RIDGE CAP





Address:	N/A
Owner:	N/A
Applicant:	Coles Supernarkets Australia Pty Ltd
File Reference:	1.3.14.1
Reporting Officer:	Chadd Hunt
	Executive Manager Development Services
Responsible Officer:	Chadd Hunt
	Executive Manager Development Services
Officer Declaration of	Nil
Interest:	
Voting Requirement:	Simple Majority
Press release to be	Yes if approved.
issued:	

## 12.3.5 Retail Trading Hours on New Year's Day

### BRIEF

For Council to consider applying to Consumer Protection to extend the trading hours for general retail shops on New Year's Day.

Council resolved at its meeting held on 19<sup>th</sup> September 2018 the following: That Council advertise its intention to apply to Consumer Protection for an extension to the retail trading hours for general retail shops to authorise **trading on New Year's Day on a permanent basis and seeks community** feedback by 12th October 2018.

## ATTACHMENTS

Attachment 1:Correspondence from Coles Supermarkets Australia Pty LtdAttachment 2:Extract from Government Gazette 2 December 2011, Retail<br/>Trading Hours (Shire of Northam) Variation Order (No.2)<br/>2011.Attachment 3:Submission received.

### BACKGROUND / DETAILS

Correspondence has been received from Coles Supermarkets Australia Pty Ltd (Coles) in relation to the trading hours associated with the Christmas and New Year period. The current legislated trading hours for the Shire of Northam do **not permit large retailers to open for trade on New Year's Day. Coles have** raised that this is the busiest retail trading period and they wish to be able to provide service and convenience to their customers, provide their employees with the opportunity to work and minimise implications to their operations (i.e. stock wastage).



Council can apply to have an approval for a "once off" permit for New Year's Day 2019 or alternately can apply so that it is a permanent arrangement.

CONSIDERATIONS

Strategic Community / Corporate Business Plan **Economic Growth** Theme Area 1: Outcome1.2 : Local businesses are valued and supported by investors and residents within the Shire of Northam. Encourage local consumers to 'buy local' and support local Objective: businesses. Northam central business area is a strong and vibrant centre Outcome 1.3: with a variety of cultural/art, retail and hospitality choices on offer every day of the week. Improve and expand the retail and hospitality offerings in Objective: Northam.

Financial / Resource Implications Minimal advertising and administrative costs.

Legislative Compliance Retail Trading Hours Act 1987.

Policy Implications Nil.

Stakeholder Engagement / Consultation

Officers have consulted with the Northam Chamber of Commerce in relation to this matter with representative's indicating that they have no objection to the request provided that any approval applies to all retailers within the Shire of Northam.

In addition advertising of the proposal was undertaken in local newspapers and he Shire of Northam website.

At the time of preparing this report, one submission was received which raised no objections to the proposed extension.

**Risk Implications** 

- Reputational Moderate
  - There is a moderate reputational risk based should extended trading not be approved. Given that the extended hours are generally supported by the Corporate business Plan and the application is not



supported by Council it could be perceived that Council is not supporting local businesses.

- Financial Low
  - o There is no real financial risks associated with this recommendation.
- Compliance Low
  - Provided approval is sought from the Department of Mines, Industry Regulation and Safety (Consumer Protection).
- Legal Low
  - Providing approval is granted by Consumer Protection there is limited legal risk with this recommendation.

# OFFICER'S COMMENT

Local government authorities outside the Perth metropolitan area can apply to Consumer Protection to extend the trading hours for general retail shops in their district beyond those stipulated in the Act.

Council's Strategic Community Plan identifies actions to encourage local consumers to 'buy local'/support local businesses and improve/expand the retail and hospitality offerings in Northam. Officers are recommending that Council apply to Consumer Protection to extend the retail trading hours as it is believed to be in accordance with the actions identified in the Strategic Community Plan. Should Council's application be approved, it will enable all retail businesses to operate on New Year's Day and encourage residents to support local businesses rather than potentially travelling to a metropolitan area which permits trading on this public holiday.

Given the limited feedback received staff recommend approval for the request.

## RECOMMENDATION

That Council apply to the Department of Mines, Industry Regulation and Safety (Consumer Protection) to extend the retail trading hours for general retail shops to authorise trading on **New Year's Day on a permanent basis** within the Shire of Northam.



9 August 2018

Councillor Chris Antonio President, Shire of Northam PO Box 373 Northam, Western Australia 6401

By email: president@northam.wa.gov.au

Dear Cr Antonio,

I am writing with regards to the retail trading hours for the Shire of Northam over the Christmas and New Year period.

The current legislated trading hours for the Shire of Northam do not permit large retailers to open for trade on New Year's Day.

As you would appreciate, the Christmas and New Year period is the busiest retail trading period of the year. During this peak holiday season, Coles wishes to provide our customers with the opportunity to purchase the products they require at a time that suits them. The previous closure of our store in Northam on New Year's Day has presented a significant inconvenience for customers, visitors and tourists, who have expected that our store would be open on this day.

Permitting large retail businesses to trade on New Year's Day would also be beneficial to our local team members For the Coles Northam store alone, it would offer approximately 30 team members the opportunity to work, when they would otherwise be unable to. Should the store be permitted to open, these team members would be able to voluntarily elect to work and receive public holiday penalty rates should they do so.

Furthermore, the mandatory closure on New Year's Day currently impacts the level of stock that is required to be cleared and thrown out if not sold. Enabling trade on this day would reduce the level of food waste in store over this period.

In order to permit trading on this day, the Shire of Northam can apply to Consumer Protection, in the Department of Mines, Industry Regulation and Safety, to extend the trading hours for general retail shops beyond those stipulated in the *Retail Trading Hours* Act 1987. The Department can be contacted on 08 6251 2916.

Coles would greatly appreciate Council considering our request for large retail traders to open on New Year's Day this year and forwarding an application through to Consumer Protection seeking same.

We look forward to your response.

Yours sincerely,

tacto

Paul Calvert Regional Manager

es Supermarkets Australia Pty Etd. April 4 april 4 april 169708 Iocrate Nabal Hawit van East Victoria (1723 Australia) 15 Baix 2000 Give Int Victoria (1725 Australia) 1, 441 3 9829 5111 b coles com au

Good Inings are hanne





2 December 2011 GOVERNMENT GAZETTE, WA 5053

Retail Trading Hours Act 1987

# Retail Trading Hours (Shire of Northam) Variation Order (No. 2) 2011

Made by the Minister for Commerce under section 12E of the Act.

#### 1. Citation

This order is the *Retail Trading Hours (Shire of Northam)* Variation Order (No. 2) 2011.

#### 2. Commencement

This order comes into operation as follows ----

- (a) clauses 1 and 2 on the day on which this order is published in the *Gazette*;
- (b) the rest of the order on the day after that day.

#### 3. Variation of retail trading hours: general retail shops

- (1) General retail shops, other than motor vehicle shops, within the Shire of Northam are authorised to be open at times when the shops would otherwise be required to be closed
  - (a) on Monday, Tuesday, Wednesday and Friday in each week, from and after 6 p.m. until 9 p.m.; and
  - (b) on Sunday in each week, from and after 8 a.m. until 5 p.m.; and
  - (c) on each public holiday or public half-holiday in the Shire of Northam
    - (i) if the day is a Monday, Tuesday, Wednesday, Thursday or Friday, from and after 8 a.m. until 9 p.m.; and
    - (ii) if the day is a Saturday or Sunday, from and after 8 a.m. until 5 p.m.
- (2) Despite subclause (1), this order does not authorise general retail shops referred to in that subclause to be open on
  - (a) New Year's Day; or
  - (b) Good Friday; or
  - (c) Anzac Day; or
  - (d) Christmas Day.

#### 4. Retail Trading Hours Exemption Order (No. 1) 1994 revoked

The Retail Trading Hours Exemption Order (No. 1) 1994 is revoked.

SIMON O'BRIEN, Minister for Commerce.





From: Sent: To: Subject: Barbara Paton Sunday, 30 September 2018 4:47 PM Marlene Plews I81464 - Trading hours

I have no objection to extra trading if they want to open let them other shires and States have done it

Regards Barbara Paton





## 12.4 CORPORATE SERVICES

### 12.4.1 Accounts & Statements of Accounts - September 2018

Address:	N/A
Owner:	N/A
Applicant:	N/A
File Reference:	2.1.3.4
Reporting Officer:	Kathy Scholz
	Creditors Officer
Responsible Officer:	Colin Young
	Executive Manager Corporate Service
Officer Declaration of	Nil
Interest:	
Voting Requirement:	Simple Majority
Press release to be	No
issued:	

### BRIEF

For Council to receive the accounts for the period from 1 September 2018 to 30 September 2018.

ATTACHMENTS

Attachment 1:Accounts & Statements of Accounts – September 2018.Attachment 2:Declaration.

### BACKGROUND / DETAILS

The reporting of monthly financial information is a requirement under section 6.4 of the Local Government Act 1995, and Regulation 34 of the Local Government (Financial Management) Regulations.

Pursuant to Financial Management Regulation 13, a list of payments made from Municipal and Trust accounts is required to be presented to Council on a periodical basis. These details are included as Attachment 1. In accordance with Financial Management Regulation 12, the Chief Executive Officer has delegated authority to make these payments.

#### CONSIDERATIONS

Strategic Community / Corporate Business Plan





Theme Area 6:Governance & Leadership.Outcome 6.3:The Shire of Northam council is a sustainable, responsive,<br/>innovative and transparent organisation.

Financial / Resource Implications Payments of accounts are in accordance with Council's 2018/19 Budget.

Legislative Compliance Section 6.4 & 6.26(2) (g) of the Local Government Act 1995. Financial Management Regulations 2007, Regulation 12 & 13.

Policy Implications Nil.

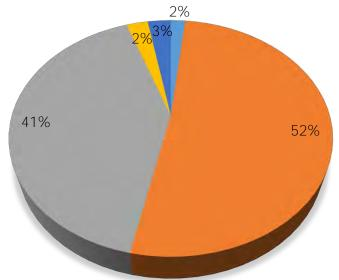
Stakeholder Engagement / Consultation Not applicable.

Risk Implications Nil.

## **OFFICER'S COMMENT**

The matter of Council 'supporting local business' has been raised over a long period. To assist in providing a greater understanding of the purchasing patterns of the Shire of Northam, the following graph summarises the payments made locally for the month of September 2018;





- Staff Expenses
- Purchased from Shire of Northam Businesses or Inviduals
- No Organsiation or Business in Shire of Northam that can offer service requied
- Purchase from Businesses or Inviduals outside Shire of Northam
- Contract has gone to Tender

RECOMMENDATION

That Council endorse the payments for the 1 September 2018 to 30 September 2018, as listed, which have been made in accordance with the delegated authority reference number (M/F/F/Regs LGA 1995 S5.42).



Date: 28/09/2018 Time: 3:39:45PM		Shire of Northam		USER: Kathy Scholz PAGE: 1		
Cheque /EFT No Date	Name	Invoice Description	Bank Code	INV Amount	Amount	
EFT30942 05/09/20	18 BANDIT TREE EQUIPMENT	SUPPLY & DELIVERY OF ONE NEW BANDIT MODEL	1		101,530.00	
INV 0009201504/09/20	18 BANDIT TREE EQUIPMENT	15XPC (15") WOOD CHIPPER AS PER QUOTE# JB180802. SUPPLY & DELIVERY OF ONE NEW BANDIT MODEL 15XPC (15") WOOD CHIPPER AS PER QUOTE# JB180802.	ī	101,530,00		
EFT30943 05/09/20	18 COUNTRYWIDE LANDSCAPING	LIBRARY RETICULATION - SUPPLY & INSTALL 6 STATION SYSTEM TO AREA BETWEEN RIVERBANK & NORTHAM LIBRARY	1		8,147,40	
INV 25915 04/09/20	18 COUNTRYWIDE LANDSCAPING	LIBRARY RETICULATION - SUPPLY & INSTALL 6 STATION SYSTEM TO AREA BETWEEN RIVERBANK &	13	2,614.14		
INV 25810 15/08/20	18 COUNTRYWIDE LANDSCAPING	NORTHAM LIBRARY LIBRARY RETICULATION - SUPPLY & INSTALL 6 STATION SYSTEM TO AREA BETWEEN RIVERBANK & NORTHAM LIBRARY	1	5,533.26		
EFT30944 06/09/20	18 ATTILA JOHN MENCSHELYI	COUNCILLOR PAYMENTS FOR AUGUST 2018	1		2,219,49	
INV AUGUST31/08/20	8 ATTILA JOHN MENCSHELYI	COUNCILLOR PAYMENTS FOR AUGUST 2018	1	2,219.49		
EFT30945 06/09/20	18 BROOKLANDS SUPER PTY LTD	COUNCILLOR PAYMENTS FOR AUGUST 2018	r		1,500.00	
1NV AUGUST31/08/20	8 BROOKLANDS SUPER FTY LTD	COUNCILLOR PAYMENTS FOR AUGUST 2018	1	1,500.00		
EFT30946 06/09/20	18 CARL PHILLIP DELLA	COUNCILLOR PAYMENTS FOR AUGUST 2018	1		1,905.73	
INV AUGUST31/08/20	18 CARL PHILLIP DELLA	COUNCILLOR PAYMENTS FOR AUGUST 2018	1	1,905.73		
EFT30947 06/09/20	18 CHRIS DAVIDSON	COUNCILLOR PAYMENTS FOR AUGUST 2018	1		1,905.73	
INV AUGUST31/08/20	18 CHRIS DAVIDSON	COUNCILLOR PAYMENTS FOR AUGUST 2018	Ĩ	1,905.73		
EFT30948 06/09/20	18 CHRISTOPHER RICHARD ANTONIO	COUNCILLOR PAYMENTS AUGUST 2018	1		5,645,76	
INV AUGUST31/08/20	18 CHRISTOPHER RICHARD ANTONIO	COUNCILLOR PAYMENTS AUGUST 2018	1	5,645.76		
EFT30949 06/09/20	18 JOHN PROUD	COUNCILLOR PAYMENTS FOR AUGUST 2018	1		1,905.73	
INV AUGUST31/08/20	18. JOHN PROUD	COUNCILLOR PAYMENTS FOR AUGUST 2018	1	1,905.73		
EFT30950 06/09/20	18 JULIE ELLEN GREENFIELD WILLIAMS	COUNCILLOR PAYMENTS FOR AUGUST 2018	1		2,145.49	





	9/2018 9:45PM		Shire of Northam		ER: Kathy Sche GE: 2	dz.
Cheque /EFT No E	Dale	Name	Invoice Description	Bank Code	INV Amount	Amount
INV AUGUST3	1/08/2018	JULIE ELLEN GREENFIELD WILLIAMS	COUNCILLOR PAYMENTS FOR AUGUST 2018	1	2,145,49	-
EFT30951 0	6/09/2018	MICHAEL PATRICK RYAN	COUNCILLOR PAYMENTS FOR AUGUST 2018	- i -		2,843.23
INV AUGUST3	1/08/2018	MICHAEL PATRICK RYAN	COUNCILLOR PAYMENTS FOR AUGUST 2018	1	2,843.23	
EFT30952 0	6/09/2018	ROBERT WAYNE TINETTI	COUNCILLOR PAYMENTS FOR AUGUST 2018	1		1,905.73
INV AUGUST3	1/08/2018	ROBERT WAYNE TINETTI	COUNCILLOR PAYMENTS FOR AUGUST 2018	1	1,905,73	
EFT30953 0	6/09/2018	STEVEN BRUCE POLLARD	COUNCILLOR PAYMENTS AUGUST 2018	1		1,905.73
INV AUGUST3	31/08/2018	STEVEN BRUCE POLLARD	COUNCILLOR PAYMENTS AUGUST 2018	1	1,905,73	
EFT30954 0	6/09/2018	TERRY MATTHEW LITTLE	COUNCILLOR PAYMENTS FOR AUGUST 2018	1		2,065.5
INV AUGUST3	31/08/2018	TERRY MATTHEW LITTLE	COUNCILLOR PAYMENTS FOR AUGUST 2018	1	2,065.57	
EFT30955 0	06/09/2018	AVON VALLEY ENVIRONMENTAL SOCIETY	COMMUNITY GRANT - 2018/2019 - AVON VALLEY	1		8,685.60
INV RR30/08/3	0/08/2018	AVON VALLEY ENVIRONMENTAL SOCIETY	ENVIRONMENTAL SOCIETY COMMUNITY GRANT - 2018/2019 - AVON VALLEY	А.	550.00	
INV RR30/08/3	80/08/2018	AVON VALLEY ENVIRONMENTAL SOCIETY	ENVIRONMENTAL SOCIETY COMMUNITY GRANT - 2018/2019 - AVON VALLEY	.1	5,500,00	
INV RR30/08/3	0/08/2018	AVON VALLEY ENVIRONMENTAL SOCIETY	ENVIRONMENTAL SOCIETY COMMUNITY GRANT - 2018/2019 - AVON VALLEY	1.	1,535.60	
INV RR30/08/3	30/08/2018	AVON VALLEY ENVIRONMENTAL SOCIETY	ENVIRONMENTAL SOCIETY COMMUNITY GRANT - 2018/2019 - AVON VALLEY ENVIRONMENTAL SOCIETY	1	1,100.00	
EFT30956 0	6/09/2018	A COUNTRY PRACTICE	CAT STRELISATION GRANT - 6 CATS AUGUST 2018	i	·	900.00
INV M820598'2	0/08/2018	A COUNTRY PRACTICE	CAT STRELISATION GRANT - 6 CATS AUGUST 2018	1	900.00	
EFT30957 0	06/09/2018	ABBOTTS FORGE	REPOSITION GOAL POSTS HENRY STREET OVAL	τ		520.0
INV 000032463	1/07/2018	ABBOTTS FORGE	REPOSITION GOAL POSTS HENRY STREET OVAL	1	520.00	
EFT30958 0	6/09/2018	ANDY'S PLUMBING SERVICE	AERODROME, HANGAR 13, REPLACE WATER METRE	1		363.0
INV A18099 1	3/08/2018	ANDY'S PLUMBING SERVICE	THAT IS LEAKING. AERODROME, HANGAR 13, REPLACE WATER METRE THAT IS LEAKING.	r	363.00	





	8/09/2018 3:39:45PM		Shire of Northam		ER: Kathy Sch GE: 3	olz
Cheque /EFT No	Date	Name	Invoice Description	Bank Code	INV Amount	Amount
EFT30959	06/09/2018	ARTISTS REVOLUTION	COMMUNITY ART PROJECT-BERNARD PARK SEWER	1		1,500.00
INV RR31/0	8/31/08/2018	ARTISTS REVOLUTION	TRAPS WATER CORPORATION COMMUNITY ART PROJECT-BERNARD PARK SEWER TRAPS WATER CORPORATION	τ	1,500.00	
EFT30960	06/09/2018	ASSET INFRASTRUCTURE MANAGEMENT	DEVELOPMENT OF PROPERTY ASSET MANAGEMENT PLAN FOR THE SHIRE OF NORTHAM - INCEPTION STAGE.	Ľ		1,230.68
INV INV-04	14413/08/2018	ASSET INFRASTRUCTURE MANAGEMENT	DEVELOPMENT OF PROPERTY ASSET MANAGEMENT PLAN FOR THE SHIRE OF NORTHAM - INCEPTION STAGE.	1	1,230.68	
EFT30961	06/09/2018	AUSTRALIAN COMMUNICATIONS & MEDIA AUTHORITY	LAND MOBILE / LAND MOBILE SYSTEM ->30MHZ. WAWA SITE, BOBAKINE HILLS OFF TOODYAY ROAD,	r.		547.00
INV 501309	0715/08/2018	AUSTRALIAN COMMUNICATIONS & MEDIA AUTHORITY	CLACKLINE - LIC# 276428/I LAND MOBILE / LAND MOBILE SYSTEM - >30MHZ. WAWA SITE, BOBAKINE HILLS OFF TOODYAY ROAD, CLACKLINE - LIC# 276428/I	1	547.00	
EFT30962	06/09/2018	AUSTRALIAN SERVICES UNION	Payroll deductions	1		51.80
INV DEDU	CT04/09/2018	AUSTRALIAN SERVICES UNION	Payroll deductions		51.80	
EFT30963	06/09/2018	AUSTRALIAN TAXATION OFFICE - PAYG	PAYG PAY RUN WEEK END 04/09/2018 & INTERIM PAY 29/08/2018.	1		60,525.01
INV PAYG	0404/09/2018	AUSTRALIAN TAXATION OFFICE - PAYG	PAYG PAY RUN WEEK END 04/09/2018 & INTERIM PAY 29/08/2018.	1	60,525.01	
EFT30964	06/09/2018	AVON DEMOLITION & EARTHMOVING	MANAGEMENT OF INKPEN WASTE MANAGEMENT 14/8/2018 to 26/08/2018	1	-	1,568.00
INV 0088	26/08/2018	AVON DEMOLITION & EARTHMOVING	MANAGEMENT OF INKPEN WASTE MANAGEMENT 14/8/2018 to 26/08/2018.	ŗ	1,568.00	
EFT30965	06/09/2018	AVON VALLEY CONTRACTORS	RAKE BUCKET HIRE FOR PERIOD 22/06/2018 - 03/08/2018	1		2,128.50
INV 2399	07/08/2018	AVON VALLEY CONTRACTORS	RAKE BUCKET HIRE FOR PERIOD 22/06/2018 - 03/08/2018	4	2,128.50	
EFT30966	06/09/2018	AVON WASTE	NEW DARK GREEN 240L WHEELIE BIN TO BE DROPPED TO THE BILYA KOORT BOODJA CENTRE AROUND 3RD OR 4TH JULY 2018.	ĩ		95.0





	28/09/2018 3:39:45PM		Shire of Northam	USER: PAGE	remary overone	
Cheque /EF1 No	f Date	Name	Invoice Description	Bank Code	INV Amount	Amount
INV 000304	11417/08/2018	AVON WASTE	NEW DARK GREEN 240L WHEELIE BIN TO BE DROPPED TO THE BILY A KOORT BOODJA CENTRE AROUND 3RD OR 4TH JULY 2018.	1	95.00	
EFT30967	06/09/2018	BLACKWELL PLUMBING PTY LTD	GAS LEAK IN TOWN HALL - 24/08/2018	- i		99,00
INV 18259	27/08/2018	BLACKWELL PLUMBING PTY LTD	GAS LEAK IN TOWN HALL - 24/08/2018	1	99.00	
EFT30968	06/09/2018	BOYD KICKETT	AAG MEETING 30/08/2018	1	-	100.00
INV RR 06/	09/06/09/2018	BOYD KICKETT	AAG MEETING 30/08/2018	1	100,00	
EFT30969 INV L6941-	06/09/2018 3 15/08/2018	BURGESS RAWSON (WA) PTY LTD BURGESS RAWSON (WA) PTY LTD	WATER & SEWERAGE MONTHLY RATES FOR DUMP- POINT ON PEEL TCE FOR THE PERIOD 01/07/2018 TO 31/08/2018. WATER & SEWERAGE MONTHLY RATES FOR DUMP POINT ON PEEL TCE FOR THE PERIOD 01/07/2018 TO	.)	52.65	52.65
EFT30970 INV 000039	06/09/2018 92517/08/2018	CDA AIR & SOLAR CDA AIR & SOLAR	31/08/2018: REC CENTRE. REPAIR AIRCONDITIONER IN FOYER/FRONT DESK. REC CENTRE. REPAIR AIRCONDITIONER IN FOYER/FRONT DESK.	1 )	175,00	175.00
EFT30971 INV 100044	06/09/2018 87 12/06/2018	CENTRAL REGIONAL TAFE	ONLINE ELEARNING FOR YVONNE RYDER IN CERT II IN TOURISM ONLINE ELEARNING FOR YVONNE RYDER IN CERT II IN TOURISM	ı İ	154.04	154.0
EFT30972	06/09/2018	CHIQUITA VIOLET DOS REIS	RELOCATION ALLOWANCE	Ť		3,000.00
INV CH03/0	09/03/09/2018	CHIQUITA VIOLET DOS REIS	RELOCATION ALLOWANCE	1	3,000.00	
EFT30973 NV 1168	06/09/2018 25/06/2018	CLACKLINE FENCING CONTRACTORS	PERINA PARK - REMOVE AND DISPOSE OF EXISTING BOLLARDS AND INSTALL NEW FENCING PERINA PARK - REMOVE AND DISPOSE OF EXISTING- BOLLARDS AND INSTALL NEW FENCING	ı r	9,660.00	9,660.00
EFT30974	06/09/2018	CLAIRE ESSMORE MCGUIRE	CLAIRE MCGUIRE AAG MEETING 30/08/18	1		100.00
NV RR 06	09,06/09/2018	CLAIRE ESSMORE MCGUIRE	CLAIRE MCGUIRE AAG MEETING 30/08/18	1	100.00	



	28/09/2018 3:39:45PM		Shire of Northam		R: Kathy Sche Æ: 5	lz
Cheque /EFT No	Date	Name	Invoice Description	Bank Code	INV Amount	Amount
EFT30975	06/09/2018	CODE GROUP	NORTHAM LIBRARY ACCESS AUDIT	1		2,970,00
NV RR 31/	/0806/09/2018	CODE GROUP	NORTHAM LIBRARY ACCESS AUDIT	1	2,970.00	
EFT30976	06/09/2018	COURIER AUSTRALIA	COURIER AUSTRALIA FEES JULY 2018	- 1		1,483.83
NV 0363	13/07/2018	COURIER AUSTRALIA	COURIER AUSTRALIA FEES JULY 2018	1	1,342.13	
NV 0366	10/08/2018	COURIER AUSTRALIA	COURIER AUSTRALIA FEES AUGUST 2018	1	77.78	
NV 0364	20/07/2018	COURIER AUSTRALIA	COURIER AUSTRALIA FEES JULY	r	63.92	
EFT30977	06/09/2018	COVS PARTS PTY LTD	WIRE CONNECTORS FOR THE WATER PLAYGROUND	1		13.5
NV 169003	7503/08/2018	COVS PARTS PTY LTD	WIRE CONNECTORS FOR THE WATER PLAYGROUND	.1	13.57	
2FT30978	06/09/2018	CRYSTAL PRINTING SOLUTIONS PTY LTD T/A WORLWIDE EAST PERTH	TIP PASSES FOR OLD QUARRY AND INKPEN ROAD WASTE MANAGEMENT FACILITIES. 210MM X 100MM SIZE, LIGHT BLUE 200GSM SYSTEM BOARD, INK MONO, NUMBERED 1-6000 ASENDING ORDER. ART WORKOF PLASS AS PER ATTACHMENT FROMTHE SHIRE OF NORTHAM. INCLUDED COURIER TO 395 FITZGERALD STREET, NORTHAM.	ŗ.		828,00
NV 1,032,1	5716/08/2018	CRYSTAL PRINTING SOLUTIONS PTY LTD T/A WORLWIDE EAST PERTH	THP PASSES FOR OLD QUARRY AND INKPEN ROAD WASTE MANAGEMENT FACILITIES. 210MM X 100MM SIZE, LIGHT BLUE 200GSM SYSTEM BOARD, INK MONO, NUMBERED 1-6000 ASENDING ORDER. ART WORKOF PLASS AS PER ATTACHMENT FROMTHE SHIRE OF NORTHAM. INCLUDED COURIER TO 395 FITZGERALD STREET, NORTHAM.	ιġ.	828.00	
EFT30979	06/09/2018	DAMIAN'S PLUMBING	OLD FIRE STATION (MENS SHED) CALLOUT TO CLEAR	1		574.20
NV 3398	12/07/2018	DAMIAN'S PLUMBING	BLOCKED DRAINS & CHECK SOAK PUMPS OLD FIRE STATION (MENS SHED) CALLOUT TO CLEAR BLOCKED DRAINS & CHECK SOAK PUMPS	9	574,20	
EFT30980	06/09/2018	DEBORAH MOODY	BKB MEETING FEES 30/8/2018:	1		100.00
NV RR050	92(05/09/2018	DEBORAH MOODY	BKB MEETING FEES 30/8/2018.	- a	100.00	
EFT30981	06/09/2018	DELYS MAY DICK	DELYS DICK - AAG MEETING 30/08/2018	1		100.0





Date: Time:	28/09/2018 3:39:45PM		Shire of Northam	USER: Kathy Scholz PAGE: 6			
Cheque /EF No	T Date	Name	Invoice Description	Bank Code	INV Amount	Amount	
INV RR 0	6/0906/09/2018	DELYS MAY DICK	DELYS DICK - AAG MEETING 30/08/2018	1	100.00	·	
EFT30982	06/09/2018	DEPARTMENT OF WATER AND ENVIRONMENT REGULATION	ANNUAL RENEWAL LICENCE FEES - CATEGORY 61 LIQUID WASTE LICENCE FOR OLD QUARRY ROAD SEPTAGE PONDS.	1		6,496.00	
INV L6977	7/2003/09/2018	DEPARTMENT OF WATER AND ENVIRONMENT REGULATION	ANNUAL RENEWAL LICENCE FEES - CATEGORY 61 LIQUID WASTE LICENCE FOR OLD QUARRY ROAD SEPTAGE PONDS.	. I	6,496.00		
EFT30983		DS AGENCIES PTY DS AGENCIES PTY	SFCMM8 - MALL SLIM BENCH, CMM803, 3050MM LONG BRIGHT SILVER POWDER COATED ALUMINIUM SUPPORT FRAME & SPLAY LEGS, BISTRO ORANGE & LEMON YELLOW POWDER COATED ALUMINIUM BATTENS WITH END CAPS BRIGHT SILVER POWDER COATED, SURFACE FIXED AS PER QUOTE# 145109 ***BATTEN COLOUR PATTERN TO BE AS FOLLOWED - LEMON YELLOW, BISTRO ORANGE, LEMON YELLOW, BISTRO ORANGE, LEMON YELLOW, BISTRO ORANGE. SFCMM8 - MALL SLIM BENCH, CMM803, 3050MM LONG, BRIGHT SILVER POWDER COATED ALUMINIUM SUPPORT FRAME & SPLAY LEGS, BISTRO ORANGE & LEMON YELLOW POWDER COATED ALUMINIUM BATTENS WITH END CAPS BRIGHT SILVER POWDER COATED, SURFACE FIXED AS PER QUOTE# 145109. ***BATTEN COLOUR PATTERN TO BE AS FOLLOWED - LEMON YELLOW, BISTRO ORANGE, LEMON YELLOW, BISTRO ORANGE, LEMON YELLOW, BISTRO ORANGE,	1	12,485.00	12,485.00	
EFT30984	06/09/2018	EASIFI, EET	Payroll deductions	1	17.00	2,136,31	
INV DEDU	JCT04/09/2018	EASIFI, EET	Payroll deductions		1,194,12		
INV DEDU	JCT04/09/2018	EASIFI,EET	Payroll deductions		942,19		
EFT30985 INV INV-1	06/09/2018 178622/06/2018	FLOWGEN PTY LTD FLOWGEN PTY LTD	HYDRANT FLOW PRESSURE TEST -NORTHAM RECREATION CENTRE HYDRANT FLOW PRESSURE TEST -NORTHAM	1 1	990,00	990.00	





	8/09/2018 3:39:45PM		Shire of Northam	USI PAC	ER: Kathy Scho GE: 7	olz.
Cheque /EFT No	Date	Name	invoice Description	Bank Code	INV Amount	Amount
EFT30986	06/09/2018	FM SURVEYS	PROVIDE A CONTOUR & FEATURE SURVEY OF HENRY STREET OVAL - PROVIDING CONTOUR PLAN, SHADING PLAN & DWG FILES AS PER QUOTED.	1		990.00
INV 000207:	5125/08/2018	FM SURVEYS	PROVIDE A CONTOUR & FEATURE SURVEY OF HENRY STREET OVAL - PROVIDING CONTOUR PLAN, SHADING PLAN & DWG FILES AS PER QUOTED.	, i	990.00	
EFT30987	06/09/2018	FRAMESWEST	REPAIR AND REINFORCE STEEL SCOREBENCHES X 4	1		220.00
INV 000158	9522/08/2018	FRAMESWEST	REPAIR AND REINFORCE STEEL SCOREBENCHES X 4	1	220.00	
EFT30988	06/09/2018	GLENN STUART BEVERIDGE	EMERGENCY REPAIRS IN FEMALE TOILETS AT BERNARD PARK PRIOR TO A VON DESCENT EVENT - 2 BROKEN DOOR LOCKS & 3 DAMAGED TOILET ROLL HOLDERS.	1		1,049.00
INV 39	17/08/2018	GLENN STUART BEVERIDGE	REPAIR TO EXTERNAL DOOR LOCK AT NORTHAM TOWN HALL (DOOR NEAR RITCHEN DOOR)	1	132.00	
INV 38	10/08/2018	GLENN STUART BEVERIDGE	REPLACE DOOR HANDLE AT NORTHAM RECREATION CENTRE (MAIN OFFICE DOOR) LABOUR AND MATERIALS	1	110.00	
INV 40	23/08/2018	GLENN STUART BEVERIDGE	REPAIR TO WALL, AND REPLACE OF FIRE EXTINGUISHER ON WALL (LOCATED ON TOP OF GRANDSTAND)	1	99.00	
INV 20	31/07/2018	GLENN STUART BEVERIDGE	REPAIR LOCK AT NORTHAM PLAYGROUP.	Û.	246.00	
INV 21	01/08/2018	GLENN STUART BEVERIDGE	EMERGENCY REPAIRS IN FEMALE TOILETS AT BERNARD PARK PRIOR TO AVON DESCENT EVENT - 2 BROKEN DOOR LOCKS & 3 DAMAGED TOILET ROLL HOLDERS.	1	462.00	
EFT30989	06/09/2018	HILLS CONCRETE PRODUCTS	SUPPLY 1200MM AND 600 HIGH X 1200 LONG BOX CULVERTS AND BASE SLABS	I.		20,671.20
INV 8995	21/07/2018	HILLS CONCRETE PRODUCTS	SUPPLY 1200MM AND 600 HIGH X 1200 LONG BOX CULVERTS AND BASE SLABS	1	20,671.20	
EFT30990	06/09/2018	JANET KICKETT	JANET KICKETT - AAG MEETING 30/08/2018	r		100.00
INV RR 06/0	09/06/09/2018	JANET KICKETT	JANET KICKETT - AAG MEETING 30/08/2018	1	100.00	
EFT30991	06/09/2018	JASON SIGNMAKERS	CHEVERON 2400 X400 1.6MM ALUM WITH STRUTS CLASS I (MR-HM-2)	, i		918,23





	8/09/2018 3:39:45PM		Shire of Northam	USE PAC	R: Kathy Scholz Æ: 8	
Cheque /EFT No	Date	Name	Invoice Description	Bank Code	INV Amount	Amount
INV 189979	27/08/2018	JASON SIGNMAKERS	CHEVERON 2400 X400 1.6MM ALUM WITH STRUTS CLASS 1 (MR-HM-2)	Ĩ,	918.23	
EFT30992	06/09/2018	JENNIFER GRANT	REIMBURSTMENT FOR POLICE CLEARANCE	1		54.30
INV 129161	6 31/08/2018	JENNIFER GRANT	APPLICATION REIMBURSTMENT FOR POLICE CLEARANCE APPLICATION	L	54.30	
EFT30993	06/09/2018	JS TECHNOLOGY & DIGITAL PTY LTD	PHONE ACCESSIORES	1		108.00
INV CY30/0	8/30/08/2018	JS TECHNOLOGY & DIGITAL PTY LTD	PHONE ACCESSIORES	1	108,00	
EFT30994	06/09/2018	KATHY DAVIS	BKB MEETING FEE 30/08/2018	1	- 10 M	100.00
INV RR 06/	0906/09/2018	KATHY DAVIS	BKB MEETING FEE 30/08/2018	1	100.00	
EFT30995	06/09/2018	KOMATSU AUSTRALIA PTY LTD	TRAVEL TO SITE & CONDUCT 500 HOUR SERVICE ON KOMATSU EXCAVATOR N.4346 AS PER QUOTE# 0000836162-1.	ŕ		1,379.92
INV 001142	6731/05/2018	KOMÁTSU AUSTRALIA PTÝ LTD	TRAVEL TO SITE & CONDUCT 500 HOUR SERVICE ON KOMATSU EXCAVATOR N.4346 AS PER QUOTE# Q000836162-1.	1	1,379.92	
EFT30996	06/09/2018	LUCY'S TEAROOMS	CATERING - SPECIAL COUNCIL MEETING	Ĺ		540,00
INV 1700	15/08/2018	LUCY'S TEAROOMS	CATERING - SPECIAL COUNCIL MEETING	Ĵ.	300.00	
INV 1726	28/08/2018	LUCY'S TEAROOMS	CATERING - COUNCIL FORUM MEETING 08/08/18	1	240.00	
EFT30997	06/09/2018	MALINOWSKI HOLDINGS PTY LTD	RENT 174 PITZGERALD STREET NORTHAM 01/08/2018 -	Ļ		1,833.32
INV 02673	27/07/2018	MALINOWSKI HOLDINGS FTY LTD	31/08/2018 RENT 174 FITZGERALD STREET NORTHAM 01/08/2018 -	1	916.66	
INV 02689	23/08/2018	MALINOWSKI HOLDINGS PTY LTD	31/08/2018 RENT 174 FITZGERALD STREET NORTHAM 01/09/2018 ~ 30/09/2018	1	916,66	
EFT30998	06/09/2018	MALK PTY LTD T/AS SUN SOLUTIONS	MANUAL DUAL ROLLERBLINDS	Ĩ.		2,148.30
INV 000045	8017/08/2018	MALK PTY LTD T/AS SUN SOLUTIONS	MANUAL DUAL ROLLERBLINDS	1	2,148.30	
EFT30999	06/09/2018	MATHEW MACQUEEN	SUPPLY AND INSTALL SECURITY TEK SCREWS TO CLACKLINE FIRE SHED	1		2,332.00





Date: Time:	28/09/2018 3:39:45PM		Shire of Northam		ER: Kathy Sche GE: 9	lz.
Cheque /EF No	'T Dale	Name	Invoice Description	Bank Code	INV Amount	Amount
INV 691	21/08/2018	MATHEW MACQUEEN	SUPPLY AND INSTALL SECURITY TEK SCREWS TO LOWER 2 ROWS ON IRISHTOWN FIRE SHEDSUPPLY AND INSTALL SECURITY TEK SCREWS TO LOWER 2 ROWS ON IRISHTOWN FIRE SHED	Ī	980.00	
INV 691	21/08/2018	MATHEW MACQUEEN	SUPPLY AND INSTALL SECURITY TEK SCREWS TO CLACKLINE FIRE SHED	1	1,352.00	
EFT31000	06/09/2018	MHW INTEGRATION PTY LTD	ELECTRICAL SERVICES RELOCATION	1		1,584.00
INV 00001	25429/06/2018	MHW INTEGRATION PTY LTD	ELECTRICAL SERVICES RELOCATION	1	1,584.00	
EFT31001	06/09/2018	MIDLAND MOWERS	SERVICE AND SHARPEN 22 INCH MOWMASTER MOWER	1		501,62
INV 26993	23/08/2018	MIDLAND MOWERS	SERVICE AND SHARPEN 22 INCH MOWMASTER MOWER	1	501.62	
EFT31002	06/09/2018	MUNGART YONGAH NYOONGAH ARTS ENTERPRISE T/AS ALICE KEARING	1 X DIDGERIDOO PLAYING (11TH AUGUST 2018)	1		500.00
INV 18081	4M11/08/2018	MUNGART YONGAH NYOONGAH ARTS ENTERPRISE T/AS ALICE KEARING	1 X DIDGERIDOO PLAYING ()1TH AUGUST 2018)	i	500.00	
EFT31003	06/09/2018	NETSIGHT	MYOSH MONTHLY SUBSCRIPTION FROM 01/08/18 & ONLINE LEARNING MODULE	1	-	1,342.00
INV INV-2	260701/08/2018	NETSIGHT	MYOSH MONTHLY SUBSCRIPTION FROM 01/08/18 & ONLINE LEARNING MODULE	r	671.00	
INV INV-2	265601/09/2018	NETSIGHT	MYOSH MONTHLY SUBSCRIPTION FROM 01/09/18 & ONLINE LEARNING MODULE	1	671,00	
EFT31004	06/09/2018	NORTHAM BMX CLUB INC	KIDSPORT FUNDING FOR COOPER & CORDELL MARRIS	x		288.00
INV KS02	510(29/08/2018	NORTHAM BMX CLUB INC	KIDSPORT FUNDING FOR COOPER & CORDELL MARRIS-	1	288.00	
EFT31005	06/09/2018	NORTHAM BOWLING CLUB INC	SENIOR SPORT FUNDING FOR JOHN WOODS & ROBERT GRAY	1		200.00
INV 7098	30/08/2018	NORTHAM BOWLING CLUB INC	SENIOR SPORT FUNDING FOR JOHN WOODS & ROBERT GRAY	λ	200.00	
EFT31006	06/09/2018	NORTHAM FEED & HIRE	DOG & CAT FOOD & OTHER MISCELLANEOUS ITEMS - JULY	ĩ		31.00
INV 00001	48930/07/2018	NORTHAM FEED & HIRE	DOG & CAT FOOD & OTHER MISCELLANEOUS ITEMS - JULY	1	31.00	





	3/09/2018 :39:45PM		Shire of Northam		ER: Kathy Sche GE: 10	dz.
Cheque /EFT No	Date	Name	Invoice Description	Bank Code	INV Amount	Amount
EFT31007	06/09/2018	NORTHAM MAZDA	40,000KM SERVICE FOR CEO VEHICLE - MAZDA CX-9	1		594.95
INV 120979	24/08/2018	NORTHAM MAZDA	SCHEDULED SERVICE TO MAZDA CX5 PN1702 - N11131.		262,36	
NV 121105	03/09/2018	NORTHAM MAZDA	EXEC MANAGER COMMUNITY SERVICES VEHICLE. 40,000KM SERVICE FOR CEO VEHICLE - MAZDA CX-9	1	332,59	
EFT31008	06/09/2018	NORTHAM SENIOR CITIZENS SOCIAL CLUB	SENIOR SPORT	ĩ	-	2,300.00
INV 1	28/08/2018	NORTHAM SENIOR CITIZENS SOCIAL CLUB	SENIOR SPORT	1	2,300.00	
EFT31009	06/09/2018	OCLC (UK) LTD	Amlib Annual Maintenance - Amlib 7 user, SQL base, NetOpacs,	1		5,307.31
NV 2018713	419/06/2018	OCLC (UK) LTD	SIP2 Module Amlib Annual Maintenance - Amlib 7 user, SQL base, NetOpacs, SIP2 Module	1	5,307.31	
BFT31010 NV 0009990	06/09/2018 110/08/2018	PRESTIGE ALARMS PRESTIGE ALARMS	SHIRE ADMIN BUILDING - 24 HOUR MONITORING OF SECURITY ALARM SYSTEM QUARTERLY ACCOUNT FOR SEPTEMBER, OCTOBER & NOVEMBER. SHIRE ADMIN BUILDING - 24 HOUR MONITORING OF SECURITY ALARM SYSTEM QUARTERLY ACCOUNT FOR SEPTEMBER, OCTOBER & NOVEMBER.	4	115.00	115.00
EPT31011	06/09/2018	PROMAPP SOLUTIONS LIMITED	PROMAPP PROCESS MANAGER, SOFTWARE AS A	1		1,122.00
NV INV-100	1525/08/2018	PROMAPP SOLUTIONS LIMITED	SERVICE, MONTHLY SUBSCRIPTION AUGUST PROMAPP PROCESS MANAGER, SOFTWARE AS A SERVICE, MONTHLY SUBSCRIPTION AUGUST	I	1,122,00	
EFT31012	06/09/2018	RED DOT STORES	AA BATTERIES	1		18.00
NV 3719065	117/08/2018	RED DOT STORES	AA BATTERIES	1	18.00	
EFT31013	06/09/2018	SAMPSON ELECTRICAL CONTRACTORS PTY LTD	BKB CENTRE - ELECTRICAL WORKS	1		863.50
NV 0000203	426/08/2018	SAMPSON ELECTRICAL CONTRACTORS PTY- LTD	BKB CENTRE - ELECTRICAL WORKS	1	863.50	
EFT31014	06/09/2018	SLATER-GARTRELL SPORTS	4 * 15LTR BLACK LINEMARKING PAINT	1	(Annual States)	616.00
NV SG2950	4/23/08/2018	SLATER-GARTRELL SPORTS	4* 15LTR BLACK LINEMARKING PAINT	1	616,00	



	8/09/2018 8:39:45PM		Shire of Northam		ER: Kathy Scho GE: 11	lz:
Cheque /EFT No	Date	Name	Invoice Description	Bank Code	INV Amount	Amount
EFT31015	06/09/2018	THE LIONS CLUB OF NORTHAM	COMMUNITY GRANTS 2018/2019	1		750.00
INV RR 04/0	9/06/09/2018	THE LIONS CLUB OF NORTHAM	COMMUNITY GRANTS 2018/2019	1	750,00	
EFT31016	06/09/2018	THE RIVERSIDE HOTEL	TAKEAWAY MEALS - COUNCIL MEETING 15/08/2018	- 1	_	480.00
INV 1990	15/08/2018	THE RIVERSIDE HOTEL	TAKEAWAY MEALS - COUNCIL MEETING 15/08/2018	1	480.00	
EFT31017	06/09/2018	THE WORKWEAR GROUP	UNIFORM ORDER FOR SUE CONNELL	1		344,5
NV 1073654	1117/08/2018	THE WORKWEAR GROUP	UNIFORM ORDER FOR SUE CONNELL	1	176.25	
INV 1075823	5521/08/2018	THE WORKWEAR GROUP	UNIFORM ORDER FOR SUE CONNELL	1	84.15	
INV 1072670	0009/08/2018	THE WORKWEAR GROUP	ANASTASIA WILLIAMS - Y40447 - 3/4 SLEEVE PLAET BACK BLOUSE BLACK 12	.1	84.15	
EFT31018	06/09/2018	THYLACINE DESIGN & PROJECT	AIR FARES - SHAUN KIRBY	í.		7,398.3
INV 2010189	9113/08/2018	MANAGEMENT THYLACINE DESIGN & PROJECT MANAGEMENT	AIR FARES - SHAUN KIRBY	1	7,398.31	
EFT31019	06/09/2018	URBAN DEVELOPMENT INSTITUTE OF	REGISTRATION FOR JASON WHITEAKER - CREATING A	1		250.0
INV 0002858	3401/08/2018	AUSTRALIA URBAN DEVELOPMENT INSTITUTE OF AUSTRALIA	CITY OF VILLAGES - 17TH AUGUST 2018 REGISTRATION FOR JASON WHITEAKER - CREATING A CITY OF VILLAGES - 17TH AUGUST 2018	i.	250.00	
EFT31020	06/09/2018	VERLINDENS ELECTRICAL SERVICE (WA)	TEST AND TAG OF NEW URN	1		73,13
INV 87852	31/07/2018	VERLINDENS ELECTRICAL SERVICE (WA)	TEST AND TAG OF NEW URN	1	73,15	
EFT31021	06/09/2018	VERONICA AGNES MCGUIRE	VERONICA MCGUIRE AAG MEETING 30/08/2018	1		100.0
INV RR 06/0	9,06/09/2018	VERONICA AGNES MCGUIRE	VERONICA MCGUIRE AAG MEETING 30/08/2018	1	100.00	
EFT31022	06/09/2018	WARRICKS NEWSAGENCY	JULY 2018 - X 26 WEST AUSTRALIAN NEWSPAPERS -	1		124.8
INV SN0000	6:31/07/2018	WARRICKS NEWSAGENCY	ADMIN JULY 2018 - X 26 WEST AUSTRALIAN NEWSPAPERS -	1	81.00	
DIV CNIDAN	7:31/07/2018	WARRICKS NEWSAGENCY	ADMIN COPIES OF NEWSPAPERS FOR KILLARA FOR JULY 2018	i	13.80	





Date: USER: Kathy Scholz 28/09/2018 Shire of Northam Time: 3:39:45PM PAGE: 12 Cheque /EFT INV Bank No Invoice Description Code Amount Date Name Amount EFT31023 06/09/2018 WESTWIDE AUTO ELECTRICS AND AIR WORKS ON TOYOTA HILUZ DUAL CAB 4x 4 N577 3,366.00 CONDITIONING INV 7999 PN1408 JOHN DEERE TRACTOR - CHECK REPLACE 396,50 31/07/2018 WESTWIDE AUTO ELECTRICS AND AIR CONDITIONING BATTERY IF REQUIRED. INV 8068 31/07/2018 WESTWIDE AUTO ELECTRICS AND AIR WORKS ON TOYOTA HILUZ DUAL CAB 4 x 4 N577 1 2,969.50 CONDITIONING EFT31024 06/09/2018 WOOLFITT HOME IMPROVEMENTS & CALL OUT TO INVESTIGATE ROOF LEAKS AT NORTHAM 150.00 1 RECREATION CENTRE. MAINTENANCE INV 00055 02/09/2018 WOOLFITT HOME IMPROVEMENTS & CALL OUT TO INVESTIGATE ROOF LEAKS AT NORTHAM 150.00 RECREATION CENTRE. MAINTENANCE EFT31025 06/09/2018 WUNDOWIE AND DISTRICTS MENS SHED COMMUNITY GRANT - 2018/2019 - WUNDOWIE MEN'S 2,800.00 INC SHED INV RR30/08/30/08/2018 WUNDOWIE AND DISTRICTS MENS SHED COMMUNITY GRANT - 2018/2019 - WUNDOWIE MEN'S n. 2,800.00 INC SHED 06/09/2018 100.00 EFT31026 YVONNE KICKETT YVONNE KICKETT AAG MEETING 30/08/2018 INV RR 06/09/06/09/2018 YVONNE KICKETT YVONNE KICKETT AAG MEETING 30/08/2018 T. 100.00 EFT31027 14/09/2018 FABRICATE SWING ARM BARRIER FOR LEVEL SENSOR ABBOTTS FORGE 1 1,380.00 PROBE IN GALV TUBE ZINC WELDS, FABRICATE AND DELIVER TO SHIRE YARD. AS PER QUOTE 00002957. INV 0000295726/07/2018 ABBOTTS FORGE FABRICATE SWING ARM BARRIER FOR LEVEL SENSOR 880.00 т PROBE IN GALV TUBE ZINC WELDS, FABRICATE AND DELIVER TO SHIRE YARD. AS PER QUOTE 00002957. INV 0000295826/07/2018 ABBOITS FORGE FABRICATE SWING DOWN POST FRO WIND SOCK GALV 500.00 TUBE AND ZINC PLATED WELD, FABRICATE AND DELIVER TO SHIRE YEARD AS PER QUOTE 00002958 EFT31029 14/09/2018 AUSTRAL MERCANTILE COLLECTIONS PTY FOR COLLECTION OF OUTSTANDING RATES 1 7.04 LTD INV 84912 29/08/2018 AUSTRAL MERCANTILE COLLECTIONS PTY FOR COLLECTION OF OUTSTANDING RATES 7.04 1 LTD EFT31030 14/09/2018 AUTOPRO NORTHAM TRAILER NET 99.00 - P



	8/09/2018 3:39:45PM		Shire of Northam		ER: Kathy Sch GE: 13	olz
Cheque /EFT No	Date	Name	Invoice Description	Bank Code	INV Amount	Amoum
NV 724275	07/05/2018	AUTOPRO NORTHAM	TRAILER NET	1	99.00	-
EFT31031	14/09/2018	AVON PAPER SHRED	EMPTYING OF SHREDDER BIN - ADMIN	1		60.00
NV 1030	23/08/2018	AVON PAPER SHRED	EMPTYING OF SHREDDER BIN - ADMIN	1	60.00	
EFT31032	14/09/2018	AVON VALLEY STOCK FEED & GARDEN	HIRE OF PORTABLE LIGHTING TOWER FOR JUBILEE	1		1,020.00
NV 2916	09/08/2018	SUPPLIES AVON VALLEY STOCK FEED & GARDEN SUPPLIES	OVAL FROM THURSDAY 09/08/18 TO SATURDAY 11/08/18. HIRE OF PORTABLE LIGHTING TOWER FOR JUBILEE OVAL FROM THURSDAY 09/08/18 TO SATURDAY 11/08/18.	1	1,020.00	
EFT31033	14/09/2018	AVON WASTE	DOMESTIC RUBBISH FOR F/E 17/08/2018.	1	T	38,988.8
NV 000304	1517/08/2018	AVON WASTE	EVENT BINS- AVON RIVER FESTIVAL 2018 (40X BINS &	1	896,80	
NV 000304	1617/08/2018	AVON WASTE	1X HOOK BIN) 20 EVENT BINS & 1 3X3 SKIP BIN FOR BILYA KOORT BOODJA CENTRE OPENING (11 AUGUST 2018)	1	397,50	
NV 30417	17/08/2018	AVON WASTE	DOMESTIC RUBBISH FOR F/E 17/08/2018.	1	37,694.50	
EFT31034	14/09/2018	BEAUREPAIRES	PUNCTURE REPAIR PN1515-N11187	1	-	64.5
NV 641008	9216/08/2018	BEAUREPAIRES	PUNCTURE REPAIR PN1515-N11187	- a	64.57	
EFT31035	14/09/2018	CANWA	VIDEOS FOR THE SEASON AND SORRY MONITORS IN	4		1,430.0
NV 000036	1317/07/2018	CANWA	EXHIBITION SPACE VIDEOS FOR THE SEASON AND SORRY MONITORS IN EXHIBITION SPACE	đ	1,430,00	
EFT31036	14/09/2018	CHRISTMAS 360	SUPPLY X 4 CHRISTMAS TREES	1		17,600.0
NV 2018300	0 20/08/2018	CHRISTMAS 360	SUPPLY X 4 CHRISTMAS TREES	i	17,600.00	
EFT31037	14/09/2018	COUNTRY COPIERS NORTHAM	COLOUR COPIER SERVICE/METER READING - ADMIN	1		3,128.1
NV \$7148	04/09/2018	COUNTRY COPIERS NORTHAM	COLOUR COPIER SERVICE/METER READING - ADMIN	1	2,027,56	
NV 41936	31/08/2018	COUNTRY COPIERS NORTHAM	AVERY PRINT LABEL DIVIDERS	1	331.20	
NV 41936	31/08/2018	COUNTRY COPIERS NORTHAM	PRINTER CARTRIDGES	-1	84.90	
NV 51359	31/08/2018	COUNTRY COPIERS NORTHAM	VISITOR CENTRE STATIONERY	1	139.30	





Amount

USER: Kathy Scholz Date: 28/09/2018 Shire of Northam PAGE: 14 Time: 3:39:45PM Cheque /EFT Bank INV Code No Amount Date Name Invoice Description 155.60 INV 41936 31/08/2018 COUNTRY COPIERS NORTHAM STATIONERY COMMUNITY SERVICES 1

and the second second						
INV 41936	31/08/2018	COUNTRY COPIERS NORTHAM	STATIONERY ENGINEERING	1	359,45	
INV 41977	31/08/2018	COUNTRY COPIERS NORTHAM	VISITOR CENTRE STATIONERY	1	30.15	
EFT31038	14/09/2018	COUNTRYWIDE GROUP	EDGER BLADES, FILES & CHAINS.	1		637.37
INV 25744	01/08/2018	COUNTRYWIDE GROUP	CHAINS FOR CHAINSAWS (X3)	ι	179.37	
INV 25373	21/05/2018	COUNTRYWIDE GROUP	RÉPAIR OF HEDGE TRIMMER (WUNDOWIE)	τ	168.00	
INV 25885	30/08/2018	COUNTRYWIDE GROUP	EDGER BLADES, FILES & CHAINS.	1.	262.50	
INV 25889	30/08/2018	COUNTRYWIDE GROUP	THROTTLE CABLE 68"	1	27.50	
EFT31039	14/09/2018	CTI SECURITY SERVICES PTY LTD	OLD GIRLS SCHOOL ALARM MONITORING FOR AUG	- 1		535.00
INV CINS30	416/08/2018	CTI SECURITY SERVICES PTY LTD	OLD GIRLS SCHOOL ALARM MONITORING FOR AUG	Û	53.00	
INV CINS30	4(16/08/2018	CTI SECURITY SERVICES PTY LTD	OLD RAILWAY STATION ALARM MONITORING FOR AUG	1	53.00	
INV CINS30	4(16/08/2018	CTI SECURITY SERVICES PTY LTD	NORTHAM SWIMMING POOL ALARM MONITORING FOR	1	53.00	
INV CINS30	4(16/08/2018	CTI SECURITY SERVICES PTY LTD	NORTHAM LIBRARY ALARM MONITORING FOR AUG	-1	53.00	
INV CINS30	4(16/08/2018	CTI SECURITY SERVICES PTY LTD	MORBY COTTAGE ALARM MONITORING FOR AUG	1	53.00	
INV CINS30	4(16/08/2018	CTI SECURITY SERVICES PTY LTD	ALARM MONITORING FOR SES ADMIN	T.	29.00	
INV CINS30	4(16/08/2018	CTI SECURITY SERVICES PTY LTD	NORTHAM REC CENTRE ALARM MONITORING FOR AUG	. L	53.00	
INV CINS30	4(16/08/2018	CTI SECURITY SERVICES PTY LTD	SES WAREHOUSE ALARM MONITORING FOR AUG	1	29.00	
INV CINS30	4(16/08/2018	CTI SECURITY SERVICES PTY LTD	BERT HAWK OVAL ALARM MONITORING FOR AUG	1	53.00	
INV CINS30	4(16/08/2018	CTI SECURITY SERVICES PTY LTD	WUNDOWIE LIBRARY ALARM MONITORING FOR AUG	1	53.00	
INV CINS30	4016/08/2018	CTI SECURITY SERVICES PTY LTD	VISITORS CENTRE ALARM MONITORING FOR AUG	1	53.00	
EFT31040	14/09/2018	CTI SECURITY SYSTEMS PTY LTD T/AS	NORTHAM LIBRARY. REPLACE FAULTY ALARM SENSOR.	1		413.5
INV 110927	31/07/2018	SECURUS CTI SECURITY SYSTEMS PTY LTD T/AS SECURUS	NORTHAM LIBRARY. REPLACE FAULTY ALARM SENSOR.	-1	413.57	



Date: Time:	28/09/2018 3:39:45PM		Shire of Northam	PAG	R: Kathy Scholz E: 15	
Cheque /EF No	T. Date	Name	Invoice Description	Bank Code	INV Amount	Amount
EFT31041	14/09/2018	DAMIAN'S PLUMBING	BLOCKED SINK AT FLUFFLY DUCKLING'S DAY CARE	1		312.40
INV 3362	24/06/2018	DAMIAN'S PLUMBING	BLOCKED SINK AT FLUFFLY DUCKLING'S DAY CARE	1	312.40	
EFT31042	14/09/2018	DANIKA EADES	SALE OF PAINTING - VIP FUNCTION 10TH AUGUST 2018	1		400.00
INV 10/8/1	8 P.07/09/2018	DANIKA EADES	SALE OF PAINTING - VIP FUNCTION 10TH AUGUST 2018	1	400.00	
EFT31043	14/09/2018	DIRECTIONS WORKFORCE SOLUTIONS	MENTORING FOR THE MONTH OF JUNE 2018 - YVONNE	1		220,00
INV INV-0	23803/07/2018	DIRECTIONS WORKFORCE SOLUTIONS	RYDER MENTORING FOR THE MONTH OF JUNE 2018 - YVONNE RYDER	ũ.	220.00	
EFT31044	14/09/2018	E FIRE & SAFETY	LEVEL 1/298 FITZGERALD STREET, NORTHAM -	1		154.00
INV 00224	16315/08/2018	E FIRE & SAFETY	LEVEL 1/298 FITZGERALD STREET, NORTHAM -	1	154.00	
EFT31045	14/09/2018	FAST PRINTING GROUP PTY LTD	SUPPLY AND PRINTING OF BUMPER STICKERS FOR	1		1,709.05
INV 00140	15723/08/2018	FAST PRINTING GROUP PTY LTD	ROADWISE COMMITTEE "CHANGEMAKER" GRANT. SUPPLY AND PRINTING OF BUMPER STICKERS FOR ROADWISE COMMITTEE "CHANGEMAKER" GRANT.	ï	1,709.05	
EFT31046	14/09/2018	FM SURVEYS	LINE MARKING SPENCERS BROOK, & IRISHTOWN RD	1		3,355.00
INV 00020	75226/08/2018	FM SURVEYS	LINE MARKING SPENCERS BROOK, & IRISHTOWN RD	1	3,355.00	
EFT31047	14/09/2018	FULTON HOGAN INDUSTRIES PTY LTD	IT BULKA BAG OF COLDMIX TO BE PICKED UP BY FLAT	4		2,816.00
INV 11973	40409/08/2018	FULTON HOGAN INDUSTRIES PTY LTD	OUT FREIGHT IT BULKA BAG OF COLDMIX TO BE PICKED UP BY FLAT OUT FREIGHT	1	2,816.00	
EFT31048	14/09/2018	GDR CIVIL CONTRACTING PTY LTD	HIRE OF FLOAT TO MOVE TYRE ROLLER PN1502 FROM	1		495.00
INV 1373	24/07/2018	GDR CIVIL CONTRACTING PTY LTD	REFRACTORY ROAD TO HOGGARTH ROAD HIRE OF FLOAT TO MOVE TYRE ROLLER PN1502 FROM REFRACTORY ROAD TO HOGGARTH ROAD	1	495.00	
EFT31049	14/09/2018	GLENN STUART BEVERIDGE	UNIT 5 - REPAIRS TO CRACKED WALL IN BEDROOM 2 AND BATHROOM. INCLUDES FILL, SAND AND PAINT TO MATCH EXISTING COLOUR.	1		3,355.00





Date: 28/09/2018 Time: 3:39:45PM

Shire of Northam

USER: Kathy Scholz PAGE: 16

Cheque /EFT No	Date	Name	Invoice Description	Bank Code	INV Amount	Amount
INV 50	04/09/2018	GLENN STUART BEVERIDGE	WUNDOWIE HALL - 27/08/18 - EMERGENCY REPAIRS TO RIDGE CAPPING TO PREVENT LEAKS. REMOVE DAMAGED SECTION OF CEILING.	1	627.00	
INV 48	04/09/2018	GLENN STUART BEVERIDGE	RECTIFY ROOF LEAK OVER JARRAH FLOOR BOARDS.	1	253.00	
INV 45	30/08/2018	GLENN STUART BEVERIDGE	REINSTATE 2 X TOILET ROLL DISPENCERS ON WALL IN FEMALE TOILETS AT TOWN HALL.	1	99.00	
INV 44	30/08/2018	GLENN STUART BEVERIDGE	UNIT 5 - REPAIRS TO CRACKED WALL IN BEDROOM 2 AND BATHROOM. INCLUDES FILL, SAND AND PAINT TO MATCH EXISTING COLOUR.	1	1,353.00	
INV 32	30/08/2018	GLENN STUART BEVERIDGE	OLD GIRLS SCHOOL. EASE FRONT DOOR AND FIX LEAKING CISTERN.	-1	363,00	
INV 34	30/08/2018	GLENN STUART BEVERIDGE	SOUND SHELL REMOVE SEAT AND INSTALL HATCH IN WALL FOR CABLES.	4	132.00	
INV-47	30/08/2018	GLENN STUART BEVERIDGE	SUPPLY AND INSTALL NEW MIXER TAP FOR COTTAGE KITCHEN	1	121.00	
INV 46	04/09/2018	GLENN STUART BEVERIDGE	CALL OUT TO FIX "LOCKED" DOOR ON DISABLED TOILET AT BERNARD PARK.	T	66.00	
INV 42	30/08/2018	GLENN STUART BEVERIDGE	EMERGENCY REPAIRS TO SWINGING BRIDGE LIFTED BOARDS	Å.	198.00	
INV 33	30/08/2018	GLENN STUART BEVERIDGE	CEMETERY - REPLACE DAMAGED DOOR LATCH	r	143.00	
EFT31050	14/09/2018	GROVE WESLEY DESIGN ART	PRINT 7500 FAMILY PASSES BKB	1	-	902,00
INV 5185	31/08/2018	GROVE WESLEY DESIGN ART	5000 DL FLYERS BILYA	.1	374.00	
INV 5178	31/08/2018	GROVE WESLEY DESIGN ART	PRINT 7500 FAMILY PASSES BKB	1	528.00	
EFT31051	14/09/2018	IXOM OPERATIONS PTY LTD	CHLORINE MONTHLY SERVICE FEE FOR TREATED WASTE WATER RETICULATION FOR THE PERIOD	1		522.75
INV 6008703	31/08/2018	IXOM OPERATIONS PTY LTD	WASTE WATER RETICULATION FOR THE PERIOD CHLORINE MONTHLY SERVICE FEE FOR TREATED WASTE WATER RETICULATION FOR THE PERIOD	Ĵ.	522,75	
EFT31052	14/09/2018	JANET VOST	CURATORIAL SERVICES FOR THE BEB CENTRE - JULY 2018	1		4,667.25
INV 0018-6	19/07/2018	JANET VOST	CURATORIAL SERVICES FOR THE BKB CENTRE - JULY 2018	1	4,667.25	





	8/09/2018 3:39:45PM		Shire of Northam	USER: Kathy Scholz PAGE: 17			
Cheque /EFT No	Date	Name	Invoice Description	Bank Code	INV Amount	Amount	
EFT31053	14/09/2018	JOMAR CONTRACTING	CARRY OUT FUNGIDE TREATMENT ON BRIDGE 4654	Į.	-	10,362.00	
NV 0000281	7829/08/2018	JOMAR CONTRACTING	MULUCKINE RD BRIDGE CARRY OUT FUNGIDE TREATMENT ON BRIDGE 4654 MULUCKINE RD BRIDGE	)	10,362,00		
EFT31054	14/09/2018	KLEENWEST DISTRIBUTORS	ASSORTED ITEMS FOR KILLARA	1		713.25	
NV 0003239	9401/08/2018	KLEENWEST DISTRIBUTORS	CLEANING PRODUCTS FOR REC CENTRE.	.1	177.16		
NV 0003280	915/08/2018	KLEENWEST DISTRIBUTORS	ASSORTED ITEMS FOR KILLARA	1	536.09		
EFT31055	14/09/2018	LANDMARK	SUMP PUMP FITTINGS (MINSON AVENUE)	1		27.07	
NV 9007680	0105/07/2018	LANDMARK	SUMP PUMP FITTINGS (MINSON AVENUE)	1	27.07		
EFT31056	14/09/2018	LOCAL GOVERNMENT MANAGERS AUSTRALIA WA DIVISION INC	MANAGER TOURISM & EVENTS- CDN SPOTLIGHT FORUM	-1	_	60,00	
NV 9,406	03/07/2018	LOCAL GOVERNMENT MANAGERS AUSTRALIA WA DIVISION INC	MANAGER TOURISM & EVENTS- CDN SPOTLIGHT FORUM	1	60.00		
EFT31057	14/09/2018	LUCY'S TEAROOMS	CATERING FOR 2018 AVON RIVER FESTIVAL VIP FUNCTION (60 PEOPLE)- 3 AUGUST 2018 WITH DELIVERY	1		600,00	
NV 1721	28/08/2018	LUCY'S TEAROOMS	AT 7PM CATERING FOR 2018 AVON RIVER FESTIVAL VIP FUNCTION (60 PEOPLE)- 3 AUGUST 2018 WITH DELIVERY AT 7PM	Ĵ.	600.00		
EFT31058	14/09/2018	MARKETFORCE	JULY NEWSLETTER	1		1,526.00	
NV 22734	24/07/2018	MARKETFORCE	JULY NEWSLETTER	1	1,526.00		
EFT31059	14/09/2018	MINT CIVIL PTY LTD T/AS IMMACU SWEEP	SWEEPING OF THE TOWN CENTRE FOOTPATHS 5 DAYS PER WEEK AS PER CONTRACT 5 OF 2014 FOR THE PERIOD 1ST JULY 2018 TO 5TH JANUARY 2019: 30/07/20108-05/8/2018	1		8,058.60	
NV N1985	13/08/2018	MINT CIVIL PTY LTD T/AS IMMACU SWEEP	SWEEPING OF THE TOWN CENTRE FOOTPATHS 5 DAYS PER WEEK AS PER CONTRACT 5 OF 2014 FOR THE PERIOD 1ST JULY 2018 TO 5TH JANUARY 2019. 30/07/20108-05/8/2018	ŗ	4,029,30		





Date: Time:	28/09/2018 3:39:45PM		Shire of Northam	PAGE:	Kathy Scholz 18	
Cheque /EF1 No	f Date	Name	Invoice Description	Bank Code	INV Amount	Amoum
NV N1986	13/08/2018	MINT CIVIL PTY LTD T/AS IMMACU SWEEP	SWEEPING OF THE TOWN CENTRE FOOTPATHS 5 DAYS PER WEEK AS PER CONTRACT 5 OF 2014 FOR THE PERIOD 1ST JULY 2018 TO 5TH JANUARY 2019. 06/08/2018-12/08/2018	1	4,029.30	
EFT31060	14/09/2018	MUNVOST PTY LTD T/AS TRAINWEST	CERT 4 TRAINING AND ASSESSMENT - MICHELLE	1		3,250.00
NV 16195	10/09/2018	MUNVOST PTY LTD T/AS TRAINWEST	WINMAR CERT 4 TRAINING AND ASSESSMENT - MICHELLE WINMAR	í.	3;250.00	
EFT31061	14/09/2018	NORTHAM & DISTRICTS LITTLE ATHLETICS	KIDSPORT FOR NORTHAM DISTRICTS LITTLE	1		148,50
INV KS025	34:10/09/2018	CENTRE NORTHAM & DISTRICTS LITTLE ATHLETICS CENTRE	ATHLETICS KIDSPORT FOR NORTHAM DISTRICTS LITTLE ATHLETICS	1	148,50	
EFT31062	14/09/2018	NORTHAM BOWLING CLUB INC	MEMBERSHIP FEE FOR WOODING AND ROUSE	1		200,00
INV 7106	10/09/2018	NORTHAM BOWLING CLUB INC	MEMBERSHIP FEE FOR WOODING AND ROUSE	î.	200.00	
EFT31063	14/09/2018	NORTHAM LIQUOR BARONS	BILYA KOORT BOODJA CENTRE OPENING (11 AUGUST	1		869.62
INV 1210-1	25(17/08/2018	NORTHAM LIQUOR BARONS	2018) BILYA KOORT BOODJA CENTRE OPENING (11 AUGUST 2018)	-1	869.62	
EFT31064	14/09/2018	NORTHAM MAZDA	SERVICE OF MAZDA CX5 N10734	1		297.10
INV 120466	04/07/2018	NORTHAM MAZDA	SERVICE OF MAZDA CX5 N10734	1	297.10	
EFT31065	14/09/2018	NORTHAM SCOUT GROUP	KIDSPORT FOR HAMISH AND KASSIDY LAIRD	-1.		300.00
NV KS025	33(08/09/2018	NORTHAM SCOUT GROUP	KIDSPORT FOR HAMISH AND KASSIDY LAIRD	Û.	300.00	
EFT31066	14/09/2018	NORTHAM SENIOR CITIZENS SOCIAL CLUB	SENIOR SPORT FUNDING FOR HAEUSLER, BANKS AND	1		300.00
INV 2	13/09/2018	INC NORTHAM SENIOR CITIZENS SOCIAL CLUB INC	ROBINSON SENIOR SPORT FUNDING FOR HAEUSLER, BANKS AND ROBINSON	1	300,00	
EFT31067	14/09/2018	OFFICEWORKS SUPERSTORES PTY LTD	INKJOY BP PEN	1	1000	68.77
INV 39960	79509/08/2018	OFFICEWORKS SUPERSTORES PTY LTD.	INKJOY BP PEN	t	41.86	





 Date:
 28/09/2018
 USER:
 Kathy Scholz

 Time:
 3:39:45PM
 PAGE:
 19

Cheque /EFT No	Date	Name	Invoice Description	Bank Code	INV Amount	Amount
INV 3991105	106/08/2018	OFFICEWORKS SUPERSTORES PTY LTD	PAPERMATE INKJOY 550 RETRACTABLE BALLPOINT PEN BLACK	1	26.91	
EFT31068	14/09/2018	OXTER SERVICES	CLEANING OF VARIOUS PARKS - AUGUST 2018.	Ú		3,077.80
INV 20146	24/08/2018	OXTER SERVICES	NEW GRAVE AND GRAVE CERTIFICATION FOR JASON GILLESPIE 23/08/2018	Ŧ	781.00	
INV 20147	24/08/2018	OXTER SERVICES	CLEANING OF VARIOUS PARKS - AUGUST 2018.	1	2,296.80	
EFT31069	14/09/2018	PERFECT COMPUTER SOLUTIONS PTY LTD	SET UP EMES LAPTOP, KILLARA BACK ONLINE, DEPOT & REC CENTRE BACK ONLINE-MARCH 2018	1	11	1,317.50
INV 23447	28/03/2018	PERFECT COMPUTER SOLUTIONS PTY LTD	SET UP EMES LAPTOP, KILLARA BACK ONLINE, DEPOT & REC CENTRE BACK ONLINE-MARCH 2018	1	595.00	
INV 23446	28/03/2018	PERFECT COMPUTER SOLUTIONS PTY LTD	DEPOT & REC CENTRE TELSTRA & VPN ISSUES	4	552.50	
INV 23445	28/03/2018	PERFECT COMPUTER SOLUTIONS PTY LTD	KILLARA VPN RESET, COUNCILLOR P/W RESET AND UPS BLOWN SERVERS RESET	Ť	170.00	
EFT31070	14/09/2018	PRIMARIES OF WA PTY LTD	RETIC FITTINGS FOR PARKS & GARDENS	1		1,802.08
INV 2520010	014/08/2018	PRIMARIES OF WA PTY LTD	RETIC FITTINGS FOR BKB.	1	642,58	
INV 2520020	006/08/2018	PRIMARIES OF WA PTY LTD	RETIC FITTINGS FOR PARKS & GARDENS	1	1,159.50	
EFT31071	14/09/2018	PROTEUS ENTERPRISES PTY LTD	POSITIVE CULTURE DAY PROGRAMS - CHERYL GREENOUGH	i		499.00
INV INV-000	208/08/2018	PROTEUS ENTERPRISES PTY LTD	POSITIVE CULTURE DAY PROGRAMS - CHERYL GREENOUGH	1	499.00	
EFT31072	14/09/2018	RIDING FOR THE DISABLED ASSOC. OF WA	COMMUNITY GRANTS 2018/2019	ļ.		5,000.00
INV 05	31/08/2018	RIDING FOR THE DISABLED ASSOC. OF WA	COMMUNITY GRANTS 2018/2019	1	5,000.00	
EFT31073	14/09/2018	ROTARY CLUB OF NORTHAM	COMMUNITY GRANTS 2018/2019	1		1,936.00
INV 18013	30/08/2018	ROTARY CLUB OF NORTHAM	COMMUNITY GRANTS 2018/2019	1	1,936.00	
EFT31074	14/09/2018	RURAL PRESS REGIONAL MEDIA (WA) PTY	MONTHLY NEWSLETTERJULY 2018	1	1.1	1,995.14
INV 0001171	431/07/2018	LTD RURAL PRESS REGIONAL MEDIA (WA) PTY LTD	MONTHLY NEWSLETTERJULY 2018	1	1,995.14	



	8/09/2018 3:39:45PM		Shire of Northam	USER PAGE	remary overence	
Cheque /EFT No	Date	Name	Invoice Description	Bank Code	INV Amount	Amount
EFT31075	14/09/2018	SMITH SCULPTORS	HUGO THROSSELL STATUE- NORTHAM - MILITARY	1		759.00
INV RR14/0	9/.14/09/2018	SMITH SCULPTORS	INSIGNIA BADGES - REPLACMENT HUGO THROSSELL STATUE- NORTHAM - MILITARY INSIGNIA BADGES - REPLACMENT	1	759.00	
EFT31076	14/09/2018	SOHAN ARIEL HAYES	NORTHAM ABORIGINAL ENVIRONMENTAL AND INTERPRETIVE CENTRE INTERIOR FIT OUT - MEDIA SOFTWARE PACKAGE A	ţ		7,040.00
INV 000001	4806/08/2018	SOHAN ARIEL HAYES	NORTHAM ABORIGINAL ENVIRONMENTAL AND INTERPRETIVE CENTRE INTERIOR FIT OUT - MEDIA SOFTWARE PACKAGE A	-1	7,040.00	
EFT31077	14/09/2018	SOUTHERN CROSS AUSTEREO PTY LTD	I LOVE AVON VALLEY RADIO ADVERTISING.	1		1,633.50
INV 7070206	6131/07/2018	SOUTHERN CROSS AUSTEREO PTY LTD	I LOVE AVON VALLEY RADIO ADVERTISING.	1	1,633.50	
EFT31078	14/09/2018	SPECIALISED TREE SERVICE	TREE PRUNING, TREE REMOVAL & ASSOCIATED WORKS	1	-1	2,090.00
INV 2907	05/09/2018	SPECIALISED TREE SERVICE	IN THE GRASS VALLEY TOWNSITE. TREE PRUNING, TREE REMOVAL & ASSOCIATED WORKS IN THE GRASS VALLEY TOWNSITE.	1	2,090.00	
EFT31079	14/09/2018	STATE LIBRARY OF WESTERN AUSTRALIA	ANNUAL FEE LOST AND DAMAGED MATERIALS	1	100.00	1,540.00
INV R102093	3814/08/2018	STATE LIBRARY OF WESTERN AUSTRALIA	ANNUAL FEE LOST AND DAMAGED MATERIALS	1	1,540.00	
EFT31080	14/09/2018	TECHNICAL SERVICES GROUP PTY LTD	SHIRE OF NORTHAM WFI SUPPORT RENEWAL 12 EXPIRY	1	3	7,585.68
NV 0000099	9702/07/2018	TECHNICAL SERVICES GROUP PTY LTD	SHIRE OF NORTHAM WFI SUPPORT RENEWAL 12 EXPIRY	1	7,585.68	
EFT31081	14/09/2018	THE PRINT SHOP BUNBURY	A1 BROCHURES (150GSM GLOSS/ FULL COLOUR, DOUBLE	î.	3	2,058.00
INV 21630	21/08/2018	THE PRINT SHOP BUNBURY	SIDED/ MAP FOLD TO DL) AI BROCHURES (150G\$M GLOSS/ FULL COLOUR, DOUBLE SIDED/ MAP FOLD TO DL)	Ļ	2,058.00	
EFT31082	14/09/2018	TRISLEY'S HYDRAULIC SERVICES PTY LTD	REPLACE HAIR AND LINT POT AT NORTHAM POOL	- F		5,633.38
NV 9020314	4915/08/2018	TRISLEY'S HYDRAULIC SERVICES PTY LTD	REPLACE HAIR AND LINT POT AT NORTHAM POOL	1	5,633,38	
EFT31083	14/09/2018	VERLINDENS ELECTRICAL SERVICE (WA)	REC CENTRE. SUPPLY AND INSTALL EMERGENCY LIGHTS AND SIGNS TO REPLACE UNITS THAT HAVE FAILED AUS STANDARD AS2293.2	ĩ		5,414.20





	28/09/2018 3:39:45PM		Shire of Northam		ER: Kathy Scho GE: 21	əlz
Cheque /EF1 No	r Date	Name	Invoice Description	Bank Code	INV Amount	Amount
INV 88013	20/08/2018	VERLINDENS ELECTRICAL SERVICE (WA)	REC CENTRE. SUPPLY AND INSTALL EMERGENCY LIGHTS AND SIGNS TO REPLACE UNITS THAT HAVE FAILED AUS STANDARD AS2293.2	1	4,000.70	
INV 88034	21/08/2018	VERLINDENS ELECTRICAL SERVICE (WA)	SUPPLY POWER TO 15 MARQUEES FOR BKB CENTRE OPENING (SATURDAY 11 AUGUST 2018).	<u>.</u>	1,413.50	
EFT31084	14/09/2018	WARRICKS NEWSAGENCY	STATIONERY FOR SHIRE ADMIN.	1		391.26
INV 51264	17/08/2018	WARRICKS NEWSAGENCY	STATIONERY FOR SHIRE ADMIN.	1	391.26	
EFT31085	14/09/2018	WESTERN AUSTRALIAN LOCAL GOVERNMENT ASSOCIATION	WALGA 2018 LOCAL GOVERNMENT CONVENTION - ATTILA MENCSHELYI	1		13,892.00
INV I30726	64 15/08/2018	WESTERN AUSTRALIAN LOCAL GOVERNMENT ASSOCIATION	WALGA 2018 LOCAL GOVERNMENT CONVENTION - CHRIS ANTONIO	t	1,843.00	
INV 130726	72 15/08/2018	WESTERN AUSTRALIAN LOCAL GOVERNMENT ASSOCIATION	WALGA 2018 LOCAL GOVERNMENT CONVENTION - FOR CR JULIE WILLIAMS	3	1,475.00	
INV I30726	71 15/08/2018	WESTERN AUSTRALIAN LOCAL GOVERNMENT ASSOCIATION	WALGA 2018 LOCAL GOVERNMENT CONVENTION - JASON WHITEEAKER	1	1,592.00	
INV I30726	70 15/08/2018	WESTERN AUSTRALIAN LOCAL GOVERNMENT ASSOCIATION	WALGA 2018 LOCAL GOVERNMENT CONVENTION - ROB TINETTI	1	1,973.00	
	69 15/08/2018	WESTERN AUSTRALIAN LOCAL GOVERNMENT ASSOCIATION	WALGA 2018 LOCAL GOVERNMENT CONVENTION - MICHAEL RYAN	1	1,753.00	
	6815/08/2018	WESTERN AUSTRALIAN LOCAL GOVERNMENT ASSOCIATION	WALGA 2018 LOCAL GOVERNMENT CONVENTION - JOHN PROUD	1	1,355.00	
	6715/08/2018 6615/08/2018	WESTERN AUSTRALIAN LOCAL GOVERNMENT ASSOCIATION WESTERN AUSTRALIAN LOCAL	WALGA 2018 LOCAL GOVERNMENT CONVENTION - ATTILA MENCSHELYI WALGA 2018 LOCAL GOVERNMENT CONVENTION -		2,128.00	
	65 15/08/2018	WESTERN AUSTRALIAN LOCAL GOVERNMENT ASSOCIATION WESTERN AUSTRALIAN LOCAL	WALGA 2018 LOCAL GOVERNMENT CONVENTION - TERRY LITTLE WALGA 2018 LOCAL GOVERNMENT CONVENTION -	8 -	720.00	
114 1 130/20	0010/00/2010	GOVERNMENT ASSOCIATION	CHRIS DAVIDSON		120,00	
EFT31086	14/09/2018	WESTWIDE AUTO ELECTRICS AND AIR CONDITIONING	PN1201 WA HINO FLOCON N.008 - INSTRUMENT PANEL NOT WORKING, SPEEDO GOING HAYWIRE AND NEW BATTERY CONTINUALLY GOING FLAT AND HAVING TO JUMPSTART, TWO WAY SENDING NOT RECEIVING.	.1		1,023.00
INV 8069	31/07/2018	WESTWIDE AUTO ELECTRICS AND AIR CONDITIONING	PN1201 WA HINO FLOCON N.008 - INSTRUMENT PANEL NOT WORKING, SPEEDO GOING HAYWIRE AND NEW BATTERY CONTINUALLY GOING FLAT AND HAVING TO JUMPSTART, TWO WAY SENDING NOT RECEIVING.	i	1,023.00	





	8/09/2018 8:39:45PM		Shire of Northam	USE PAG	R: Kathy Scho E: 22	dz.
Cheque /EFT No	Date	Name	Invoice Description	Bank Code	INV Amount	Amount
EFT31087	14/09/2018	WHEATBELT NATURAL RESOURCE	MAINTENANCE OF NORTHAM CEMETERY	1		9,979.20
INV 0030094	1520/08/2018	MANAGEMENT WHEATBELT NATURAL RESOURCE MANAGEMENT	05/07/2018-2/08/2018 MAINTENANCE OF NORTHAM CEMETERY 07/08/2018-15/08/2018	ų –	2,851.20	
NV 0030094	1401/08/2018	WHEATBELT NATURAL RESOURCE MANAGEMENT	MAINTENANCE OF NORTHAM CEMETERY 05/07/2018-2/08/2018	1	7,128.00	
EFT31088	14/09/2018	WHEATBELT OFFICE & BUSINESS	INK CARTRIDGES FOR PRINTERS.	T		712.9(
NV 23840	17/08/2018	MACHINES WHEATBELT OFFICE & BUSINESS MACHINES	INK CARTRIDGES FOR PRINTERS.	Î.	712.90	
EFT31089	14/09/2018	WHEATBELT SAFETYWEAR	BOOTS ALLOWANCE FOR GLEN MCPHERSON	1	· · · ·	300.0
NV 8360	24/07/2018	WHEATBELT SAFET YWEAR	BOOTS ALLOWANCE FOR GLEN MCPHERSON	1	1.50,00	
NV 8405	15/08/2018	WHEATBELT SAFETYWEAR	BOOTS ALLOWANCE FOR RICHARD CAMPBELL	1	150.00	
EFT31090	26/09/2018	AUSTRALIA POST	POSTAGE FOR AUGUST 2018 - KILLARA & ADMIN.	1		827.78
NV AUGUS	5731/08/2018	AUSTRALIA POST	POSTAGE FOR AUGUST 2018 - KILLARA & ADMIN.	1	827.78	
EFT31091	26/09/2018	AUSTRALIAN SERVICES UNION	Payroll deductions	ĩ		51.8
INV DEDUC	T18/09/2018	AUSTRALIAN SERVICES UNION	Payroll deductions		51.80	
EFT31092	26/09/2018	AUSTRALIAN TAXATION OFFICE - PAYG	PAYG RUN WEEK END 18/09/2018	1		63,938.00
NV PAYRO	L20/09/2018	AUSTRALIAN TAXATION OFFICE - PAYG	PAYG RUN WEEK END 18/09/2018	1.	63,938.00	
EFT31093	26/09/2018	DUNNING INVESTMENTS PTY LTD	FUEL CHARGES FOR AUGUST 2018	1	100	23,604.0
NV AUGUS	5131/08/2018	DUNNING INVESTMENTS PTY LTD	FUEL CHARGES FOR AUGUST 2018	1	23,604.07	
EFT31094	26/09/2018	EASIFLEET	Payroll deductions	1		2,136.3
NV DEDUC	T18/09/2018	EASIFLEET	Payroll deductions		1,194.12	
NV DEDUC	T18/09/2018	EASIFLEET	Payroll deductions		942.19	
EFT31095	26/09/2018	SPECIALISED TREE SERVICE	TREE PRUNING, TREE REMOVAL & ASSOCIATED WORKS IN NORTHAM TOWNSITE - GORDON STREET AVENUE.	1		11,941.50





	8/09/2018 3:39:45PM		Shire of Northam		SER: Kathy Sch AGE: 23	olz
Cheque /EFT No	Date	Name	Invoice Description	Bank Code	INV Amount	Amount
NV 2914	14/09/2018	SPECIALISED TREE SERVICE	TREE PRUNING, TREE REMOVAL & ASSOCIATED WORKS IN NORTHAM TOWNSITE - GORDON STREET AVENUE.	1	11,941.50	
EFT31096 NV F2890	26/09/2018	WA HINO SALES & SERVICES WA HINO SALES & SERVICES	SUPPY ONE (1) NEW HINO 500 SERIES 1628 MEDIUM AUTO MODEL: FG8JJIA-WHU AS PER REFERENCE# VP95034 & QUOTE# QI7865*2 INCLUDING: WINDOW TINT CANVAS SEAT COVERS FIRST AID KIT DELIVERY & HANDOVER REPAIR DAMAGED CAMERA ON NEW HINO 500 N10759.	ı i	495.00	146,074.50
NV F2890	18/09/2018	WA HINO SALES & SERVICES.	SUPPY ONE (1) NEW HINO 500 SERJES 1628 MEDIUM AUTO MODEL: FG8JJ1A-WHU AS PER REFERENCE# VP95034 & QUOTE# Q17865*2 INCLUDING: WINDOW TINT CANVAS SEAT COVERS FIRST AID KIT DELIVERY & HANDOVER	-1	145,579.50	
EFT31097	26/09/2018	WRIGHT EXPRESS AUSTRALIA PTY LTD (PUMA ENERGY)	PUMA ACCOUNT AUGUST 2018.	ĺ.		749,85
NV AUGU:	ST31/08/2018	WRIGHT EXPRESS AUSTRALIA PTY LTD (PUMA ENERGY)	PUMA ACCOUNT AUGUST 2018.	ĩ	749.85	
EFT31098	28/09/2018	ANDY'S PLUMBING SERVICE	CALL OUT TO LEAKING TOILET AT RSL MEMEORIAL HALL. REPLACE CISTERN.	-1	_	1,743.50
NV A18102	2 11/09/2018	ANDY'S PLUMBING SERVICE	PLUMBING ISSUES AT UNITS 1, 4 AND 7 KURINGAL VILLAGE	Ţ.	616.00	
NV A18128	3 11/09/2018	ANDY'S PLUMBING SERVICE	CALL OUT TO REPAIR GAS OVEN NOT WORKING - TOWN HALL	1	220.00	
NV A18127	7 11/09/2018	ANDY'S PLUMBING SERVICE	CALL. CALL OUT TO LEAKING TOILET AT RSL MEMEORIAL HALL. REPLACE CISTERN.	Ŷ	687.50	
NV A18129	0 11/09/2018	ANDY'S PLUMBING SERVICE	CALLOUT TO UNBLOCK TOILET IN DISABLED TOILETS AT VISITORS CENTRE BUILDING.	J.	220,00	
EFT31099	28/09/2018	AVON PAPER SHRED	240LTR BIN PAPER SHRED FOR KILLARA	1		60,00





	18/09/2018 3:39:45PM		Shire of Northam		ER: Kathy Sch GE: 24	olz
Cheque /EFT No	Date	Name	Invoice Description	Bank Code	INV Amount	Amount
NV 51455	04/09/2018	AVON PAPER SHRED	240LTR BIN PAPER SHRED FOR KILLARA	1	60.00	÷
EFT31100	28/09/2018	AVON VALLEY ARTS SOCIETY (INC)	ART WORKS SOLD FOR COMMISSION	1		258,30
NV 000487	0010/09/2018	AVON VALLEY ARTS SOCIETY (INC)	ART WORKS SOLD FOR COMMISSION	1	258.30	
EFT31102	28/09/2018	AVON VALLEY TOYOTA	SUPPLY NEW TOYOTA HIACE - 14 SEATER AND TRADE	1		41,121.80
NV 4292	12/09/2018	AVON VALLEY TOYOTA	OF TOYOTA KILLARA4 SUPPLY NEW TOYOTA HIACE - 14 SEATER AND TRADE OF TOYOTA KILLARA4	1	41,121.80	
EFT31103	28/09/2018	AVON WASTE	OLD QUARRY ROAD LANDFILL SITE MONTHLY MANAGEMENT FOR 12 MONTH PERIOD JULY 2018 TO JUNE 2019	-1		83,717.51
NV 003065	3 31/08/2018	AVON WASTE	OLD QUARRY ROAD LANDFILL SITE MONTHLY MANAGEMENT FOR 12 MONTH PERIOD JULY 2018 TO	Э	46,317.52	
NV 30678	31/08/2018	AVON WASTE	JUNE 2019. RUBBISH COLLECTION FOR THE FORTNIGHT ENDING 31/08/2018.	1	37,399,99	
EFT31104	28/09/2018	AVONVALE EDUCATION SUPPORT CENTRE	EDUCATION PRIZES & DONATIONS 2018	1		200.00
NV 404	17/09/2018	AVONVALE EDUCATION SUPPORT CENTRE	EDUCATION PRIZES & DONATIONS 2018	1	200.00	
EFT31105	28/09/2018	BAKERS HILL PRIMARY SCHOOL	EDUCATION PRIZES & DONATIONS 2018	1		200,0
NV 1650	07/09/2018	BAKERS HILL PRIMARY SCHOOL	EDUCATION PRIZES & DONATIONS 2018	1	200.00	
EFT31106	28/09/2018	BEAUREPAIRES	REPAIR TO FLAT TYRE ON JOHN DEERE TRACTOR PN1408 - N11063.	1	-	417.56
NV 641013	5407/09/2018	BEAUREPAIRES	REPAIR TO FLAT TYRE ON JOHN DEERE TRACTOR PN1408 - N11063.	1	323,75	
NV 641006	8107/08/2018	BEAUREPAIRES	REPAIR TYRE ON BOMAG TYRE ROLLER	î.	93.81	
EFT31107	28/09/2018	BLACKWELL PLUMBING PTY LTD	ANNUAL TESTING OF RPZD - SPENCERS BROOK	. <u>1</u>		1,192.4
NV INV-18	2631/08/2018	BLACKWELL PLUMBING PTY LTD	ANNUAL TESTING OF RPZD - SPENCERS BROOK.	λ.	845.63	
NV INV-18	1-131/07/2018	BLACKWELL PLUMBING PTY LTD	Annual testing of RPZ		247.83	





	8/09/2018 :39:45PM		Shire of Northam		ER: Kathy Sche GE: 25	lz
Cheque /EFT No	Date	Name	Invoice Description	Bank Code	INV Amount	Amount
INV INV-182	2527/08/2018	BLACKWELL PLUMBING PTY LTD	REPAIR TO TAP IN MENS BASIN (HR) REPAIR TO LADIES TOILETS (HR)	1	99.00	
EFT31108	28/09/2018	BLOOMY'S FLORIST	FLOWERS FOR CARLY PARKER	1		80.00
INV 20215	06/09/2018	BLOOMY'S FLORIST	FLOWERS FOR CARLY PARKER	1	80.08	
EFT31109	28/09/2018	BOORLOO ABORIGINAL CULTURAL EXPERIENCE	PERFORMANCE AT THE OPENING OF THE BKB.	1	1.1	1,210.00
INV REF028	0 04/09/2018	BOORLOO ABORIGINAL CULTURAL EXPERIENCE	PERFORMANCE AT THE OPENING OF THE BKB.	ĩ	1,210.00	
EFT31110	28/09/2018	BUZZINROUND PTY LTD T/A BR COMMS	PABX PROGRAMMING CHANGES, TERINATION OF NETWORK & TELCO CABLES BETWEEN VISITORS CENTRE & BKB TESTED OK	1		1,596.65
INV 0000278	706/09/2018	BUZZINROUND PTY LTD T/A BR COMMS	PROGRAMMING CHANGES TO PHONE SYSTEM AT	1	674.85	
INV 0000278	516/08/2018	BUZZINROUND PTY LTD T/A BR COMMS	ADMIN & REPAIR AT DEPOT, WORK AT BKB & VIS CEN PABX PROGRAMMING CHANGES, TERINATION OF NETWORK & TELCO CABLES BETWEEN VISITORS CENTRE & BKB TESTED OK	1	921.80	
EFT31111	28/09/2018	CIVIC LEGAL	A PRACTICAL APPROACH LUNCH AND LEARN FOR	-1		231.00
INV 503981	15/08/2018	CIVIC LEGAL	CHERYL, GREENOUGH 01/08/2018 A PRACTICAL APPROACH LUNCH AND LEARN FOR CHERYL GREENOUGH 01/08/2018	1	231.00	
EFT31112	28/09/2018	COUNTRY COPIERS NORTHAM	VC COPIER SERVICE SEPTEMBER 2018	1		1,401.53
INV \$7147	04/09/2018	COUNTRY COPIERS NORTHAM	VC COPIER SERVICE SEPTEMBER 2018	1	1,401.53	
EFT31113	28/09/2018	COURIER AUSTRALIA	COURIER SERVICES VISITOR CENTER AND DEPOT	1		798,46
INV \$301319	06/07/2018	COURIER AUSTRALIA	COURJER SERVICES VISITOR CENTER AND DEPOT	1	712,21	
INV S301319	24/08/2018	COURIER AUSTRALIA	COURIER SERVICES ENG AUGUST 18	r	86.25	
EFT31114	28/09/2018	DAMIAN'S PLUMBING	VISITORS CENTRE - FIT NEW WATER METRE FOR RETIC	1		295,90
INV 3526	09/09/2018	DAMIAN'S PLUMBING	VISITORS CENTRE - FIT NEW WATER METRE FOR RETIC	1	295,90	
EFT31115	28/09/2018	DANIELS HEALTH SERVICES PTY LTD	BERNARD PARK TOILETS - SERVICING OF SHARPS SAFE JULY 2018	1		270.27





	/09/2018 39:45PM		Shire of Northam		ER: Kathy Scho FE: 26	olz.
Cheque /EFT No	Date	Name	invoice Description	Bank Code	INV Amount	Amount
INV 1683250	31/08/2018	DANIELS HEALTH SERVICES PTY LTD	BERNARD PARK TOILETS - SERVICING OF SHARPS SAFE	1	180.18	-
INV 1683252	31/08/2018	DANIELS HEALTH SERVICES PTY LTD	JULY 2018 WUNDOWIE PUBLIC TOILETS - SERVICING OF SHARPS AUGUST 2018	1	90.09	
	28/09/2018	DEREK PATERSON	RATES CREDIT REFUND FOR ASSESSMENT AT 58 LOT 4042 GRASS VALLEY NORTH ROAD SOUTHERN BROOK WA 6401	j		817,65
INV A1158	19/09/2018	DEREK PATERSON	RATES CREDIT REFUND FOR ASSESSMENT A1158 LOT 4042 GRASS VALLEY NORTH ROAD SOUTHERN BROOK WA 6401		817.65	
EFT31117	28/09/2018	DMC CLEANING	CLEANING OF VARIOUS SHIRE PROPERTIES FROM 01/08/2018 TO 31/08/2018.	1		5,294.12
INV SON012	27/08/2018	DMC CLEANING	CLEANING OF VARIOUS SHIRE PROPERTIES FROM 01/08/2018 TO 31/08/2018.	1	5,096.12	
INV SON011	13/08/2018	DMC CLEANING	SPECIAL CLEANING OF BERNARD PARK PUBLIC	1	198.00	
EFT31118		DOWNER EDI WORKS PTY LTD	FOR REMAINING WORKS NOT COMPLETED ON PREVIOUS PURCHASE ORDER 47370 - MITCHELL AVE ROAD SURFACING WORKS - SUPPLY AND LAY IPWEA AC10 75BLOW C320 ASPHALT @30MM, INCLUDING TACK COAT AS PER QUOTE 500.6383.04 FOR REMAINING WORKS NOT COMPLETED ON	1	89,471,64	89,471.64
			PREVIOUS PURCHASE ORDER 47370 - MITCHELL AVE ROAD SURFACING WORKS - SUPPLY AND LAY IPWEA AC10 75BLOW C320 ASPHALT @30MM, INCLUDING TACK COAT AS PER QUOTE 600.6383.04		69,17 Hon	
EFT31119	28/09/2018	e fire & safety	CHECKING OF EXIT SIGNS & REPLACE FAILED FITTINGS FOR VARIOUS BUILDINGS.	1		7.215.45
NV 0022448	422/08/2018	E FIRE & SAFETY	NORTHAM SPORT & REC ROUTINE FIRE PANEL TESTING FOR AUGUST 2018.	1	236,50	
NV 0022451	022/08/2018	E FIRE & SAFETY	NORTHAM TOWN HALL - FIRE DETECTION SYSTEM TESTED AUGUST 2018	Э,	162.80	
NV 0022457	322/08/2018	E FIRE & SAFETY	KILARRA. MONTHLY FIRE PANEL TESTING FOR AUGUST 2018.	1	532.40	
NV 0022518	329/08/2018	E FIRE & SAFETY	CALL OUT TO TOWN HALL TO ATTEND SITE TO REPAIR FIRE PANEL	3	415,25	





	8/09/2018 3:39:45PM		Shire of Northam		R: Kathy Scholz E: 27	
Cheque /EFT No	Date	Name	Invoice Description	Bank Code	INV Amount	Amount
INV 0022320	6231/07/2018	E FIRE & SAFETY	CHECKING OF EXIT SIGNS & REPLACE FAILED FITTINGS FOR VARIOUS BUILDINGS.	1	5,868.50	
EFT31120	28/09/2018	ELDERS LIMITED	20L DRUM OF GLYSOPHATE	1		586.30
INV C30853	9511/09/2018	ELDERS LIMITED	20L DRUM OF GLYSOPHATE	T	586,30	
EFT31121	28/09/2018	EXECUTIVE MEDIA PTY LTD	1/2 PAGE AD AND 1/2 PAGE EDITORIAL IN	1		1,800.00
NV 160005	23/08/2018	EXECUTIVE MEDIA PTY LTD	CARAVANNING WA WILDFLOWER SPRING FOCUS 1/2 PAGE AD AND 1/2 PAGE EDITORIAL IN CARAVANNING WA WILDFLOWER SPRING FOCUS	ĩ	1,800.00	
EFT31123	28/09/2018	GDR CIVIL CONTRACTING PTY LTD	FLOATING MACHINERY FROM KATRINE ROAD TO	1		825.00
INV 1391	31/08/2018	GDR CIVIL CONTRACTING PTY LTD	CHINGANNING ROAD. FLOATING MACHINERY FROM KATRINE ROAD TO CHINGANNING ROAD.	ı	825.00	
EFT31124	28/09/2018	GLENN STUART BEVERIDGE	CARRY OUT MAINTENANCE ON TIMBER SEATING IN CBD - INCLUDE STAINING, BOARD REPLACEMENT & SECURE FOOTINGS - 14 SEATS @ \$175.00 EACH.	1		3,484.00
INV 35	30/08/2018	GLENN STUART BEVERIDGE	INSTALLATION OF BARRIER AS GATE HAS BEENREMOVED FROM MORRELL STREET PARK (ICS80316)	1	264.00	
NV 36	30/08/2018	GLENN STUART BEVERIDGE	CARRY OUT MAINTENANCE ON TIMBER SEATING IN CBD - INCLUDE STAINING, BOARD REPLACEMENT & SECURE FOOTINGS - 14 SEATS @ \$175.00 EACH.	1	2,450.00	
NV 43	30/08/2018	GLENN STUART BEVERIDGE	REPAIR SHIRE BOUNDARY FENCE POST BETWEEN 42 & 44 CHARLES STREET, NORTHAM	1	330.00	
INV 31	20/09/2018	GLENN STUART BEVERIDGE	AVVA BUILDING. REPAIR STORM WATER PIPES ON BUILDING AND ROAD EDGE.	I.	440.00	
EFT31125	28/09/2018	HARRISON SARGEANT	YOUTH TRAVEL ALLOWANCE (OVERSEAS)	1		300.00
INV RR17/0	9/.17/09/2018	HARRISON SARGEANT	YOUTH TRAVEL ALLOWANCE (OVERSEAS)	1	300.00	
EFT31126	28/09/2018	HILLS CONCRETE PRODUCTS	CONCRETE DRAIN LIDS	Ŭ.	3 C	660.00
INV 9008	29/08/2018	HILLS CONCRETE PRODUCTS	CONCRETE DRAIN LIDS	ĩ	660.00	
EFT31127	28/09/2018	HOST AUTO REPAIRS	GRASS VALLEY 4.4 - ANNUAL SERVICE , MAINTENANCE, PARTS & LABOUR	Ĺ		668.0





Date: 28/09/2018 USER: Kathy Scholz Shire of Northam PAGE: 28 Time: 3:39:45PM Cheque /EFT INV Bank No Invoice Description Code Amount Date Amount Name GRASS VALLEY 4.4 - ANNUAL SERVICE, MAINTENANCE, INV 62371 31/08/2018 HOST AUTO REPAIRS 668.05 1 PARTS & LABOUR 28/09/2018 INTERFIRE AGENCIES PTY LTD T/A LOVETT 764.28 EFT31128 AMP KIT - 1000S 24VDC 60/100W WA FIRE T FAMILY TRUST INV INV-012420/08/2018 INTERFIRE AGENCIES PTY LTD T/A LOVETT AMP KIT - 1000S 24VDC 60/100W WA FIRE 764.28 1 FAMILY TRUST EFT31129 28/09/2018 IT VISION ELECTRONIC PAYSLIP LICENCE OFFER - AS QUOTED 2,798.59 а (ONLGOING FEE OF \$293.00 PER ANNUM AFTER INITIAL SETUP INV 30343 31/08/2018 ELECTRONIC PAYSLIP LICENCE OFFER - AS QUOTED 2,798.59 IT VISION 1 (ONLGOING FEE OF \$293.00 PER ANNUM AFTER INITIAL SETUP EFT31130 28/09/2018 IW PROJECTS oncept design and feasability study for the proposed Transfer 1 7.095.00 Station and Tip Shop - Old Quarry Road Waste Facility INV 997 31/08/2018 IW PROJECTS oncept design and feasability study for the proposed Transfer 7.095.00 Station and Tip Shop - Old Quarry Road Waste Facility 28/09/2018 EFT31131 1XOM OPERATIONS PTY LTD 920 DRUM CHLORINE GAS 1 2.960.10 INV 6012446 11/09/2018 IXOM OPERATIONS PTY LTD 920 DRUM CHLORINE GAS 2.960.10 EFT31132 28/09/2018 JAMES ROSS HITSERT CROSSOVER REBATE PAYMENT FOR 7 ATKINSON 800.00 STREET NORTHAM INV CK20072/20/07/2018 800.00 JAMES ROSS HITSERT CROSSOVER REBATE PAYMENT FOR 7 ATKINSON STREET NORTHAM 28/09/2018 JONES CONTRACTING PTY LTD SUPPLY 3100 TONNE OF GRAVEL @ \$11.00 PER TONNE EFT31133 7,311.15 FOR CHINGANNING ROAD. INV 3951 31/08/2018 JONES CONTRACTING PTY LTD SUPPLY 3100 TONNE OF GRAVEL @ \$11.00 PER TONNE ъ 7,311.15 FOR CHINGANNING ROAD. EFT31134 28/09/2018 KELLIE SLATER REIMBURSEMENT FOR POLICE CLEARANCE 49.00 INV 275537 07/08/2018 KELLIE SLATER REIMBURSEMENT FOR POLICE CLEARANCE 49.00 EFT31135 28/09/2018 KLEENWEST DISTRIBUTORS ASSORTED ITEMS FOR KILLARA Ű. 110.17 110.17 INV 0003308429/08/2018 KLEENWEST DISTRIBUTORS ASSORTED ITEMS FOR KILLARA





 Date:
 28/09/2018
 Shire of Northam
 USER:
 Kathy Scholz

 Time:
 3:39:45PM
 PAGE:
 29

Cheque /EFT No	Date	Name	Invoice Description	Bank Code	INV Amount	Amount
EFT31136	28/09/2018	LANDMARK	X 3 GAS BOTTLES TO NORTHAM TOWN HALL	1		467.00
INV 9009275	5523/08/2018	LANDMARK	REPLACEMENT GAS BOTTLE FOR SENIORS MEMORIAL HALL	)	107.00	
INV 9009320	0124/08/2018	LANDMARK	X 3 GAS BOTTLES TO NORTHAM TOWN HALL	1	360.00	
EFT31137	28/09/2018	MARKETFORCE	SATURDAY 28/07/2018 RFT FLOOD REPAIR (WEST) TENDER	ĩ		2,514,22
INV 23286	27/08/2018	MARKETFORCE	28/07/18 DISPOSAL OF PROPERTY AT 269 FITZGERALD STREET NORTHAM	1	526.00	
INV 23275	27/08/2018	MARKETFORCE	01/08/2018 PROPOSAL TO DISPOSE 269 FITZGERALD STREET NORTHAM	1	163.00	
INV 23274	27/08/2018	MARKETFORCE	01/08/2018 DISPOSAL OF PROPERTY	.1	180,93	
INV 23273	27/08/2018	MARKETFORCE	01/08/2018 RFT FLOOD REPAIRS	1	252.65	
INV 23284	27/08/2018	MARKETFORCE	SATURDAY 28/07/2018 RFT FLOOD REPAIR (WEST) TENDER	1	844.43	
INV 23285	27/08/2018	MARKETFORCE	SATURDAY 28/07/2018 - DISPOSAL OF PROPERTY (WEST)	1	547,22	
EFT31138	28/09/2018	MAYBERRY HAMMOND & CO	FURTHER CHARGES FOR DISBURSEMENT OF NORTHAM AERO CLUB LEASE	¥.	1000	869.0
INV 41567	22/08/2018	MAYBERRY HAMMOND & CO	FURTHER CHARGES FOR DISBURSEMENT OF NORTHAM AERO CLUB LEASE	1	462,00	
INV 41589	06/09/2018	MAYBERRY HAMMOND & CO	SPEEDWAY LEASE	1	407.00	
EFT31139	28/09/2018	METROCOUNT	TRAFFIC COUNTERS - METROCOUNT TRAFFIC MONITORING EQUIPMENT AS PER QUOTE#	T		17,143.5
INV INV026	6(03/09/2018	METROCOUNT	TRAFFIC COUNTERS - METROCOUNT TRAFFIC MONITORING EQUIPMENT AS PER QUOTE#	ĥ.	17,143,50	
EFT31140	28/09/2018	MICHELLE WINMAR	REIMBURSMENT FOR MEALS WHILE ATTENDING 3-5/09/2018, TRAINING 10-14/09/2018, TAXI FAIR 05/09/2018	1		263.3
INV 0200020	0007/09/2018	MICHELLE WINMAR	PURCHASE OF ART SUPPLIES FOR SCHOOL GROUP 11/09/2018	1	57.00	
INV MW18/0	0918/09/2018	MICHELLE WINMAR	REIMBURSMENT FOR MEALS WHILE ATTENDING 3-5/09/2018, TRAINING 10-14/09/2018, TAXI FAIR 05/09/2018	r	206.33	
EFT31141	28/09/2018	MIDALIA STEEL	50MM CAPS FOR SIGN POLE INSTALLATION (BOX)	Ĺ		24,4





	8/09/2018 :39:45PM		Shire of Northam		ER: Kathy Scho GE: 30	blz
Cheque /EFT No	Date	Name	invoice Description	Bank Code	INV Amount	Amount
INV 6201909	129/08/2018	MIDALIA STEEL	50MM CAPS FOR SIGN POLE INSTALLATION (BOX)	1	24.42	-
EFT31142	28/09/2018	MINT CIVIL PTY LTD T/AS IMMACU SWEEP	SWEEPING OF THE TOWN CENTRE FOOTPATHS 5 DAYS PER WEEK AS PER CONTRACT 5 OF 2014 FOR THE PERIOD 1ST JULY 2018 TO 5TH JANUARY 2019.	ļ		8,058.60
INV N1996	27/08/2018	MINT CIVIL PTY LTD T/AS IMMACU SWEEP	SWEEPING OF THE TOWN CENTRE FOOTPATHS 5 DAYS PER WEEK AS PER CONTRACT 5 OF 2014 FOR THE PERIOD 1ST JULY 2018 TO 5TH JANUARY 2019.	.t	4,029,30	
INV N1995	27/08/2018	MINT CIVIL PTY LTD T/AS IMMACU SWEEP	SWEEPING OF THE TOWN CENTRE FOOTPATHS 5 DAYS PER WEEK AS PER CONTRACT 5 OF 2014 FOR THE PERIOD 1ST JULY 2018 TO 5TH JANUARY 2019.	1	4,029.30	
EVT31143	28/09/2018	MOW MASTER TURF EQUIPMENT	SUPPLY & DELIVERY OF ONE MOW MASTER WR660 CRICKET PITCH ROLLER AS PER ATTACHED QUOTE. SPECIFICATIONS INCLUDED: REAR DRUM 900MM DIAMETER, A WALL THICINESS OF 25MM & IS FULLY MACHINED. ROLLER IS MOUNTED ON 60MM BEARINGS. FRONT ROLLERS ARE 2 SECTION, 10MM THICK & FULLY MACHINED. ROLLERS ARE MOUNTED ON 50MM BEARINGS. FRONT & REAR ROLLER SCRAPERS. UNIQUE HYDRAULIC STEERING. HUGE SUN SHADE, FULLY ADJUSTABLE ON BOTH HEIGHT & WIDTH. FULLY ADJUSTABLE SUSPENSION SEAT INCLUDING SWIVEL. EASY OPERATOR CONTROLS & SPEED SETTINGS. TOTAL DRY WEIGHT OF MACHINE 1370KG & 1960KG WATER FILLED PLUS OPERATOR. HYDRAULIC TRANSMISSION UP TO 9KM/HR ENGINE 25HP HONDA.	I		32,900,00





	28/09/2018 3:39:45PM		Shire of Northam		ER: Kathy Sche GE: 31	dz.
Cheque /EFT No	T Date	Name	Invoice Description	Bank Code	INV Amount	Amount
INIV 000553	30003/09/2018	MOW MASTER TURF EQUIPMENT	SUPPLY & DELIVERY OF ONE MOW MASTER WR660 CRICKET PITCH ROLLER AS PER ATTACHED QUOTE. SPECIFICATIONS INCLUDED REAR DRUM 900MM DIAMETER, A WALL THICINESS OF 25MM & IS FULLY MACHINED. ROLLER IS MOUNTED ON 60MM BEARINGS. FRONT ROLLERS ARE 2 SECTION, 10MM THICK & FULLY MACHINED. ROLLERS ARE MOUNTED ON 50MM BEARINGS. FRONT & REAR ROLLER SCRAPERS. UNIQUE HYDRAULIC STEERING. HUGE SUN SHADE, FULLY ADJUSTABLE ON BOTH HEIGHT & WIDTH. FULLY ADJUSTABLE SUSPENSION SEAT INCLUDING SWIVEL. EASY OPERATOR CONTROLS & SPEED SETTINGS. TOTAL DRY WEIGHT OF MACHINE 1370KG & 1960KG WATER FILLED PLUS OPERATOR. HYDRAULIC TRANSMISSION UP TO 9KM/HR. ENGINE 25HP HONDA.	1	32,900.00	
EFT31144	28/09/2018	MR NATURALLY CLEAN	AFTER HOURS SECURITY	1		1,100.00
NV INV-09	98930/08/2018	MR NATURALLÝ CLEAN	BASIC CLEAN OF POOL HOUSE AS PER EMAIL	1	165.00	
NV INV-09	98830/07/2018	MR NATURALLY CLEAN	1 OFF CLEAN OF NORTHAM TOWN HALL AS PER EMAIL	1	440.00	
NV INV-09	96917/08/2018	MR NATURALLY CLEAN	AFTER HOURS SECURITY	1	495.00	
FT31145	28/09/2018	NORTHAM & DISTRICTS LITTLE ATHLETICS	KIDSPORT FUNDING	ŧ		374.00
NV KS025	56819/09/2018	CENTRE NORTHAM & DISTRICTS LITTLE ATHLETICS CENTRE	KIDSPORT FUNDING	1	374.00	
FT31146	28/09/2018	NORTHAM AUTO ELECTRICS	205/75R17.5 TYERS X 4 TO BE FITTED 13 AUGUST 2018	3	1	986.40
	13/08/2018	NORTHAM AUTO ELECTRICS	205/75R17.5 TYERS X 4 TO BE FITTED 13 AUGUST 2018	Û	986.40	
NV Z8500	13/08/2018					

INV 1032308709/08/2018

INV 1032483115/08/2018

INV 1032090802/08/2018

NORTHAM MITRE 10 SOLUTIONS

NORTHAM MITRE 10 SOLUTIONS

NORTHAM MITRE 10 SOLUTIONS



23.25

140.00

45.36

Date: USER: Kathy Scholz 28/09/2018 Shire of Northam Time: 3:39:45PM PAGE: 32 Cheque /EFT INV Bank No Code Amount Date Invoice Description Name Amount INV 2018/017 19/07/2018 NORTHAM AVON DESCENT ASSOCIATION AVON DESCENT- SHIRE OF NORTHAM SUPPORT 2018 22.000.00 1 28/09/2018 1.300.00 EFT31148 NORTHAM BOWLING CLUB INC SENIOR SPORT FUNDING Ŧ INV 7105 05/09/2018 NORTHAM BOWLING CLUB INC SENIOR SPORT FUNDING 800.00 INV 7122 13/09/2018 NORTHAM BOWLING CLUB INC SENIOR SPORT FUNDING FOR ALLAN HICKS and CAROLE 200.00 KULLACK INV 7107 11/09/2018 SENIOR SPORT FUNDING FOR BRIAN SHEPHERD, GAYLE 300.00 NORTHAM BOWLING CLUB INC SHEPHERD and GILLIAN BEAZLEY 1 EFT31149 28/09/2018 NORTHAM COUNTRY CLUB INC SENIOR SPORT FOR BEVEREY YOUNG 500.00 03/09/2018 INV 2339 NORTHAM COUNTRY CLUB INC SENIOR SPORT FOR BEVEREY YOUNG 100.00 INV 2351 17/09/2018 NORTHAM COUNTRY CLUB INC SENIOR SPORT FUNDING FOR FRED BLECHYNDEN 100.00 INV 2353 17/09/2018 NORTHAM COUNTRY CLUB INC SENIOR SPORT FUNDING FOR OLIVER GRIFFITHS 100.00 INV 2352 17/09/2018 NORTHAM COUNTRY CLUB INC SENIOR SPORT FUNDING FOR PETER BEAZLEY 100.00 INV 2350 17/09/2018 NORTHAM COUNTRY CLUB INC SENIOR SPORT FUNDING FOR PAULINE BLECHYNDEN 1 100.00 236.50 EFT31150 28/09/2018 NORTHAM FAMILY PRACTICE PRE-EMPLOYMENT MEDICAL FOR TIM EDMONDS 1 INV 91534 19/08/2018 236,50 NORTHAM FAMILY PRACTICE PRE-EMPLOYMENT MEDICAL FOR TIM EDMONDS 90.00 EFT31151 28/09/2018 NORTHAM JUNIOR FOOTBALL KIDSPORT FOR NORTHAM JUNIOR FOOTBALL CLUB £ ASSOCIATION INV KS02521'07/09/2018 NORTHAM JUNIOR FOOTBALL KIDSPORT FOR NORTHAM JUNIOR FOOTBALL CLUB 1 90.00 ASSOCIATION EFT31152 28/09/2018 NORTHAM MITRE 10 SOLUTIONS BLOW MOLD TABLES (0.75M X 1.8M) PLUS DELIVERY 1 4.826.96 INV 1032051701/08/2018 NORTHAM MITRE 10 SOLUTIONS MAKITA BATTERY 18V 5AMP (FOR CORDLESS DRILL) 1 280.00 INV 1032101703/08/2018 NORTHAM MITRE 10 SOLUTIONS 1X LARGE BOTTLE HELIUM GAS FOR AVON RIVER 446.50 1



RETICULATION PARTS FOR BKB

VACUUM CLEANER

ENGRAVING MACHINE FOR ENGINEERING SERVICES.

PURCHASE OF KARCHER WD# PREMIUM WET & DRY



Date: 28/09/2018 USER: Kathy Scholz Shire of Northam PAGE: 33 Time: 3:39:45PM Cheque /EFT INV Bank No Code Amount Date Invoice Description Amount Name INV 1032078002/08/2018 RETICULATION PARTS FOR BKB 97.46 NORTHAM MITRE 10 SOLUTIONS 740,48 INV 1032420213/08/2018 NORTHAM MITRE 10 SOLUTIONS RETICULATION PARTS FOR HOOPER PARK. INV 1032426613/08/2018 NORTHAM MITRE 10 SOLUTIONS PAINT FOR NURSERY AT DEPOT 44.06 INV 1032441113/08/2018 BAGS OF CEMENT 27.75 NORTHAM MITRE 10 SOLUTIONS INV 1032484815/08/2018 NORTHAM MITRE 10 SOLUTIONS BAGS OF CEMENT 27.75 9.25 INV 1032484715/08/2018 NORTHAM MITRE 10 SOLUTIONS BAGS OF CEMENT "D" SIZE BATTERIES FOR LASER LEVEL INV 1032179506/08/2018 NORTHAM MITRE 10 SOLUTIONS 13.78 55.50 INV 1032081902/08/2018 NORTHAM MITRE 10 SOLUTIONS CEMENT INV 1032278009/08/2018 NORTHAM MITRE 10 SOLUTIONS JOINERS AND PVC PIPE FOR KERB CONNECTION 55.92 INV 1032036101/08/2018 NORTHAM MITRE 10 SOLUTIONS WIRE FASTNERS (CLIPS) 25.51 INV 1032578617/08/2018 NORTHAM MITRE 10 SOLUTIONS PLANTS FOR CITIZENSHIP CEREMONY 32.79 BLOW MOLD TABLES (0.75M X 1.8M) PLUS DELIVERY 1,470.00 INV 1032743722/08/2018 NORTHAM MITRE 10 SOLUTIONS INV 1032528216/08/2018 NORTHAM MITRE 10 SOLUTIONS KNEE PADS FOR PARKS AND GARDENS 37.62 INV 1032804624/08/2018 NORTHAM MITRE 10 SOLUTIONS RETICULATION PARTS FOR VISITORS CENTRE GARDENS 11.60 INV 1031808925/07/2018 NORTHAM MITRE 10 SOLUTIONS WATERING CANS FOR FLOCON 16.32 INV 1032900527/08/2018 NORTHAM MITRE 10 SOLUTIONS 5L OF OLIVE GREEN WATER BASED EXTERIOR PAINT 95.30 INV 1032554717/08/2018 NORTHAM MITRE 10 SOLUTIONS NETTING CLIPS 41.21 INV 1032488415/08/2018 NORTHAM MITRE 10 SOLUTIONS SURVEY PEGS AND GYMPIE 41.65 INV 1032966829/08/2018 NORTHAM MITRE 10 SOLUTIONS PALLET OF RAPID SET 510.00 INV 1032558717/08/2018 NORTHAM MITRE 10 SOLUTIONS 2 X BAGS OF LIME 76.50 6 X BAGS OF CEMENT INV 1032901427/08/2018 259,08 NORTHAM MITRE 10 SOLUTIONS EVENTS FOLDING TABLES INV 1033037431/08/2018 NORTHAM MITRE 10 SOLUTIONS VALVES BOXES AND BRASS FITTINGS 139.32 EFT31153 28/09/2018 NORTHAM SENIOR CITIZENS SOCIAL CLUB COMMUNITY GRANTS 2018/2019 1

INC

2.500.00



 Date:
 28/09/2018
 Shire of Northam

 Time:
 3:39:45PM

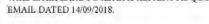
USER: Kathy Scholz PAGE: 34

Cheque /EFT No	Date	Name	Invoice Description	Bank Code	INV Amount	Amount
INV 7	13/09/2018	NORTHAM SENIOR CITIZENS SOCIAL CLUB INC	SENIOR SPORT FUNDING FOR JACK & MIRIAM HATT. FLORENCE HILLS, SUSAN MISSHULL	1	400.00	-
INV 3	07/09/2018	NORTHAM SENIOR CITIZENS SOCIAL CLUB	SENIOR SPORT FUNDING FOR SANDRA FERGUSON		100.00	
INV 4	07/09/2018	NORTHAM SENIOR CITIZENS SOCIAL CLUB	COMMUNITY GRANTS 2018/2019	1	1,250.00	
INV 5	07/09/2018	NORTHAM SENIOR CITIZENS SOCIAL CLUB	SENIOR CITIZENS ANNUAL CONTRIBUTION 2018/2019	1	750.00	
EFT31154	28/09/2018	OXTER SERVICES	BKB CENTRE CLEANING PRODUCTS - SCISSOR	1	1.0	1,149.91
INV 20200	04/09/2018	OXTER SERVICES	ARID WATERLESS URINAL CLEANER FOR BERNARD	1	457.80	
INV 20171	29/08/2018	OXTER SERVICES	BKB CENTRE CLEANING PRODUCTS - SCISSOR	1	627.86	
INV 20105	24/08/2018	OXTER SERVICES	VARIOUS PRODUCTS FOR USE AT PUBLIC TOILETS	1	64.25	
EFT31155	28/09/2018	PERFECT COMPUTER SOLUTIONS PTY LTD	WORK FOR 25/07/2018, 26/07/2018, 27/07/2018, 01/08/2018, 03/08/2018	1	1	3.772.50
INV 23922	23/08/2018	PERFECT COMPUTER SOLUTIONS PTY LTD	WORK FOR 07/08/2018, 09/08/2018, 10/09/2018, 13/08/2018 & 15/08/2018	1	807.50	
INV 23891	07/08/2018	PERFECT COMPUTER SOLUTIONS PTY LTD	WORK FOR 25/07/2018, 26/07/2018, 27/07/2018, 01/08/2018, 03/08/2018	1	2,965.00	
EFT31156	28/09/2018	PERTH ENERGY PTY LTD	ELECTRICTY CHARGES 182 FITZGERALD ST NORTHAM	1		245.90
INV 61148	01/10/2018	PERTH ENERGY PTY LTD	ELECTRICTY CHARGES 182 FITZGERALD ST NORTHAM	1	245.90	
EFT31157	28/09/2018	PERTH SAFETY PRODUCTS PTY LTD	W8-17-2B - ADVISORY SPEED SIGN L/H BEND - 65KM	1.		1,452.00
INV 0000835	6017/08/2018	PERTH SAFETY PRODUCTS PTY LTD	W8-17-2B - ADVISORY SPEED SIGN L/H BEND - 65KM	1	1,452,00	
EFT31158	28/09/2018	PFD FOOD SERVICES PTY LTD	212100 - HAND TOWLS	1	1.17	604.65
INV KL7819	2:29/08/2018	PFD FOOD SERVICES PTY LTD	212100 - HAND TOWLS	L	604.65	
EFT31159	28/09/2018	PLAYMASTER PTY LTD T/A BEEFMASTER STEEL FABRICATIONS	REPLACEMENT STRAP SWING SEAT	1		1.54.00
INV INV-03e	5618/09/2018	STEEL FABRICATIONS PLAYMASTER PTY LTD T/A BEEFMASTER STEEL FABRICATIONS	REPLACEMENT STRAP SWING SEAT.	ì	154.00	





Date: 28/09/2018 Time: 3:39:45PM		Shire of Northam		ER: Kathy Scho GE: 35	slz
Cheque /EFT No Date	Name	Invoice Description	Bank Code	INV Amount	Amount
EFT31160 28/09/2018	PRIMARIES OF WA PTY LTD	1 BUNDLE OF 1800 HIGH START PICKETS	1		79.09
INV 2520010010/08/2018	PRIMARIES OF WA PTY LTD	1 BUNDLE OF 1800 HIGH START PICKETS.	1	79.09	
EFT31161 28/09/2018	QUELLINGTON PROGRESS AND SPORTING	QUELLINGTON PROGRESS & SPORTING ASSOC. ANNUAL	1		3,300.00
INV RR17/09/17/09/2018	ASSOCIATION INC QUELLINGTON PROGRESS AND SPORTING ASSOCIATION INC	CONTRIBUTION 2018/2019 QUELLINGTON PROGRESS & SPORTING ASSOC. ANNUAL CONTRIBUTION 2018/2019	1	3,300.00	
EFT31162 28/09/2018	REGIONAL PHYSIOTHERAPY & SPORTS	SENIOR SPORT FUDNING FOR ROSEMARY LUKIN	ĩ		330.00
INV 0023907 06/09/2018	INJURY CLINIC & IN BALANCE FITNESS REGIONAL PHYSIOTHERAPY & SPORTS	SENIOR SPORT FUDNING FOR ROSEMARY LUKIN	1	110.00	
INV 0023888 06/09/2018	INJURY CLINIC & IN BALANCE FITNESS REGIONAL PHYSIOTHERAPY & SPORTS INJURY CLINIC & IN BALANCE FITNESS	SENIOR SPORT FUNDING FOR MARY DYER	9	110.00	
INV 0024929917/09/2018	REGIONAL PHYSIOTHERAPY & SPORTS INJURY CLINIC & IN BALANCE FITNESS	SENIOR SPORT FUNDING	1	110.00	
EFT31163 28/09/2018	RITECERT PTY LTD	PROVISION OF RELIEF BUILDING SURVEYOR SERVICES - PASSED ON HOURLY RATE AS PER QUOTE 10TH JULY 2018	-1		726.0
INV INV-004306/09/2018	RITECERT FTY LTD	PROVISION OF RELIEF BUILDING SURVEYOR SERVICES - PASSED ON HOURLY RATE AS PER QUOTE 10TH JULY 2018	1	726.00	
EFT31164 28/09/2018	RIVERGUM VALLEY LAVENDER	STOCK PURCHASES FOR VISITORS CENTRE.	1		151.0
INV 0000030321/08/2018	RIVERGUM VALLEY LAVENDER	STOCK PURCHASES FOR VISITORS CENTRE.	1	151.00	
EFT31165 28/09/2018	ROBERT JASON WILSON	REIMBURSEMENT FOR POLICE CLEARANCE	í		54,3
INV 2361457 11/09/2018	ROBERT JASON WILSON	REIMBURSEMENT FOR POLICE CLEARANCE	1	54.30	
EFT31166 28/09/2018	ROLSTEEL ENTERPRISES PTY LTD	NEW HINO 500 (N10759) - PH300 INSTEAD OF RING FEEDER, FIX UP FOR REDOING THE FRAME, FIT PH300 WIRE & AIR LANE TO REAR & REPAINT AS QUOTED IN FMAIL DATED 14/09/2018	τ		715.0







	28/09/2018 3:39:45PM		Shire of Northam		ER: Kathy Scho GE: 36	blz
Cheque /EFT No	Date	Name	Invoice Description	Bank Code	INV Amount	Amount
ENV 000136	1019/09/2018	ROLSTEEL ENTERPRISES PTY LTD	NEW HINO 500 (N10759) - PH300 INSTEAD OF RING FEEDER, FIX UP FOR REDOING THE FRAME, FIT PH300 WIRE & AIR LANE TO REAR & REPAINT AS QUOTED IN EMAIL DATED 14/09/2018.	ļ.	715.00	
EFT31167	28/09/2018	SHIRE OF GOOMALLING	LONG SERVICE LEAVE CONTRIBUTION FOR JOANNA	Ĵ.		1,740.21
NV 13171	21/08/2018	SHIRE OF GOOMALLING	BUEGGE LONG SERVICE LEAVE CONTRIBUTION FOR JOANNA BUEGGE.	i,	1,740,21	
EFT31168	28/09/2018	SOHAN ARIEL HAYES	MUSIC LICENCE FOR WELCOME VIDEO AT BKB CENTRE	1	-	550.00
INV 000001	5114/09/2018	SOHAN ARIEL HAYES	MUSIC LICENCE FOR WELCOME VIDEO AT BKB CENTRE	1	550.00	
EFT31169	28/09/2018	SOUTHERN CROSS AUSTEREO PTY LTD	AROUND THE TOWNS ADS AUGUST 2018-JUNE 2019	1		88.00
INV 707155	8931/08/2018	SOUTHERN CROSS AUSTEREO PTY LTD	AROUND THE TOWNS ADS AUGUST 2018-JUNE 2019	1	88.00	
EFT31170	28/09/2018	SPECIALISED TREE SERVICE	TREE PRUNING, TREE REMOVAL & ASSOCIATED	1		16,235.50
NV 2918	21/09/2018	SPECIALISED TREE SERVICE	TREE PRUNING, TREE REMOVAL & ASSOCIATED	1	14,744.00	
INV 2915	14/09/2018	SPECIALISED TREE SERVICE	TREE PRUNING, TREE REMOVAL & ASSOCIATED WORKS AT SPENCERS BROOK TOWNSITE.	1	1,491.50	1
EFT31171	28/09/2018	SPORTSPOWER NORTHAM	SPORTS BAG WITH EMBROIDERY PLUS BASKETBALL	1		120.00
NV 18-000	10(12/09/2018	SPORTSPOWER NORTHAM	SPORTS BAG WITH EMBROIDERY PLUS BASKETBALL	1	120,00	
EFT31172	28/09/2018	ST JOHN AMBULANCE AUSTRALIA	FIRST AID TRAINING FOR STAFF	1		265.60
NV FAINV	0006/09/2018	ST JOHN AMBULANCE AUSTRALIA	FIRST AID TRAINING FOR STAFF	i	132.80	
INV FAINV	0006/09/2018	ST JOHN AMBULANCE AUSTRALIA	FIRST AID TRAINING - TENAYA EWINGS AND JAIMIE JONES	1	132,80	
EFT31173	28/09/2018	ST JOSEPH'S CATHOLIC CHURCH	REFUND OF FEES PAID IN EXCESS FOR BUILDING	1		97.70
INV SN19/0	9%19/09/2018	ST JOSEPH'S CATHOLIC CHURCH	APPLICATION NO. 18165 REFUND OF FEES PAID IN EXCESS FOR BUILDING APPLICATION NO. 18165	1	.97.70	
EFT31174	28/09/2018	ST JOSEPH'S SCHOOL	EDUCATION PRIZES & DONATIONS 2018	ŧ.		770.00





	8/09/2018 8:39:45PM		Shire of Northam		ER: Kathy Scho GE: 37	olz:
Cheque /EFT No	Date	Name	Invoice Description	Bank Code	INV Amount	Amount
INV 1109201	811/09/2018	ST JOSEPH'S SCHOOL	EDUCATION PRIZES & DONATIONS 2018	1	220.00	
INV 1109201	811/09/2018	ST JOSEPH'S SCHOOL	EDUCATION FRIZES & DONATIONS 2018	1	550,00	
EFT31175	28/09/2018	SUSAN BURLEY	INSPECTION OF DRUMS FOR DRUMMUSTER COLLECTIONS ON THE 14TH & 21ST OF SEPTEMBER 2018.	1		319.94
INV 3	25/09/2018	SUSAN BURLEY	INSPECTION OF DRUMS FOR DRUMMUSTER COLLECTIONS ON THE 14TH & 21ST OF SEPTEMBER 2018.	1	319,94	
EFT31176	28/09/2018	TCS INSTRUMENTS	TRAFFIC COUNTER EQUIPMENT	τ		3,239.72
INV 1000332	2 12/09/2018	TCS INSTRUMENTS	TRAFFIC COUNTER EQUIPMENT	1	3,239.72	
EFT31177	28/09/2018	THE LIMES ORCHARD STAY - PT & JA PERKINS	6x Lime Cordial and marmalade	1		61,20
INV 0000094	1922/09/2018	THE LIMES ORCHARD STAY - PT & JA PERKINS	6x Lime Cordial and marmalade	1	61.20	
EFT31178	28/09/2018	THE WORKWEAR GROUP	#CATU2H - CAPE T-TOP - COBALT 2XL - SUE CONNELL.	1		112,15
INV 1078125	5303/09/2018	THE WORKWEAR GROUP	#CATU2H - CAPE T-TOP - COBALT 2XL - SUE CONNELL.	÷.	67.15	
INV 1080553	3906/09/2018	THE WORKWEAR GROUP	UNIFORM FOR MICHELLE WINMAR	- 1	45.00	
EFT31179	28/09/2018	THYLACINE DESIGN & PROJECT	INTERPRETIVE DESIGN - ABORIGINAL AND	ĩ		31,240.00
INV 2010290	0011/07/2018	MANAGEMENT THYLACINE DESIGN & PROJECT MANAGEMENT	ENVIRONMENTAL INTERPRETIVE CENTRE INTERPRETIVE DESIGN - ABORIGINAL AND ENVIRONMENTAL INTERPRETIVE CENTRE	3	31,240,00	
EFT31180	28/09/2018	VICTORIA WILLIAMS	PARKING - WA TOURISM CONFERENCE 2 DAYS	1		46.44
INV 46.44	06/09/2018	VICTORIA WILLIAMS	REIMBURSEMENT PARKING - WA TOURISM CONFERENCE 2 DAYS REIMBURSEMENT	1	46.44	
EFT31181	28/09/2018	VODAFONE	HARVEST BAN HOTLINE	1		69.30
INV 19111D	6106/08/2018	VODAFONE	HARVEST BAN HOTLINE	1	69.30	
EFT31182	28/09/2018	W.A. VOLUNTEER FIRE & RESCUE SERVICES	12 MONTH SPONSORSHIP	-1		150,00
INV IV00000	0004/09/2018	ASSOCIATION (INC.) W.A. VOLUNTEER FIRE & RESCUE SERVICES ASSOCIATION (INC.)	12 MONTH SPONSORSHIP	-1	150.00	





Date: 28/09/2018 USER: Kathy Scholz Shire of Northam Time: 3:39:45PM PAGE: 38 Cheque /EFT INV Bank No Invoice Description Code Amount Date Amount Name Relief Ranger duties for September (12 days @860.5/hr x 8 hours) EFT31183 28/09/2018 WA CONTRACT RANGER SERVICES Т 7.711.00 and on call (20 days@ \$50/day) INV 01680 04/09/2018 WA CONTRACT RANGER SERVICES PROVISION ON RANGER ON-CALL AND RELIEF RANGER. 2,508.00 FROM 9TH AUGUST TO 2ND SEPTEMBER 2018 INV 01744 16/09/2018 WA CONTRACT RANGER SERVICES Relief Ranger duties for September (12 days @\$60.5/hr x 8 hours) 5,203.00 1 and on call (20 days@ \$50/day) EFT31184 28/09/2018 WARRICKS NEWSAGENCY ASSORTED STATIONERY ITEMS FOR KILLARA 297.45 т INV AUGUST03/09/2018 WARRICKS NEWSAGENCY WEST AUSTRALIAN NEWSPAPER AND AVON VALLEY 90.70 ADVOCATE AUGUST 2018 INV KILLAR/03/09/2018 159.65 WARRICKS NEWSAGENCY ASSORTED STATIONERY ITEMS FOR KILLARA INV SNOO01/03/09/2018 WARRICKS NEWSAGENCY COPIES OF NEWSPAPERS FOR KILLARA AUGUST 2018 47.10 EFT31185 28/09/2018 WHEATBELT NATURAL RESOURCE Labour Hire for tree planting for river bank 4,400.00 1 MANAGEMENT INV 0030094703/09/2018 WHEATBELT NATURAL RESOURCE Labour Hire for tree planting for river bank. 4,400.00 MANAGEMENT EFT31186 28/09/2018 WHEATBELT OFFICE & BUSINESS HP OFFICEJET WIRELESS PORTABLE INKJET MFC Т 388.00 MACHINES PRINTER 250 INV 23908 05/09/2018 WHEATBELT OFFICE & BUSINESS HP OFFICEJET WIRELESS PORTABLE INKJET MFC 388.00 MACHINES PRINTER 250 1.080.00 EFI31187 28/09/2018 WHEATBELT PARTY AND EVENT HIRE Tables, chairs & urn (hire) 1 INV 1040 13/08/2018 WHEATBELT PARTY AND EVENT HIRE Tables, chairs & urn (hire) 1 1.080.00 EFT31188 28/09/2018 WHEATBELT SAFETYWEAR SAFETY BOOTS FOR RUSSELL FITZGERALD. 150.00 1 24/08/2018 INV 8420 WHEATBELT SAFETYWEAR SAFETY BOOTS FOR RUSSELL FITZGERALD. ì. 150.00 EFT31189 28/09/2018 WOOLFITT HOME IMPROVEMENTS & SUPPLY AND INSTALL THE FOLLOWING ITEMS AT 685.00 1 MAINTENANCE VISITORS CENTRE BUILDING AS PER QUOTE DATED 19/8/2018: PAPER TOWEL DISPENSER - DISABLED TOILET SOAP DISPENSER - STAFF TOILET PAPER TOWEL DISPENSER - SHOWER ROOM SOAP DISPENSER - SHOWER ROOM





	8/09/2018 3:39:45PM		Shire of Northam		ER: Kathy Scholz GE: 39	
Cheque /EFT No	Date	Name	Invoice Description	Bank Code	INV Amount	Amosmi
INV 56	06/09/2018	WOOLFITT HOME IMPROVEMENTS & MAINTENANCE	SUPPLY AND INSTALL 2 X REPLACMENT STAINLESS STEEL TOILET ROLL HOLDERS AT WUNDOWIE PUBLIC TOILETS.	<u>I</u>	260.00	
INV 56	06/09/2018	WOOLFITT HOME IMPROVEMENTS &	SUPPLY AND INSTALL REPLACEMENT TOILET ROLL	ΞŤ.	155.00	
INV 56	06/09/2018	MAINTENANCE WOOLFITT HOME IMPROVEMENTS & MAINTENANCE	HOLDER AT KATRINE PUBLIC TOILETS. SUPPLY AND INSTALL THE FOLLOWING ITEMS AT VISITORS CENTRE BUILDING AS PER QUOTE DATED 19/8/2018: PAPER TOWEL DISPENSER - DISABLED TOILET SOAP DISPENSER - STAFF TOILET PAPER TOWEL DISPENSER - SHOWER ROOM SOAP DISPENSER - SHOWER ROOM	J.	270.00	
EFT31190	28/09/2018	WUNDOWIE PRIMARY SCHOOL	EDUCATION PRIZES & DONATIONS 2018	1		200.00
INV 000091	13/09/2018	WUNDOWIE PRIMARY SCHOOL	EDUCATION PRIZES & DONATIONS 2018	1	200.00	
EFT3[19]	28/09/2018	WW SOUVENIRS GIFTS & HOMEWARES FTY	SOUVENIRS	1		553,9
INV 143972	22/08/2018	LTD WW SOUVENIRS GIFTS & HOMEWARES PTY LTD	SOUVENIRS	1	553.91	
EFT31192	28/09/2018	ZIPFORM	RATES NOTICE PRODUCTION 2018/2019	1		14,989.2
INV 183846	20/08/2018	ZIPFORM	RATES NOTICE PRODUCTION 2018/2019.	1	14,989.25	
35012	06/09/2018	SHIRE OF NORTHAM SOCIAL CLUB	Payroll deductions	1		125.0
INV DEDUC	T04/09/2018	SHIRE OF NORTHAM SOCIAL CLUB	Payroll deductions		125,00	
35013	06/09/2018	SYNERGY	WUNDOWIE SWIMMING POOL - 22/06/2018-17/08/2018	1		7,623.4
INV 811029	4723/08/2018	SYNERGY	WUNDOWIE SWIMMING POOL - 22/06/2018-17/08/2018	1	3,580,85	
INV 158509	7621/08/2018	SYNERGY	BAKERS HILL FIRE SHED- 22/06/2018-17/08/2018	1	157,65	
INV 293110	7320/08/2018	SYNERGY	BKB CENTRE- 22/06/2018-17/08/2018	T	1,788.25	
INV 916822	7523/08/2018	SYNERGY	WUNDOWIE TENNIS CLUB - 22/06/2018-17/08/2018	1	100.10	
INV 300677	0723/08/2018	SYNERGY	WUNDOWIE FOOTY CLUB - 22/06/2018-17/08/2018	1	156,40	





Date: 28/09/2018 Time: 3:39:45PM

Shire of Northam

USER: Kathy Scholz PAGE: 40

Cheque /EFT No Date	Name	Invoice Description	Bank Code	INV Amount	Amoun
INV 3706392323/08/2018	SYNERGY	WUNDOWIE TOWN HALL - 22/06/2018-17/08/2018	1	385.25	-
INV 4879640423/08/2018	SYNERGY	YOUTH ADVISORY COUNCIL (WUNDOWIE MENS SHED)- 22/06/2018-17/08/2018	ŀ	96.20	
NV 9626429923/08/2018	SYNERGY	MEDICAL CENTRE- 22/06/2018-17/08/2018	1	89.00	
NV 2886267421/08/2018	SYNERGY	CLACKLINE HALL- 22/06/2018-17/08/2018	1	92.05	
INV 9812925722/08/2018	SYNERGY	BAKERS HILL REC CENTRE- 22/06/2018-17/08/2018	A.	51.85	
INV 1603961221/08/2018	SYNERGY	CLACKLINE FIRE SHED- 22/06/2018-17/08/2018	-1	124.20	
INV 4449973023/08/2018	SYNERGY	WUNDOWIE LIBRARY - 22/06/-17/8/2018	- 1	737.40	
INV 3053076123/08/2018	SYNERGY	WUNDOWIE AGED ACCOMMODATION - 22/06/-17/8/2018	t	59.40	
NV 1422759523/08/2018	SYNERGY	WUNDOWIE OVAL - 26/06/2018 TO 23/08/2018	T	11.10	
NV 3619900323/08/2018	SYNERGY	WUNDOWIE OVAL PUMP 22/06/2018-17/08/2018	1	193.75	
35014 06/09/2018	WATER CORPORATION	WUNDOWIE POOL- 1/08/2018-31/08/2018	1		3,289.5
INV 9007927515/08/2018	WATER CORPORATION	OLD QUARRY RD REFUSE SITE- 1/07/2018-31/08/2018	1	76.51	
INV 9007868923/08/2018	WATER CORPORATION	TOILETS WUNDOWIE- 1/08/2018-31/08/2018	1	125,48	
NV 9007869123/08/2018	WATER CORPORATION	KINDERGARDEN- 1/08/2018-31/08/2018	1. L	108.51	
INV 9007869123/08/2018	WATER CORPORATION	WUNDOWIE LIBRARY- 1/08/2018-31/08/2018	1	92.65	
INV 9007871923/08/2018	WATER CORPORATION	WUNDOWIE DEPOT- 1/08/2018-31/08/2018	1	23.91	
INV 9007872223/08/2018	WATER CORPORATION	KURINGAL VILLAGE- 1/08/2018-31/08/2018	1	43.81	
NV 9007869123/08/2018	WATER CORPORATION	HALL- 1/08/2018-31/08/2018	4	285.92	
NV 9007868523/08/2018	WATER CORPORATION	WUNDOWIE POOL- 1/08/2018-31/08/2018	1	365.47	
NV 9007872323/08/2018	WATER CORPORATION	UNIT 8/410 KURINGAL - 1/08/2018-31/08/2018	1	251.72	
NV 9007872323/08/2018	WATER CORPORATION	UNIT 7/410 KURINGAL - 1/08/2018-31/08/2018	-1	246.18	
INV 9007872223/08/2018	WATER CORPORATION	UNIT 6/410 KURINGAL - 1/08/2018-31/08/2018	1	250.03	
INV 9007872223/08/2018	WATER CORPORATION	UNIT 5/410 KURINGAL - 1/08/2018-31/08/2018	- 1	250.87	
NV 9007872223/08/2018	WATER CORPORATION	UNIT 4/410 KURINGAL - 1/08/2018-31/08/2018	4	251.72	





Date: Time:	28/09/2018 3:39:45PM		Shire of Northam		ER: Kathy Sch GE: 41	olz
Cheque /I No	EFT Date	Name	invoice Description	Bank Code	INV Amount	Amoun
INV 9003	7872223/08/2018	WATER CORPORATION	UNIT 3/410 KURINGAL - 1/08/2018-31/08/2018	1	244.99	-
INV 900'	7872223/08/2018	WATER CORPORATION	UNIT 2/410 KURINGAL - 1/08/2018-31/08/2018	1	237.77	
INV 900	7872223/08/2018	WATER CORPORATION	KURINGAL VILLAGE- 1/08/2018-31/08/2018	1	228.53	
INV 900	7871823/08/2018	WATER CORPORATION	RESERVE 24266 BANKISA AVE WUNDOWIE19/6/2018-22/08/2018	1	205.51	
35015	26/09/2018	PETTY CASH	BKB PETTY CASH RECOUP 8/8/18 TO 5/9/18	- 1		124.70
NV BKI	B PET12/09/2018	PETTY CASH	BKB PETTY CASH RECOUP 8/8/18 TO 5/9/18	.1	124.70	
35016	26/09/2018	SHIRE OF NORTHAM	RATES - 182 FITZGERALD STREET NORTHAM (POP UP	1		4,080.62
INV JW	12/09/12/09/2018	SHIRE OF NORTHAM	SHOP) RATES - 182 FITZGERALD STREET NORTHAM (POP UP SHOP)	ĩ	4,080.62	
35017	26/09/2018	SHIRE OF NORTHAM SOCIAL CLUB	Payroll deductions	1		120.00
INV DEI	DUCT18/09/2018	SHIRE OF NORTHAM SOCIAL CLUB	Payroll deductions		120.00	
35018	26/09/2018	SYNERGY	STREET LIGHTS - 01/08/2018 - 06/09/2018	1		32,630.2
INV 035	3464124/08/2018	SYNERGY	HOOPER PARK ELECTRICITY23 JUNE TO 23/8/18	ĩ	272.95	
NV 1686	6149906/09/2018	SYNERGY	STREET LIGHTS - 01/08/2018 - 06/09/2018	1	23,753.75	
NV 792	1766205/09/2018	SYNERGY	GROUP ELETRICITY POWER BILL, 03/08/2018 - 05/09/2018	1	8,466,36	
INV 915:	2416403/08/2018	SYNERGY	AUXILLARY LIGHTING 28/07/2018 -27/08/2018	1	137.15	
35019	26/09/2018	TELSTRA CORPORATION	TELESTRA CHARGES TO 4TH AUGUST	1	100	9,178.82
NV 386-	4754812/08/2018	TELSTRA CORPORATION	HENRY ST OVAL ELECTRICITY USAGE 4TH AUGUST SERVICE TO 4TH SEPT	r.	72.32	
INV 902	6075012/08/2018	TELSTRA CORPORATION	TELESTRA CHARGES TO 4TH AUGUST	1	4,801.67	
NV 2000	0049020/08/2018	TELSTRA CORPORATION	BIGPOND BROADBAND 200 GB	Υ.	39.95	
NV 630	5302927/08/2018	TELSTRA CORPORATION	BAKERS HILL BUSHFIRE BRIGADE	1	49.02	
NV 2720	6008927/08/2018	TELSTRA CORPORATION	MOBILE & DATA PHONE BILL 28/08/2018	.ĭ	4,215.86	



Date: 28/09/2018 Time: 3:39:45PM

Shire of Northam

USER: Kathy Scholz PAGE: 42

Cheque /EFT No Date		Name Invoice Description		Bank Code	INV Amount	Amount	
35020 26	5/09/2018	WATER CORPORATION	JUBILEE OVALWATER BILL 09/07/2018 - 07/09/2018	1		2,324,09	
INV 9007871923	/08/2018	WATER CORPORATION	WUNDOWIE OVAL WATER ACCOUNT	ł	222.25		
INV 9007907203	/10/2018	WATER CORPORATION	WATER CHARGES 182 FITZGERALD ST NORTHAM	- L	402.26		
INV 9007948305	5/09/2018	WATER CORPORATION	STANDPIPE WATER BILL 03/07/2018 - 04/09/2018	Ĵ.	44.36		
INV 9007906710	/09/2018	WATER CORPORATION	OLD FIRE STATION WATER BILL 09/07/2018 - 07/09/2018	1	94.82		
INV 9008729705	5/09/2018	WATER CORPORATION	ADMIN BUILDING WATER BILL 04/07/2018 - 04/09/2018	1	234.30		
INV 9079097510	/09/2018	WATER CORPORATION	SES BUILDING WATER BILL 09/07/2018 - 04/09/2018	1	68.42		
INV 9007903710	/09/2018	WATER CORPORATION	TOWN HALL WATER BILL 06/07/2018 - 07/09/2018	1	210.72		
INV 9007909710	/09/2018	WATER CORPORATION	JUBILEE OVALWATER BILL 09/07/2018 - 07/09/2018	1	557.92		
INV 9007901710	/08/2018	WATER CORPORATION	PURSLOWE PARK 04/07/2018 - 07/09/2018	1	15.20		
INV 9007901105	5/09/2018	WATER CORPORATION	MORRELL STREET PARK WATER BILL 02/07/2018 - 04/09/2018	3	2.53		
INV 9007908110	0/09/2018	WATER CORPORATION	TRAFIC ISLAND WATER BILLS 09/07/2018 - 07/09/2018	T	10.14		
INV 9007901605	5/09/2018	WATER CORPORATION	RAILWAY MUSEUM WATER BILL 04/07/2018 - 04/08/2018	τ	153.29		
INV 9007908010	/08/2018	WATER CORPORATION	OLD POST OFFIC WATER BILL 09/07/2018 - 07/09/2018	.0	84.68		
INV 9007906910	/08/2018	WATER CORPORATION	OLD HEALTH CLINIC WATER BILL 09/07/2018 - 07/09/2018	L	67.54		
INV 9007908010	/09/2018	WATER CORPORATION	OLD GIRLS SCHOOL WATER BILL 09/07/2018 - 07/09/2018	0	66.94		
INV 9007946105	5/09/2018	WATER CORPORATION	STANDPIPE WATER BILL 03/07/2018 - 04/09/2018	1	44.36		
INV 9007948205	5/09/2018	WATER CORPORATION	STANDPIPE WATER BILL 03/07/2018 - 04/09/2018	.1	41.36		
35021 28	8/09/2018	GÁRY ARMSTRONG	CROSSOVER REBATE PAYMENT FOR LOT 247 JOSE ROAD BAKERS HILL	-1		800.00	
INV CK2408204	1/08/2018	GARY ARMSTRONG	CROSSOVER REBATE PAYMENT FOR LOT 247 JOSE ROAD BAKERS HILL	1	800.00		
35022 28	3/09/2018	SHIRE OF NORTHAM	RETENTION 2.5% OF TOTAL CONTRACT AMOUNT FOR CONTRACT 7 OF NAEIC - SHOWCASES	1		3,580.50	
INV IN11531907	7/09/2018	SHIRE OF NORTHAM	RETENTION 2.5% OF TOTAL CONTRACT AMOUNT FOR CONTRACT 7 OF NAEIC - SHOWCASES	1	3,580.50		





Date: 28/09/2018 Shire of Northam USER: Kathy Scholz PAGE: 43 Time: 3:39:45PM Cheque /EFT Bank INV No Invoice Description Code Amount Date Amount Name 35023 SYNERGY POWER BILL BKB CENTER 20/08/2018 -28/09/2018 SYNERGY 2.352.80 12/09/2018 2,352.80 INV 2931107312/09/2018 SYNERGY SYNERGY POWER BILL BKB CENTER 20/08/2018 -12/09/2018 35024 28/09/2018 WATER CORPORATION WATER BILL RECREATION CENTER 11/07/2018 - 11/09/2018 T 3,023.66 INV 9007904011/09/2018 WATER CORPORATION WATER BILL LIBRARY 10/07/2018 - 11/09/2018 ï 191.68 1.712.44 INV 9007909712/09/2018 WATER CORPORATION WATER BILL RECREATION CENTER 11/07/2018 - 11/09/2018 1 INV 9007903912/09/2018 WATER CORPORATION WATER BILL BKB CENTER 10/07/2018 - 11/09/2018 250.86 INV 9007908610/09/2018 WATER BILL KILLARA 09/07/2018 - 07/09/2018 WATER CORPORATION 868.68 DD12883.1 03/09/2018 WESTNET PTY LTD DNS MAIL RELAY RECURRING FOR THE PERIOD 31/7/2018 1 60.50 TO 31/07/2019 INV 1031495603/09/2018 WESTNET PTY LTD DNS MAIL RELAY RECURRING FOR THE PERIOD 31/7/2018 1 60.50 TO 31/07/2019 1 22.834.05 DD12897.1 04/09/2018 WA SUPER Payroll deductions INV SUPER 04/09/2018 WA SUPER Superannuation contributions 19,802.14 1,737.41 INV DEDUCT04/09/2018 WA SUPER Payroll deductions INV DEDUCT04/09/2018 WA SUPER Payroll deductions 88.39 INV DEDUCT04/09/2018 WA SUPER Payroll deductions 35.48 INV DEDUCT04/09/2018 WA SUPER Payroll deductions 237,33 INV DEDUCT04/09/2018 WA SUPER Payroll deductions 25.00 INV DEDUCT04/09/2018 WA SUPER Payroll deductions 475,00 INV DEDUCT04/09/2018 WA SUPER Payroll deductions 88.44 Payroll deductions 201.42 INV DEDUCT04/09/2018 WA SUPER INV DEDUCT04/09/2018 Payroll deductions 143.44 WA SUPER DD12897.2 04/09/2018 MACQUARIE SUPER MANAGER 1 147.02 Superannuation contributions 147.02 INV SUPER 04/09/2018 MACQUARIE SUPER MANAGER Superannuation contributions



	3/09/2018 :39:45PM		Shire of Northam		ER: Kathy Scho GE: 44	lz
Cheque /EFT No	Date	Name	Invoice Description	Bank Code	INV Amount	Amount
DD12897.3	04/09/2018	ESSENTIAL SUPER	Superannuation contributions	1		156.02
INV SUPER	04/09/2018	ESSENTIAL SUPER	Superannuation contributions	4	156.02	
DDI 2897.4	04/09/2018	ANZ SMART CHOICE SUPER (ONEPATH MASTERFUND)	Superannuation contributions	1		208.88
INV SUPER	04/09/2018	ANZ SMART CHOICE SUPER (ONEPATH MASTERFUND)	Superannuation contributions	1	208.88	
DD12897.5	04/09/2018	CBUS	Superannuation contributions	t		169.93
INV SUPER	04/09/2018	CBUS	Superannuation contributions	t	169.93	
DD12897.6	04/09/2018	PRIME SUPER	Payroll deductions	1		430,54
NV SUPER	04/09/2018	PRIME SUPER	Superannuation contributions	-1	310.39	
INV DEDUC	T04/09/2018	PRIME SUPER	Payroll deductions	1	120,15	
DD12897.7	04/09/2018	ONEPATH	Superannuation contributions	1		191.99
INV SUPER	04/09/2018	ONEPATH	Superannuation contributions	i.	191,99	
DD12897.8	04/09/2018	MEDIA SUPER	Superannuation contributions	1		173.01
INV SUPER	04/09/2018	MEDIA SUPER	Superannuation contributions	1	173.01	
DD12897.9	04/09/2018	UNISUPÉR	Superannuation contributions	i,		392.20
INV SUPER	04/09/2018	UNISUPER	Superannuation contributions	1	392,20	
DD12911.1	11/09/2018	BANKWEST	ROSS RAYSON MASTERCARD 24/7/18 TO 23/8/18	1		7,841.65
NV J WHIT	E.11/09/2018	BANKWEST	JASON WHITEAKER MASTERCARD 24/7/18 TO 23/8/18	.1	1,602,93	
INV B RUTT	E11/09/2018	BANKWEST	BRENDON RUTTER MASTERCARD 24/7/18 TO 23/8/18	1	160,26	
INV C YOUN	011/09/2018	BANKWEST	COLIN YOUNG MASTERCARD 24/7/18 TO 23/8/18	1	83.37	
INV C HUNT	11/09/2018	BANKWEST	CHADD HUNT MASTERCARD 24/7/18 TO 23/8/18	1	48.00	
INV C KLEY	M1/09/2018	BANKWEST	CLINTON KLEYNHANS MASTERCARD 24/7/18 TO 23/8/18	.1	936,46	
NV R RAYS	C11/09/2018	BANKWEST	ROSS RAYSON MASTERCARD 24/7/18 TO 23/8/18	1	5,010.63	





	/09/2018 39:45PM		Shire of Northam	USER: PAGE:	a second second	əlz
Cheque /EFT No	Date	Name	Invoice Description	Bank Code	INV Amount	Amount
DD12934.1	18/09/2018	WA SUPER	Payroll deductions	I		24,588.31
INV SUPER	18/09/2018	WA SUPER	Superannuation contributions	1	21,113.53	
INV DEDUCT	T18/09/2018	WA SUPER	Payroll deductions	1	1,754.32	
INV DEDUCT	T18/09/2018	WA SUPER	Payroll deductions	r	97.15	
INV DEDUCT	118/09/2018	WA SUPER	Payroll deductions	1	38.93	
INV DEDUCT	118/09/2018	WA SUPER	Payroll deductions	T.	601.08	
INV DEDUCT	F18/09/2018	WA SUPER	Payroll deductions	1	25.00	
INV DEDUCT	118/09/2018	WA SUPER	Payroll deductions	1	525.00	
INV DEDUCT	118/09/2018	WA SUPER	Payroll deductions	2	88.44	
INV DEDUCT	T18/09/2018	WA SUPER	Payroll deductions	1	201-42	
INV DEDUCT	T18/09/2018	WASUPER	Payroll deductions	1	143,44	
DD12934.2	18/09/2018	MACQUARIE SUPER MANAGER	Superannuation contributions	1		157.05
INV SUPER	18/09/2018	MACQUARIE SUPER MANAGER	Superannuation contributions	1.	157.05	
DD12934.3	18/09/2018	ESSENTIAL SUPER	Superannuation contributions	1		156.02
INV SUPER	18/09/2018	ESSENTIAL SUPER	Superannuation contributions	1	156.02	
DD12934.4	18/09/2018	ANZ SMART CHOICE SUPER (ONEPATH	Superannuation contributions	- 4		198.4
INV SUPER	18/09/2018	MASTERFUND) ANZ SMART CHOICE SUPER (ONEPATH MASTERFUND)	Superannuation contributions		198.48	
DD12934.5	18/09/2018	CBUS	Superannuation contributions	1	-	191,5
INV SUPER	18/09/2018	CBUS	Superannuation contributions	1	191.52	
DD12934.6	18/09/2018	PRIME SUPER	Payroll deductions	7		435.5
NV SUPER	18/09/2018	PRIME SUPER	Superannuation contributions	- T	313.97	
NV DEDUCT	F18/09/2018	PRIME SUPER	Payroll deductions	1	121.54	





	/09/2018 39:45PM		Shire of Northam	USER: F PAGE: 4	Kathy Scho 16	lz:
Cheque /EFT No	Date	Name	Invoice Description	Bank Code Ai	INV mount	Amount
DD12934.7	18/09/2018	ONEPATH	Superannuation contributions	1		192.07
NV SUPER	18/09/2018	ONEPATH	Superannuation contributions	4	192,07	
DD12934.8	18/09/2018	MEDIA SUPER	Superannuation contributions	- "L		148.30
NV SUPER	18/09/2018	MEDIA SUPER	Superannuation contributions	1	148,30	
DD12934.9	18/09/2018	UNISUPER	Superannuation contributions	1		392,20
NV SUPER	18/09/2018	UNISUPER	Superannuation contributions	4	392,20	
DD12897.10	04/09/2018	AUSTRALIAN SUPER PTY LTD	Payroll deductions	1		2,475.48
NV SUPER	04/09/2018	AUSTRALIAN SUPER PTY LTD	Superannuation contributions	1 2	,377,59	
NV DEDUC	T04/09/2018	AUSTRALIAN SUPER PTY LTD	Payroll deductions	1	97.89	
DD12897.11	04/09/2018	REST INDUSTRY SUPER	Superannuation contributions	1		965,87
NV SUPER	04/09/2018	REST INDUSTRY SUPER	Superannuation contributions	ū. –	965.87	
DD12897.12	04/09/2018	IOOF PORTFOLIO SERVICE	Superannuation contributions	1		186.37
NV SUPER	04/09/2018	SUPERANNUATION FUND IOOF PORTFOLIO SERVICE SUPERANNUATION FUND	Suparamutation contributions	1	186.37	
DD12897.13	04/09/2018	(THE QUEENSLAND LOCAL GOVERNMENT	Superannuation contributions	1		522.64
NV SUPER	04/09/2018	SUPERANNUATION BOARD) LG SUPER (THE QUEENSLAND LOCAL GOVERNMENT SUPERANNUATION BOARD) LG SUPER	Superannuation contributions	r.	522.64	
DD12897.14	04/09/2018	AMP LIFE LIMITED	Superannuation contributions	))	10.00	567,21
NV SUPER	04/09/2018	AMP LIFE LIMITED	Superannuation contributions	1	567.21	
DD12897.15	04/09/2018	NETWEALTH SUPERANNUATION	Superannuation contributions	1		263,76
NV SUPER	04/09/2018	NETWEALTH SUPERANNUATION	Superannuation contributions	1	263,76	
DD12897.16	04/09/2018	SUNSUPER	Superannuation contributions	°́́Г		789.25





	/09/2018 39:45PM		Shire of Northam	US PA	ER: Kathy Sche GE: 47	lz
Cheque /EFT No	Date	Name	Invoice Description	Bank Code	INV Amount	Amount
INV SUPER	04/09/2018	SUNSUPER	Superannuation contributions	1	789.25	1
DD12897.17	04/09/2018	HOSTPLUS SUPER	Superannuation contributions	1		612.40
INV SUPER	04/09/2018	HOSTPLUS SUPER	Superannuation contributions	1	612.40	
DD12934.10	18/09/2018	AUSTRALIAN SUPER PTY LTD	Payroll deductions	Ĺ		2,395.56
INV SUPER	18/09/2018	AUSTRALIAN SUPER PTY LTD	Superannuation contributions	1	2,315.65	
INV DEDUC	F18/09/2018	AUSTRALIAN SUPER PTY LTD	Payroll deductions	Ú.	79.91	
DD12934.11	18/09/2018	REST INDUSTRY SUPER	Superannuation contributions	1		966.96
INV SUPER	18/09/2018	REST INDUSTRY SUPER	Superannuation contributions	1	966.96	
DD12934.12	18/09/2018	IOOF PORTFOLIO SERVICE SUPERANNUATION FUND	Superannuation contributions	1		209,55
INV SUPER	18/09/2018	IOOF PORTFOLIO SERVICE SUPERANNUATION FUND	Superannuation contributions	- )	209.55	
DD12934.13	18/09/2018	(THE QUEENSLAND LOCAL GOVERNMENT	Superannuation contributions	-1		522.64
INV SUPER	18/09/2018	SUPERANNUATION BOARD) LG SUPER (THE QUEENSLAND LOCAL GOVERNMENT SUPERANNUATION BOARD) LG SUPER	Superannuation contributions	1	522.64	
DD12934.14	18/09/2018	AMP LIFE LIMITED	Superannuation contributions	1		699.11
INV SUPER	18/09/2018	AMP LIFE LIMITED	Superannuation contributions	1	699,11	
DD12934.15	18/09/2018	NETWEALTH SUPERANNUATION	Superannuation contributions	i,		263.70
INV SUPER	18/09/2018	NETWEALTH SUPERANNUATION	Superannuation contributions	, î	263.76	
DD12934.16	18/09/2018	SUNSUPER.	Superannuation contributions	1		793,53
INV SUPER	18/09/2018	SUNSUPER	Superannuation contributions	1	793,53	
DD12934.17	18/09/2018	HOSTPLUS SUPER	Superannuation contributions	1		727.50
INV SUPER	18/09/2018	HOSTPLUS SUPER	Superannuation contributions	1	727.50	



1 Total MUNI FUND



Date: 28/09/2018 Time: 3/39.45PM	Shire of Northam		R: Kathy Scho E: 48	12,
Cheque /EFT No Date Name	involce Description	Bank Code	INV Amount	Ámosmi
REPORT TOTALS				
Bank Code Bank Name	TOTAL			

1,358,612.93

1,358,612.93





# Attachment 2

Payment dates 1st of September 2018 to 30th September 2018

• Municipal Fund payment cheque numbers 35012 to 35024 Total \$69,253.43.

Electronic Funds Transfer

• Municipal Fund EFT30942 to EFT31192 Total \$1,217,332.66.

Direct Debits Total \$72,026.84.

All have been made in accordance with delegated authority reference number (M/F/F/Regs LGA 1995 S5.42).

Month	Cheques		EFT Payments Direct Debits F		Payroll		Total Payments		
	201	8/2019	2018/2019	201	8/2019	201	8/2019	201	8/2019
July	\$	72,564.23	\$1,848,659.36	\$	68,661.59	\$	521,361.23	\$2	,511,246.41
August	\$	73,252.00	\$1,707,947.87	\$	66,864.84	\$	416,983.90	\$2	,265,048.61
September	\$	69,253.43	\$1,217,332.66	\$	72,026.84	\$	431,114.04	\$1	,789,726.97
October								\$	-
November								\$	-
December								\$	-
January								\$	-
February								\$	-
March								\$	-
April								\$	-
May								\$	-
June								\$	-
Total		\$215,069.66	\$4,773,939.89		\$207,553.27	\$	1,369,459.17	\$	6,566,021.99

The Following table presents all payments made for the month from Council credit cards paid by direct debit 12911.1

Summary Credit Card Payments	\$	Total
Executive Manager Engineering Services		
CALTEX SWAN VIEW 22/7/18	112.03	
M.A.L. AUTOMOTIVES WUNDOWIE BUS YEARLY INSPECTION	195.15	
SAI GLOBAL ASSET MANAGEMENT STANDARDS	257.90	
LINKEDIN	39.99	
WHEATBELT HEALTH NETWORK - RUSSSEL FITZGERALD - WORKERS	76.30	
COMPENSATION		
SUBWAY NORTHAM STAFF LUNCH AT LESSON LEARNT WORKSHOP	99.90	
COLES 0492 - DRINKS FOR STAFF LUNCH AT LESSON LEARNT WORKSHOP	6.00	
NORTHAM BUILDING SUPPLIES - GIFT VOUCHER -GAVERN PETERSON	100.00	
COLES - STAFF BBQ DEPARTING STAFF GAVIN PETERSON	49.19	936.46



Summary Credit Card Payments	\$	Total
CESM		
AUTOPRO NORTHAM - CLEANING PRODUCTS	118.95	
EOT TRAINING - WHITE CARD	41.31	160.26
Executive Manager Corporate Services		
MICROSOFT OFFICE 365 BUSINESS MONTHLY CHARGES	83.37	83.37
Executive Manager Community Services		
COLOPHON FOUNDRY - WEBPAGES	293.70	
BUNNINGS BINS, CLEANING EQUIPMENT	128.28	
FACEBOOK -MARKETEING AND PROMOTION	586.44	
FACEBOOK -MARKETEING AND PROMOTION	10.67	
KENNARDS HIRE	508.00	
NORTHAM BUILDING SUPPLIES - POWER CORDS AND BOARDS	92.40	
NORTHAM BUILDING SUPPLIES -SHADE CLOTH AND TAPES	41.57	
NORTHAM BUILDING SUPPLIES -SHADE CLOTH AND TAPES	31.07	
NORTHAM BUILDING SUPPLIES -GAS CYLINDER AND GAS EXCHANGE	73.50	
KENNARDS HIRE	1299.00	
AGED AND COMMUNITY SERVICES - TRAINING NICOLE HAMPTON	1560.00	
TOWN TEAM MOVEMENT MOUNT HAWTHORN	386.00	5,010.63
Executive Manager Development Services		
AUTO PRO NORTHAM FUEL ADDITIVE	48.00	48.00
Chief Executive Officer		
SUBWAY LG PROFESSINAL MEETING	143.00	
PRINT HALL -LG WEEK - CEO AND ELECTED MEMBERS MEALS REIMBURSED	715.00	
PRINT HALL -LG WEEK - CEO AND ELECTED MEMBERS DRINKS	202.00	
HILTON PARMELIA PERTH - REFRESHMENTS	40.60	
GRAMERCY BAR & KITCHEN - REFRESHMENTS	457.50	
SFS PCEC 5189 3/8/18 REFRESHMENT	10.50	
WILSON PARKING PERTH 18/8/18	8.06	
FOREIGN TRANSACTION FEES	8.66	
FOREIGN TRANSACTION FEES	17.61	1602.93
Total Credit Card Expenditure		\$ 7,841.65



CERTIFICATION OF THE PRESIDENT

I hereby certify that this schedule of account covering vouchers and electronic fund transfer payments as per above and totalling \$1,789,726.97 was submitted to the Ordinary Meeting of Council on Wednesday, 17 October 2018.

CERTIFICATION OF THE PRESIDENT

CERTIFICATE OF THE CHIEF EXECUTIVE OFFICER

This schedule of accounts paid covering vouchers \$1,789,726.97 was submitted to each member of the Council on Wednesday, 17 October 2018, has been checked and is fully supported by vouchers and invoices which are submitted herewith and which have been duly certified as to the receipt of goods and the rendition of services and as to prices, computations and casting and the amounts shown are due for payment.

\_ CHIEF EXECUTIVE OFFICER



10/0	Financial Statement for the	noriad anding 20 Sar	stambar 2010
12.4.2		Denou enunu so ser	

Address:	N/A
Owner:	N/A
Applicant:	N/A
File Reference:	2.1.3.4
Reporting Officer:	Zoe Maconald
	Accountant
Responsible Officer:	Colin Young
	Executive Manager Corporate Service
Officer Declaration of	Nil
Interest:	
Voting Requirement:	Simple Majority
Press release to be	No
issued:	

### BRIEF

For Council to receive the Financial Statement for the period ending 30 September 2018.

### ATTACHMENTS

Attachment 1: Financial Statement for the period ending 30 September 2018.

### BACKGROUND / DETAILS

The reporting of monthly financial information is a requirement under section 6.4 of the Local Government Act 1995, and Regulation 34 of the Local Government (Financial Management) Regulations.

The Statement of Financial Activity for the period ending 30th September 2018 is included as Attachment 1 & 2 to this Agenda and includes the following reports:

- Statement of Financial Activity;
- Operating Statements;
- Balance Sheet;
- Acquisition of Assets;
- Disposal of Assets;
- Information on Borrowings;
- Reserves;
- Net Current Assets;
- Rating Information



The report includes a summary of the financial position along with comments relating to the statements. If Councillors wish to discuss the report contents or any other matters relating to this please contact Council Finance staff prior to the meeting.

# Notes to the Financial Statements

### **Operating Income**

- 1. General purpose funding is under budget 3.43% predominantly due to the timing of interest income, \$19,075.
- 2. Recreation & culture is under budget by \$146,976. This is due to the timing of grant funding associated with the town hall render \$58,450, this revenue was budgeted to be received in the 17/18 financial year, as such it will be amended as part of the budget review process, less the timing of the NSRF grant claim of \$210,000.
- 3. Transport is over budget by \$153,828, due to the timing of the Mains Road Direct Grant of \$74,368 and RRG Grant of \$91,761.
- 4. Economic Services is under budget 13.21% predominantly due to the timing of the Avon decent festival grant funding of \$27,000.

### Operating Expenditure

- 5. Governance is under budget by \$98,008 due to
  - Governance salaries are under by \$9,566
  - Insurance timing of \$36,746
  - Consultants of \$27,956
  - Advertising of \$7,447
  - Depreciation of \$11,856
- 6. General Purpose Funding is under budget by \$21,810 due to valuations of \$7,713 and legal costs recoverable of \$14,913.
- 7. Law and Order is under by \$120,331 due to the following
  - Brigades expenses of \$32,774
  - Fire Hazard Reduction \$4,500
  - Crime Prevention of \$3,750
  - Depreciation of \$56,472
  - The timing of dog pound management of \$7,818
  - ESL operating grant of \$6,398
- 8. Education and Welfare are under by \$39,758 due to depreciation timing of \$22,485, consumables of \$2,878, Killara building maintenance of \$7,363 and the Senior Memorial Hall of \$6,083.
- 9. Community amenities is under budget \$162,218, due predominantly to the timing of rubbish site maintenance, \$63,600 being brought to account. Other items under budget include
  - Regional verge bins \$5,324
  - Flood mitigation of \$7,522
  - Depreciation of \$15,339
  - Consultants of \$12,498



- Municipal Inventory of \$3,750
- Town Planning salaries \$5,282
- Cemetery maintenance \$5,621
- Public conveniences \$4,199
- Avon Mall maintenance \$5,100
- Drainage Management \$4,274
- Town pool aerators \$4,177
- 10. Recreation and Culture is under budget by \$492,558. This includes the following
  - Depreciation is under \$269,160
  - Wundowie Hall is under by \$5,003
  - Northam Pool Electricity \$9,471
  - Northam Pool Operating expenses by \$6,834
  - Rec Centre salaries \$12,027
  - Parks and Gardens \$71,508
  - Progress and community \$23,100
  - Wundowie Oval \$9,249
  - Northam Library building \$6,253
  - Northam Library staff costs \$5,685
  - Wundowie Library building maintenance \$4,372
- 11. Transport is under by \$647,953 of which depreciation is \$654,471.
- 12. Economic Services is under budget by \$129,792 due to the timing of the Chamber of Commerce expense of \$127,000
- 13. Other property and services is under budget by \$88,142 predominantly Insurance \$45,260, Annual leave of \$21,672, Training of \$10,255 and salaries and superannuation of \$15,148.

# Operating Income by Nature and Type

- 14. Operating Grants are over budget \$89,398 due to the items disclosed at points 2 & 3 above.
- 15. Fees and charges are under by \$65,884 which is covered in point 4 above together with CHSP client fees of \$20,637, Planning fees of \$12,275, building fees of \$11,912.
- 16. Other revenue is under budget by \$28,431, due to the timing of the Northam branding funding strategy of \$25,000.

# Operating Expenditure by Nature and Type

- 17. Employee costs are over budget \$7% due to a higher concentration on maintenance works than budgeted, offset capital works.
- 18. Materials and contracts is under budget 42% due to the timing of items presented below;
  - Rubbish site Maintenance \$32,159
  - Parts and Repairs \$29,715
  - Festival and Events \$22,662
  - Road Maintenance \$43,661, budget timing requires adjusting
  - Verge Maintenance \$20,916



- Parks and Gardens and Reserves \$25,000
- 19. Depreciation is yet to be brought to account
- 20. Insurance is under budget due to the timing of the insurance payments.
- 21. Other expenditure is under budget by \$97,015, predominantly due to the expense for area promotion of the Northam Chamber of Commerce.

# Non Operating Grants subsidies and Contributions

22. Non-operating grants are under budget by \$55,221, as detailed in operating income, item 3 above, offset against the Town Hall render grant income received.

# CONSIDERATIONS

Strategic Community / Corporate Business Plan

Theme Area 6: Governance & Leadership.

Outcome 6.3: The Shire of Northam council is a sustainable, responsive, innovative and transparent organisation.

Financial / Resource Implications

The Financial Statements have been prepared in accordance with Council's 2018/19 Budget.

Legislative Compliance Section 6.4 and 6.26(2)(g) of the Local Government Act. Local Government (Financial Management) Regulations 1996.

Policy Implications Nil.

Stakeholder Engagement / Consultation N/A.

Risk Implications Nil.

# **OFFICER'S COMMENT**

Nil.

RECOMMENDATION

That Council receive the Financial Statements, prepared in accordance with the Local Government (Financial Management) Regulations, for the periods ending 30 September 2018.



# Attachment 1

	ham
SHIRE OF NO	ORTHAM
MONTHLY STATEMENT OF	FINANCIAL ACTIVITY
FOR THE PERIOD ENDING	30 SEPTEMBER 2018
	Page
Statement of Financial Activity	2 to 4
Notes to and Forming Part of the Statement	
1 Acquisition of Assets	5 to 8
<ul><li>2 Disposal of Assets</li><li>3 Information on Borrowings</li></ul>	9 to 10 11
4 Reserves	12
5 Net Current Assets 6 Rating Information	13 14





SHIRE OF NORTHAM STATEMENT OF FINANCIAL ACTIVITY FOR THE PERIOD ENDING 30 SEPTEMBER 2018

5.03.1/2	A.I.	NATI	holon.

ADDA DO T NOW	t todam.	NOTE	18/19	Ytd	18/19	Variances Actuals to	Variance Actuals I
Operating			Budget S	Budget	Ytd Actual	Budget S	Budget %
Revenues			5	2	5	\$	%
				07.500	05 205	14 0000	in dans
Governance		1.1	35,400	27,589	25,766	(1,823)	(6.61%)
General Purpose F		1	2,195,476	555,586	536,511	(19,075)	(3.43%)
General Purpose F			10,109,614	9,939,920	9,925,046	(14,874)	(0.15%
Law, Order, Public	Safety		1,400,880	68,228	71,893	3,665	5.37%
Health	W.o.		81.000	39,390	27,954	(11.436)	(29.03%
Education and We	fare		1,335,198	322,504	318,501	(4,003)	(1.24%
Housing			44,568	11,139	9,386	(1,753)	(15.739
Community Amenit			2,648,293	1,713,206	1,719,268	6,062	0.35%
Recreation and Cu	lture	2	6,194,753	253,395	106,419	(146,976)	(58.00%
Transport		3	2,102,594	160,547	314,375	153,828	95,819
Economic Services		4	696,402	154,469	134,067	(20,402)	(13.219
Other Property and			60,200	15,045	21,434	6,389	42.479
Total Operating R	levenue		26,904,378	13,261,018	13,210,620	(50,398)	(0.38%
Expenses					- Section 1		
Governance		5	(1,306,014)	(385,589)	(287,581)	98,008	25,429
General Purpose P	unding	6	(283,705)	(70,471)	(48,661)	21,810	30.95%
Law, Order, Public	Safety		(1,265,540)	(324,553)	(204,222)	120.331	37.089
Health			(299,775)	(74.821)	(82,242)	(7,421)	(9.92%
Education and We	Ifare	8	(1,372,112)	(331,285)	(291,527)	39,758	12.009
Housing			(74,259)	(19,731)	(9,474)	10,257	51.999
Community Amenit	ies	9	(3.460,527)	(684,614)	(522,396)	162,218	23.69%
Recreation & Cultu		10	(4,606,921)	(1,114,106)	(621,549)	492,558	44.219
Transport		11	(5,498,594)	(1,357,037)	(709.064)	647.973	47.759
Economic Services		12	(2,689,610)	(684,959)	(555,167)	129,792	18.959
Other Property and		13	(27,141)	(133,066)	(44,924)	88,142	66.249
Total Operating E			(20,884,199)	(5,180,232)	(3,376,806)	1,803,426	34,819
Removal of Non-	Cash Items						
(Profit)/Loss on As	set Disposals		75,848	0	0	0	
Movement in Empl	ovee Benefit Provi	sions	0	0	(1,740)	(1,740)	
Depreciation on As		ny or	4,363,387	0	0	0	
Non Operating Ite			11.000.00		3		
Purchase Land He			0	0	0	0	
Purchase Land and			(1.899.240)	(434,536)	(140.131)	294,405	67.759
Purchase Plant an			(1.722.250)	(378.671)	(323,191)	55,480	14.659
Purchase Furniture			(76,776)	(1,125)	0	1.125	100.00
Purchase Bush Fir			(76,776)	(1,125)	0	1,125	100.00
Purchase Playgrou			ů.	0	0	0	
Purchase Infrastru		ds	(4,060,569)	(119.372)	(307.039)	(187,667)	(157.21
Purchase Infrastru			(337,861)	(95,488)	(92,299)	3,189	3.34%
Purchase Infrastru			(557,551)	(00,400)	(01,200)	0,105	3.94 A
Purchase Infrastru			(1.734.394)	(86,739)	(118.003)	(31,264)	(36.049
Purchase Infrastru			(2,717,581)	(166.794)	(51,439)	115,355	69.169
Purchase Infrastru			(59,200)	(14,799)	(5),455)	14,799	100.00
Purchase Infrastru			(191,000)	(45,249)	(85,798)	(40,549)	(89.61%
Purchase Infrastru			(8,445,177)	(29,424)	(11,350)	18.074	61.439
Proceeds from Dis		ei.	450,113	793,139	(11,350)	(793,139)	100.00
Repayment of Deb			(227,381)	(227,611)	(60,341)	167,270	73.499
Proceeds from Nev			2,900,000	2,800,000	(00,341)	(2,800,000)	13.487
					2		100.000
Self-Supporting Lo			25,095	24,073	0	(24,073)	100.00
Transfers to Restri Transfers from Res			(1,029,767) 3,217,756	(1,546,211) 3,071,085	(13,455) 0	1,532,756 (3.071,085)	
Net Current Assets	July 1 B/Fwd		5,448,818	5.117.156	5.117.156	(0)	
Net Current Assets			0	16,740,220	13.761.511	(2,978,709)	
		-					
Surplus			(0)	0	(86,571)	(86.571)	

This statement is to be read in conjunction with the accompanying notes.



### NOTES TO AND FORMING PART OF THE STATEMENT OF FINANCIAL ACTIVITY

### FOR THE PERIOD ENDING 30 SEPTEMBER 2018

### 1. OPERATING STATEMENT

OPERATING REVENUES	Note	18/19 Budget \$	Ytd Budget	18/19 Ytd Actual \$	Variances Actuals to Budget \$	Variances Actual to Budget %
Rates		10,109,614	9,939,920	9,939,530	(391)	0%
Operating Grants Subsidies and Contributions	14	4,379,720	798.405	887,803	89,398	11%
Fees and Charges	15	3,964,894	2,027,706	1,961,822	(65,884)	-3%
Proceeds from Sale of Assets				13,636	13,636	
Interest Earnings	100	391,500	76,912	73,407	(3,506)	-5%
Other Revenue	16	751,571	173,075	144,644	(28,431)	-16%
TOTAL OPERATING REVENUE		19,597,299	13,016,018	13,020,841	4,823	0%
OPERATING EXPENSES	. 1					1.1
Employee Costs	17	(8,083,630)	(1,963,831)	(2,097,317)	(133,486)	-7%
Materials and Contracts	18	(6,531,974)	(1,344,007)	(778,180)	565,827	42%
Utility Charges	1.0	(952,576)	(159,379)	(141,458)	17,921	11%
Depreciation of Non Current Assets	19	(4,363,387)	(1,090,797)	0	1,090,797	100%
Interest Expenses	101	(133,094)	(7,549)	(1,268)	6,281	83%
Insurance Expenses	20	(475,846)	(468,698)	(309,627)	159,071	34%
Other Expenditure	21	(184,609)	(145,971)	(48,956)	97,015	66%
TOTAL OPERATING EXPENSE		(20,725,116)	(5,180,232)	(3,376,806)	1,803,427	-35%
Non Operating Grants Subsidies and			1.00		1.00	
Contributions	22	7,223,845	245,000	189,779	(55,221)	23%
Profit on Asset Disposals	1.0	84,234	O	0	0	#DIV/0!
Loss on Asset Disposals	1	(160,082)	0	0	0	#DIV/01
RESULTING FROM OPERATIONS		6,020,180	8,080,786	9,833,815	1,753,029	22%

Page 3



### NOTES TO AND FORMING PART OF THE STATEMENT OF FINANCIAL ACTIVITY

### FOR THE PERIOD ENDING 30 SEPTEMBER 2018

### 2. BALANCE SHEET

\_

	18/19	17/18 Actual
	YTD Actual	Estimated
	\$	\$
CURRENT ASSETS	an an and the	
Cash Assets	13,126,033	9,699,754
Receivables	7.807.236	4,033,786
Inventories	1,224	1,224
TOTAL CURRENT ASSETS	20,934,493	13,734,764
NON-CURRENT ASSETS		
Receivables	583,192	583,191
Land and Buildings	53,639,413	53,582,223
Property, Plant and Equipment	7,451,635	6,600,355
Infrastructure	139,754,019	147,628,583
TOTAL NON-CURRENT ASSETS	201,428,259	208,394,352
TOTAL ASSETS	222,362,752	222,129,116
CURRENT LIABILITIES		
Payables	641,169	2,079,925
Interest-bearing Liabilities	164,039	224,381
Provisions	1,062,556	1,064,296
TOTAL CURRENT LIABILITIES	1,867,764	3,368,602
NON-CURRENT LIABILITIES		
Interest-bearing Liabilities	1.783.681	1,783,681
Provisions	271,813	271,813
TOTAL NON-CURRENT LIABILITIES	2,055,494	2,055,494
TOTAL LIABILITIES	3,923,258	5,424,096
NET ASSETS	218,439,494	216,705,020
EQUITY		
Retained Surplus	98,256,859	88,440,651
Reserves - Cash Backed	6,131,323	6,117,713
Reserves - Asset Revaluation	114,051,312	122,146,656
TOTAL EQUITY	218,439,494	216,705,020



arland.

340-

SHIRE OF NORTHAM

NOTES TO AND FORMING PART OF THE STATEMENT OF FINANCIAL ACTIVITY

FOR THE PERIOD ENDING 30 SEPTEMBER 2018

ACQUISITION OF ASSETS	18/19 Budget S	1B/19 Ytd Actual \$
The following assets have been acquired during		
the period under review:		
By Program		
Governance	Note	
Admin Building	337,500	Û
New Telephone System	42,276	0
Server Upgrade	30,000	0
Law, Order & Public Safety		
Rangers Ute	47,000	0
CESM Ute		909
Irish Town Light Tanker	169,800	0
Grass Valley Fire shed Earthworks	288,919	0
Bakers Hill Fire Shed	339,000	0
Electronic Conversion of Standpipe	14,500	0
CCTV - Stage 1 & 2	235,814	0
Education & Welfare		
LTM Playgroup	13,850	0
Upgrade Memorial Hall	10,000	0
Killara Commuter Bus	73,539	51,043
Killara Bus	141,809	0
Community Amenilies		
Cemetery Toilet	11,536	0
King Creek Drainage	80,395	545
Area Drainage	186,669	7,563
Design of Recycling Station Inkpen	10,000	0
Old Quarry Drainage	100,000	.0
Rehab Investagation Old Tip Site	35,000	0
Inkpen Drainage	- 0	6,450
NRM Grant Capital Expenditure	40,100	4,000
Cemetery Lot development	18,121	0
CBD Works - Street Scaping	181,000	85,024

Page 5



### NOTES TO AND FORMING PART OF THE STATEMENT OF FINANCIAL ACTIVITY

### FOR THE PERIOD ENDING 30 SEPTEMBER 2018

ACQUISITION OF ASSETS (Continued)	Note	18/19 Budget	18/19 Ytd Actual
		S	s
By Program (Continued)			
Recreation & Culture			
Town Hall Upgrades		20,250	0
Grass Valley Hall Car Park			774
Upgrade Rec Centre CCTV		24,500	0
Upgrade Emergency Exit door		6.035	C
Paint Non-slip Floor		4,500	0
Purchase Lot 1 GEH		220,000	0
Bert Hawke Pavilion - Upgrade, Including Kitch	en		
C/fwd		40,000	.0
Replace Sewer Line Wundowie Library C/fwd		14,300	0
General Library Upgrades		50,000	0
Repairs to Exterior Steps Northam Library C/fw	d	20,000	0
Old Railway Station Precinct Upgrade C/fwd		50,000	Ó
Old Railway Station Precinct Exit Gates		13,000	0
AVVVA - Drainage Works		22,850	400
AVVVA - Roof Replacement C/fwd		145,000	0
AV/VVA - Brick Pointing		8.850	0
Community Coaster Bus		120,903	0
Wundowie Family Space		50.000	0
Wundowie Basketball Courts Upgrade		80,000	0
St Johns Ambulance Site Improvements		80,000	0
Artificial Hockey Turf		400,000	0
Bridge Crossing Fixings C/fwd		10,000	ő
POS Playground Improvements		141,995	51,439
BMX Lighting		90,000	.0
Bert Hawke - Drainage C/fwd		40,000	õ
Bert Hawke - Lighting C/fwd		20,000	õ
Northam Youth Space C/fwd		1,575,586	0
Wundowie Pool Bowl Repainting		10.000	0
Swimming Pool Redevelopment		7,991,642	900
Transport			
Northam Depot Redesign		10.000	0
PN1218 Mitsubishi Fuso C/fwd		120,000	133,445
PN0908 Volvo Back hoe Loader BL71		189,915	0
PN1221 4T Truck C/fwd		92.135	
PN2240 Wood Chipper		130,000	92,300
PN1222 3.5T Truck C/fwd		78,745	02,000
P100 Cricket Wicket roller		35,000	29.909
PN1501 Hino Water Truck FM500		292,915	25,505
PN1401 Mazda BT50 Tray top		30,550	0
Traffic Counter		15,585	15.585
Kerb Edging Machine		14,673	15,565
Kein Enging Wachine		14,013	0



### NOTES TO AND FORMING PART OF THE STATEMENT OF FINANCIAL ACTIVITY

#### FOR THE PERIOD ENDING 30 SEPTEMBER 2018

ACQUISITION OF ASSETS (Continued)	Note	18/19 Budget	18/19 Ytd Actual
By Program (Continued)		s	s
Transport			
Spencers Brook Road SLK 5400 - 7360		283,773	1.333
Spencers Brook Road SLK 12800 - 14600		353.521	98.998
Spencers Brook Road		31,246	29,442
Jennapulin Road cfwd		214,952	1,565
Maintenance Capitalised		100.000	4.124
Fermoy Road		5,000	2,103
Katrine Road C/Fwd		62,586	18,969
Mudalla Way		32,158	(
Glass Avenue		94,958	C
Mervyn Street		34,896	C
Cody Street		23,885	0
Foreman Street		22,136	C
Cook Street		27,382	Ċ
Balga Tce		84.514	
Gregory Street		73,860	C
Wellington Street		84,849	c
Wellington Street West		68,731	0
Selby Street		67,819	0
Gordon Street		27,662	(
Byfield Street		115,835	0
Irishtown Road		192,259	(
Coates Road		115.100	(
Fitzgerald Street SLK		50,000	0
Newman Road		20,000	6,349
O'Neill Road		284,028	(
Charles Street		136,716	0
East Street		130,857	(
Coates Road		155.317	0
Mitchell Avenue		101,338	83,080
Laneway Land Acquisition		57,000	0
GEH Upgrade		419,936	0
Keane Street		118,000	6
Kerb Renewal		99,565	5,387
Chinganning Road C/fwd		80,087	51,879
Gravel Resheeting		223,365	0
Elizabeth Place Carpark Resurfacing		65,000	0
Beavis Place		45,024	C
St George Street		21,543	C
Lobellia Avenue		49,967	49,967
GEH Bakers Hill		118,431	0
Tames Road		57.375	C
BKB Footpath		45,521	42,332



#### NOTES TO AND FORMING PART OF THE STATEMENT OF FINANCIAL ACTIVITY

#### FOR THE PERIOD ENDING 30 SEPTEMBER 2018

		18/19	18/19
3. ACQUISITION OF ASSETS (Continued)	Note	Budget	Ytd Actual
		\$	\$
Drainage - Rural		1,442,330	109,895
Culvert Renewal		59,238	3,813
Repair Leach Drains Airport		9,200	0
New Hanger Water Feeds Airport		50,000	0
			0
Economic Services			
BKB Building & Furniture		403,000	139,730
Old Fire Station, Repairs Windows		5,800	0
Old fire Station, Brick Pointing		7,850	0
Bakers Drainage		25,000	0
Water Pump Station Upgrade		169,681	Ō
Signage Tower GEH Mitchell Avenue		10,000	0
and a second	-	21,244,048	1,129,250

### SHIRE OF NORTHAM

#### NOTES TO AND FORMING PART OF THE STATEMENT OF FINANCIAL ACTIVITY

### FOR THE PERIOD ENDING 30 SEPTEMBER 2018

ACQUISITION OF ASSETS (Continued)	Note	18/19 Budget \$	18/19 Ytd Actual \$
By Class			
Land Held for Resale		0	0
Land and Buildings		1,899,240	140,131
Plant and Equipment		1,722,250	323,191
Furniture and Equipment		76,776	0
Bush Fire Equipment		0	0
Playground Equipment		0	0
Infrastructure Assets - Roads		4,060,569	307,039
Infrastructure Assets - Footpaths		337,861	92,299
Infrastructure Assets - Bridges & Culverts		0	0
Infrastructure Assets - Drainage		1,734,394	118,003
Infrastructure Assets - Parks & Ovais		2,717,581	51,439
Infrastructure Assets - Airfields		59,200	0
Infrastructure Assets - Streetscape		191,000	85,798
Infrastructure Assets - Other		8,445,177	11,350
		21,244,048	1,129.250



NOTES TO AND FORMING PART OF THE STATEMENT OF FINANCIAL ACTIVITY

#### FOR THE PERIOD ENDING 30 SEPTEMBER 2018

4. DISPOSALS OF ASSETS The following assets have been disposed of during the period under review:

	Written Do	wn Value	Sale Pro	ceeds	Profit(Loss)	
<u>By Program</u>	18/19 Budget \$	Ytd Actual \$	18/19 Budget S	Ytd Actual \$	18/19 Budget \$	Ytd Actual \$
Law Order & Public Safety			the second second			
Killarra Community Care Bus C/fwd	20,347	0	32,400	0	12,053	0
Education & Welfare	- A -		1 m			0
Community Coaster Bus C/fwd	26,222	0	23,000	0	(3,222)	
Killarra Commuter Bus C/fwd	24,370	0	68,181	0	43,811	0
Community Amenities						
Toyota Coaster Bus (Community)	22,901	0	45,000	0.	22,099	0
Recreation & Culture						0
Transport						0
PN1514 Rangers Triton Ute 4*4	43,000	0	45.000	0	2,000	0
PN1218 Mitsubishi Fuso C/fwd	97,225	0.00	30,000	0	(67,225)	
PN0908 Volvo Back Hoe Loader BL71	60,912	0	45,000	0	(15,912)	0
PN1221 4T Truck C/fwd	30,320	0	29,093	0	(1.227)	0
PN2240 Wood Chipper	42,329	0	43,000	0	671	0
PN1222 3.5T Truck C/fwd	3,400	0	5,000	0	1,600	0
Speed Alert Trailer	0	0	2,000	0	2,000	0
P100 Cricket Wicket Roller	138,098	0	72.000	0	(66,098)	0
PN1501 Hino Water Truck, FM500	16,837	0	10,439	0	(6,398)	0
A Carl of a second state of the second	525,961	0	450,113	0	(75.848)	Q







NOTES TO AND FORMING PART OF THE STATEMENT OF FINANCIAL ACTIVITY

#### FOR THE PERIOD ENDING 30 SEPTEMBER 2018

4. DISPOSALS OF ASSETS

The following assets have been disposed of during the period under review: Written Down Value Sale Proceeds Profit(Loss) By Class 18/19 Ytd 18/19 Ytd 18/19 Ytd Budget Actual Budget Actual Budget Actual \$ \$ \$ \$ \$ \$ Plant & Equipment PN1514 Rangers Triton Ute 4\*4 20,347 32,400 12,053 C 0 Killarra Commuter Bus C/fwd 26,222 23,000 0 (3,222) 0000000000 Killarra Community Care Bus C/fwd 24.370 68.181 0 43.811 Toyota Coaster Bus (Community) 22,901 45,000 22,099 PN1218 Mitsubishi Fuso C/fwd 43,000 45,000 2,000 PN0908 Volvo Back Hoe Loader BL71 97,225 30,000 (67,225) PN1221 4T Truck C/fwd 60,912 45,000 (15,912) PN2240 Wood Chipper 30,320 29,093 (1,227) PN1222 3.5T Truck C/fwd 42,329 43,000 671 P100 Cricket Wicket Roller 3,400 5,000 1,600 Speed Alert Trailer 2,000 2,000 0 0 PN1501 Hino Water Truck, FM500 138,098 72,000 (66,098) 0 PN1401 Mazda BT50 Tray Top 16,837 10,439 C n (6,398) 525,961 450,113 (75,848) 0 0 18/19 Ytd Budget Actual Summary \$ \$ Profit on Asset Disposals 84,234 0 Loss on Asset Disposals (160,082) 0 (75,848) 0







#### NOTES TO AND FORMING PART OF THE STATEMENT OF FINANCIAL ACTIVITY

#### FOR THE PERIOD ENDING 30 SEPTEMBER 2018

#### 5 INFORMATION ON BORROWINGS

(a) Debenture Repayments

Particulars		Principal 1-Jul-18		New Loans		Principal Repayments		Principal Outstanding		Interest Repayments	
			18/19 Budget \$	18/19 Ytd Actual \$							
Recreation & Culture							200				
Loan 208 - Northam Country Club **	7.36%	9,365	0	0	6,128	0	3,237	9,365	624	d	
Loan 219A - Northam Bowling Club **	3.18%	182,007	0	0	18,967	0	163,040	182,007	6,870	C	
Loan 223 - Recreation Facilities	6.06%	252,562	0	0	122,513	60,341	130,049	192,221	15,099	1,268	
Loan 224 - Recreation Facilities	6.48%	860,271	0	Ó	43,876	0	816,395	860,271	60,776	0	
Loan New - Swimming Pool	111	0	2,400,000	0	0	0	2,400,000	0	0	0	
Loan New - Youth Space	1.1	0	500,000	0	0	0	500,000	0	0	0	
Economic Services					1000			and a state			
Loan 225 - Victoria Oval Purchase	6.48%	703,858	0	0	35,898	0	667,960	703,858	49,726	0	
		2,008,063	2,900,000	0	227,381	60,341	4,680,682	1,947,722	133,094	1,268	

Note: \*\* indicates self - supporting loans

All other debenture repayments are to be financed by general purpose revenue.

Loan 221 - No longer a self supporting loan to Northam Aero Club now financed by general purpose revenue.



Page 11



NOTES TO AND FORMING PART OF THE STATEMENT OF FINANCIAL ACTIVITY

18/19 Ytd Actual

FOR THE PERIOD ENDING 30 SEPTEMBER 2018

				11111 1 1000						
	Opening Bal	Interest	Tfr To Reserva	Tîr From Reserve	Total	Opening Bal	Interest	Tft To Reserve	Tfr From Reserve	Total
6. RESERVES - CASH BACKED										
Aged Accomodation Reserve	217,338	4,260	5,000	1	226,597	217,338	479		1 1	217,816
Employee Liability Reserve	418,145	8,196			426,340	418,145	921			419.065
Housing Reserve	259,499	5,086			264,586	259,499	572			260,071
Reticulation Scheme Reserve	59,088	1.354	10,000		80,442	69,088	152			69.240
Office Equipment Reserve	101,066	1.981		(72.276)	30,771	101.066	357			101,423
Plant & Equipment Reserve	109,879	2.154	330,000	(315,585)	126,448	109,879	242			110,121
Road & Bridgeworks Reserve	77,723	1,523	10.000		89,246	77.723	171			77,894
Refuse Site Reserve	475,794	9,345	180,000	and the second s	666,139	476,794	1,050			477,843
Regional Development Reserve	91,481	1,793	Contractory (	(80,000)	13,274	91.481	201			91,683
Speedway Reserve	144,261	2,828		Sec. Sec.	147,088	144.261	318			144,578
<b>Community Bus Replacement Reserve</b>	63,105	1.433	1 1 1 1 1 1 1 1 1 1 1 1 1 1 1 1 1 1 1	(62,000)	2,538	63,105	139			63,244
Septage Pond Reserve	191,430	3,752	71,223		266,405	191,430	422			191,852
Killara Reserve	375.484	7.360	4.000	(124,167)	262,677	375,484	826			376,310
Stormwater Drainage Projects Reserve	129,330	2,535		(100.000)	31,865	129,330	284			129,614
Recreation and Community Facilities Reserve	1,809,999	35,476	158,965	(1,886,228)	118,212	1,809,999	3,984			1,813,983
Administration Office Reserve	691,211	13,548	1.2.4	(337,500)	367,259	691,211	1.388			692,599
Council Buildings & Amenities Reserve	308,750	6.052	55,579	(175,000)	195,381	308,750	678			309,428
River Town Pool Dredging Reserve	303,220	5,943	50,000		359,163	303,220	668			303,888
Parking Facilities Construction Reserve	211.280	4.141		(65,000)	150,421	211,280	465			211,746
Art Collection Reserve	22,680	445	1. N. S. S.		23,125	22,680	50			22,730
Election Reserve	163	3	15.000	and the second s	15,166	163	0			163
Revaluation Reserve	40.463	793	20.000		61,256	40,463	89			40,552
Total Cash Backed Reserves	5,112,388	120.000	909,767	(3:217,756)	3,924,399	5,112,388	13,455			5,125,844

Total Interest

1,029,767

All of the above reserve accounts are to be supported by money held in financial institutions.

18/19 Budget







### NOTES TO AND FORMING PART OF THE STATEMENT OF FINANCIAL ACTIVITY

### FOR THE PERIOD ENDING 30 SEPTEMBER 2018

			Estimated
	18/19	18/19	17/18
	Budget	Ytd Actual	Financial Report
	\$	\$	\$
NET CURRENT ASSETS			
Composition of Estimated Net Current Asset P	osition		
CURRENT ASSETS			
Cash - Unrestricted	200,000	6,932,050	3,575,03
Cash - Restricted Unspent Grants	0	55,660	
Cash - Restricted Reserves	3,924,399	6,138,323	6,124,71
Self Supporting Loan	26,500	16,818	16,81
Sundry Debtors	143,816	530,820	1,458,76
Rates - Current	1,900,000	6,429,710	1,981,65
Pensioners Rates Rebate	0	410,103	14,92
Provision for Doubtful Debts	100,000	(142,499)	(142,49
GST Receivable	0	101,218	238,90
Accrued Income/Prepayments	0	461,066	465,2
Inventories	1,000	1,224	1,23
	6,295,715	20,934,493	13,734,7
LESS: CURRENT LIABILITIES			
Sundry Creditors	(1,703,361)	(626,185)	(1,450,29
Rates Income in Advance	(280,000)	(60,706)	(238,42
GST Payable	0	(13,860)	(143,31
Accrued Salaries & Wages	0	0	(57,70
Accrued Interest on Debentures	0	(17,733)	(31,27
Payroll Creditors	0	0	A-14-1
Accrued Expenditure	0	0	(166,46
Withholding Tax Payable	0	(74)	(1.00,10
Payg Payable	õ	77,389	7.5
Loan Liability	(227,381)	(164,039)	(224,38
Provision for Annual Leave	(605,891)	(605,891)	(605,89
Provision for Long Service Leave	(458,405)	(456,665)	(458,40
Other Payables	(1.00, 1.00)	0	(1941.0
	(3,275,038)	(1,867,764)	(3,368,60
NET CURRENT ASSET POSITION	3,020,677	19,066,729	10,366,1
Less: Cash - Reserves - Restricted	(3,924,399)	(6,138,323)	(6,124,71
Less: Cash - Unspent Grants - Restricted	0	0	Carlos de s
Less: Land for resale - Cost of acquisition		4	
Less: Loans receivable - clubs/institutions	0	O	(16,81
Add: Current Loan Liability	227,381	164,039	224,3
Add: Leave Liability Reserve	426,341	419,065	418,1
Add: Budgeted Leave	250,000	250,000	250,00
ESTIMATED SURPLUS/(DEFICIENCY) C/FWD	O	13,761,511	5,117,16

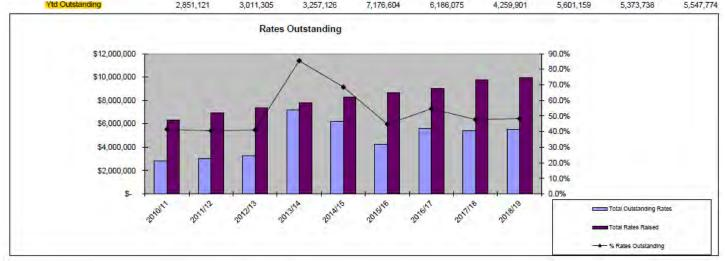
Page 13

# Ordinary Council Meeting Agenda 17 October 2018



	2010/11	2011/12	2012/13	2013/14	<u>2014/15</u>	<u>2015/16</u>	2016/17	<u>2017/18</u>	<u>2018/19</u>
Key Rating Dates RATES ISSUED RATES DUE 2nd INSTALMENT DUE 3rd INSTALMENT DUE 4th INSTALMENT DUE	04/08/10 13/09/2010 12/11/2010 11/01/2011 14/03/2011	08/08/2011 22/09/2011 22/11/2011 23/01/2012 22/03/2012	5/08/2012 24/09/2012 16/11/2012 29/01/2013 29/03/2013	the second s	14/08/14 8/10/2014 8/12/2014 9/02/2015 9/04/2015	25/01/2016	19/08/2016 30/09/2016 30/11/2016 30/01/2017 30/03/2017	1/08/2017 14/09/2017 14/11/2017 15/01/2018 15/03/2018	15/08/2018 19/09/2018 19/11/2018 21/01/2018 21/03/2018
Outstanding1st July Rates Levied Interest, Ex gratia Rates Paid by month	\$540,290 \$6,268,889 \$75,632	\$521,194 \$6,851,706 \$63,079	\$562,531 \$7,312,029 \$68,857	\$568,647 \$7,758,147 \$73,630	\$716,120 \$8,222,616 \$80,154			\$1,483,688.00 \$9,564,551.00 \$205,215.58	\$9,925,046.12
Autor Part of Month 1 July 2 August 3 September 4 October 5 November 6 December 7 January 8 February 9 March	24,586 1,272,790 2,736,315	51,948 1,120,912 3,251,815	38,805 1,043,163 3,604,324	47,443 23,961 1,152,416	62,554 119,840 2,650,420	29,105 700,198 4,519,842	43,333 367,776 4,243,288	60,002 2,054,983 3,764,731	60,002 1,856,865 4,014,835
0 April 1 May 2 June Total YTD	4.033.691	4.424.675	4,686,292	1,223,819	2,832,814	5,249,146	4,654,396	5,879,716	5,931,706

#### SHIRE OF NORTHAM RATING REPORT FOR THE PERIOD ENDED 30 September 2018





12.4.3	Delegated	Authority	Reference F06

Address:	N/A
Owner:	N/A
Applicant:	N/A
File Reference:	2.3.1.6
Reporting Officer:	Cheryl Greenough
	Coordinator Governance/Administration
Responsible Officer:	Colin Young
	Executive Manager Corporate Service
Officer Declaration of	Nil
Interest:	
Voting Requirement:	Absolute Majority
Press release to be	Yes
issued:	

### BRIEF

For Council to consider altering the Delegation Authority Register reference F06 to include airport leases for a period of twelve (12) years.

### ATTACHMENTS

Attachment 1: Delegated register F06 with proposed amendment.

# BACKGROUND / DETAILS

Under the Act, a local government may delegate to the CEO any of its powers or the discharge of any of its duties under the Act, other than those prescribed under section 5.43. All delegations made by the Council must be by an absolute majority as prescribed by sections 5.42 and 5.44 of the Act which legislates Council's ability to delegate functions to the CEO. Section 5.44 also allows the CEO to delegate to any employee the exercise of any of the CEO's powers or discharge of duties.

A review of all delegations was undertaken in June 2018, however when delegation *F06 – Disposing of Property by Lease or Licence* was endorsed, consideration was not given to the term for airport leases and as Council has expressed their desire to no longer consider airport leases, a further alteration to F06 must be considered.

New delegation to allow for the disposal of property through a lease/licence. The disposal of land can be delegated by Council, to the CEO, subject to there being an amount determined by the Council. Based on current



lease/licence arrangements, \$20,000 is believed to be an appropriate 'capped' amount.

### CONSIDERATIONS

Strategic Community / Corporate Business Plan

Theme Area 6: Governance & Leadership

Outcome 6.4: The Elected Members of the Shire of Northam provide accountable, strong and effective community leadership.

Objectives:

- Open, accountable and effective decision making.
- Develop clear policy settings to guide our organisation and community.

Financial / Resource Implications Nil.

Legislative Compliance Local Government Act 1995:

5.46. Register of, and records relevant to, delegations to CEO and employees

- (1) The CEO is to keep a register of the delegations made under this Division to the CEO and to employees.
- (2) At least once every financial year, delegations made under this Division are to be reviewed by the delegator.
- (3) A person to whom a power or duty is delegated under this Act is to keep records in accordance with regulations in relation to the exercise of the power or the discharge of the duty.

5.16. Delegation of some powers and duties to certain committees

(1) Under and subject to section 5.17, a local government may delegate\* to a committee any of its powers and duties other than this power of delegation.

\* Absolute majority required.

- (2) A delegation under this section is to be in writing and may be general or as otherwise provided in the instrument of delegation.
- (3) Without limiting the application of sections 58 and 59 of the Interpretation Act 1984
  - (a) a delegation made under this section has effect for the period of time specified in the delegation or if no period has been specified, indefinitely; and
  - (b) any decision to amend or revoke a delegation under this section is to be by an absolute majority.



(4) Nothing in this section is to be read as preventing a local government from performing any of its functions by acting through another person.

# 5.42. Delegation of some powers and duties to CEO

- (1) A local government may delegate\* to the CEO the exercise of any of its powers or the discharge of any of its duties under
  - (a) this Act other than those referred to in section 5.43; or
  - (b) the Planning and Development Act 2005 section 214(2), (3) or (5).

\* Absolute majority required.

(2) A delegation under this section is to be in writing and may be general or as otherwise provided in the instrument of delegation.

# 5.43. Limits on delegations to CEO

A local government cannot delegate to a CEO any of the following powers or duties —

- (a) any power or duty that requires a decision of an absolute majority or a 75% majority of the local government;
- (b) accepting a tender which exceeds an amount determined by the local government for the purpose of this paragraph;
- (c) appointing an auditor;
- (d) acquiring or disposing of any property valued at an amount exceeding an amount determined by the local government for the purpose of this paragraph;
- (e) any of the local government's powers under section 5.98, 5.98A, 5.99, 5.99A or 5.100;
- (f) borrowing money on behalf of the local government;
- (g) hearing or determining an objection of a kind referred to in section 9.5;
   (ha) the power under section 9.49A(4) to authorise a person to sign documents on behalf of the local government;
- (h) any power or duty that requires the approval of the Minister or the Governor;
- (i) such other powers or duties as may be prescribed.

# 5.44. CEO may delegate powers and duties to other employees

- (1) A CEO may delegate to any employee of the local government the exercise of any of the CEO's powers or the discharge of any of the CEO's duties under this Act other than this power of delegation.
- (2) A delegation under this section is to be in writing and may be general or as otherwise provided in the instrument of delegation.
- (3) This section extends to a power or duty the exercise or discharge of which has been delegated by a local government to the CEO under section 5.42, but in the case of such a power or duty —
  - (a) the CEO's power under this section to delegate the exercise of that power or the discharge of that duty; and



- (b) the exercise of that power or the discharge of that duty by the CEO's delegate, are subject to any conditions imposed by the local government on its delegation to the CEO.
- (4) Subsection (3)(b) does not limit the CEO's power to impose conditions or further conditions on a delegation under this section.
- (5) In subsections (3) and (4) *conditions* includes qualifications, limitations or exceptions.

Local Government (Administration) Regulations 1996 – Regulation 18G and 19:

# 18G. Delegations to CEOs, limits on (Act s. 5.43)

Powers and duties of a local government exercised under the following provisions are prescribed under section 5.43(i) as powers and duties that a local government cannot delegate to a CEO —

- (a) section 7.12A(2), (3)(a) or (4); and
- (b) regulations 18C and 18D.

# 19. Delegates to keep certain records (Act s. 5.46(3))

Where a power or duty has been delegated under the Act to the CEO or to any other local government employee, the person to whom the power or duty has been delegated is to keep a written record of —

- (a) how the person exercised the power or discharged the duty; and
- (b) when the person exercised the power or discharged the duty; and
- the persons or classes of persons, other than council or committee members or employees of the local government, directly affected by the exercise of the power or the discharge of the duty.

Policy Implications Shire of Northam Policy

Stakeholder Engagement / Consultation

**Council's** previous request to not have airport leases brought before Council for consideration.

Risk Implications

Should Council not undertake a review of delegation F06 then Council will need to consider all lease agreements for the airport at Council's Ordinary meetings which will result in clogging the system and taking unnecessary time.

# OFFICER'S COMMENT

The aim of delegated authority is to assist with improving the time taken to make decisions within the constraints allowed by relevant legislation. Without delegated authority, most decisions of the Shire would need to be made by Council at its ordinary meetings.



Having appropriate delegations in place allow day to day decisions to be made by the Chief Executive Officer, who in turn can sub-delegate these to other staff if appropriate.

Previously delegation F06 only allowed the CEO to dispose of property by a lease no greater than five (5) years which will not cover airport leases at this time, as the end date is 2030 for all leases. It would be advantageous to extend the time base to twelve (12) years.

# RECOMMENDATION

That Council endorse Delegated Authority Register reference F06 being altered to include a twelve (12) year lease period to cater for airport leases.

ABSOLUTE MAJORITY SIX (6) REQUIRED



# Attachment 1

DELEGATION NUMBER	-	F06
LEGISLATIVE POWER	-	Section 3.58 Local Government Act 1995
DELEGATION SUBJECT	-	Disposing of Property by Lease or Licence
DELEGATE	-	Chief Executive Officer
SUB DELEGATE	-	Nil.

The Chief Executive Officer is delegated authority for the disposal of property in accordance with section 3.58 of the Local Government Act 1995 by lease or licence.

NOTE: Section 3.58(1) defines:
 'dispose' as includes to sell, lease, or otherwise dispose of, whether absolutely or not; and
 'property' as includes the whole or any part of the interest of a local government in property, but does not include money.

The Chief Executive Officer and Shire President are authorised to execute leases and licences on behalf of the Shire of Northam subject to:

Subject to the disposal;

- 1. complying with the requirements of:
  - i. Section 3.58 of the Local Government Act 1995;
  - ii. The exclusions set out in Regulation 30 of the Local Government (Functions and General) Regulations 1996;
  - iii. Council Policies or Management Procedures;

The grant of a lease or licence in relation to:

- 1. freehold land owned by the Shire; or
- 2. crown land managed/leased by the Shire.

is further subject to:

- 1. Disposal by Lease
  - a) The disposal of property by lease being subject to:
    - i. The lease being in accordance with the **Shire's** Leasing Policy (as then applicable);
    - ii. The term of the lease being no greater than twelve (12) years for Northam Airport Hangar Sites and five (5) years for all other property;



- iii. The rental fee payable being no greater than \$20,000 (plus GST) per annum during the initial year of the lease term; and
   iv. The area leased being no greater than 1000m2.
- b) The agreement for the varying the terms of a lease including but not limited to terminations, renewal options, assignments, subletting, special conditions or payment schedules of a lease subject to:
  - i. The variation being minor in nature in accordance with the Shire's Leasing Policy (as then applicable);
  - ii. The lease providing for an option for extension and specifying the applicable terms of that option term;
  - iii. The exercise of the lease being in accordance with the terms of the option provisions of the original lease, and in particular that the lessee is not in a material and un-remedied breach of that lease; and
  - iv. The extension being in accordance with the option provisions of the original lease.

# 2. Disposal by Licence

- a) The disposal of property by licence being subject to:
  - i. The licence being in accordance with the **Shire's** Leasing Policy (as then applicable);
  - ii. The granting of a licence being permitted under the Shire's management order or lease;
  - iii. The term of the licence being no greater than five (5) years;
  - iv. The fee payable being no greater than \$20,000 (plus GST) per annum during the initial year of the licence term; and
  - v. The area licenced being no greater than 1000m2.
- b) The agreement for the varying the terms of a licence including but not limited to terminations, renewal options, assignments, sublicensing, special conditions or payment schedules of a licence subject to:
  - i. The variation being minor in nature in accordance with the Shire's Leasing Policy (as then applicable);
  - ii. The licence providing for an option for extension and specifying the applicable terms of that option term;
  - iii. The exercise of the licence being in accordance with the terms of the option provisions of the original licence, and in particular that the licensee is not in a material and un-remedied breach of that licence; and
  - iv. The extension being in accordance with the option provisions of the original licence.



Address:	N/A
Owner:	N/A
Applicant:	N/A
File Reference:	2.3.2.15
Reporting Officer:	Cheryl Greenough
	Coordinator Governance/Administration
Responsible Officer:	Colin Young
	Executive Manager Corporate Service
Officer Declaration of	Nil
Interest:	
Voting Requirement:	Absolute Majority
Press release to be	Yes
issued:	

# 12.4.4 Standing Orders Amendment Local Law 2018

# BRIEF

This report is for Council to consider adopting the Amended Local Law after the statutory 60 days public notice pursuant to section 3.12 of the Local Government Act 1995, and the Joint Standing Committee for Delegated Legislation's (JSC) requirement to make some minor changes to the Shire of Northam Standing Orders Local Law 2018 which was Gazetted on 20 April 2018.

# ATTACHMENTS

Attachment 1: Standing Orders Amendment Local Law 2018.

# BACKGROUND / DETAILS

The Standing Orders Local Law 2018 was Gazetted on 20 April 2018. Subsequently the Joint Standing Committee for Delegated Legislation (JSC) requested the Shire to undertake some minor changes to the local law.

The changes recommended by the JSC were:

- (a) Amend clause 2.4 by deleting s5.16 and inserting 'section 5.17'(ii) delete "Absolute Majority"
- (b) Amend clause 3.5 by deleting the first occurrence of the word "the"
- (c) Amend clause 5.1(4) by deleting "(item 10)"
- (d) Amend clause 19.1 by inserting the following sub-clause:
  - (1) A person who breaches a provision of these Local Laws commits an offence.

The Shire of Northam were required by the JSC to recommence the s3.12 process which included re-advertising the local law for comment. The



consultation period ended on 28 September 2018. There have not been any comments from the community.

CONSIDERATIONS

Strategic Community / Corporate Business Plan

Theme Area 6: Governance & Leadership

Outcome 6.3: The Shire of Northam council is a sustainable, responsive, innovative and transparent organisation.

Objectives:

- Implement systems and processes which deliver quality outcomes for our community;
- Maintain a high standard of corporate governance;
- Encourage active community participation in our local government; and
- Undertake our regulatory roles in a safe, open, accountable and respectful manner.

Financial / Resource Implications

Commencing amendments to a local law process will incur:

- Advertising costs in the West Australian Approximate cost of \$400.00
- Gazettal of the adopted amended local law. Approximate cost of \$212.00 per page.
- Advertising in the Avon Advocate relating to the adoption of the amended local law. Approximate cost of \$200.00

# Legislative Compliance

Section 3.12 of the Local Government Act 1995 which outline the procedures for making local laws.

(1)In making a local law a local government is to follow the procedure described in this section, in the sequence in which it is described.

- (2A) Despite subsection (1), a failure to follow the procedure described in this section does not invalidate a local law if there has been substantial compliance with the procedure.
  - (2) At a council meeting the person presiding is to give notice to the meeting of the purpose and effect of the proposed local law in the prescribed manner.
  - (3) The local government is to
    - (a) give Statewide public notice stating that
      - the local government proposes to make a local law the purpose and effect of which is summarized in the notice; and
      - (ii) a copy of the proposed local law may be inspected or obtained at any place specified in the notice; and



 (iii) submissions about the proposed local law may be made to the local government before a day to be specified in the notice, being a day that is not less than 6 weeks after the notice is given;

and

- (b) as soon as the notice is given, give a copy of the proposed local law and a copy of the notice to the Minister and, if another Minister administers the Act under which the local law is proposed to be made, to that other Minister; and
- (c) provide a copy of the proposed local law, in accordance with the notice, to any person requesting it.
- (3a) A notice under subsection (3) is also to be published and exhibited as if it were a local public notice.
  - (4) After the last day for submissions, the local government is to consider any submissions made and may make the local law\* as proposed or make a local law\* that is not significantly different from what was proposed.
    - \* Absolute majority required.
  - (5) After making the local law, the local government is to publish it in the Gazette and give a copy of it to the Minister and, if another Minister administers the Act under which the local law is proposed to be made, to that other Minister.
  - (6) After the local law has been published in the Gazette the local government is to give local public notice
    - (a) stating the title of the local law; and
    - (b) summarizing the purpose and effect of the local law (specifying the day on which it comes into operation); and
    - (c) advising that copies of the local law may be inspected or obtained from the local government's office.
  - (7) The Minister may give directions to local governments requiring them to provide to the Parliament copies of local laws they have made and any explanatory or other material relating to them.
  - (8) In this section making in relation to a local law, includes making a local law to amend the text of, or repeal, a local law.

# Section 9.17, Notice, content of

(3) Unless otherwise prescribed by regulation, the modified penalty that a local law may prescribe for an offence is not to exceed 10% of the maximum fine that could be imposed for that offence by a court

Policy Implications Nil.

Stakeholder Engagement / Consultation Advertising undertaken in accordance with the Local Government Act 1995.



# **Risk Implications**

Failure to comply with the process would cause a potential breach of legislation.

# OFFICER'S COMMENT

The report seeks to finalise the 3.12 process and for Councillors to consider any minor changes as long as it is not significantly different to the current changes provided by the JSC. Then Council should adopt the Amendment to the local law and request the CEO to provide the local law for Gazettal in the Government Gazette and advertise the adoption of the local law.

A copy of the adopted amendment local law, this report and a copy of the public notice advertisements, will be forwarded to the Minister for Local Government Sport and Cultural Industries and to the Joint Standing Committee for Delegated Legislation after Gazettal.



When proposing to make a local law, the presiding person is to read aloud the Purpose and Effect of the Standing Orders Amendment Local Law 2018.

# RECOMMENDATION

That Council:

- 1. Pursuant to section 3.12 of the Local Government Act 1995 close the review period and adopt the local law with the following changes made:
  - (a) (i) Amend clause 2.4 by deleting s5.16 and inserting 'section 5.17'
     (ii) delete "Absolute Majority"
  - (b) Amend clause 3.5 by deleting the first occurrence of the word "the"
  - (c) Amend clause 5.1(4) by deleting "(item 10)"
  - (d) Amend clause 19.1 by inserting the following sub-clause:
  - (2) A person who breaches a provision of these Local Laws commits an offence.
- 2. Pursuant to section 3.12 of the *Local Government Act* 1995 authorise the CEO to give Statewide public notice that the Shire has adopted the Shire of Northam Standing Orders Amendment Local Law 2018 with the purpose and effect of this local law being as follows:
  - Purpose: The purpose of the Standing Orders Amendment Local Law 2018 is to provide for the orderly conduct of meetings of the council and committees, the manner of making an effective petition to the local government, and for the safe custody and use of the common seal.
  - Effect: The effect of the Standing Orders Amendment Local Law 2018 is that all council and committee meetings, the manner of making a petition to the local government, and the use of the common seal, are to be governed by the standing orders unless otherwise provided in the Act or regulations.

ABSOLUTE MAJORITY SIX (6) REQUIRED



# Attachment 1

#### Local Government Act 1995

#### SHIRE OF NORTHAM

#### STANDING ORDERS AMENDMENT LOCAL LAW 2018

Under the powers conferred by the *Cemeteries Act 1986*, the *Local Government Act 1995* and under all other powers enabling it, the Council of the Shire of Northam resolved by Absolute Majority on ......to make the following local law.

#### 1. Citation

This local law may be cited as the Shire of Northam Standing Orders Amendment Local law 2018

#### 2. Commencement

This local law comes into operation 14 days after the date of its publication in the *Government Gazette*.

#### 3. Principal local law amended

3.1 In this local law the *Shire of Northam Standing Orders Amendment Local Law 2018* as published in the *Government Gazette* on 20 April 2018, is referred to as the Principal Local Law.

3.2 The Principal local law is amended.

#### 4. Clause 2.4 Amended

- Clause 2.4 is amended as follows:
- (a) Delete 's5.16' and insert 'section 5.17
- (b) Delete '\*Absolute Majority'

#### 5. Clause 3.5 Amended

Clause 3.5 is amended as follows: Delete the first occurrence of 'the'

#### 6. Clause 5.1(4) Amended

Clause 5.1(4) is amended as follows: Delete '(item 10)'

#### 7. Clause 19.1 Amended

Clause 19.1 is amended as follows: Insert 'A person who breaches a provision of these Local Laws commits an offence'.

DATED: \_\_\_\_\_20\_\_

The Common Seal of the Shire of Northam was affixed by authority of a resolution of Council in the presence of:

Christopher R Antonio President Jason B Whiteaker Chief Executive Officer



Cr J E G Williams declared an "Impartiality" interest in item 12.4.5 - Customer Service Charter Review as her daughter and daughter-in-law works for the Shire and will be covered by this Charter.

### 12.4.5 Customer Service Charter Review

Address:	N/A
Owner:	N/A
Applicant:	N/A
File Reference:	1.2.3.2
Reporting Officer:	Cheryl Greenough
	Coordinator Governance/Administration
Responsible Officer:	Colin Young
	Executive Manager Corporate Services
Officer Declaration of	Nil
Interest:	
Voting Requirement:	Simple Majority
Press release to be	Yes
issued:	

#### BRIEF

This Customer Service Charter is being presented to Council for discussion and adoption to bring it into line with current practices and procedures.

#### ATTACHMENTS

Attachment 1: Customer Service Charter 2018 version.

# BACKGROUND / DETAILS

In August 2017 the Shire commissioned Aveling to conduct an audit of our administrative services and customer service which included the Shire of Northam Customer Service Charter.

The scope of the proposal included a desktop audit of Shire policies and procedures, a survey of customers and staff, concluding with a site visit and validation of data. The final stage culminated in a detailed report advising that whilst the Customer Service Charter was well written, there were some areas that could be improved.

#### CONSIDERATIONS

Strategic Community / Corporate Business Plan Theme Area 6: Governance & Leadership.





Outcome 6.3: The Shire of Northam council is a sustainable, responsive, innovative and transparent organisation.

Objectives:

- Provide outstanding customer service;
- Ensure robust financial management;
- Implement systems and processes which deliver quality outcomes for our community.

Financial / Resource Implications Advertising costs.

Legislative Compliance

Local Government Act 1995 section 2.7. Role of council

- (1) The council
  - (a) governs the local government's affairs; and
  - (b) is responsible for the performance of the local **government's** functions.
- (2) Without limiting subsection (1), the council is to
  - (a) oversee the allocation of the local government's finances and resources; and
  - (b) determine the local government's policies.

Policy Implications Shire of Northam Policies.

Stakeholder Engagement / Consultation

Shire staff were given a two week opportunity to review the document and provide input from 7 September to 21 September.

Risk Implications

There are no risk implications for the Shire in relation to the recommendations of this report.

# OFFICER'S COMMENT

Following on from the Audit and in line with our Bi-annual review of the Customer Service Charter, the Charter has been reviewed by staff and some changes made to it. Notably in the report Aveling raised certain issues which are being or have been addressed.

- 1. No document control This matter has now been addressed.
- 2. Doesn't align to complaints procedure This matter addressed.
- 3. No internal customer service information This has now been addressed.
- 4. The charter is not easily accessed We are considering various options.



The new charter addresses the improvement recommendations made by Aveling (as part of their internal audit/review of Council customer service) and has improved the document beyond the suggestions made by the audit report. Some KPI's have been added for your perusal and comment, the document can be used with or without the KPI's.

RECOMMENDATION

That Council adopt the 2018 Customer Service Charter as presented.



Attachment 1



Heritage. Commerce and Lifestyle

# Shire of Northam Customer Service Charter

Safe, Open, Accountable, Respectful

www.northam.wa.gov.au 395 Fitzgerald Street, Northam WA 6401 T (08) 9622 6100 F (08) 9622 1810



#### INTRODUCTION

This Customer Service Charter outlines the Shire of Northam's commitment to providing you (the community) with guality services and includes a clear guide to measure our performance. The Charter sets the minimum standards our employees should adhere to.

#### OUR VISION

Is for a vibrant growing community that is safe, caring and inclusive. A community that values our heritage, preserves our environment and promotes our commerce.

In order to achieve this Vision, the Council will commit to display;

- LEADERSHIP
  - to recognise the community's expectations to provide leadership.
- RESPECT
  - to respect difference in age, culture, values and opinion
- TEAMWORK
  - to achieve through the efforts of the team
- EXCELLENCE
  - to aspire to one standard
- OPENNESS
  - o to engender trust through openness

#### OUR MISSION



The Shire's cultural change emblem which includes an acronym of the values and behaviours we want embedded in our culture will remind us to soar high in our aspirations and work together as an organisation to achieve them

Ż

To deliver responsive, sustainable services in a manner that preserves and enhances our environment and lifestyle whilst respecting our heritage and facilitating economic growth. In order to achieve this Mission, the Organisation will commit to being;

- SAFE
  - focus on importance of safety in the organisation
- OPEN
  - engage in two way communication, with transparency and trust
- ACCOUNTABLE
  - know what you are responsible for, take ownership and deliver accordingly.
- RESPECTFUL
  - demonstrate respect for other's skills, knowledge and differing value systems.



#### SERVICE STANDARDS YOU CAN EXPECT FROM US

As a customer you are entitled to:

- prompt, courteous, friendly and professional service;
- be treated with respect;
- have your concerns addressed promptly;
- have your business attended to in a timely manner;
- receive accurate and timely information;
- participate in the community engagement and decision making process;
- access to all services and amenities provided by the Shire; and
- have your feedback used as an opportunity to improve our services.

#### OUR STANDARDS

The Shire of Northam's Customer Service Charter requires all officers to be competent, approachable and courteous at all times. To achieve this staff will and we will do this by:

- wear a name badge when assisting customers;
- treat all people as individuals, endeavoring to-Where possible identify them customers by name;
- be multi-culturally aware;
- be positive, friendly, supportive and helpful;
- listen to people's views and opinions;
- focus on what we can do, not what we can't do;
- ensure people who have special needs are able to access our services;
- answer calls in a courteous manner;
- return telephone calls within two (2) working days;
- respond to all letters within seven (7) working days or providing an acknowledgment and explanation for the delay;
- acknowledge requests within two (2) working days;
- keep you informed about the progress of your business with Council;
- seek clarification where necessary to ensure community needs are understood and can be met;
- maintain up-to-date knowledge of services and amenities;
- ensure they are familiar with the vision and goals of the Shire's Strategic and Corporate Plans;
- make all attempts to resolve issues to the mutual satisfaction of the person and the Shire;
- refer any enquiry that counter staff cannot answer to an appropriate officer;
- ensure an accurate message is recorded and delivered;
- ensure all enquiries where a commitment has been made are followed up and the person is advised of the outcome;
- look for opportunities to provide better service to the community; and
- produce brochures, publications and correspondence in clear language;

The Shire is being driven by principles of quality improvement. which means continuously improving our processes including documenting our processes and procedures. The Shire values feedback and welcomes suggestions, by using customer feedback the Shire can improve its service to the community.

#### YOU CAN ASSIST THE SHIRE BY

Page | 411

- being courteous, polite and respectful of our employees;
- providing accurate and complete details when you contact us with queries or requests for assistance;
- letting the Shire know when your situation changes, for example; change of address, change of

3



4

details for your registered animal;

- phoning to make an appointment for complex enquiries or to see a specific officer;
- phoning the officer nominated on correspondence sent to you and quoting the reference number on the letter;
- being clear and concise with your requests and being prepared with relevant information;
- treating Employees with the same courtesy and respect given to you; and
- acknowledging understanding that the Shire may not have the authority to deal with your request and may need to refer it to another agency/organisation.
- working with the Shire to help solve problems; and
- providing feedback/compliments/suggestions to help the Shire improve its services.

#### WHAT IF YOU DON'T GET THE SERVICE YOU EXPECT?

Council has a designated complaints officer who will be your voice within Council and will endeavour to achieve a satisfactory solution for you. The complaints officer will investigate serious complaints via our Customer Request System and advise you of the progress within ten (10) working days.

You may also contact the WA Ombudsman by email at <u>www.ombudsman.wa.gov.au</u> or by phone on 08 9220 7555

#### YOUR PRIVACY

At all times staff will respect your privacy when dealing with the Shire and will treat your personal information collected by us in the strictest confidence.

#### FREEDOM OF INFORMATION (FOI)

Freedom of Information gives the public a right to access government documents, subject to some limitations. In Western Australia, under the *Freedom of Information Act 1992* (the FOI Act), the right applies to documents held by most State government agencies (such as departments, public hospitals, public universities and State government authorities), Ministers and local government. Together, these bodies are referred to as "agencies".

Documents accessible under the FOI Act include paper records, plans and drawings, photographs, tape recordings, films, videotapes or information stored in a computerised form.

Agencies are required to assist applicants to obtain access to documents at the lowest reasonable cost. Anyone can apply to have personal information about themselves in government documents amended if that information is inaccurate, incomplete, out of date or misleading.

For further information please contact the Shire on 9622 6100.

#### CONTACT US

Call into the Shire during office hours from 08:30 until 4:30pm for Administration and 08:30 to 4:00pm for Licensing. Contact the Shire by phoning 9622 6100, visit the administration centre, recreation centres and libraries or visit the Shire's website at <a href="www.northam.wa.gov.au">www.northam.wa.gov.au</a>. to complete a Customer Feedback Form or emailthe Shire via: <a href="mailto:records@northam.wa.gov.au">records@northam.wa.gov.au</a>. You can also write to us addressing the appropriate officer; records or write to:

Mr Jason Whiteaker Chief Executive Officer PO Box 613 NORTHAM WA 6401





Shire of Northam Herilage. Commerce and Lifestyle

# CUSTOMER FEEDBACK FORM

Date:	Time:		File ref:	
Customer Contact: (please circle)	In person	Telephone	Written	Email
Customer Details (this is you):				
NAME			-	
ADDRESS				
TELEPHONE Home		Mobile	·	
Email				
Would you like to compliment details of why you would like to			de their name	e and position if known and

Could you please answer a couple of questions to assist us to improve our service to you

Page | 413

How would you rate our service	Positive	Neutral	Negative
Was the time taken to acknowledge your query appropriate			
Were you happy with the way you were greeted		1	
If by phone: were you happy with the length of time on hold			
Would you like to receive more feedback from the Shire			

Office Use only		
Name of Person taking request/feedback	Department	

5



			-		
				e of No	
	CUSTOMER CON			. Commerce	and Lifestyle
4.1		a Karbo yana			
Date:	Time:		File ref:	-	
Customer Contact: (please circle)	In person Te	elephone	Written	Email	
Customer Details (this is you)					
NAME					
ADDRESS					
TELEPHONE Home		Mobile	-		
		wobie			
Email		_	_	_	
If this is you would like to reg	ister a Complaint ple	ease supp	ly the follow	ing details:	
Who is this complaint about?	land a comprend pro		.,		
Where did the problem occur?					
Date of the incident					
Time of the incident					
What is the complaint about?	1				
Eg. Noise, processes,					
Burning, dogs, poultry, other	1				
and a second second					
Veu meuuich te register veur e	I annual interviewe et the	China's wa	haite Diago		
You may wish to register your on https://www.northam.wa.gov.au					and follow the
prompts.					
Should your complaint be abou	t a staff member or an	Elected M	lember, pleas	e email your	complaint to:
records@northam.wa.gov.au. a	and your complaint will	be handle	d with due di	igence.	
Could you please answer a couple of	of questions to assist us t	o improve o	our service to ye	ou	
How would you rate our service		Positive	Net	utral	Negative
Was the time taken to acknowledge Was the time taken to act on your co		1. 1. 1. 1. 1. 1. 1. 1. 1. 1. 1. 1. 1. 1			
Were you happy with the way you we	ere greeted				
If by phone: were you happy with the	length of time on hold		1		
Office Use only					



# 12.5 COMMUNITY SERVICES

Nil.

- 13. MATTERS BEHIND CLOSED DOORS
- 13.1 PROPOSED SALE OF LOT 881 YILGARN AVENUE, MALABAINE
- 13.2 CHIEF EXECUTIVE OFFICER REVIEW COMMITTEE MEETING HELD 14 SEPTEMBER 2018
- Note: Committee minutes are provided as a separate confidential attachment to this agenda and minutes.

Receipt of Minutes:

RECOMMENDATION

That Council receive the minutes from the Chief Executive Officer Review Committee meeting held on 14 September 2018.

Adoption of Recommendations:

# RECOMMENDATION

That Council:

- 1. Note that the CEO contract has been executed by the Chief Executive Officer and Shire President in accordance with the parameters and decision of Council at its Ordinary Council meeting held on 21st February 2018 set by Council (Decision No: C.3287).
- 2. Request the Chief Executive Officer to provide a final report of his **performance against the 2017/18 KPI's.**



# 13.3 CHIEF EXECUTIVE OFFICER REVIEW COMMITTEE MEETING HELD 10 OCTOBER 2018

Note: Committee minutes are provided as a separate confidential attachment to this agenda and minutes.

Receipt of Minutes:

RECOMMENDATION

That Council receive the minutes from the Chief Executive Officer Review Committee meeting held on 10 October 2018.

Adoption of Recommendations:

RECOMMENDATION

That Council:

- Receive the 2017/18 annual performance review for the Chief Executive Officer; and
- Request the Shire President and Cr Mencshelyi to revise the proposed KPI's as a result of the Committee's discussion and present these to the CEO and Committee for endorsement.



# 14. MOTIONS OF WHICH PREVIOUS NOTICE HAS BEEN GIVEN

Nil.

- 15. URGENT BUSINESS APPROVED BY PERSON PRESIDING OR BY DECISION
- 16. DECLARATION OF CLOSURE

