



# LAND RATIONALISATION STRATEGY-NORTHAM TOWNSITE

**Shire of Northam** 

# **Table of Modifications**

Date of Modification	Brief Description of Modification
24th March 2016	Council resolved at the Ordinary Council Meeting held 16/3/16 to amend the document as follows:
	Amend the Land Rationalisation Strategy – 4.153 Northam Freehold #80 which – 116 Peel Terrace, Northam A13092 (Shire depot) and 4.154 Northam Freehold #79 – 67 Byfield Street, Northam A10211 (Shire depot) – from a recommended action of 'disposal' to a new recommended action of 'Detailed Assessment on future of depot location required prior to final decision to retain or dispose'.

# **Document Status**

Version	Purpose of Document	Original	Review	Review Date
Draft	Draft	October 2011	November 2011	Ist November 2011
Draft	Draft for Council	February 2012	March 2012	29 <sup>th</sup> March 2012
Draft	Final for Adoption	20 March 2013		

October 2011 Draft

#### TABLE OF CONTENTS **Page** INTRODUCTION ...... I 1.0 1.1 Aims and Objectives...... 1.2 Context and Background......l Study Area......I 1.2.1 1.2.2 Definitions 2 1.2.3 History of the Land Holdings ......3 Future of the Land Holdings ......3 1.2.4 2.0 PLANNING CONTEXT...... 4 Zoning......4 2.1.1 Development Implications......4 2.1.2 LEGAL CONTEXT ...... 5 3.0 3.1 Transfer of Land Act 1893 ......5 Local Government Act 1995 ......5 3.2 Local Government (Functions and General) Regulations 1996 ......5 3.3 Land Administration Act 1997 ......6 3.4 LAND RATIONALISATION STRATEGY ...... 7 4.0 **4.** I Wundowie Freehold #I - 3 Boronia Avenue, Wundowie A77 .....8 Summary .......8 4.1.1 4.1.2 4.1.3 4.2 Wundowie Freehold #2 - 6 Leschenaultia Road, Wundowie AIII......9 4.2.1 Summary 9 Comment.......9 4.2.2 4.2.3 4.3 Wundowie Freehold #4 - Great Eastern Highway/Bodegeoro Road, Wundowie A1399 ......10 4.3.1 4.3.2 4.3.3 4.4 4.4.1

	4.4.2	Comment	11
	4.4.3	Recommendation	11
4.5	Wund	owie Freehold #6 – 2 Kingia Road, Wundowie A15662	12
	4.5.1	Summary	12
	4.5.2	Comment	12
	4.5.3	Recommendation	12
4.6	Wund	owie Freehold #7 – Lot 160 Sims Road, Wundowie A2407	13
	4.6.1	Summary	1 3
	4.6.2	Comment	1 3
	4.6.3	Recommendation	1 3
4.7		owie Reserve #1 – Lot 2, 858, 028, 581 Coates Road, Wundowie	14
	4.7.1	Summary	
	4.7.2	Comment	
	4.7.3	Recommendation	
4.8	Wund	owie Reserve #2 – Lot 158 Boronia Avenue, Wundowie A322	
7.0	4.8.1	Summary	
	4.8.2	Comment	
	4.8.3	Recommendation	
4.0			
4.9		owie Reserve #3 – Lot 160 Kingia/Wattle Road, Wundowie A318	
	4.9.1	Summary	
	4.9.2	Comment	
	4.9.3	Recommendation	16
4.10		owie Reserve #4 – Lot 273, 274, 377 Kingia/Boronia/Hawke Avenue, lowie A323	17
	4.10.1	Summary	17
	4.10.2	Comment	17
	4.10.3	Recommendation	17
4.11	Wund	owie Reserve #5 – Lot 276 Boronia Avenue, Wundowie A320	18
	4.11.1	Summary	18
	4.11.2	Comment	18
	4.11.3	Recommendation	18
4.12	Wund	owie Reserve #6 – Lot 27957 Golf Links Road, Wundowie A1200	1 9
	4.12.1	Summary	19
	4.12.2	Comment	19
	4.12.3	Recommendation	19

Wund	owie Reserve #7 – Lot 312 Boronia Avenue, Wundowie A1589
4.13.1	Summary
4.13.2	Comment
4.13.3	Recommendation
	owie Reserve #8 – Lot 401 Farrah/Leschenaultia Road, Wundowie
4.14.1	Summary
4.14.2	Comment
4.14.3	Recommendation
	owie Reserve #9 – Lot 410, 411 Kuringal/Jarrah Road, Wundowie
4.15.1	Summary
4.15.2	Comment
4.15.3	Recommendation
Wunde	owie Reserve #10 – Lot 28691 Wandoo Parade, Wundowie A314
4.16.1	Summary
4.16.2	Comment
4.16.3	Recommendation
Wunde	owie Reserve #11 – Lot 28796 Burma Road, Wundowie A1612
4.17.1	Summary
4.17.2	Comment
4.17.3	Recommendation
Wunde	owie Reserve #12 – Lot 28707 Coates Road, Wundowie A1222
4.18.1	Summary
4.18.2	Comment
4.18.3	Recommendation
Wunde	owie Reserve #13 – Lot 28797 Jarrah Road, Wundowie A2042
4.19.1	Summary
4.19.2	Comment
4.19.3	Recommendation
	: D
	owie Reserve #14 – Lot 2 & 27298 Great Eastern Highway, owie A1569
Wunde	owie A1569

	4.21.1	Summary	28
	4.21.2	Comment	28
	4.21.3	Recommendation	28
4.22	Malab	aine Freehold #I – Southern Brook Road, Malabaine	29
	4.22.1	Summary	29
	4.22.2	Comment	29
	4.22.3	Recommendation	29
4.23	Grass	Valley Freehold #I Grass Valley South Road, Grass Valley	30
	4.23.1	Summary	30
	4.23.2	Comment	30
	4.23.3	Recommendation	30
4.24	Grass	Valley Freehold #2 – 57 Grass Valley North Road, Grass Valley	31
	4.24.1	Summary	31
	4.24.2	Comment	31
	4.24.3	Recommendation	31
4.25	Grass	Valley Reserve #1 - Lot 29212 Parker Road, Grass Valley A1502	32
	4.25.1	Summary	32
	4.25.2	Comment	32
	4.25.3	Recommendation	32
4.26	Grass	Valley Reserve #2 - Lot 29146 Clydesdale Road, Grass Valley A150	0533
	4.26.1	Summary	33
	4.26.2	Comment	33
	4.26.3	Recommendation	33
4.27	Grass	Valley Reserve #3 - Jennapullin Road, Grass Valley	34
	4.27.1	Summary	34
	4.27.2	Comment	34
	4.27.3	Recommendation	34
4.28	Grass	Valley Reserve #4 - Lot 133 George Street, Grass Valley A1616	35
	4.28.1	Summary	35
	4.28.2	Comment	35
	4.28.3	Recommendation	35
4.29	Grass	Valley Reserve #5 - Lot 129 Vivian Street, Grass Valley A407	36
	4.29.1	Summary	36
	4.29.2	Comment	36
	4.29.3	Recommendation	36

4.30	Grass	Valley Reserve #6 - Lot 23 Keane Street, Grass Valley A991	37
	4.30.1	Summary	37
	4.30.2	Comment	37
	4.30.3	Recommendation	37
4.31	Grass	Valley Reserve #7 - Lot 113 Wilson Street, Grass Valley A997	38
	4.31.1	Summary	38
	4.31.2	Comment	38
	4.31.3	Recommendation	38
4.32	Grass	Valley Reserve #8 - Lot 130 Wilson Street, Grass Valley A999/A47	639
	4.32.1	Summary	39
	4.32.2	Comment	39
	4.32.3	Recommendation	39
4.33	Grass	Valley Reserve #9 - Lot 53 Wilson Street, Grass Valley A403	40
	4.33.1	Summary	40
	4.33.2	Comment	40
	4.33.3	Recommendation	40
4.34	Grass	Valley Reserve #10 - Lot 71 Carter Street, Grass Valley A477	41
	4.34.1	Summary	41
	4.34.2	Comment	41
	4.34.3	Recommendation	41
4.35	Grass	Valley Reserve #11 - Lot 122 Dempster Street, Grass Valley A471.	42
	4.35.1	Summary	42
	4.35.2	Comment	42
	4.35.3	Recommendation	42
4.36	Grass	Valley Reserve #12 - Lot 69 Vivian Street, Grass Valley A405	43
	4.36.1	Summary	43
	4.36.2	Comment	43
	4.36.3	Recommendation	43
4.37	Grass	Valley Reserve #13 - Lot 21 Carter Street, Grass Valley A1811	44
	4.37.1	Summary	44
	4.37.2	Comment	44
	4.37.3	Recommendation	44
4.38		Valley Reserve #14 – Reserve 4171 Jennapullin Road, Grass Valley	45
	4.38.1	Summary	
	4.38.2	Comment	
	1.50.2	O-11111-111-111-111-111-111-111-111-111	

4.38.3	Recommendation	45
	Valley Reserve #I5 – Lot 29038 Malabaine Road, Grass Valley	46
4.39.1	Summary	
4.39.2	Comment	
4.39.3	Recommendation	
Bakers	s Hill Freehold #1 – Lot 291 Blackberry Close, Bakers Hill A2418	47
4.40. I	Summary	47
4.40.2	Comment	47
4.40.3	Recommendation	47
	s Hill Reserve #1 – Lot 296, 297 & 3301 Yates Street, Bakers Hill	48
4.41.1	Summary	
4.41.2	Comment	
4.41.3	Recommendation	48
	s Hill Reserve #2 – Great Eastern Highway/Yates Street, Bakers Hi	
4.42.I	Summary	
4.42.2	Comment	
4.42.3	Recommendation	49
Bakers	s Hill Reserve #3 – Lot 300 Berry Brow Road, Bakers Hill A2762	50
4.43.1	Summary	50
4.43.2	Comment	50
4.43.3	Recommendation	50
	s Hill Reserve #4 – Lot 206 Great Eastern Highway, Bakers Hill	51
4.44.1	Summary	
4.44.2	Comment	
4.44.3	Recommendation	
Bakers	s Hill Reserve #5 – Lot 29211 Oyston Road, Bakers Hill A1209	52
4.45.I	Summary	52
4.45.2	Comment	52
4.45.3	Recommendation	
Bakers	s Hill Reserve #6 – Lot 502 Shingle Hill Road, Bakers Hill A1201	53
4.46. I	Summary	53
4.46.2	Comment	
4.46.3	Recommendation	

	rs Hill Reserve #7 – Lot 500, 501 Great Eastern Highway, Bakers Hil 2	
4.47.1	Summary	
4.47.2	Comment	54
4.47.3	Recommendation	54
	rs Hill Reserve #8 – Lot 288 Augustini/Great Eastern Highway, rs Hill A1491	55
4.48.I	Summary	55
4.48.2	Comment	55
4.48.3	Recommendation	55
Bake	rs Hill Reserve #9 – Lot 29132 Tamma Road, Bakers Hill A2151	56
4.49.1	Summary	56
4.49.2	Comment	56
4.49.3	Recommendation	56
Bake	rs Hill Reserve #10 – 29130 Accedens Rise, Bakers Hill A2184	57
4.50.I	Summary	57
4.50.2	Comment	57
4.50.3	Recommendation	57
Bake	rs Hill Reserve #11 – Lot 295 Tamarillo Road, Bakers Hill A2626	58
4.51.1	Summary	58
4.51.2	Comment	58
4.51.3	Recommendation	58
Bake	rs Hill Reserve #12 – Lot 29662 Jose Road, Bakers Hill A2573	59
4.52.1	Summary	59
4.52.2	Comment	59
4.52.3	Recommendation	59
Bake	rs Hill Reserve #13 – Lot 29661 Almond Avenue, Bakers Hill A2572.	60
4.53.1	Summary	60
4.53.2	Comment	60
4.53.3	Recommendation	60
Bake	rs Hill Reserve #14 – Lot 29663 Jose Road, Bakers Hill A2574	61
4.54.1	Summary	61
4.54.2	Comment	61
4.54.3	Recommendation	61
Jenna	pullin Reserve #1 – Lot 29203 Belmuggin Road, Jennapullin A1503	62
4.55.1	Summary	62

	4.55.2	Comment	62			
	4.55.3	Recommendation	62			
4.56		Jennapullin Reserve #2 – Lot 29629 Northam-Pithara Road, Jennapullin A39863				
	4.56.1	Summary	63			
	4.56.2	Comment	63			
	4.56.3	Recommendation	63			
4.57	-	ngton Reserve #I – Lot 28631 Grass Valley South Road, Quellingt				
	4.57.1	Summary				
	4.57.2	Comment				
	4.57.3	Recommendation				
4.58	Meena	ar Reserve #1 – Lot 124 & 672 Meenar North Road, Meenar A993	65			
	4.58.1	Summary	65			
	4.58.2	Comment	65			
	4.58.3	Recommendation	65			
4.59	Meena	ar Reserve #2 – Lot 7 Leeming Road, Meenar A2690	66			
	4.59.1	Summary	66			
	4.59.2	Comment	66			
	4.59.3	Recommendation	66			
4.60	Meena	ar Reserve #3 – Lot 18 Leeming Road, Meenar A2687	67			
	4.60.1	Summary	67			
	4.60.2	Comment	67			
	4.60.3	Recommendation	67			
4.6 I	Meena	ar Reserve #4 – Lot II Leeming Road, Meenar A2689	68			
	4.61.1	Summary	68			
	4.61.2	Comment	68			
	4.61.3	Recommendation	68			
4.62	Meena	ar Reserve #5 – Lot 17 Leeming Road, Meenar A2688	69			
	4.62.1	Summary	69			
	4.62.2	Comment	69			
	4.62.3	Recommendation	69			
4.63	Clackl	ine Reserve #1 – Lot 80 Surrey Road, Clackline A1546	70			
	4.63.1	Summary	70			
	4.63.2	Comment				
	4.63.3	Recommendation	70			

4.64	Clackl	ine Reserve #2 – Lot 45, 46, 48, 83, 84 Lockyer Road, Clackline	7 I
	4.64.1	Summary	71
	4.64.2	Comment	71
	4.64.3	Recommendation	71
4.65		ine Reserve #3 – Lots 304, 305 Spencers Brook Road, Clackline	70
		C	
	4.65.1	Summary	
	4.65.2 4.65.3	Comment	
4.66		and Reserve #1 – Lot 53 Wongamine Road, Buckland A1559	
	4.66.1	Summary	
	4.66.2	Comment	
	4.66.3	Recommendation	73
4.67	Buckla	and Reserve #2 – Lot 58 Wongamine Road, Buckland A1560	74
	4.67.1	Summary	74
	4.67.2	Comment	74
	4.67.3	Recommendation	74
4.68	Buckla	and Reserve #3 – Lot 61 Haddrill Road, Buckland A1562	75
	4.68.1	Summary	75
	4.68.2	Comment	75
	4.68.3	Recommendation	75
4.69	Inkper	n Reserve #I – Inkpen Road, Inkpen A1203	76
	4.69.1	Summary	76
	4.69.2	Comment	76
	4.69.3	Recommendation	76
4.70	Mokin	e Reserve #1 – Lot 129, 130 Tighe/Gooch Road, Mokine A502	77
	4.70.1	Summary	77
	4.70.2	Comment	77
	4.70.3	Recommendation	77
4.71	Mokin	e Reserve #2 – Lot 28827 Avro Anson Road, Mokine A1647	78
	4.71.1	Summary	78
	4.71.2	Comment	78
	4.71.3	Recommendation	78
4.72	Katrin	e Reserve #I – Lot 28884 Northam-Toodyay Road, Katrine A1492.	79
	4.72.1	Summary	
	4.72.2	Comment	

4.72.3	Recommendation	7
	e Reserve #2 – Lot 290, 212, 920, 629, 021 Katrine Road, Katrine	80
4.73.1	Summary	
4.73.2	Comment	80
4.73.3	Recommendation	80
Seabro	ook Reserve #I – Lot 29061 Muluckine Road, Seabrook A2048	81
4.74. I	Summary	81
4.74.2	Comment	81
4.74.3	Recommendation	81
	ers Brook Reserve #1 – Lot 500 Spencers Brook Road, Spencers	ี่ยว
4.75.1	Summary	
4.75.2	Comment	
4.75.3	Recommendation	
North	am Freehold #I – 298 Fitzgerald Street, Northam A11140	83
4.76.1	Summary	83
4.76.2	Comment	83
4.76.3	Recommendation	83
North	am Freehold #2 – 298 Fitzgerald Street, Northam A11140	84
4.77. I	Summary	84
4.77.2	Comment	84
4.77.3	Recommendation	84
North	am Freehold #3 – Lot 202 Fitzgerald Street, Northam A14233	85
4.78. I	Summary	85
4.78.2	Comment	85
4.78.3	Recommendation	85
North	am Freehold #4 – 32 Beavis Place, Northam A l 4679	86
4.79.1	Summary	86
4.79.2	Comment	86
4.79.3	Recommendation	86
North	am Freehold #5 – 31 Beavis Place, Northam A13580	87
4.80. I	Summary	87
4.80.2	Comment	87
4.80.3	Recommendation	87
North	am Freehold #6 – 30 Beavis Place, Northam A l 4680	88

	4.81.1	Summary	88
	4.81.2	Comment	88
	4.81.3	Recommendation	88
4.82	North	am Freehold #7 – 32 Beavis Place, Northam Al 4676	89
	4.82.1	Summary	89
	4.82.2	Comment	89
	4.82.3	Recommendation	89
4.83	North	am Freehold #8 – 31 Fitzgerald Street, Northam A14675	90
	4.83.1	Summary	90
	4.83.2	Comment	90
	4.83.3	Recommendation	90
4.84	North	am Freehold #9 – 30 Fitzgerald Street, Northam A14674	91
	4.84.1	Summary	91
	4.84.2	Comment	91
	4.84.3	Recommendation	91
4.85	North	am Freehold #10 – Lot 29 Fitzgerald Street, Northam A14674	92
	4.85.1	Summary	92
	4.85.2	Comment	92
	4.85.3	Recommendation	92
4.86	North	am Freehold #11 – 29 Minson Avenue, Northam A14677	93
	4.86.1	Summary	93
	4.86.2	Comment	93
	4.86.3	Recommendation	93
4.87	North	am Freehold #12 – Minson Avenue, Northam A13875	94
	4.87. I	Summary	94
	4.87.2	Comment	94
	4.87.3	Recommendation	94
4.88	North	am Freehold #13 – 265 Fitzgerald Street, Northam A11138	95
	4.88.1	Summary	95
	4.88.2	Comment	95
	4.88.3	Recommendation	95
4.89	North	am Freehold #14 – 63 Wellington Street, Northam A12515	96
	4.89.1	Summary	96
	4.89.2	Comment	96
	4.89.3	Recommendation	96

4.90	North	am Freehold #15 - 85 Wellington Street, Northam A13094	97	
	4.90.1	Summary	97	
	4.90.2	Comment	97	
	4.90.3	Recommendation	97	
4.91	North	am Freehold #16 – 3 Gregory Street, Northam A11369	98	
	4.91.1	Summary	98	
	4.91.2	Comment	98	
	4.91.3	Recommendation	98	
4.92	North	am Freehold #17 – 321 & 325 Fitzgerald Street, Northam A1114	399	
	4.92.1	Summary	99	
	4.92.2	Comment	99	
	4.92.3	Recommendation	99	
4.93	North	am Freehold #18 – 155 & 151 Wellington Street, Northam A131	00 100	
	4.93.1	Summary	100	
	4.93.2	Comment	100	
	4.93.3	Recommendation	100	
4.94	Northam Freehold #19 – 144 & 146 Chidlow Street, Northam A15399 and A13561			
	4.94.1	Summary		
	4.94.2	Comment	101	
	4.94.3	Recommendation	101	
4.95	North	am Freehold #20 – 301 Chidlow Street, Northam A12028	102	
	4.95.1	Summary	102	
	4.95.2	Comment	102	
	4.95.3	Recommendation	102	
4.96	North	am Freehold #21 – 46 Burnside Avenue, Northam A10382	103	
	4.96.1	Summary	103	
	4.96.2	Comment	103	
	4.96.3	Recommendation	103	
4.97	North	am Freehold #22 – 15 Gregory Street, Northam A11386	104	
	4.97.1	Summary	104	
	4.97.2	Comment	104	
	4.97.3	Recommendation	104	
4.98	North	am Freehold #23 – 44 Peel Terrace, Northam A14137	105	
	4.98.1	Summary	105	
	4.98.2	Comment	105	

	4.98.3	Recommendation	105
4.99	North	am Freehold #24 – 17/19/21 Arnold Street, Northam A14139	106
	4.99.1	Summary	106
	4.99.2	Comment	106
	4.99.3	Recommendation	106
4.100	North	am Freehold #25 – 2 East Street, Northam A14137	107
	4.100.1	Summary	107
	4.100.2	Comment	107
	4.100.3	Recommendation	107
4.101	North	am Freehold #26 – 16 East Street, Northam A14137	108
	4.101.1	Summary	108
	4.101.2	Comment	108
	4.101.3	Recommendation	108
4.102	North	am Freehold #27 – I Grey Street, Northam AI557I	109
	4.102.1	Summary	109
	4.102.2	Comment	109
	4.102.3	Recommendation	109
4.103	North	am Freehold #28 – 3/5 Grey Street, Northam A15571	110
	4.103.1	Summary	110
	4.103.2	Comment	110
	4.103.3	Recommendation	110
4.104	North	am Freehold #29 – 500 Minson Avenue, Northam A15571	111
	4.104.1	Summary	111
	4.104.2	Comment	111
	4.104.3	Recommendation	111
4.105	North	am Freehold #30 – Part of Bernard Park, Northam AI557I	112
	4.105.1	Summary	112
	4.105.2	Comment	112
	4.105.3	Recommendation	112
4.106		am Freehold #31 – 10/12/13 Nind Street and 15 Minson Avenue, am A15571	113
	4.106.1	Summary	113
	4.106.2	Comment	
	4.106.3	Recommendation	113
4.107	North	am Freehold #32 – II Nind Street, Northam AI557I	114
	4.107.1	Summary	114

	4.107.2	Comment	
	4.107.3	Recommendation	114
4.108	Northa	am Freehold #33 – 37 Minson Avenue, Northam Al 5571	115
	4.108.1	Summary	115
	4.108.2	Comment	115
	4.108.3	Recommendation	115
4.109	Northa	am Freehold #34 – 6 Peel Terrace, Northam A15571	116
	4.109.1	Summary	116
	4.109.2	Comment	116
	4.109.3	Recommendation	116
4.110		am Freehold #35 – Minson Avenue (Bernard Park), Northam 3	117
	4.110.1	Summary	
	4.110.2	Comment	
	4.110.3	Recommendation	
4.111	Northa	am Freehold #36 – Part of Bernard Park, Northam A15571	118
	4.111.1	Summary	118
	4.111.2	Comment	118
	4.111.3	Recommendation	118
4.112	Northa	am Freehold #37 – Part of Bernard Park, Northam A15571	119
	4.112.1	Summary	119
	4.112.2	Comment	119
	4.112.3	Recommendation	119
4.113	Northa	am Freehold #38 – Minson Avenue, Northam A14157	120
	4.113.1	Summary	120
	4.113.2	Comment	120
	4.113.3	Recommendation	120
4.114	North	am Freehold #39 – Minson Avenue, Northam A15571	121
	4.114.1	Summary	121
	4.114.2	Comment	121
	4.114.3	Recommendation	121
4.115	Northa	am Freehold #40 – Minson Avenue, Northam A14153	122
	4.115.1	Summary	122
	4.115.2	Comment	122
	4.115.3	Recommendation	122
4.116	North	am Freehold #41 – Minson Avenue. Northam A14152	123

	4.116.1	Summary	123	
	4.116.2	Comment	123	
	4.116.3	Recommendation	123	
4.117	North	am Freehold #42 – 33 Wellington Street, Northam A13095	124	
	4.117.1	Summary	124	
	4.117.2	Comment	124	
	4.117.3	Recommendation	124	
4.118	North	am Freehold #43 – 2 Fitzgerald Street, Northam A10987	125	
	4.118.1	Summary	125	
	4.118.2	Comment	125	
	4.118.3	Recommendation	125	
4.119	North	am Freehold #44 – 6 Fitzgerald Street, Northam A14098	126	
	4.119.1	Summary	126	
	4.119.2	Comment	126	
	4.119.3	Recommendation	126	
4.120	Northam Freehold #45 - Part of Enright Park, Northam A14099 12			
	4.120.1	Summary	127	
	4.120.2	Comment	127	
	4.120.3	Recommendation	127	
4.121	North	am Freehold #46 – 448 Fitzgerald Street, Northam Al I 20 I	128	
	4.121.1	Summary	128	
	4.121.2	Comment	128	
	4.121.3	Recommendation	128	
4.122	North	am Freehold #47 – 202 Mitchell Avenue, Northam A11612	129	
	4.122.1	Summary	129	
	4.122.2	Comment	129	
	4.122.3	Recommendation	129	
4.123	North	am Freehold #48 – Near to 202 Mitchell Avenue, Northam A1160	8 130	
	4.123.1	Summary	130	
	4.123.2	Comment	130	
	4.123.3	Recommendation	130	
4.124	North	am Freehold #49 – 800 (91) Mitchell Avenue, Northam A11608	131	
	4.124.1	Summary	131	
	4.124.2	Comment	131	
	4.124.3	Recommendation	131	

4.125	North	am Freehold #50 – 59 Mitchell Avenue, Northam Al I 582	132
	4.125.1	Summary	132
	4.125.2	Comment	132
	4.125.3	Recommendation	132
4.126	North	am Freehold #51 – 55 Mitchell Avenue, Northam A11581	133
	4.126.1	Summary	133
	4.126.2	Comment	133
	4.126.3	Recommendation	133
4.127	North	am Freehold #52 – 68 Mitchell Avenue, Northam A14389	134
	4.127.1	Summary	134
	4.127.2	Comment	134
	4.127.3	Recommendation	134
4.128	North	am Freehold #53 – 51 Tamplin Street, Northam A11604	135
	4.128.1	Summary	135
	4.128.2	Comment	135
	4.128.3	Recommendation	135
4.129	North	am Freehold #54 – 28 Broome Terrace, Northam A10062	136
	4.129.1	Summary	136
	4.129.2	Comment	136
	4.129.3	Recommendation	136
4.130	North	am Freehold #55 – 2 Broome Terrace, Northam A10049	137
	4.130.1	Summary	137
	4.130.2	Comment	137
	4.130.3	Recommendation	137
4.131	Northam Freehold #56 - Part of Broome Terrace, Northam A13876		138
	4.131.1	Summary	138
	4.131.2	Comment	138
	4.131.3	Recommendation	138
4.132	North	am Freehold #57 – Broome Terrace, Northam A13880	139
	4.132.1	Summary	139
	4.132.2	Comment	139
	4.132.3	Recommendation	139
4.133	North	am Freehold #58 – Part of Broome Terrace, Northam A13879	140
	4.133.1	Summary	140
	4.133.2	Comment	140
	4.133.3	Recommendation	140

4.134	North	am Freehold #59 – Part of Broome Terrace, Northam A13877	141
	4.134.1	Summary	141
	4.134.2	Comment	141
	4.134.3	Recommendation	141
4.135		am Freehold #60 – Newcastle/Broome Terrace, Northam	. 40
		2	
	4.135.1	Summary	
	4.135.2	Comment	
	4.135.3	Recommendation	142
4.136	North	am Freehold #6 I – 65 Clarke Street, Northam A1047 I	143
	4.136.1	Summary	143
	4.136.2	Comment	143
	4.136.3	Recommendation	143
4.137	North	am Freehold #62 – 42 Suburban Road, Northam A13091	144
	4.137.1	Summary	144
	4.137.2	Comment	144
	4.137.3	Recommendation	144
4.138	North	am Freehold #63 – 39 Suburban Road, Northam A13091	145
	4.138.1	Summary	145
	4.138.2	Comment	145
	4.138.3	Recommendation	145
4.139	North	am Freehold #64 – I Suburban Road, Northam A13091	146
	4.139.1	Summary	146
	4.139.2	Comment	146
	4.139.3	Recommendation	146
4.140	North	am Freehold #65 – 50 Fredrick Street, Northam A13091	147
	4.140.1	Summary	147
	4.140.2	Comment	147
	4.140.3	Recommendation	147
4.141	Northa	am Freehold #66 – 5 Suburban Road, Northam A13091	148
	4.141.1	Summary	148
	4.141.2	Comment	148
	4.141.3	Recommendation	148
4.142	Northa	am Freehold #67 – 107 Katrine Road, Northam A14100	149
	4.142.1	Summary	149
	4.142.2	Comment	149

	4.142.3	Recommendation	149
4.143	North	am Freehold #68 – 7 Lloyd Street, Northam A14106	150
	4.143.1	Summary	150
	4.143.2	Comment	150
	4.143.3	Recommendation	150
4.144	North	am Freehold #69 – 9 Lloyd Street, Northam A14105	151
	4.144.1	Summary	151
	4.144.2	Comment	151
	4.144.3	Recommendation	151
4.145	North	am Freehold #70 – 105 Katrine Road, Northam A14101	152
	4.145.1	Summary	152
	4.145.2	Comment	152
	4.145.3	Recommendation	152
4.146	North	am Freehold #71 – 101 Katrine Road, Northam A14102	153
	4.146.1	Summary	153
	4.146.2	Comment	153
	4.146.3	Recommendation	153
4.147	North	am Freehold #72 – 23 Madden Street, Northam A14104	154
	4.147.1	Summary	154
	4.147.2	Comment	154
	4.147.3	Recommendation	154
4.148	North	am Freehold #73 – 21 Madden Street, Northam A14103	155
	4.148.1	Summary	155
	4.148.2	Comment	155
	4.148.3	Recommendation	155
4.149	North	am Freehold #74 – 21 Mortlock Place, Northam A13356	156
	4.149.1	Summary	156
	4.149.2	Comment	156
	4.149.3	Recommendation	156
4.150	North	am Freehold #75 – 20 Taylor Street, Northam A13355	157
	4.150.1	Summary	157
	4.150.2	Comment	157
	4.150.3	Recommendation	157
4.151	North	am Freehold #76 – 25 Taylor Street, Northam A10808	158
	4.151.1	Summary	158

	4.151.2	Comment	158
	4.151.3	Recommendation	158
4.152	Northa	am Freehold #77 – Fermoy Avenue, Northam A10988	159
	4.152.1	Summary	
	4.152.2	Comment	
	4.152.3	Recommendation	159
4.153	Northa	am Freehold #78 – Lot 431 Burgoyne Street, Northam A12862	160
	4.153.1	Summary	160
	4.153.2	Comment	160
	4.153.3	Recommendation	160
4.154	Northa	am Freehold #79 – 67 Byfield Street, Northam A10211	161
	4.154.1	Summary	161
	4.154.2	Comment	161
	4.154.3	Recommendation: It is recommended to dispose of the property	161
4.155	Northa	am Freehold #80 – 116 Peel Terrace, Northam A13092	162
	4.155.1	Summary	162
	4.155.2	Comment	162
	4.155.3	Recommendation	162
4.156	Northa	am Freehold #81 – 64 Duke Street, Northam A13878	162
	4.156.1	Summary	163
	4.156.2	Comment	163
	4.156.3	Recommendation	163
4.157	North	am Freehold #82 – 2 Grey Street, Northam A14320	164
	4.157.1	Summary	164
	4.157.2	Comment	164
	4.157.3	Recommendation	164
4.158	Northa	am Freehold #83 – 395 Fitzgerald Street, Northam A14194	165
	4.158.1	Summary	165
	4.158.2	Comment	165
	4.158.3	Recommendation	165
4.159	North	am Freehold #84 – 3 Dr Dunlop Drive, Northam Al I237	166
	4.159.1	Summary	166
	4.159.2	Comment	166
	4.159.3	Recommendation	166
4.160		am Freehold #85 – Lot 123 Chidlow Street East / Dutton Street, am A10336	167

	4.160.1	Summary	167
	4.160.2	Comment	167
	4.160.3	Recommendation	167
4.161	North	am Freehold #86 – Part of Burlong Park, Northam	168
	4.161.1	Summary	168
	4.161.2	Comment	168
	4.161.3	Recommendation	168
4.162	North	am Freehold #87 – Duke Street, Northam	169
	4.162.1	Summary	169
	4.162.2	Comment	169
	4.162.3	Recommendation	169
4.163	North	am Freehold #88 – Grey Street, Northam	170
	4.163.1	Summary	170
	4.163.2	Comment	170
	4.163.3	Recommendation	170
4.164	North	am Freehold #89 – Lot 66 Markey Street, Northam A11948	171
	4.164.1	Summary	171
	4.164.2	Comment	171
	4.164.3	Recommendation	171
4.165	North	am Freehold #90 – Lot 33 Chidlow Street, Northam	172
	4.165.1	Summary	172
	4.165.2	Comment	172
	4.165.3	Recommendation	172
4.166	North	am Freehold #9 I – Spencers Brook Road, Northam	173
	4.166.1	Summary	173
	4.166.2	Comment	173
	4.166.3	Recommendation	173
4.167	North	am Freehold #92 – 170 Mitchell Avenue, Northam A13883	174
	4.167.1	Summary	174
	4.167.2	Comment	174
	4.167.3	Recommendation	174
4.168	North	am Freehold #93 – 239 Yilgarn Avenue, Northam A967	175
	4.168.1	Summary	175
	4.168.2	Comment	175
	4.168.3	Recommendation	175

4.169		am Freehold #94 – Lot 21 Northam Cranbrook Road, Northam	176
	4.169.1	Summary	
	4.169.2	Comment	
	4.169.3	Recommendation	176
4.170	North	am Freehold #95 – Withers Road, Northam Al 2838	177
	4.170.1	Summary	177
	4.170.2	Comment	177
	4.170.3	Recommendation	177
4.171	North	am Freehold #96 – 70 Katrine Road, Northam A13075	178
	4.171.1	Summary	178
	4.171.2	Comment	178
	4.171.3	Recommendation	178
4.172	North	am Freehold #97 – Near Jessup Terrace, Northam	179
	4.172.1	Summary	179
	4.172.2	Comment	179
	4.172.3	Recommendation	179
4.173		am Freehold #98 – 265 Duke Street, Northam A10693, A10692,	180
	4.173.1	Summary	180
	4.173.2	Comment	180
	4.173.3	Recommendation	180
4.174	North	am Freehold #99 – 249 Wellington Street, Northam A14532	181
	4.174.1	Summary	181
	4.174.2	Comment	181
	4.174.3	Recommendation	181
4.175	North	am Freehold #100 – 269 Fitzgerald Street, Northam A11139	182
	4.175.1	Summary	182
	4.175.2	Comment	182
	4.175.3	Recommendation	182
4.176		am Reserve #1 – Lot 449, 450, 470, 469, 471, 000 Great Eastern ay, Northam A13869	183
	4.176.1	Summary	183
	4.176.2	Comment	183
	4.176.3	Recommendation	183
4.177	North	am Reserve #2 – Lot 468 Colebatch Road, Northam A13869	184
	4.177.1	Summary	184

	4.177.2	Comment	184
	4.177.3	Recommendation	184
4.178		am Reserve #3 – Lot 500, 502 Martin/Newcastle Street, Northam	185
	4.178.1	Summary	185
	4.178.2	Comment	185
	4.178.3	Recommendation	185
4.179	North	am Reserve #4 – Lot 399 Freind Place, Northam A12862	186
	4.179.1	Summary	186
	4.179.2	Comment	186
	4.179.3	Recommendation	186
4.180		am Reserve #5 – Lot 29078, 29079, 29080, 29081 29082 Great n Highway, Northam A2380	187
	4.180.1	Summary	187
	4.180.2	Comment	187
	4.180.3	Recommendation	187
4.181	Northam Reserve #6 - Lot 300 Jacamar/Throssell Street, Northam		
	4.181.1	Summary	188
	4.181.2	Comment	188
	4.181.3	Recommendation	188
4.182	North	am Reserve #7 – Lot 144 Oakover Road, Northam	189
	4.182.1	Summary	189
	4.182.2	Comment	189
	4.182.3	Recommendation	189
4.183	North	am Reserve #8 – Lot 44, 46 Riverside Outlook, Northam A15460	190
	4.183.1	Summary	190
	4.183.2	Comment	190
	4.183.3	Recommendation	190
4.184	North	am Reserve #9 – Lot 45 Riverside Outlook, Northam A15459	191
	4.184.1	Summary	191
	4.184.2	Comment	191
	4.184.3	Recommendation	191
4.185	North	am Reserve #10 – Lot 8002 Fairway Bend, Northam	192
	4.185.1	Summary	192
	4.185.2	Comment	192
	4.185.3	Recommendation	192

4.186	North	am Reserve #II – 87 Duke Street, Northam AI0590	193
	4.186.1	Summary	193
	4.186.2	Comment	193
	4.186.3	Recommendation	193
4.187	North	am Reserve #12 – Lot 419 Mitchell Avenue, Northam A11669	194
	4.187.1	Summary	194
	4.187.2	Comment	194
	4.187.3	Recommendation	194
4.188	North	am Reserve #13 – Lot 359, 370 Fitzgerald Street, Northam A11190	195
	4.188.1	Summary	195
	4.188.2	Comment	195
	4.188.3	Recommendation	195
4.189	North	am Reserve #14 – Lot 426 Elizabeth Place, Northam A11121	196
	4.189.1	Summary	196
	4.189.2	Comment	196
	4.189.3	Recommendation	196
4.190	North	am Reserve #15 – Lot 29345 Throssell Street, Northam A12335	197
	4.190.1	Summary	197
	4.190.2	Comment	197
	4.190.3	Recommendation	197
4.191	North	am Reserve #16 – Lot 344 Springfield Road, Northam A13190	198
	4.191.1	Summary	198
	4.191.2	Comment	198
	4.191.3	Recommendation	198
4.192	North	am Reserve #17 – Lot 404 Wellington Street, Northam A13093	199
	4.192.1	Summary	199
	4.192.2	Comment	199
	4.192.3	Recommendation	199
4.193	North	am Reserve #18 – Lot 403 Wellington Street, Northam A13093	200
	4.193.1	Summary	200
	4.193.2	Comment	200
	4.193.3	Recommendation	200
4.194	North	am Reserve #19 – Lot 26637 Goomalling Road, Northam A11264	201
	4.194.1	Summary	201
	4.194.2	Comment	201
	4.194.3	Recommendation	201

4.195		am Reserve #20 – Lot 28501 Newcastle/Fernie Road, Northam	202	
	4.195.1	Summary	202	
	4.195.2	, Comment		
	4.192.3	Recommendation	202	
4.196	North	am Reserve #21 – Lot 421 Charles Street, Northam A10269	203	
	4.196.1	Summary	203	
	4.196.2	Comment	203	
	4.196.3	Recommendation	203	
4.197	Northam Reserve #22 – Lot 424 Throssell/Strickland Avenue, Northam			
	4.197.1	Summary		
	4.197.1	Comment		
	4.197.3	Recommendation		
4.198		am Reserve #23 – Lot 428 Woodley Farm Drive, Northam A13841		
	4.198.1	Summary		
	4.198.2	Comment		
	4.198.3	Recommendation	205	
4.199		am Reserve #24 – Lot 29072 Woodley Farm Drive, Northam 8	206	
	4.199.1	Summary	206	
	4.199.2	Comment	206	
	4.199.3	Recommendation	206	
4.200	North	am Reserve #25 – Lot 29131 York Road, Northam A14186	207	
	4.200. I	Summary	207	
	4.200.2	Comment	207	
	4.200.3	Recommendation	207	
4.20 I	North	am Reserve #26 – Lot 29133 Mt Ommaney, Northam A13909	208	
	4.201.1	Summary	208	
	4.201.2	Comment	208	
	4.201.3	Recommendation	208	
4.202	Northam Reserve #27 - Lot 432 Riverside Outlook, Northam A14185 20			
	4.202.I	Summary	209	
	4.202.2	Comment	209	
	4.202.3	Recommendation	209	
4.203	North	am Reserve #28 – Lot 29136 Suburban Road, Northam A12806	210	
	4.203.I	Summary	210	

	4.203.2	Comment	210
	4.203.3	Recommendation	210
4.204	Northam Reserve #29 - Lot 29137 Garrigan Close, Northam A13773		
	4.204.1	Summary	211
	4.204.2	Comment	211
	4.204.3	Recommendation	211
4.205	North	am Reserve #30 – Lot 433 Old York Road, Northam A13270	212
	4.205.I	Summary	212
	4.205.2	Comment	212
	4.205.3	Recommendation	212
4.206	North	am Reserve #31 – Lot 451 Yilgarn Avenue, Northam A14193	213
	4.206.I	Summary	213
	4.206.2	Comment	213
	4.206.3	Recommendation	213
4.207	North	am Reserve #32 – Lot 485 Charles Street, Northam	214
	4.207. I	Summary	214
	4.207.2	Comment	214
	4.207.3	Recommendation	214
4.208		am Reserve #33 – Lot 512 Fitzgerald/Minson Avenue, Northam	215
	4.208.1	Summary	215
	4.208.2	Comment	215
	4.208.3	Recommendation	215
4.209		am Reserve #34 – Lot 501 Burgoyne/Chidlow Street, Northam	216
	4.209.1	Summary	
	4.209.2	Comment	
	4.209.3	Recommendation	
4.210	North	am Reserve #35 – Lot 654 May Street, Northam A10335	217
	4.210.1	Summary	217
	4.210.2	Comment	217
	4.210.3	Recommendation	217
4.211	North	am Reserve #36 – Lot 547 Burgoyne/May Street, Northam A10334.	218
	4.211.1	Summary	218
	4.211.2	Comment	218
	4.211.3	Recommendation	218

4.212	North	am Reserve #37 – Lot 548 James/Mitchell Avenue, Northam	219	
	4.212.1	Summary	219	
	4.212.2	Comment	219	
	4.212.3	Recommendation	219	
4.213	Northam Reserve #38 – Lot 100 Goomalling Road, Northam			
	4.213.1	Summary	220	
	4.213.2	Comment	220	
	4.213.3	Recommendation	220	
4.214	Northam Reserve #39 - Lot 28234 Mitchell Avenue, Northam A11628			
	4.214.1	Summary	221	
	4.214.2	Comment	221	
	4.214.3	Recommendation	221	
4.215	North	am Reserve #40 – Lot 400 Byfield Street, Northam A10209	222	
	4.215.1	Summary	222	
	4.215.2	Comment	222	
	4.215.3	Recommendation	222	
4.216	North	am Reserve #41 – Lot 366 Ensign Dale, Northam A11047	223	
	4.216.1	Summary	223	
	4.216.2	Comment	223	
	4.216.3	Recommendation	223	
4.217	North	am Reserve #42 – Lot 367 Ensign Dale, Northam Al 1045	224	
	4.217.1	Summary	224	
	4.217.2	Comment	224	
	4.217.3	Recommendation	224	
4.218	North	am Reserve #43 – Lot 402 Frankish Road, Northam A10763	225	
	4.218.1	Summary	225	
	4.218.2	Comment	225	
	4.218.3	Recommendation	225	
4.219	Northam Reserve #44 – Lot 28254 Suburban Road, Northam A12047 22			
	4.219.1	Summary	226	
	4.219.2	Comment	226	
	4.219.3	Recommendation	226	
4.220	North	am Reserve #45 – Perina Way, Northam A12468	227	
	4.220.I	Summary	227	
	4.220.2	Comment	227	
	4.220.3	Recommendation	227	

4.221	Northam Reserve #46 – Lot 28265, 28266 Clarke Street, Northam A15653		228	
	4.221.1	Summary		228
	4.221.2	Comment		228
	4.221.3	Recommendation		228
4.222	Northam Reserve #47 – Lot 228 Clarke Street, Northam A12005			
	4.222.1	Summary		229
	4.219.2	Comment		229
	4.222.3	Recommendation		229
4.223	Northa	am Reserve #48 –	Clarke Street, Northam A12808	. 230
	4.223.1	Summary		230
	4.223.2	Comment		230
	4.223.3	Recommendation		230
4.224	Northa	am Reserve #49 –	Lot 337 Edmondson Street, A13537	. 23 I
	4.224.1	Summary		231
	4.224.2	Comment		231
	4.224.3	Recommendation		23 I
4.225	Northa	am Reserve #50 –	Lot 336 Edmondson Street, Northam A10772	. 232
	4.225.1	Summary		232
	4.225.2	Comment		232
	4.225.3	Recommendation		232
4.226	Northa	am Reserve #51 -	Lot 360 Gairdner Street, Northam A11144	. 233
	4.226.1	Summary		233
	4.226.2	Comment		233
	4.226.3	Recommendation		233
4.227	Northa	am Reserve #52 –	Lot 340 Fitzgerald Street, Northam AllI77	. 234
	4.227.1	Summary		234
	4.227.2	Comment		234
	4.227.3	Recommendation		234
4.228	Northam Reserve #53 – Burnside Avenue, Northam A14096 & A14097 23			
	4.228.1	Summary		235
	4.228.2	Comment		235
	4.228.3	Recommendation		235
4.229			87 Newcastle Road/Rushton Crescent, Northam	. 236
	4.229.1			
		/ ·······		

	4 220 2		224
	4.229.2	Comment	
	4.229.3	Recommendation	236
4.230	North	am Reserve #55 – Elizabeth Place, Northam Al I I 20	237
	4.230.1	Summary	237
	4.230.2	Comment	237
	4.230.3	Recommendation	237
4.231	Northam Reserve #56 - Peel Terrace, Northam A14138		238
	4.231.1	Summary	238
	4.231.2	Comment	238
	4.231.3	Recommendation	238
4.232	Northam Reserve #57 - Newcastle Street, Northam A12261		239
	4.232.1	Summary	239
	4.232.2	Comment	239
	4.232.3	Recommendation	239
4.233		am Reserve #58 – Lot 500, 501 & 502 Withnell Street, Northam 8, A14665, A14666	240
	4.233.I	Summary	240
	4.233.2	Comment	240
	4.233.3	Recommendation	240
5.0	IMPLE	EMENTATION	241
5. I	Retent	ion of Land Holding	241
5.2	Sale / I	Disposal / Transfer of Land Holding	241
5.3	Convert Land Holding to Freehold by Shire of Northam 2		
APPE	ENDIC	ES	

APPENDIX I: Detailed Land Rationalisation Schedule



#### 1.0 INTRODUCTION

There are some 242 separate Shire held land holdings (freehold and crown land reserves) located throughout the Shire of Northam.

The land holdings are held in freehold title or crown vesting and under the direct control of the Shire of Northam. Despite their 'public' ownership status, a number of the land holdings are commonly leased by private interests or are vacant.

The Shire of Northam's Land Rationalisation Strategy has been prepared in an effort to determine the future of the land holdings held by the Shire of Northam.

This review identifies the most appropriate course of action for each land holding based on an assessment of its existing characteristics and potential future prospects, whilst taking into account a range of factors including existing social concerns, development potential and surrounding land uses.

This review has been formulated with regard to the Shire's strategic planning principles focussed on the achievement of sustainability, community, equity, economic and diversity in the development of the Shire. The aims and objectives that help to guide the focus of this review are detailed below.

# I.I Aims and Objectives

The objectives of the strategy are:

- To identify all land owned freehold and crown land under management by the Shire of Northam;
- To provide a co-ordinated strategy to guide Council's future decision-making in relation to its land holdings held in freehold title or crown vesting;
- To ensure that land holdings remain appropriate and relevant to the surrounding land uses;
- To ensure land holdings held in freehold title or crown vesting are essential for the local government are retained;
- To dispose of land holdings that offer limited benefits to the Shire and wider community;
- · To provide recommendations on prioritising land holdings for retention and disposal; and
- To rationalise the zoning and land tenure of all land holdings.

#### 1.2 Context and Background

#### I.2.I Study Area

The Northam Shire is a Local Government Area in the Avon region of the Wheatbelt of Western Australia, beyond the north-eastern fringe of the Perth metropolitan area centred on the town of Northam itself. The Shire covers an area of 1,431 square kilometres. The Shire contains a number of town sites including, but not limited to, Wundowie, Bakers Hill and Clackline to the west of Northam, Grass Valley and Seabrook to



the east and Spencers Brook to the south. The most major town sit within the Shire, with over half the total population is Northam.

The Northam Town Site is located approximately 96km east of Perth CBD in the Avon region, and covers an area of approximately 2,400 hectares (refer **Figure I: Northam Shire Location and Settlement Plan**). This review forms the basis for the management and future development of all land holdings throughout the Shire of Northam.

#### 1.2.2 Definitions

#### I.2.2.1 Freehold Land

For the purpose of this document freehold land is the least restricted interest in land and is usually known as 'ownership' of land. Unlike Crown leasehold, the land is no longer called Crown land after the freehold interest has been granted. The Crown cannot put conditions on the use of the land like it can with Leasehold. There may be some restrictions on how the land can be used because of other laws (such as local government laws). The terms 'freehold' and 'fee simple' mean the same thing and are usually both called 'ownership' of land.

Freehold gives the owner of that interest the exclusive right to the land for an indefinite period of time. The owner of the freehold can sell the land to anyone else. The owner may also lease (or rent) the land to someone else on whatever conditions they like (just like the Crown can lease land).

When the Crown grants the freehold interest, it keeps a right to compulsorily buy the land back (in other words, even if you do not agree with the Crown buying the land back, it can) for public works such as roads, railways, bridges, schools, hospitals or other purposes to benefit the State. When freehold land is needed for that sort of use, the Crown first tries to buy the land by agreement with the owner. If that fails, then the Crown will compulsorily buy the land and pay compensation to the owners.

#### 1.2.2.2 Crown Reserve

"Crown land" refers to all land in Western Australia that is not alienated from the Crown (the State). In other words, Crown land is any land that is not freehold (private) land. This includes land leased from the Crown and all land below high water mark. As Crown land occupies 93% of the State, its sustainable management is essential for the effective protection of biodiversity and heritage.

"Reserves" are areas of Crown land that have been set aside for a particular public purpose. Approximately 17% of the State is held under a reserve of some description. Most reserves are created by an order of the Minister for Lands under the LAA. Reserves may also be created under other statutes: for example, soil conservation reserves can be created by proclamation under the Soil and Land Conservation Act 1945 (WA). Areas may also be designated as reserves under the Metropolitan Region Scheme or a local town planning scheme, and special controls may apply.

The purpose of a reserve is stated in the document that created it. This is usually a brief statement such as the land is set aside "for nature conservation" or "for the benefit and use of Aboriginal persons". The Minister for Lands can only place management in another person, or grant a lease or licence over the



reserve for the same purpose for which the reserve was created, or purposes ancillary or beneficial to that purpose.

#### 1.2.3 History of the Land Holdings

The various land holdings of the Shire of Northam have come about in a variety of ways. They have been acquired by the Shire for public purposes, such as the provision of parks, public recreation and drainage reserves or water supplies. They have been gifted to the Shire through various means, or purchased in the communities' interest. This, over many decades has led to a situation where there are parcels of land held by the Shire that have had a change in purpose since their beginnings, or are no longer needed at all.

Consequently, some land holdings are no longer required by the Shire, or require changes to area of land held. Many have also been left in poor condition through lack of use and maintenance. Some are overgrown with vegetation and become targets of illegal rubbish dumping. This has led to problems affecting residents living adjacent to these land holdings, in particular:

- Fire risks from overgrown vegetation;
- Vandalism;
- Pests and rodents;
- Reduced amenity and blight on the neighbourhood;
- Inappropriate use of land holdings for storage of materials and private equipment, such as trailers and dumps; and
- Disagreements between neighbours over the management of land holdings, e.g., where they have been fenced or otherwise obstructed without authority.

With increased urbanisation and intensification of land use becoming the norm, it has become more important than ever for the Shire to provide high quality passive and active recreation facilities for its residents. To enable this to occur the more important recreational land holdings must be identified. At the same time, those land holdings that are less useful, or unnecessary to the Shire, require identification so that the shire can be relieved of possession of these holdings. Opportunities can also be realised, for land that to be developed or sold at a profit to the Shire, through the rationalisation of land holdings throughout Northam.

#### 1.2.4 Future of the Land Holdings

It is recognised that many of the land holdings within the Shire have the potential to offer strategic benefits to the wider community in terms of amenity and town planning outcomes, if managed appropriately. For instance, the Recreation Reserve within the Bakers Hill townsite, can be developed for further Recreation needs as the surrounding population grows.



#### 2.0 PLANNING CONTEXT

#### 2.1.1 Zoning

The land holdings owned by the Shire of Northam cover a variety of zones and land uses. As such a land holding zoned residential will be treated different to one zoned recreation reserve or drainage.

Those land holdings zoned appropriately to adjacent properties and development may have the potential to be developed or sold to be developed. Some properties may have the potential for subdivision or re-zoning to make their development more likely. This will increase the likelihood of these holdings benefiting the community.

#### 2.1.2 Development Implications

Some sites will require retention by the Shire of Northam for a variety of reasons. Some are drainage reserves and some are recreation reserves or contain essential Shire facilities and services within their boundaries. It will be in the best interests of the Shire to retain these particular properties; the Northam Land Rationalisation Strategy will identify will sites these are.

There are also land holdings that are constrained due to being located on floodplains. These properties will most likely need to remain in Shire ownership as development on floodplains is discouraged under Shire policy.

At the same time there will also be some land holdings that are deemed to be developable either by the Shire of Northam, or by a another party. This will mean that some properties are sold by the Shire whilst others are retained for later development or developed immediately.

Finally, some land holdings are held by the Shire as laneways or Right of Ways (ROWs). These properties that are located within the Northam town site are being subjected to a separate Laneway Review which will determine their future use, if any. Those lanes and ROWs located outside the town site will have their status determined within this document.



#### 3.0 LEGAL CONTEXT

There are a number of Acts relevant to this review, including:

- Transfer of Land Act 1893
- Local Government Act 1995
- Local Government (Functions and General) Regulations 1996
- Land Administration Act 1997.

The State legislations that currently have provisions relating to freehold and crown reserve land are generally limited to the creation of easement rights, closure of reserves and conversion to freehold. There is a general absence of practical guidance for the day-to-day management and maintenance of crown reserves vested with the Shire. The statutory limitations have contributed to the increasing number of requests (from adjoining owners) received by the Shire relating to the use and conditions of its land holdings.

#### 3.1 Transfer of Land Act 1893

The Transfer of Land Act 1893 set out the regulatory guidelines to be followed by a local government in regards to the disposal of property. Several sections of this document are of interest to the Shire. Section 82 relates to the transfer of property to a new owner. Section 91 relates to the lease of property, which as some of the properties are leased out by the Shire of Northam, is relevant. Subdivision guidelines are laid out in section 166 and 169A outlines that the Minister for Lands will need to give permission to alter Crown Land Boundaries.

#### 3.2 Local Government Act 1995

The Local Government Act 1995 provides regulations regarding disposal of property by the Shire of Northam. Section 3.58 of the Act provides protocol for a local government to follow regrading the disposal of a parcel of land that they own. Also included in this section are exemptions to this protocol.

# 3.3 Local Government (Functions and General) Regulations 1996

Local Regulation 30 of the Local Government (Functions and General) Regulations 1996 covers dispositions of property where Section 3.58 of the Local Government Act 1995 does not apply. The list of exemptions is of interest to the Shire of Northam as they apply to a number of reserves and freeholds controlled by the Shire.



# 3.4 Land Administration Act 1997

The Land Administration Act 1997 contains to sections that relate to the transfer of property owned by a local government to Crown Land. Section 18 defines that it is a requirement that the Minister is notified and Section 52 provides the process that this is to be carried out.



### 4.0 LAND RATIONALISATION STRATEGY

The information and aerial photographs presented within this strategy provide a comprehensive overview and analysis of the Shire of Northam's freehold and reserve land holdings. The Shire of Northam Land Rationalisation Strategy was achieved by conducting a thorough desktop search and analysis and combining this with accurate data and photographs compiled by the Shire's Planning Department.

A total of 234 land holdings are the subject of this Land Rationalisation Strategy. An assessment of each land holding has been conducted and focussed on a number of key issues relevant to determining each land holding most appropriate future potential. The issues addressed include (but are not limited to):

- the general condition of the land holding;
- zoning;
- tenure;
- ownership;
- size; and
- services.

Based on an analysis of these key issues, recommendations have been made for each land holding in accordance with the following:

Recommendation	Colour Code
Retention of Land Holding	
Sale / Disposal of Land Holding	
Development of Land Holding	
Convert to Freehold Land Holding	
Convert to Reserve Land Holding	

It is important to note that while a number of the land holdings are in fact identified as a single area, where a land holding has been separated into a number of different segments as different properties or by public roads, each 'section' of land holding has in some cases been assessed and classified on a separate basis.



# 4.1 Wundowie Freehold #1 – 3 Boronia Avenue, Wundowie A77

## 4.1.1 Summary

Owner	CT Details	Adjoining Zoning	Area	Condition	Services
Shire of Northam	Volume / Folio: 1317-990 Plan:	Commercial	2926m²	Building	Power, Water
Photograph:	WANDOO PDE	Borowia	Lot		LOT 275  KE AV
Recommendation	n:				

#### 4.1.2 Comment

Wundowie Freehold No.I (3 Boronia Avenue) is currently utilised by the Wundowie YAC and a commercial tenant storing a bus and other materials. The site was previously used as a garage, and is listed as a potentially a contaminated site. The property is located on the southern side of the Wundowie town site and is zoned commercial. The site slopes slightly to the east and there are three shading trees on the property. The land to the south east is undeveloped, but cleared. Across the street to the north is the Wundowie School and recreation grounds.

#### 4.1.3 Recommendation

Dispose of Land Holding, disclosing its contamination status.



# 4.2 Wundowie Freehold #2 – 6 Leschenaultia Road, Wundowie

## 4.2.1 Summary

Owner	CT Details	Adjoining Zoning	Area	Condition	Services
Shire of Northam	Volume / Folio: 1452-152 Plan:	Industrial	3500m²	Shed	Power, Water
Photograph:					

Recommendation:

### 4.2.2 Comment

Wundowie Freehold No.2 (6 Leschenaultia Road) is currently utilised by the Shire of Northam as a works depot. The depot site is located on the western side of the Wundowie town site, and the land slopes upwards to the west. The land on the site is mostly cleared, but to the hill to the west it remains natural bushland. The depot site contains only one shed and is opposite residential housing.

### 4.2.3 Recommendation

As a Shire of Northam works depot based in the western parts of the Shire, it is desirable to keep the depot. This may become particularly important with a new subdivision planned north of the Wundowie town site, where this depot is based.



# 4.3 Wundowie Freehold #4 - Great Eastern Highway/Bodegeoro Road, Wundowie A1399

# 4.3.1 Summary

Owner		CT Details	Adjoining Zoning	Area	Condition	Services
Shire Northam	of	Volume / Folio: 1704-720 Plan:	Rural/Smallh oldings Ag Local	255080m <sup>2</sup>	Old Travellers Hut	
Photograph:		1	230 248	25.	291	



Recommendation:

## 4.3.2 Comment

Wundowie Freehold No.4 (Great Eastern Highway/Bodegeoro Road) is located approximately 5.5 kilometres south west of the Wundowie town site. It is located directly to the east of the El Cabello Golf Course. The site contains Heritage Listed Old Travellers Hut and is moderately vegetated with a water course through the centre of the lot. The land slopes moderately to the north, where a rural residential development is located.

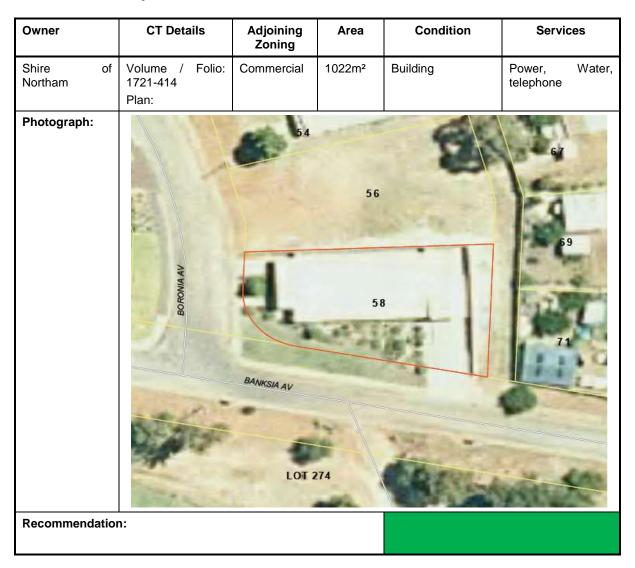
### 4.3.3 Recommendation

Retain and improve Land Holding.



# 4.4 Wundowie Freehold #5 – 58 Boronia Avenue, Wundowie A1781

## 4.4.1 Summary



#### 4.4.2 Comment

Wundowie Freehold No.5 (58 Boronia Avenue) is currently utilised by the Wundowie Medical Centre. The Medical Centre is located centrally within the Wundowie town site. The site slopes towards the south where the Wundowie Recreation centre is located. The site contains one building, a tree and a car park.

### 4.4.3 Recommendation

Retain ownership for the continued use as the Medical Centre for the Wundowie town site and surrounds.



# 4.5 Wundowie Freehold #6 – 2 Kingia Road, Wundowie A15662

## 4.5.1 Summary

Owner	CT Details	Adjoining Zoning	Area	Condition	Services
Shire of Northam	Volume / Folio: 2229-191 Plan: DP206026	Residential R20	936m²	Vacant	Power, Water
Photograph:	7		NORTHAM,	67	FERNIE RO
Recommendation	n:				

### 4.5.2 Comment

Wundowie Freehold No.6 (2 Kingia Road) is currently a vacant residential site. It is located on the eastern side of the Wundowie town site. To the east of the block the town site has ended and it is well vegetated. The lot is zoned residential and is in amongst other residential dwellings. There are a number of shade trees located on the site. In addition, it adjoins 42 (Lot 234) Balga Terrace, Wundowie which is a vacant lot also owned by the Shire of Northam.

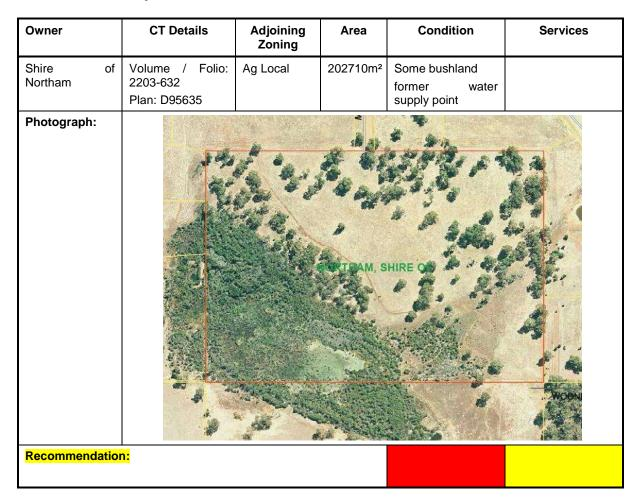
#### 4.5.3 Recommendation

It is recommended to dispose of the property with requirement that the building has a residential dwelling constructed within 12 months.



# 4.6 Wundowie Freehold #7 – Lot 160 Sims Road, Wundowie A2407

### 4.6.1 Summary



### 4.6.2 Comment

Wundowie Freehold No.7 (Lot 160 Sims Road) was formerly used as a water supply point. It is located approximately 3 kilometres north east of the Wundowie town site. The sites south west corner is quite well vegetated, and it appears that there are some small lakes in amongst the tree cover. The remaining portions of the site are moderately vegetated and to the north of the site is a partially developed rural residential area. The surrounding subdivision has provided road access to the site, and this property could be subdivided in the same way, bearing in mind the wetland must be protected.

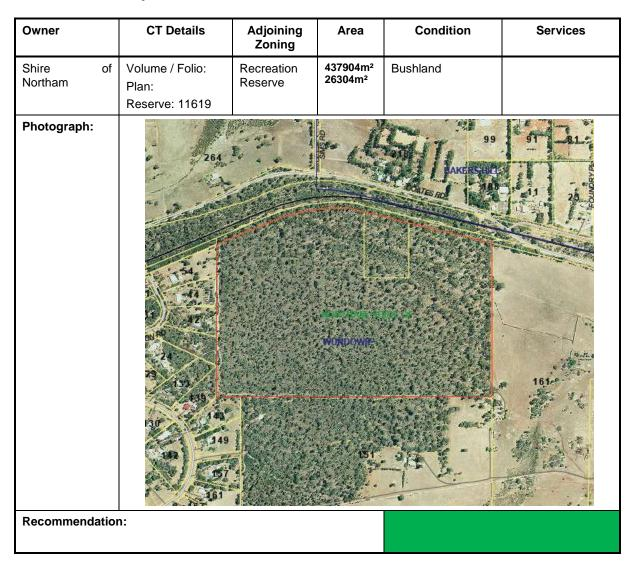
### 4.6.3 Recommendation

It is recommended the Shire develop the land (subdivide, construct infrastructure including roads) and sell the property.



# 4.7 Wundowie Reserve #I – Lot 2, 858, 028, 581 Coates Road, Wundowie A1210

## 4.7.1 Summary



#### 4.7.2 Comment

Wundowie Reserve No.1 (Lot 2, 858, 028, 581 Coates Road) is currently unutilised bushland. There is the possibility of use in the future for a portion of it for stormwater management. The land is located approximately 2.5 kilometres east of the Wundowie town site. The land slopes up towards the south. The parcel has rural residential developments to the west and north of the site and there is cleared agricultural land to the east.

### 4.7.3 Recommendation

As a large site of uncleared vegetation in a largely cleared Shire, it is recommended that the Shire retains the property, as it may be suitable for stormwater management in future.



# 4.8 Wundowie Reserve #2 – Lot 158 Boronia Avenue, Wundowie A322

## 4.8.1 Summary

Owner	CT Details	Adjoining Zoning	Area	Condition	Services
Shire of Northam	Volume / Folio: 3018-19 Plan: Reserve: 24259 Vesting: I952580	Public Purpose	5577m²	Hall and Library (3 buildings and a carpark)	Power, Water, telephone
Photograph:		T 276 LOT	-		48 50 52 54 56
Recommendatio	n:				

## 4.8.2 Comment

Wundowie Reserve No.2 (158 Boronia Avenue) is located in the Wundowie town centre. The site is contains four buildings and two sealed car parks. These buildings are utilised as a hall, day care centre, toilet facilities and a community centre (library / telecentre). The property is relatively level and contains some scrubby vegetation along the northern and western edges.

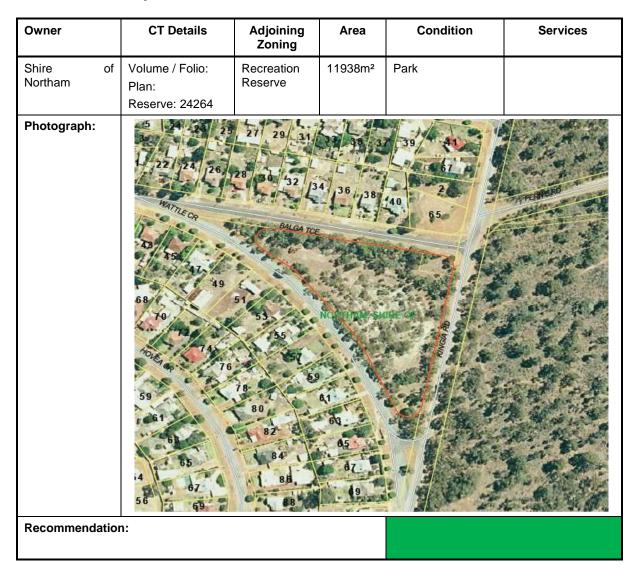
### 4.8.3 Recommendation

It is recommended the property is retained as the community centre, hall and pre-primary serve as important social community infrastructure for the Wundowie community.



# 4.9 Wundowie Reserve #3 – Lot 160 Kingia/Wattle Road, Wundowie A318

## 4.9.1 Summary



#### 4.9.2 Comment

Wundowie Reserve No.3 (160 Kingia/Wattle Road) is currently utilised as a park in the town site of Wundowie. The park is located in the eastern side of the Wundowie town site. There are shade trees planted along the boundaries of the park, which are defined by three roads, Balga Terrace, Wattle Crescent and Kingia Road. The park is located in a residential area that exists on all sides bar the east which is industrial zoned bushland.

### 4.9.3 Recommendation

As a park within the Wundowie town site, it is recommended that the Shire retains the property and improves the presentation of the property.



# 4.10 Wundowie Reserve #4 - Lot 273, 274, 377 Kingia/Boronia/Hawke Avenue, Wundowie A323

# 4.10.1 Summary

Owner		CT Details	Adjoining Zoning	Area	Condition	Services
Shire Northam	of	Volume / Folio: Plan: Reserve: 24266	Recreation Reserve	4249m² 65802m² 3089m²	2 ovals, buildings and water tank	Power, Water
Photograph:		1	A 9 5 1 2 44 SONOWAY LOT 158 BANKSIA A)	6 61 56 56 58 LOVA	78 61 80 61 82 65 67 86 69 71 82 75	
Recommenda	atio	n:				

### 4.10.2 Comment

Wundowie Reserve No.4 (LOT 273, 274, 377 Kingia/Boronia/Hawke Avenue) is located in the centre of the Wundowie town site. The property contains two grassed fields for sporting recreation activities, as well as two buildings. The site is also utilised as Wundowie Primary School's sporting fields, given their proximity to the site. There is bushland along the edges of the lot, as well as some shade trees contained between the two fields. The lot is on a slight slope, but the fields have been rendered flat to allow their utilisation for sporting recreation.

#### 4.10.3 Recommendation

That the parcel be retained by the Shire of Northam as it serves as a sporting recreation reserve for the Wundowie town site and surrounding residents.



# 4.11 Wundowie Reserve #5 - Lot 276 Boronia Avenue, Wundowie A320

# 4.11.1 Summary

Owner	CT Details	Adjoining Zoning	Area	Condition	Servic	es
Shire of Northam	Volume / Folio: 3013-308 Plan: Reserve: 24267	Recreation Reserve	4028m²	Tennis court, car park	Power, telephone	Water,
Photograph:	26 24 18		LOT 275	BANKSIA AV	4	

**Recommendation:** 

#### 4.11.2 Comment

Wundowie Reserve No.5 (276 Boronia Avenue) is currently being utilised as a sporting reserve, namely tennis, by the Wundowie community. The property is located in the centre of the Wundowie town site. The lot contains some tennis courts and a car park. The property is adjacent to the Wundowie Recreation Grounds.

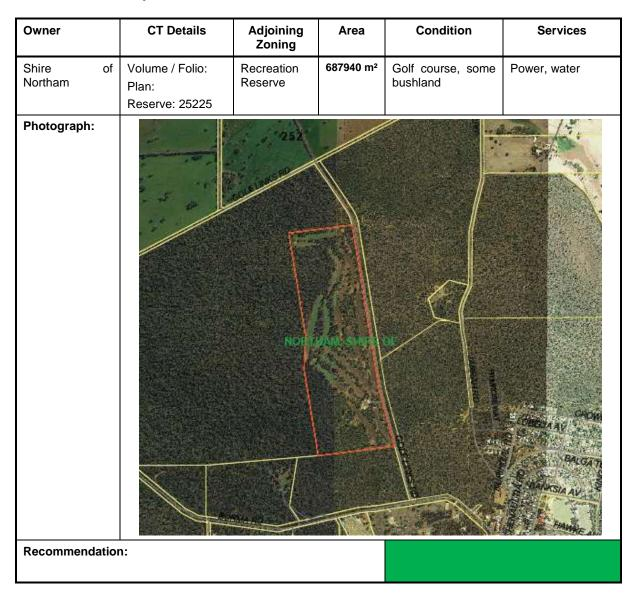
### 4.11.3 Recommendation

That the parcel is retained by the Shire of Northam as it serves as a sporting recreation reserve for the Wundowie town site and surrounding residents.



# 4.12 Wundowie Reserve #6 - Lot 27957 Golf Links Road, Wundowie A1200

## 4.12.1 Summary



### 4.12.2 Comment

Wundowie Reserve No.6 (Lot 27957 Golf Links Road) is currently being utilised by Wundowie as a golf course. The course is located about 1.5 kilometres North West of the Wundowie town site, in amongst remnant bushland. The course is 1.5 kilometres long from north to south and 400 metres wide.

## 4.12.3 Recommendation


That the parcel is retained by the Shire of Northam as it serves as a golf recreation reserve for the Wundowie town site and surrounding residents.



# 4.13 Wundowie Reserve #7 – Lot 312 Boronia Avenue, Wundowie A1589

# 4.13.1 Summary

Owner	CT Details	Adjoining Zoning	Area	Condition	Services
Shire of Northam	Volume / Folio: 3018-36 Plan: Reserve: 27917 Vesting: L60223	Public Purpose - Fire station	1012m²	2 sheds Ex-Fire Shed	Power, water, telephone
Photograph:		6		The same	0[2(8)



Recommendation:

### **4.13.2** Comment

Wundowie Reserve No.7 (312 Boronia Avenue) was previously being utilised as a fire department shed. It is currently utilised as the Wundowie Men's Shed. The property is located at the southern end of the Wundowie town site. It contains two sheds and there are trees growing along the northern edge of the lot. The lot slopes slightly to the east, and in this direction is predominantly cleared, undeveloped land. To the north and west is residential and commercial development. The reserve is vested in the Shire of Northam for Seniors.

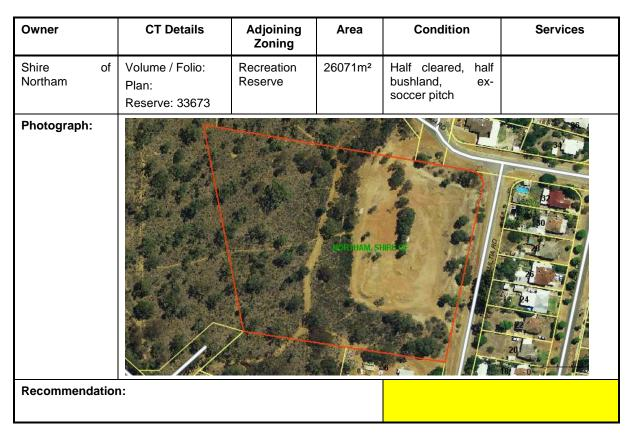
## 4.13.3 Recommendation

That the Shire retain the Land Holding.



# 4.14 Wundowie Reserve #8 – Lot 401 Farrah/Leschenaultia Road, Wundowie A1599

## 4.14.1 Summary



## 4.14.2 Comment

Wundowie Reserve No.8 (Lot 401 Farrah/Leschenaultia Road) is currently unutilised. Half the site is cleared of bushland as it was once a soccer pitch. The site is located on the western side of the Wundowie town site, with the land sloping upwards to the west. To the east is residential development. There is a proposal by Landcorp for the land to be rezoned for composite zone (Residential / Light and Service Industrial). Council previously resolved to request Landcorp to redevelop the landholding under the Townsite development project. The Land is proposed to be converted to freehold title and redeveloped by Landcorp.

#### 4.14.3 Recommendation

That the Land to be converted to freehold title by Landcorp.



# 4.15 Wundowie Reserve #9 – Lot 410, 411 Kuringal/Jarrah Road, Wundowie A325

### 4.15.1 Summary

Owner		CT Details	Adjoining Zoning	Area	Condition	Services
Shire c Northam	of	Volume / Folio: Plan: Reserve: 35772	Residential – Aged Accommodation	5765m², 5683m²	4 buildings, some bushland Kuringal Village (aged person homes)	Power, water
Photograph:				5		
Recommendati	ior	n:				

#### **4.15.2** Comment

Wundowie Reserve No.9 (Lot 410, 411 Kuringal/Jarrah Road) is currently being developed into a housing project called Kuringal Village. The village is located on the western edge of the Wundowie town site. At present there are eight units developed on the site. The rest of the lot contains bushland and represents an opportunity for further residential dwellings to be constructed in the future. The site slopes upwards towards the west, into bushland. In 2012 a unit was vacant without any interested parties on the waiting list for a significant period of time, therefore it is considered the remainder of the land should not be developed until there is demonstrated interest.

#### 4.15.3 Recommendation

That the land is retained and not developed further until there is demonstrated demand for further units on the Kuringal Village site.



# 4.16 Wundowie Reserve #10 - Lot 28691 Wandoo Parade, Wundowie A314

## 4.16.1 Summary

Owner	CT Details	Adjoining Zoning	Area	Condition	Services
Shire of Northam	Volume / Folio: Plan: Reserve: 38386	Recreation Reserve	6358m²	Swimming pool	Power, water
Photograph:			WANDOO PO		DI 6

# 4.16.2 **C**omment

Recommendation:

Wundowie Reserve No.10 (Lot 28691 Wandoo Parade) is currently being utilised as a public swimming pool for the town site of Wundowie. The pool site is located in the south west of the Wundowie town site. On the property there are a number of buildings and a swimming pool. To the south of the property is industrial zoned land and to the north are commercial and residential developments.

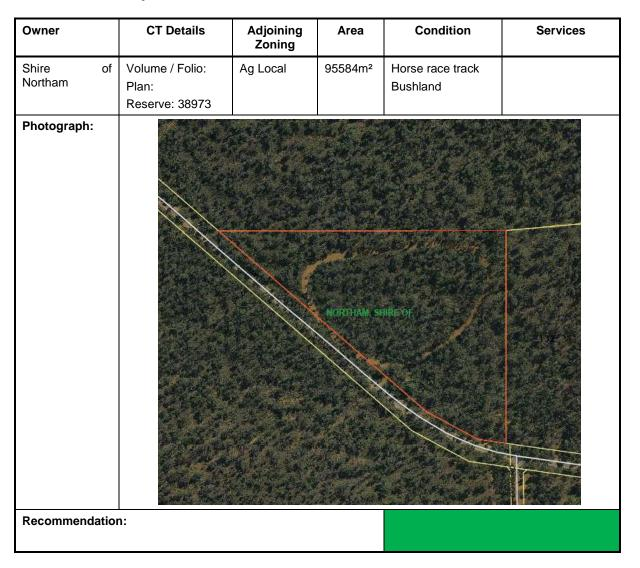
#### 4.16.3 Recommendation

It is recommended the parcel of land is retained as the public swimming pool serves the Wundowie community and surrounding residents.



# 4.17 Wundowie Reserve #11 - Lot 28796 Burma Road, Wundowie A1612

## 4.17.1 Summary



## **4.17.2** Comment

Wundowie Reserve No.11 (Lot 28796 Burma Road) is currently vested in the Shire for 'recreation (trotting training track) and is utilised as a horse racing track. The track is located in bushland approximately 2.5 kilometres west of the Wundowie town site. The land slopes to the south eastern corner of the site. There are no buildings on the site, just a cleared racing track. The reserve could be retained or transferred to the DEC.

### 4.17.3 Recommendation

It is recommended the Shire of Northam retain ownership of the land that the horse racing track is situated on as it is utilised for recreation and is located in bushland that may be illegal to clear, hindering development potential.



# 4.18 Wundowie Reserve #12 – Lot 28707 Coates Road, Wundowie A1222

## 4.18.1 Summary

Owner		CT Details	Adjoining Zoning	Area	Condition	Services
Shire Northam	of	Volume / Folio: Plan: Reserve: 39137	Public Purpose – Water supply	14006m²	Wundowie Dam	Water
Photograph:				NORTHAM, SHI	RE OF	
Recommenda	atio					

### **4.18.2** Comment

Wundowie Reserve No.12 (Lot 28707 Coates Road) is currently the site of Wundowie Dam. The dam site is approximately 750 metres east of the Wundowie town site. The dam is used to water the Wundowie recreation grounds. The site is surrounded by bushland.

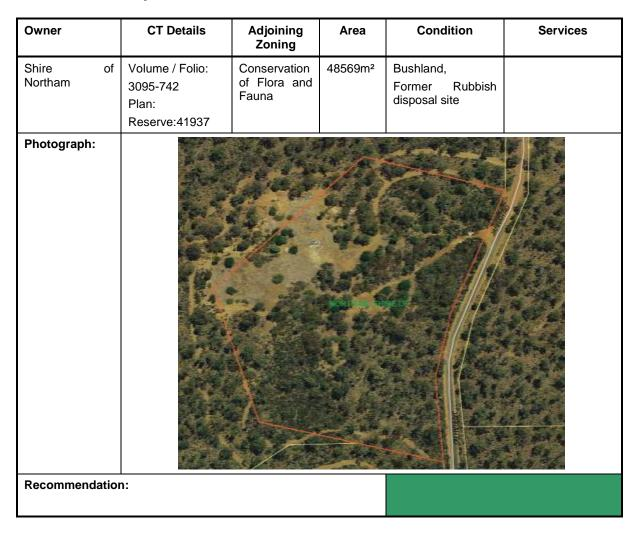
### 4.18.3 Recommendation

It is recommended the property is retained as it contains a dam on site that is utilised to water the sporting fields within the Wundowie town site.



# 4.19 Wundowie Reserve #13 – Lot 28797 Jarrah Road, Wundowie A2042

### 4.19.1 Summary



#### **4.19.2** Comment

Wundowie Reserve No.13 (Lot 28797 Jarrah Road) is currently utilised as the Wundowie town site's rubbish disposal site. The lot is located approximately 1.5 kilometres north of the Wundowie town centre, on the Woondowing Nature Reserve. The site is surrounded by dense bushland and is on a hill above Wundowie, with the lot sloping upwards to the east. The site contains an unsealed access road and a small clearing in the bush that covers most of the property. Water Corporation has expressed an interest in acquiring the Reserve for water supply purposes but this was withdrawn.

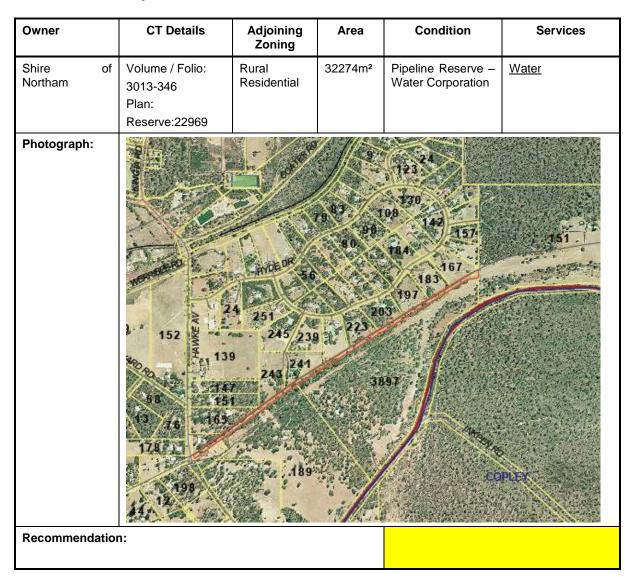
#### 4.19.3 Recommendation

It is recommended the Shire retain this property since it is potentially a contaminated site and retention ensures the site is managed responsibly.



# 4.20 Wundowie Reserve #14 - Lot 2 & 27298 Great Eastern Highway, Wundowie A1569

## 4.20.1 Summary



#### **4.20.2** Comment

Wundowie Reserve No.14 (Lot 2 & 27298 Great Eastern Highway) is currently utilised as a pipeline easement for the Water Corporation. The Water Corporation is intending to vest control of the site from the Shire of Northam.

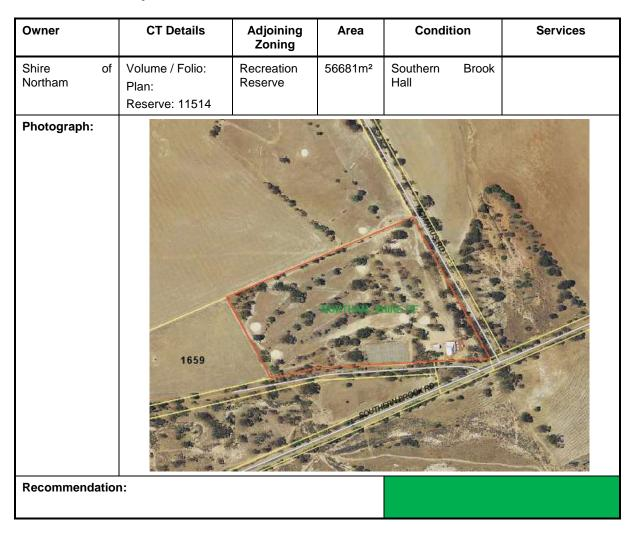
### 4.20.3 Recommendation

It is recommended that the Shire transfers the reserve to the Water Corporation.



# 4.21 Southern Brook Reserve #I - Southern Brook Road, Southern Brook A998

### 4.21.1 Summary



#### 4.21.2 Comment

Southern Brook Reserve No.I (Southern Brook Road) is currently utilised as the Southern Brook Hall. The site is located approximately 11.5 kilometres north east of the Grass Valley town site. The site is also approximately 20.5 kilometres north west of Northam. The property contains a golf course, the Southern Brook Hall and a bitumised area. This is located in amongst cleared agricultural land.


#### 4.21.3 Recommendation

It is recommended that the Shire of Northam retain the property as it contains a hall and golf course serving nearby residents, for the recreation value to surrounding residents.



# 4.22 Malabaine Freehold #I - Southern Brook Road, Malabaine

## 4.22.1 Summary



### **4.22.2** Comment

Malabaine Freehold No.1 (Southern Brook Road) contains a monument. The parcel of land is located approximately 10.5 kilometres north east of the Northam town site and 8.5 kilometres north west of the Grass Valley town site The site is cleared, except for a tree of two and is located on the corner of Habgood and Southern Brook Roads.

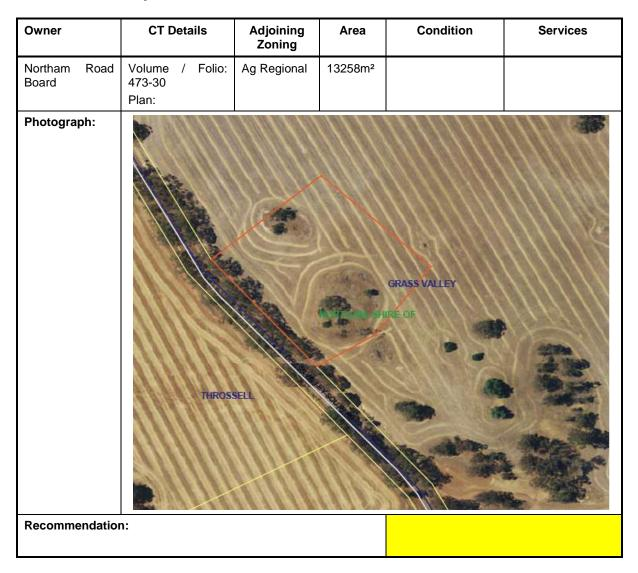
### 4.22.3 Recommendation

It is recommended to retain the property as it contains a monument.



# 4.23 Grass Valley Freehold #I Grass Valley South Road, Grass Valley

## 4.23.1 Summary



### **4.23.2** Comment

Grass Valley Freehold No.1 (Grass Valley South Road) is currently utilised as grazing land by adjoining land owner. The parcel is located approximately 4.5 kilometres south of Grass Valley and 14.5 kilometres east of Northam town sites. The site is predominantly cleared of vegetation and is on a slight slope.

#### 4.23.3 Recommendation

It is recommended to dispose of the landholding and amalgamate with the surrounding land.



# 4.24 Grass Valley Freehold #2 - 57 Grass Valley North Road, Grass Valley

## 4.24.1 Summary

Owner	CT Details	Adjoining Zoning	Area	Condition	Services
Northam Road Board	Volume / Folio: 481-84 Plan:	Ag Regional	9810m²		
Photograph:			NORTHAM S	SS VALLEY NORTH POLOT 20	
Recommendation	n:				

#### **4.24.2** Comment

Southern Brook Freehold No.1 (57 Grass Valley North Road) is currently utilised as a communication tower. The parcel is located approximately 4 kilometres north of Grass Valley and 12.5 kilometres east of Northam town sites. The site is predominantly cleared of vegetation and is on a slight slope.

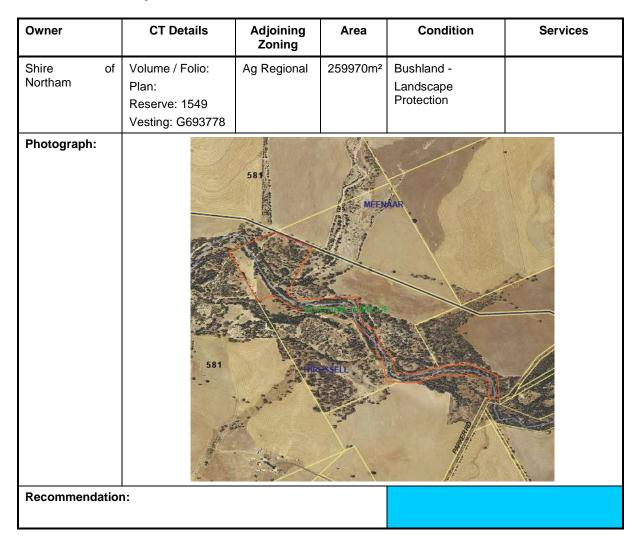
### 4.24.3 Recommendation

It is recommend that the Shire create an easement for access and infrastructure and sell the property to the adjoining property owner.



# 4.25 Grass Valley Reserve #I - Lot 29212 Parker Road, Grass Valley A1502

## 4.25.1 Summary



#### **4.25.2** Comment

Grass Valley Reserve No.1 (Lot 29212 Parker Road) is currently unutilised bushland earmarked for landscape protection. The property is located approximately 11 kilometres south east of Grass Valley's town site. The site follows a river valley and is covered in remnant bushland. This lot is one of a few containing bushland in this area. The land is zoned Agriculture Regional and as such there are cleared farm lands in the vicinity. The site slopes into the river valley which runs right through the middle of the land.

### 4.25.3 Recommendation

It is recommended that the Shire of Northam 'swap' the land with the Department of Environment and Conservation / Department of Water since the site is set aside for "landscape protection" and located along a river plain, in return for allowing the Shire to convert an equivalent portion of Shire reserve into freehold.



# 4.26 Grass Valley Reserve #2 - Lot 29146 Clydesdale Road, Grass Valley A1505

### 4.26.1 Summary



### **4.26.2** Comment

Grass Valley Reserve No.2 (Lot 29146 Clydesdale Road) is currently unutilised bushland; it is a historic watering location. The property is located approximately 3 kilometres east of the Grass Valley town site. The lot is in an area of remnant bushland, located a little north of Clydesdale Road. The surrounding land is mostly cleared agricultural land, hence the Ag Regional zoning.

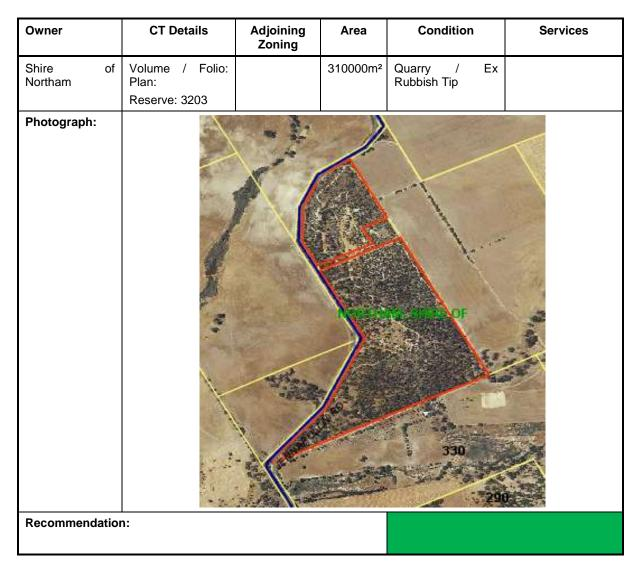
#### 4.26.3 Recommendation

It is recommended the Shire write to adjoining landowner advising of the historic watering site, requesting they protect it, and thanking them for past maintenance.



# 4.27 Grass Valley Reserve #3 - Jennapullin Road, Grass Valley

# 4.27.1 Summary



### **4.27.2** Comment

Grass Valley Reserve No.3 (Jennapullin Road) is currently utilised as a quarry, located approximately 4 kilometres north of the Grass Valley town site. Previously the land has been used for rubbish disposal and for sand/gravel extraction. The parcel of land contains remnant bushland; however it is traversed by tracks and contains a number of bare gravel patches. The site is generally level and slopes slightly downwards to the west. The surrounding land is mostly cleared agricultural land.

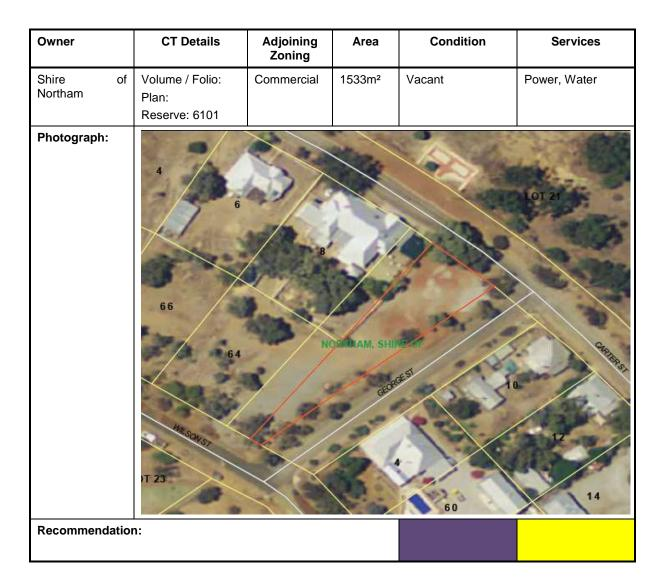
### 4.27.3 Recommendation

It is recommended to retain the site as it may be potentially contaminated.



# 4.28 Grass Valley Reserve #4 - Lot 133 George Street, Grass Valley A1616

## 4.28.1 Summary



### **4.28.2** Comment

Grass Valley Reserve No.4 (Lot 133 George Street) is currently utilised as a car parking location. The site is located along the northern side of George Street in the Grass Valley town site. The site is level and cleared with the exception of a tree or two. The sites location next to the Grass Valley Tavern is potentially a reason to keep the site as a reserve for car parking. However there is some 2 hectares of land surrounding the Town Hall, although it is not all cleared.

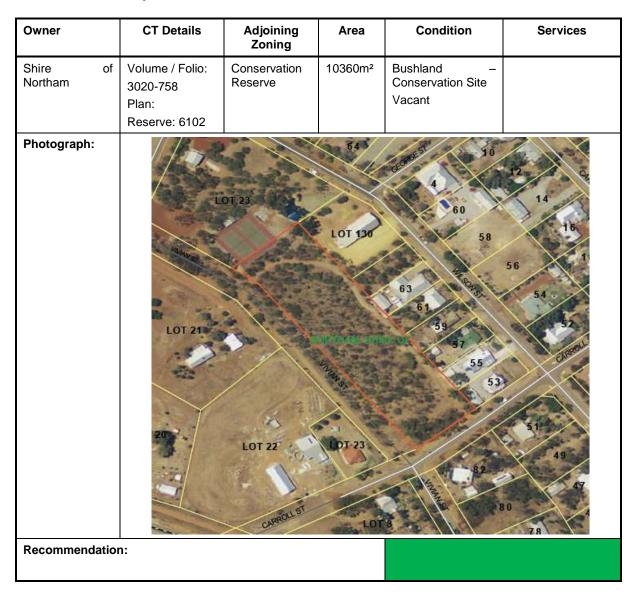
#### 4.28.3 Recommendation

It is recommended to dispose of the land and amalgamate with adjoining landholding.



# 4.29 Grass Valley Reserve #5 - Lot 129 Vivian Street, Grass Valley A407

# 4.29.1 Summary



#### **4.29.2** Comment

Grass Valley Reserve No.5 (Southern Brook Road) is currently unutilised bushland. It is a conservation site. The property is located in the Grass Valley town site, in a central location. It is surrounded by developed housing. The property is on relatively flat ground and the bushland on the site is relatively dense.

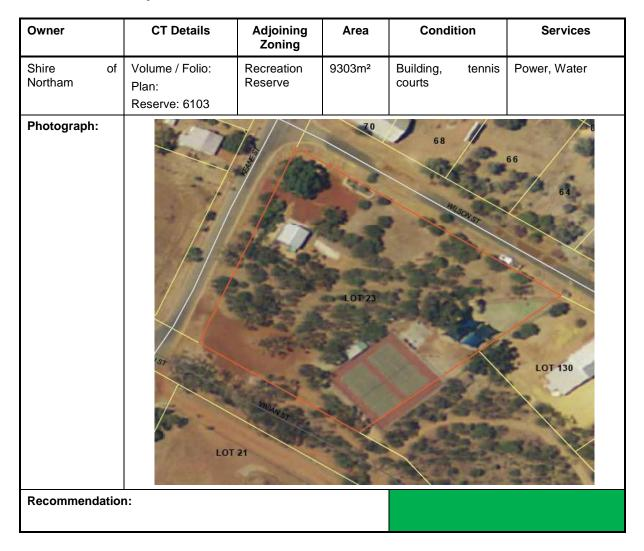
### 4.29.3 Recommendation

It is recommended that the Shire of Northam retain the site as a conservation site, for park land.



# 4.30 Grass Valley Reserve #6 – Lot 23 Keane Street, Grass Valley A991

### 4.30.1 Summary



#### **4.30.2** Comment

Grass Valley Reserve No.6 (Lot 23 Keane Street) is currently utilised as a tennis facility for Grass Valley. The site fronts the corner of Kean and Wilson Streets in the town site of Grass Valley. Contained on the site is a children's playground, some tennis courts and a building. The site is next door to the Grass Valley Hall. The parcel is relatively level and contains some bushland in the southern corner.

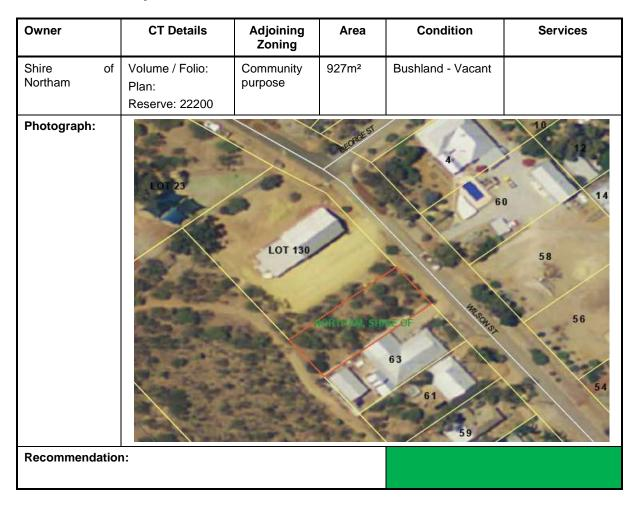
### 4.30.3 Recommendation

It is recommended the Shire of Northam retain this parcel for the Grass Valley community as a sporting recreation reserve.



# 4.31 Grass Valley Reserve #7 - Lot 113 Wilson Street, Grass Valley A997

## 4.31.1 Summary



#### 4.31.2 Comment

Grass Valley Reserve No.9 (Lot 113 Wilson Street) is currently vacant land that is located in the centre of the Grass Valley town site. The site has some trees on it, and backs onto a parcel of land that contains remnant vegetation on it. The site is relatively flat. It is zoned for community purposes and is next to the Grass Valley Hall.

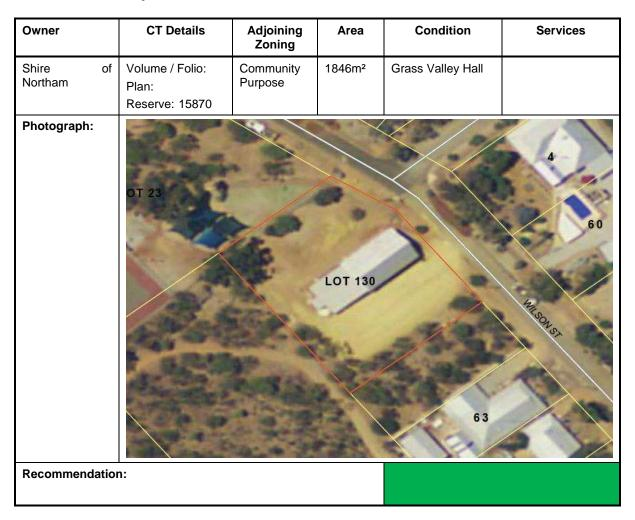
#### 4.31.3 Recommendation

It is recommended to retain the property.



# 4.32 Grass Valley Reserve #8 - Lot 130 Wilson Street, Grass Valley A999/A476

## 4.32.1 Summary



#### **4.32.2** Comment

Grass Valley Reserve No.14 (Lot 130 Wilson Street) is currently utilised as Grass Valley Hall. The hall is located in the Grass Valley town site. The property is on level land and cleared of vegetation besides a few shade trees. The site contains one building, the Grass Valley Hall.

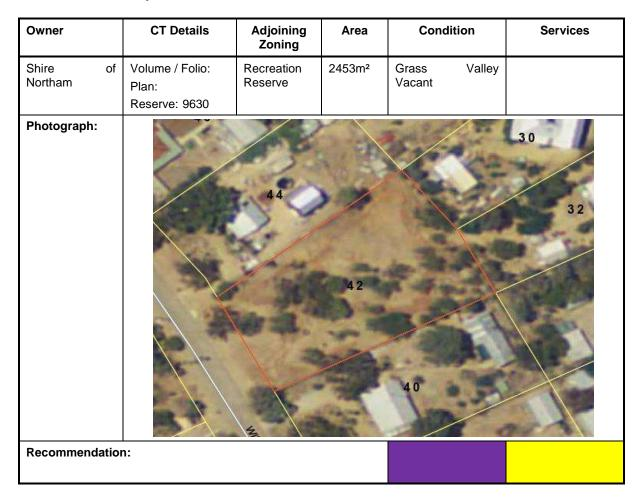
#### 4.32.3 Recommendation

It is recommended the Shire retain the property as a community hall that serves the Grass Valley community and surrounding residents.



# 4.33 Grass Valley Reserve #9 - Lot 53 Wilson Street, Grass Valley A403

## 4.33.1 Summary



## **4.33.2** Comment

Grass Valley Reserve No.15 (Lot 53 Wilson Street) is currently unutilised vacant Grass Valley residential land. The parcel is located within the Grass Valley town site and contains some bushland on site. The lot is flat and is zoned residential. It is also surrounded by partially developed residential land.

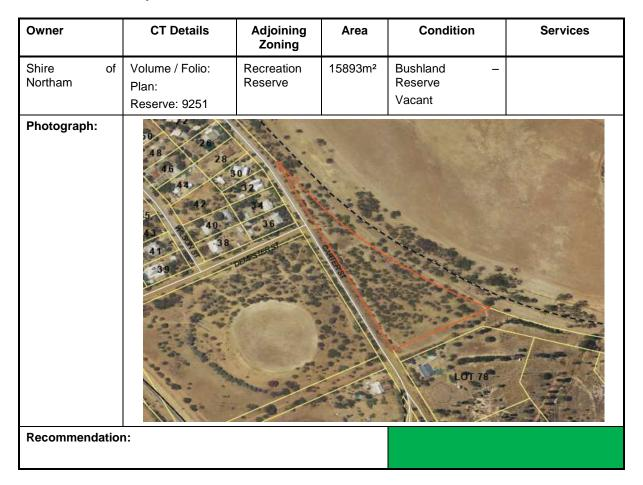
#### 4.33.3 Recommendation

It is recommended the Shire dispose of the land holding.



# 4.34 Grass Valley Reserve #10 - Lot 71 Carter Street, Grass Valley A477

# 4.34.1 Summary



### **4.34.2** Comment

Grass Valley Reserve No.7 (Lot 71 Carter Street) is a triangular portion of land on the western edge of the Grass Valley town site, to the west of the lot is the sporting oval. The site still contains bushland and has a large street frontage to Carter Street. To the east of the lot is cleared agricultural land.


#### 4.34.3 Recommendation

It is recommended to retain the landholding.



# 4.35 Grass Valley Reserve #11 - Lot 122 Dempster Street, Grass Valley A471

## 4.35.1 Summary



### **4.35.2** Comment

Grass Valley Reserve No.8 (Lot 122 Dempster Street) is currently utilised as an open space for the Grass Valley community. The site is located at the southern end of the Grass Valley town site. The lot is still covered with some remnant vegetation in the northern portion of the lot. There is one oval in the middle with practice cricket wickets and some cleared land to the west of it.

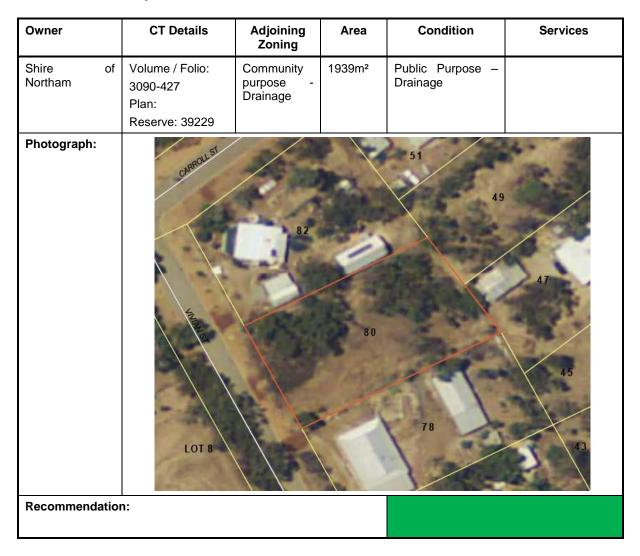
### 4.35.3 Recommendation

It is recommended the Shire of Northam retain this parcel for the Grass Valley community as a sporting recreation reserve.



# 4.36 Grass Valley Reserve #12 - Lot 69 Vivian Street, Grass Valley A405

## 4.36.1 Summary



#### **4.36.2** Comment

Grass Valley Reserve No.10 (Lot 69 Vivian Street) is vacant land that is currently utilised as a drainage reserve. The lot is currently vacant and is located amongst residential development within the Grass Valley town site. There are a few scattered trees on the lot, and the lot is quite level.

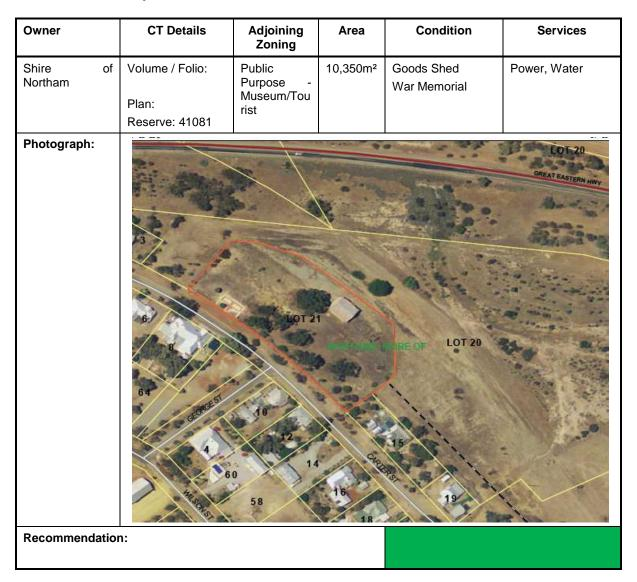
#### 4.36.3 Recommendation

It is recommended that the Shire of Northam retain the property. The property is utilised as drainage in the Grass Valley town site.



# 4.37 Grass Valley Reserve #13 - Lot 21 Carter Street, Grass Valley A1811

## 4.37.1 Summary



#### **4.37.2** Comment

Grass Valley Reserve No.11 (Lot 21 Carter Street) is a cleared site in the Grass Valley town site with an old Goods Shed and War Memorial. The site appears to be undeveloped and contains a few shade trees. It is a relatively level lot and is located across the street from the Grass Valley Tavern.

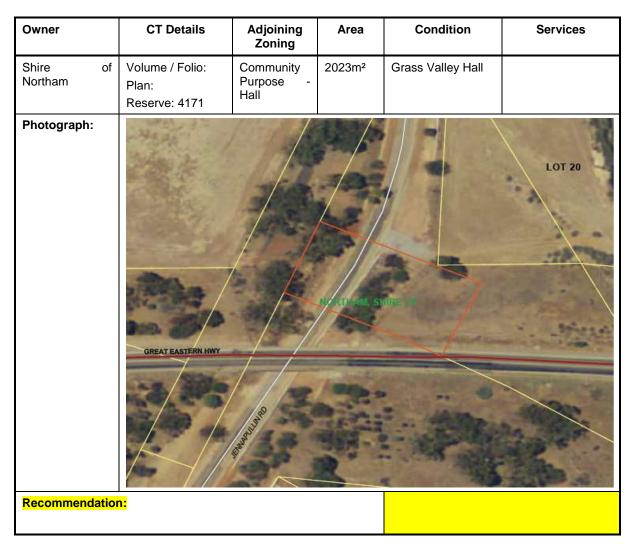
#### 4.37.3 Recommendation

It is recommended that the Shire of Northam retain the site as it is currently a public purpose site utilised as a museum.



# 4.38 Grass Valley Reserve #14 – Reserve 4171 Jennapullin Road, Grass Valley A1511

## 4.38.1 Summary



#### **4.38.2** Comment

Grass Valley Reserve No.12 (Reserve 4171 Jennapullin Road) is currently vacant land with constructed Jennapullin Road traversing the site. The Engineering Department has advised the land is not required for its purposes, so it is recommended to transfer the land to Main Roads, since the majority of the reserve is within the Great Eastern Highway Road Reserve.

#### 4.38.3 Recommendation

It is recommended the Shire transfer the reserve to Main Roads WA.



# 4.39 Grass Valley Reserve #15 – Lot 29038 Malabaine Road, Grass Valley A2025

## 4.39.1 Summary

Owner	CT Details	Adjoining Zoning	Area	Condition	Services
Shire of Northam	Volume / Folio: 3035-503 Plan: 2636 Reserve: 14570	Ag Regional	4430m²		
Photograph:				HRE W	
Recommendation	n:				

## 4.39.2 Comment

Grass Valley Reserve No.13 (Lot 29038 Malabaine Road) is located approximately 8 kilometres north east of the Northam town site and 6.5 kilometres north west of the Grass Valley town site. The lot is surrounded by cleared agricultural land, and is also cleared, but contains some scattered trees. The lot slopes to the west, as there is a watercourse a few kilometres away in that direction. The property is reserved for historical reasons, as it was the old Malabaine School site, as is the old Malabaine School site.

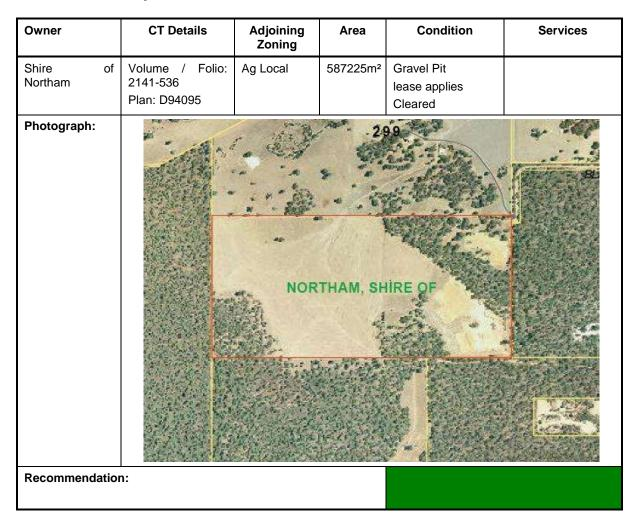
#### 4.39.3 Recommendation

It is recommended the Shire of Northam dispose of the property and create an access easement over the area.



# 4.40 Bakers Hill Freehold #I – Lot 291 Blackberry Close, Bakers Hill A2418

## 4.40.1 Summary



#### **4.40.2** Comment

Bakers Hill Freehold No.1 (Lot 291 Blackberry Close) is currently utilised as a leased gravel pit. It is located approximately 3.5 kilometres north west of the town site of Bakers Hill and 24 kilometres south west of Northam town site. The site is cleared and has a valley running through the middle of it. There is some remnant vegetation on the site, as is the case with many of the surrounding properties which are mainly bushland, except to the north, where it is cleared like this site. The property does not appear to contain any structures, but on the eastern side there appears to be a gravel pit or two. It is suggested to retain until the gravel is exhausted, then dispose of

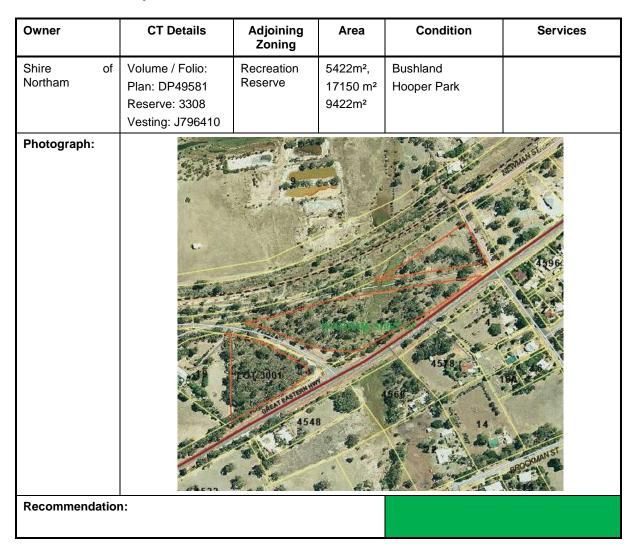
#### 4.40.3 Recommendation

It is recommended to retain as freehold.



## 4.41 Bakers Hill Reserve #1 - Lot 296, 297 & 3301 Yates Street, Bakers Hill A1508

## 4.41.1 Summary



#### **4.41.2** Comment

Bakers Hill Reserve No.1 (Lot 296 & 297 Yates Street) is currently utilised as Hooper Park. The site encompasses three separate lots just to the south west of Bakers Hill town site. All three of the lots front the Great Eastern Highway. The land is covered in bushland and appears to have a drainage channel running through the site. The land slopes downwards towards the middle of the site and to the north. The site contains bushland and is located in the centre of the Bakers Hill town site. As a passive recreation reserve it has value to the surrounding community.

#### 4.41.3 Recommendation

It is recommended for the Shire of Northam to retain ownership and improved functionality and amenity.



# 4.42 Bakers Hill Reserve #2 - Great Eastern Highway/Yates Street, Bakers Hill A635

## 4.42.1 Summary

Owner	CT Details	Adjoining Zoning	Area	Condition	Services
Shire of Northam	Volume / Folio: Plan: Reserve : 4166	Recreation Reserve	8296m²	Hooper Park	
Photograph:				460	4609 4600 4600
Recommendation	n:				

#### **4.42.2** Comment

Bakers Hill Reserve No.2 (Great Eastern Highway/Yates Street) is currently utilised as Hooper Park. The lot is located in the south western end of the Bakers Hill town site. The lot contains some some shade trees, grassed areas and car parking facilities. The land slopes slightly downwards in a north western direction.

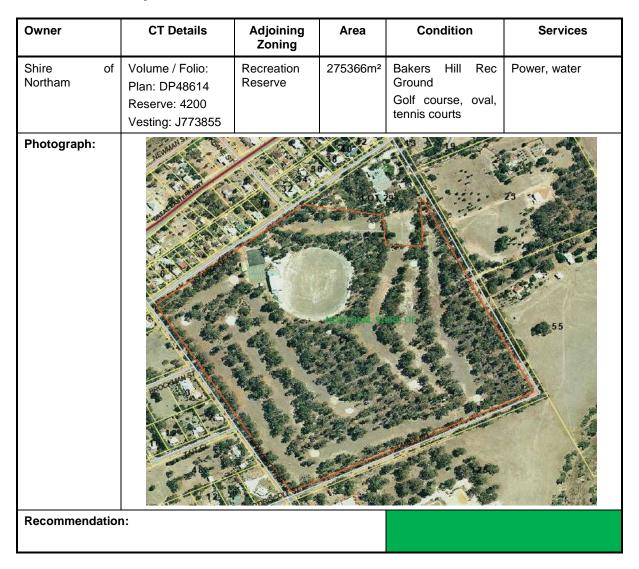
#### 4.42.3 Recommendation

It is recommended for the Shire of Northam to retain ownership and improved functionality and amenity.



# 4.43 Bakers Hill Reserve #3 – Lot 300 Berry Brow Road, Bakers Hill A2762

## 4.43.1 Summary



#### **4.43.2** Comment

Bakers Hill Reserve No.3 (Lot 300 Berry Brow Road) is currently utilised for sporting recreation purposes. The site contains a golf course, oval and tennis courts, with shade trees plated to border each hole of the golf course. The site is located to the south of Bakers Hill town site and slopes downwards towards the north. There is a possibility it could be used as the future town centre if the commercial district is moved away from the Great Eastern Highway.

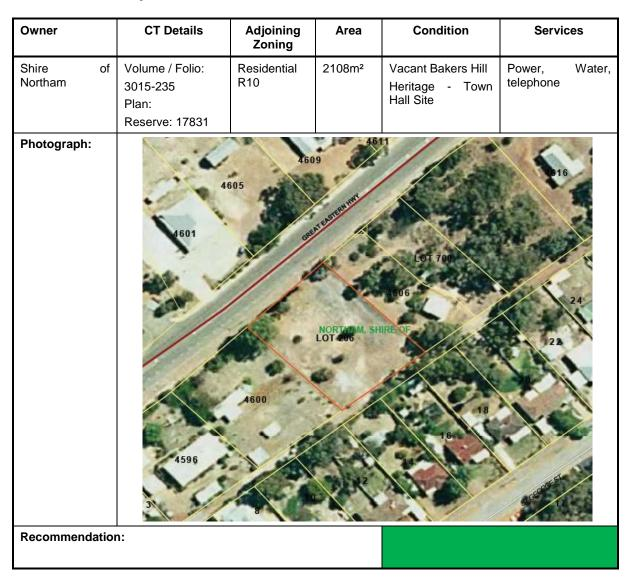
#### 4.43.3 Recommendation

It is recommended the parcel is retained by the Shire of Northam as it serves as a sporting recreation reserve for the Bakers Hill town site and surrounding residents.



# 4.44 Bakers Hill Reserve #4 – Lot 206 Great Eastern Highway, Bakers Hill A1558

## 4.44.1 Summary



#### **4.44.2** Comment

Bakers Hill Reserve No.4 (Lot 206 Great Eastern Highway) is a residential R10 zoned parcel of land that is heritage listed as it is the site of the former Bakers Hill Town Hall. The lot is located centrally in the Bakers Hill town site, fronting the Great Eastern Highway. The only vegetation on the lot is some sparse scrubs.

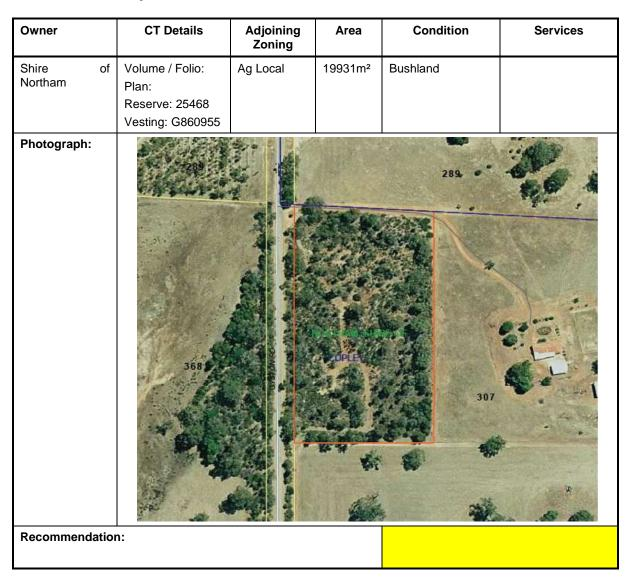
### 4.44.3 Recommendation

It is recommended to retain this landholding.



## 4.45 Bakers Hill Reserve #5 – Lot 29211 Oyston Road, Bakers Hill A1209

## 4.45.1 Summary



#### 4.45.2 **Comment**

Bakers Hill Reserve No.5 (Lot 29211 Oyston Road) is located approximately 5.5 kilometres south west of the Bakers Hill town site. The lot is covered in remnant bushland and slopes slightly in a North West direction. The site is zoned Ag Local and is surrounded by cleared agricultural land.

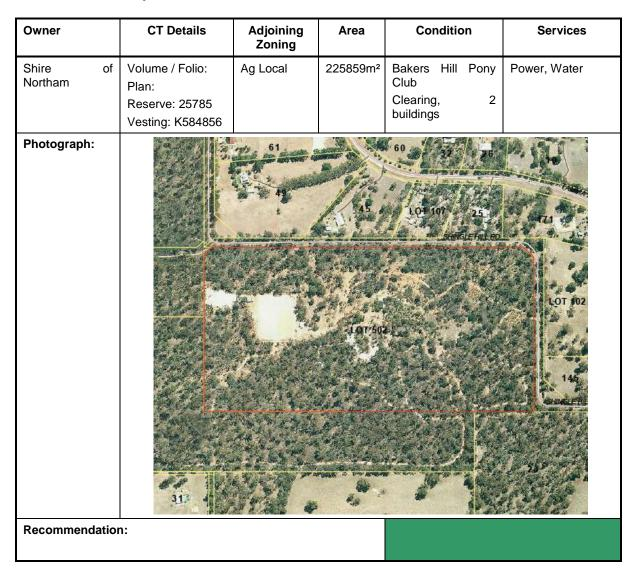
### 4.45.3 Recommendation

It is recommended for the Shire of Northam to liaise with the Department of Environment and Conservation to seek their interest in the site, as it is a site of remaining vegetation in a predominantly cleared agricultural area.



# 4.46 Bakers Hill Reserve #6 – Lot 502 Shingle Hill Road, Bakers Hill A1201

## 4.46.1 Summary



### **4.46.2** Comment

Bakers Hill Reserve No.6 (Lot 502 Shingle Hill Road) was previously utilised as a rubbish disposal site. It is currently utilised as a Pony Club. The club is located approximately 2 kilometres north west of the Bakers Hill town site. The site is 600 metres by 350 metres and is located to the south of a rural residential area. The property contains some remnant vegetation but some has been cleared. There are two clearings on the site as well as two buildings. There are also a number of well-defined tracked running through the land.

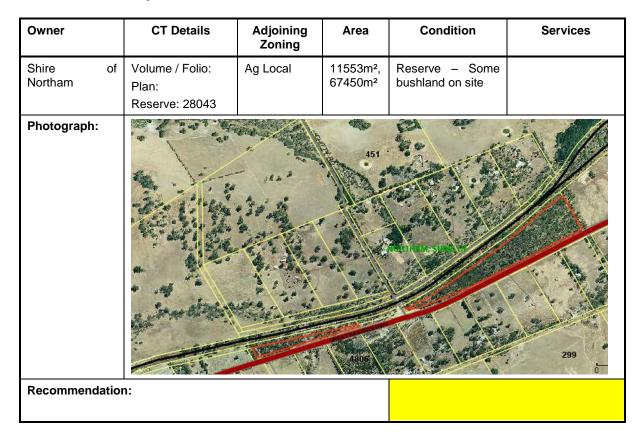
#### 4.46.3 Recommendation

It is recommended to retain the site as is.



# 4.47 Bakers Hill Reserve #7 - Lot 500, 501 Great Eastern Highway, Bakers Hill A1212

## 4.47.1 Summary



## **4.47.2** Comment

Bakers Hill Reserve No.7 (Lot 500, 501 Great Eastern Highway) is currently utilised as (GEH Road reserve?) Parts will need to be used in the future for the "Orange Route". The properties are located approximately 1.5 kilometres east of the Bakers Hill town site and 4.5 kilometres south west of the Clackline town site. The sites follow the Great Eastern Highway for about 1.5 kilometres and they rarely exceed 100 metres in width along their length. The parcels of land are bisected by Chitty Road and are covered in bushland along their length.

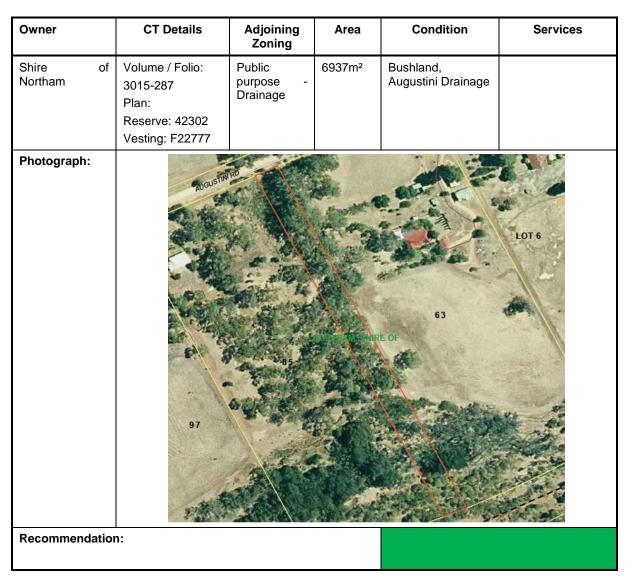
## 4.47.3 Recommendation

It is recommended to transfer to Main Roads vesting.



# 4.48 Bakers Hill Reserve #8 - Lot 288 Augustini/Great Eastern Highway, Bakers Hill A1491

## 4.48.1 Summary



#### **4.48.2** Comment

Bakers Hill Reserve No.8 (Lot 288 Augustini/Great Eastern Highway) is currently utilised as a drainage site for Augustini Road. The lot slopes to the south and is well covered in bushland. The surrounding area is a developing rural residential site. This site is located between two hills, one to the north and one to the south.

## 4.48.3 Recommendation

It is recommended for the Shire of Northam to retain the property as a drainage reserve containing bushland.



# 4.49 Bakers Hill Reserve #9 - Lot 29132 Tamma Road, Bakers Hill A2151

## 4.49.1 Summary

Owner	CT Details	Adjoining Zoning	Area	Condition	Services
Shire of Northam	Volume / Folio: Plan: Reserve: 43254	Recreation Reserve	2334m²	Tamma Road ROW	
Photograph:			NORTHAM	125	

## 4.49.2 Comment

Bakers Hill Reserve No.9 (Lot 29132 Tamma Road) is currently utilised as a firebreak for users of Tamma Road. The property is located approximately 2 kilometres north of the Bakers Hill town site. The lot is cleared and is in an area of rural residential development. Its northern boundary contains an area of uncleared bushland. The lot could be, in future, utilised as a road reserve to enable future rural residential development to occur in the area.

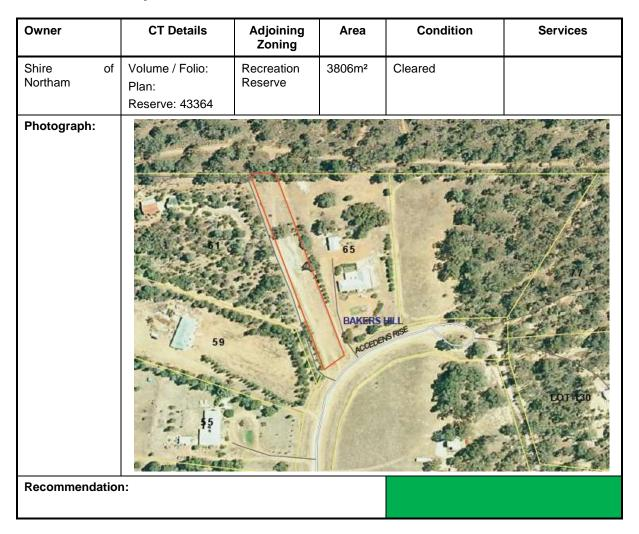
#### 4.49.3 Recommendation

It is recommended to retain to be used as a firebreak.



## 4.50 Bakers Hill Reserve #10 - 29130 Accedens Rise, Bakers Hill A2184

## 4.50.1 Summary



#### **4.50.2** Comment

Bakers Hill Reserve No.10 (29130 Accedens Rise) is located approximately 3 kilometres north of the Bakers Hill town site. The lot is cleared and is in an area of rural residential development. Its northern boundary contains an area of uncleared bushland. The property is currently used as a firebreak. The lot could be, in future, utilised as a road reserve to enable future rural residential development to occur in the area.

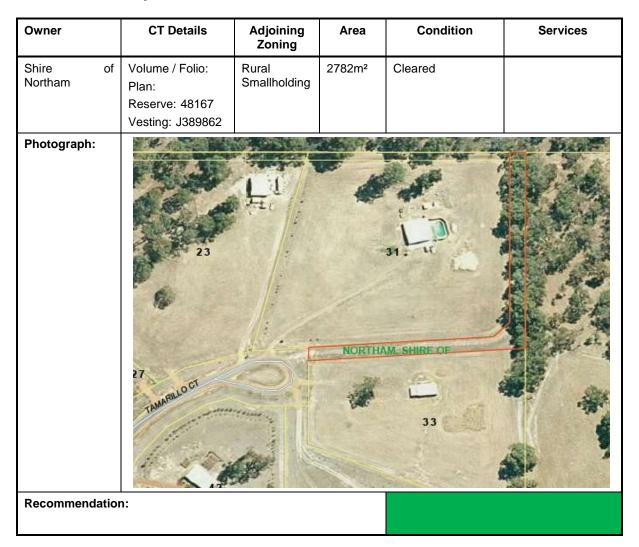
#### 4.50.3 Recommendation

It is recommended to retain to be used as a firebreak.



## 4.51 Bakers Hill Reserve #11 - Lot 295 Tamarillo Road, Bakers Hill A2626

## 4.51.1 Summary



#### 4.51.2 Comment

Bakers Hill Reserve No.11 (Lot 295 Tamarillo Road) is located approximately 2 kilometres west of the Bakers Hill town site. The lot is narrow and 'L' shaped, with its western tip connecting with the Tamarillo Road cul-de-sac. Along the eastern edge of the lot is a row of trees and to the north of the lot is remnant vegetation. The lot appears to be a firebreak that could be utilised with later development of the surrounding rural residential area.

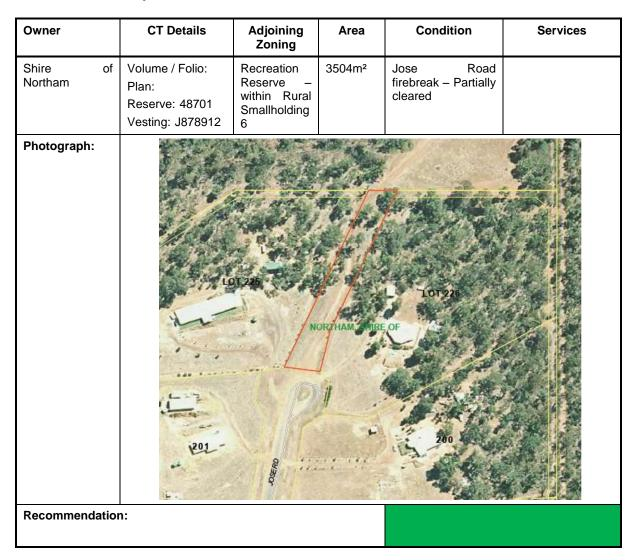
#### 4.51.3 Recommendation

It is recommended to retain to be used as a firebreak.



# 4.52 Bakers Hill Reserve #12 – Lot 29662 Jose Road, Bakers Hill A2573

## 4.52.1 Summary



#### **4.52.2** Comment

Bakers Hill Reserve No.12 (Lot 29662 Jose Road) is currently utilised as a firebreak located near to Jose Road. The parcel is located in a rural residential development in Bakers Hill, and is slightly vegetated at its northern end. The site is located approximately 3 kilometres north west of the Bakers Hill town site. The parcel runs off Jose Road in a north south direction and connects with a large tract of remnant vegetation at its northern end. The site slopes upwards in a north western direction.

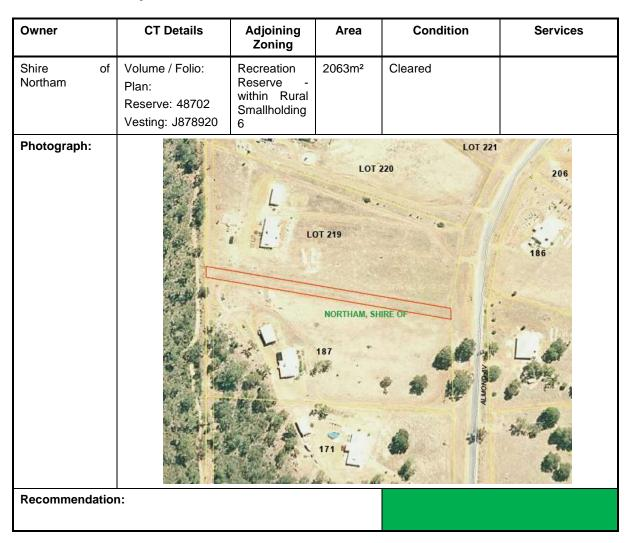
#### 4.52.3 Recommendation

It is recommended the Shire of Northam retain the property to ensure its appropriate maintenance as a firebreak since to the north is some relatively dense vegetation.



## 4.53 Bakers Hill Reserve #13 - Lot 29661 Almond Avenue, Bakers Hill A2572

## 4.53.1 Summary



### **4.53.2** Comment

Bakers Hill Reserve No.13 (Lot 29661 Almond Avenue) is a cleared, unutilised parcel of land in a rural residential development in Bakers Hill. The site is located approximately 3 kilometres north west of the Bakers Hill town site. The parcel runs off Almond Avenue in an east west direction and connects with a large tract of remnant vegetation at its western end. The site slopes upward towards the remnant bushland in the west.

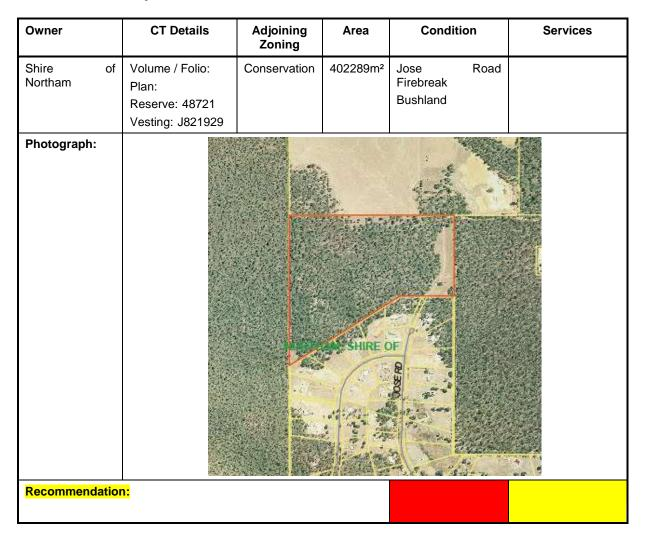
#### 4.53.3 Recommendation

It is recommended this Right Of Way is to be kept under Shire ownership as the laneway review in the Northam town site is aiming to acquire all laneways into Shire of Northam ownership.



# 4.54 Bakers Hill Reserve #14 – Lot 29663 Jose Road, Bakers Hill A2574

## 4.54.1 Summary



#### **4.54.2** Comment

Bakers Hill Reserve No.14 (Lot 29663 Jose Road) is located approximately 3 kilometres north west of the Bakers Hill town site. The eastern end of the lot contains a firebreak, whilst the rest of the parcel is covered in remnant vegetation. The lot rises upwards to the west, and to the south is a rural residential area. The site is zoned conservation. One option is to transfer the land to the Department of Conservation, however it may be required as a link to the Shire's freehold land to the north, and adjoining land if it is subdivided in the future.

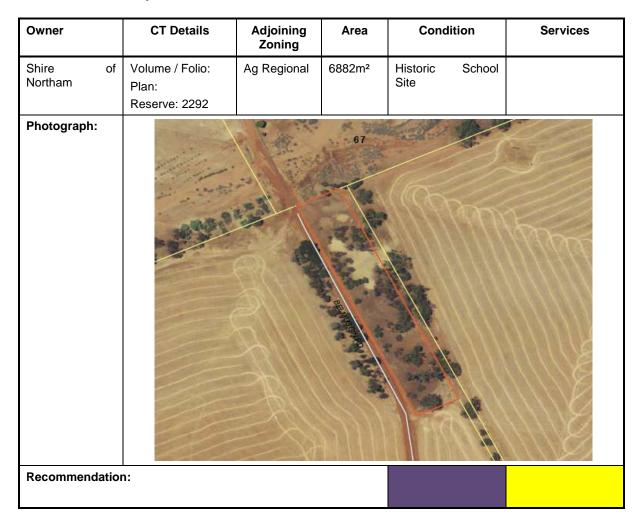
## 4.54.3 Recommendation

Since the land contains a strategic firebreak, and provides a link to land to the north that may be subdivided in the future, it is recommended that the Shire transfer to DEC, but create a road reserve or easement through to the north.



# 4.55 Jennapullin Reserve #I - Lot 29203 Belmuggin Road, Jennapullin A1503

## **4.55.1** Summary



#### **4.55.2** Comment

Jennapullin Reserve No.1 (Lot 29203 Belmuggin Road) was previously a school site, and as such is a historic site. The property is located approximately 13.5 kilometres north of the Northam town site, along Belmuggin Road which is off Northam Pithara Road. The site contains some pale sandy areas and is moderately covered in vegetation.


#### 4.55.3 Recommendation

It is recommended to convert to freehold and create easement/caveat over property and sell.



# 4.56 Jennapullin Reserve #2 – Lot 29629 Northam-Pithara Road, Jennapullin A398

## 4.56.1 Summary



#### 4.56.2 **Comment**

Jennapullin Reserve No.2 (Lot 29629 Northam-Pithara Road) is cleared land, zoned Agriculture Regional that is utilised as part of the neighbouring properties farmland. The lot is located approximately 14 kilometres north east of the Northam town site. The land slopes slightly downwards to the north west.


### 4.56.3 Recommendation

It is recommended to retain this landholding.



# 4.57 Quellington Reserve #I - Lot 2863 I Grass Valley South Road, Quellington A995

## 4.57.1 Summary



#### **4.57.2** Comment

Quellington Reserve No.1 (Lot 28631 Grass Valley South Road) is currently utilised as the Quellington Hall. Quellington Hall is located approximately 14 kilometres south of Grass Valley's town site on the edges of the Shire of Northam. The lot is surrounded by cleared agricultural land and is accessed via an unsealed road. It contains a building, the hall, and some scattered shade trees.

#### 4.57.3 Recommendation

It is recommended that the Shire of Northam retain the property as the hall serves a social function for nearby residents.



## 4.58 Meenar Reserve #I - Lot 124 & 672 Meenar North Road, Meenar A993

## 4.58.1 Summary

Owner	CT Details	Adjoining Zoning	Area	Condition	Services
Shire of Northam	Volume / Folio: Plan: Reserve: 6305	Ag Regional	4594m², 1190m², 40683m²	Meenar Water Waterway, contains bushland	Water?
Photograph:			are many		
Recommendation	n:				

#### **4.58.2** Comment

Meenar Reserve No.1 (Lot 124 & 672 Meenar North Road) is currently utilised as a protected waterway. The land parcel is located approximately 6.5 kilometres north of the Avon Industrial Park and 9.5 kilometres north east of the Grass Valley town site. The Shire's parcel of land encompasses the northern section of a swath of bushland in amongst cleared agricultural land and includes a stone well and windmill. The land slopes downwards to the south.

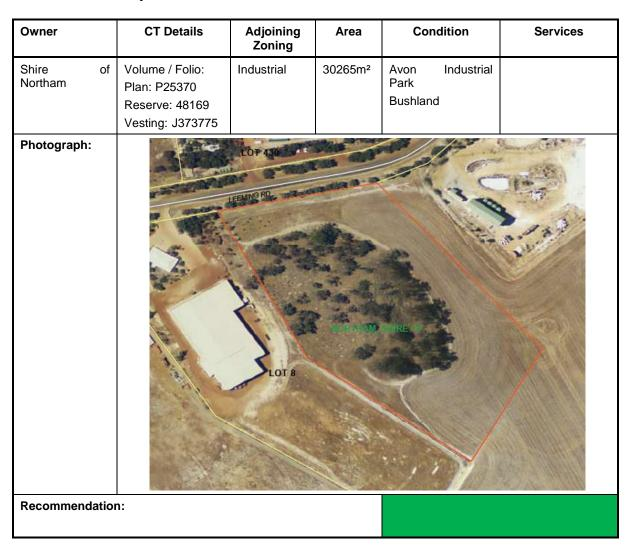
#### 4.58.3 Recommendation

As a protected waterway it is recommended for the Shire of Northam to liaise with the Department of Environment and Conservation or Department of Water for possible transfer of reserve.



## 4.59 Meenar Reserve #2 - Lot 7 Leeming Road, Meenar A2690

## 4.59.1 Summary



#### **4.59.2** Comment

Meenar Reserve No.2 (Lot 7 Leeming Road) is currently unutilised land zoned Industrial as a part of Avon Industrial Park. The industrial park is located approximately 17 kilometres east of the Northam town site. The lot contains some vegetation in an area that has previously been cleared for agriculture. This may be used for parkland for Industrial Park employees.

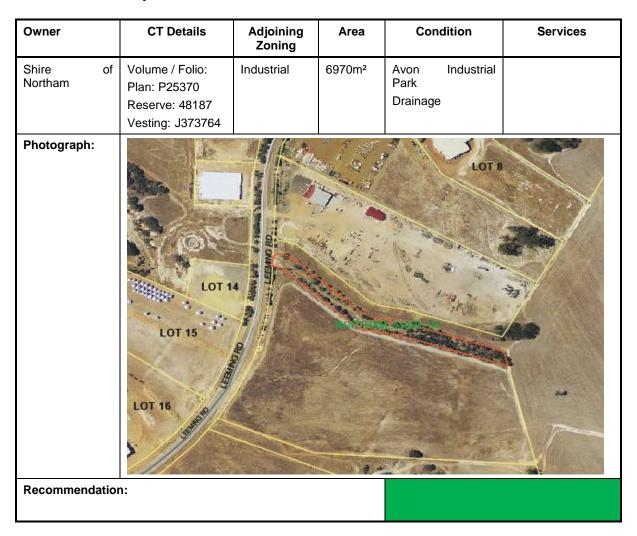
#### 4.59.3 Recommendation

As part of the vegetated reserve in the Avon Industrial Park, it is recommended the Shire of Northam retain the site, and investigate the option for use of remaining unvegetated areas.



## 4.60 Meenar Reserve #3 – Lot 18 Leeming Road, Meenar A2687

## 4.60.1 Summary



#### **4.60.2** Comment

Meenar Reserve No.3 (Lot 18 Leeming Road) is currently unutilised land zoned Industrial as a part of Avon Industrial Park. The industrial park is located approximately 17 kilometres east of the Northam town site. This particular lot serves as a drainage reserve and has had some vegetation planted along its length. The lot is slightly sloping to the east.

#### 4.60.3 Recommendation

As the parcel serves as a drainage reserve for the Avon Industrial Park estate, it is recommended that the Shire of Northam retain the site so that it continues to serve a drainage function.



## 4.61 Meenar Reserve #4 - Lot 11 Leeming Road, Meenar A2689

## 4.61.1 Summary

Owner	CT Details	Adjoining Zoning	Area	Condition	Services
Shire of Northam	Volume / Folio: Plan: P25370 Reserve: 48188 Vesting: J377741	Industrial	25090m²	Avon Industrial Park Bushland	

## Photograph:



Recommendation:

#### 4.61.2 Comment

Meenar Reserve No.4 (Lot 11 Leeming Road) is currently unutilised land zoned Industrial as a part of Avon Industrial Park. The industrial park is located approximately 17 kilometres east of the Northam town site. Leeming Road is to the north of the site, which contains some planted vegetation, but besides that, is unimproved.

#### 4.61.3 Recommendation

This parcel of land appears to serve as a buffer between the industrial estate and railway line and highway. For this reason it is recommended for the Shire of Northam to retain the site.



## 4.62 Meenar Reserve #5 – Lot 17 Leeming Road, Meenar A2688

#### 4.62.1 Summary

Owner	CT Details	Adjoining Zoning	Area	Соі	ndition	Services
Shire of Northam	Volume / Folio: Plan: P25370 Reserve: 48189	Industrial	37611m²	Avon Park	Industrial	
Photograph:				Le	OT 430	LOT 51
Recommendation	n:					

#### **4.62.2** Comment

Meenar Reserve No.5 (Lot 7 Leeming Road) is currently unutilised land zoned Industrial as a part of Avon Industrial Park. The industrial park is located approximately 17 kilometres east of the Northam town site. The lot is bound by Great Eastern Highway to the north and Leeming Road to the south and east. The site contains some planted vegetation, but besides that, it is unimproved. This may be used for parkland for Industrial Park employees.

## 4.62.3 Recommendation

As part of the vegetated reserve in the Avon Industrial Park, it is recommended the Shire of Northam retains the site, and investigate options for use of remaining unvegetated areas.



## 4.63 Clackline Reserve #1 - Lot 80 Surrey Road, Clackline A1546

## 4.63.1 Summary

Owner	CT Details	Adjoining Zoning	Area	Condition	Services
Shire of Northam	Volume / Folio: Plan: Reserve: 16349	Recreation Reserve	1011m²	Former Clackline Hall Bushland	
Photograph:		LOCKYER RD.		SURREYRD	
Recommendatio	n:				

#### **4.63.2** Comment

Clackline Reserve No.1 (Lot 80 Surrey Road) is a heritage listed property as it contains the former Clackline Town Hall. The site is to the east of the Clackline town site where the unsealed Surrey Road meets Lockyer Road. The parcel is covered in bushland and is zoned Agricultural Local, with land sloping to the south east.

### 4.63.3 Recommendation

It is recommended the Shire converts to freehold and sells.



## 4.64 Clackline Reserve #2 – Lot 45, 46, 48, 83, 84 Lockyer Road, Clackline

## 4.64.1 Summary

Owner		CT Details	Adjoining Zoning	Area	Condition	Services
Shire Northam	of	Volume / Folio: Plan: Reserve: 19542	Ag Local	3989m <sup>2</sup> , 4195m <sup>2</sup> ,1011m <sup>2</sup> , 3820m <sup>2</sup> , 7689m <sup>2</sup>	Clackline Reserve Bushland	
Photograph:		LOCKYER RD	The same of the sa	Mary San Land		GREAT EASTERN HWY

Recommendation:

#### 4.64.2 **Comment**

Clackline Reserve No.2 (Lot 45, 46, 48, 83, 84 Lockyer Road) is currently utilised as a reserve. The parcel of land is located to the east of the Clackline town site and is bound by Kimberley, Lockyer and Surrey Roads, with bushland contains rural residential development to the south. The site is covered with bushland and the land on the site slops upwards to the south east. A portion contains the historical railway carriage. There are two residential sized blocks fronting Lockyer Road. It is suggested the Shire retain.

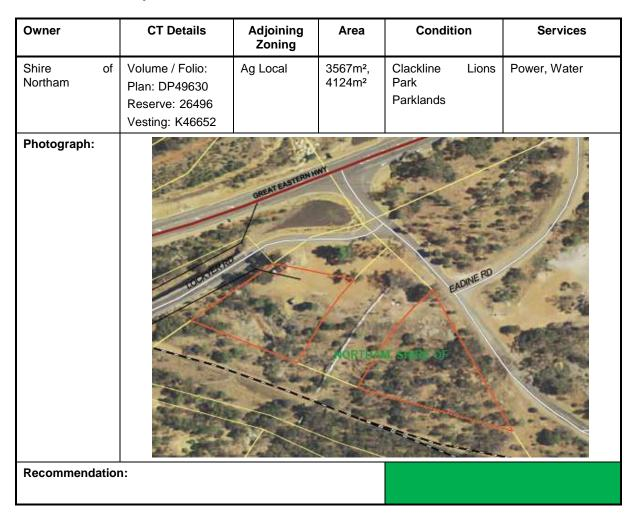
## 4.64.3 Recommendation

As a bushland reserve in the Clackline town site is recommended that the Shire of Northam retains the site to ensure the bushlands protection.



# 4.65 Clackline Reserve #3 – Lots 304, 305 Spencers Brook Road, Clackline A724

## 4.65.1 Summary



#### 4.65.2 Comment

Clackline Reserve No.3 (Lot 304, 305 Spencers Brook Road) is currently utilised as the Clackline Lions Park. The park is located to the east of the Clackline town site and is bound by Lockyer Road to the north, Spencers Brook Road to the east and by bushland to the south-west. At the intersection of Lockyer and Spencers Brook Roads there is an unsealed car parking facility. The sites vegetation has been moderately cleared and the site slopes slightly upwards to the north west.

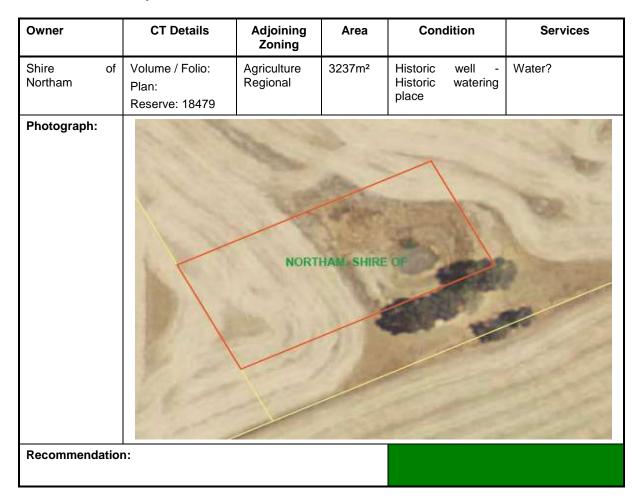
#### 4.65.3 Recommendation

As a passive recreation reserve near to the Clackline town site it is recommended that the Shire of Northam retain the property as it has amenity value to nearby residents.



# 4.66 Buckland Reserve #1 - Lot 53 Wongamine Road, Buckland A1559

## 4.66.1 Summary



#### 4.66.2 **Comment**

Buckland Reserve No.1 (Lot 53 Wongamine Road) is currently utilised as a historic watering place. The site is located approximately 13.5 kilometres north of the Northam town site. The site is cleared, much like all the surrounding agricultural lands. The site contains a well, which has a historic value to the area.


#### 4.66.3 Recommendation

It is recommended the Shire writes to adjoining landowner advising of historic watering site, requesting they protect it, and thanking them for past maintenance.



# 4.67 Buckland Reserve #2 - Lot 58 Wongamine Road, Buckland A1560

## 4.67.1 Summary



#### **4.67.2** Comment

Buckland Reserve No.2 (Lot 58 Wongamine Road) is currently utilised as a historic watering place. The site is located approximately 14.5 kilometres north of the Northam town site. It is a cleared lot, with the exception of one tree, and is surrounded by cleared agricultural land.

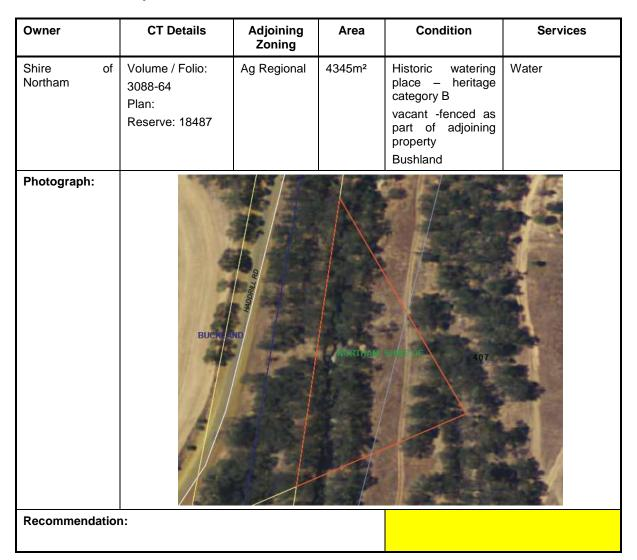
#### 4.67.3 Recommendation

It is recommended that the Shire writes to adjoining landowner advising of historic watering site, requesting they protect it, and thanking them for past maintenance.



## 4.68 Buckland Reserve #3 - Lot 61 Haddrill Road, Buckland A1562

## 4.68.1 Summary



#### 4.68.2 **Comment**

Buckland Reserve No.3 (Lot 61 Haddrill Road) is currently utilised as a historic watering place and is a heritage listed site. The property is located approximately 9.5 kilometres north of the Northam town site. The site is covered in bushland as it is located on the edge of the Mortlock River. Surrounding the lot, however, is cleared agricultural land.

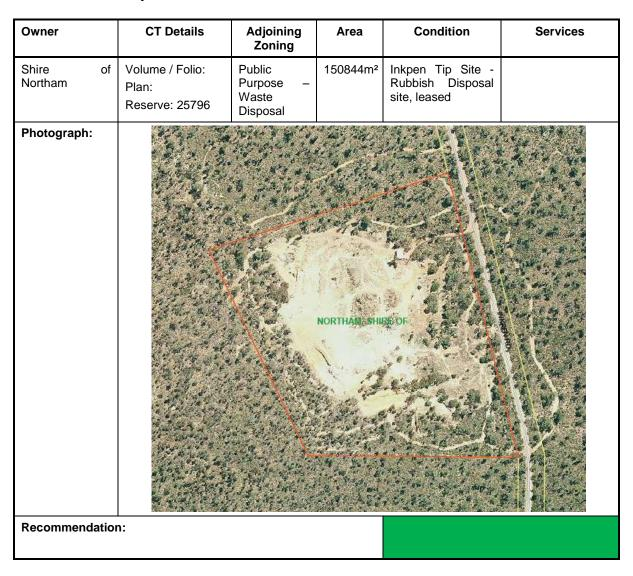
#### 4.68.3 Recommendation

Since it contains part of the river it is recommended this land is transferred to Department of Water.



## 4.69 Inkpen Reserve #1 - Inkpen Road, Inkpen A1203

## 4.69.1 Summary



#### 4.69.2 **Comment**

Inkpen Reserve No.1 (Inkpen Road) is currently utilised as a rubbish disposal site. It is located approximately 4 kilometres south east of the Wundowie town site. The site is a clearing in 2.5 kilometres by 2.7 kilometres of remnant bushland. The rubbish disposal sit itself slopes downwards to the north west.

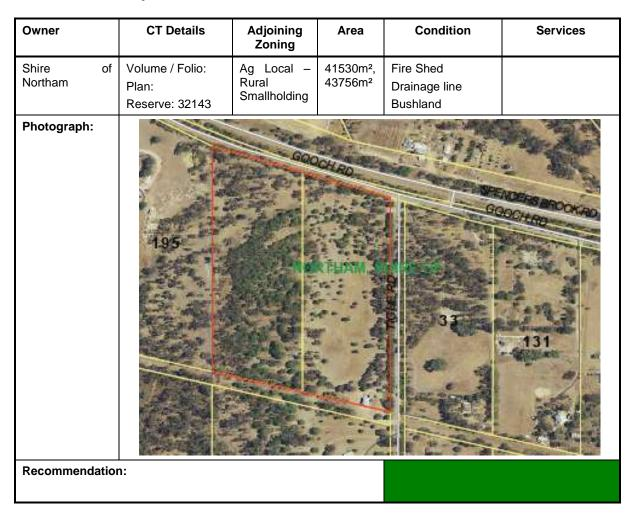
#### 4.69.3 Recommendation

As the Wundowie community and surrounds rubbish disposal site, it is recommended the Shire of Northam retains the site.



# 4.70 Mokine Reserve #I - Lot 129, 130 Tighe/Gooch Road, Mokine A502

## 4.70.1 Summary



## **4.70.2** Comment

Mokine Reserve No.1 (Lot 129, 130 Tighe/Gooch Road) is located approximately 5.5 kilometres south east from the Clackline town site and 15 kilometres south west of the Northam town site. Located on Spencers Brook Road, the parcel is zoned Rural Smallholding and vested in the Shire of Northam. There is a fire shed located in the south eastern corner and some rural residential development in existence surrounding the site. The site is covered in bushland with the exception of an oval shaped clearing on the eastern side. There may be potential to develop into future rural residential lots.

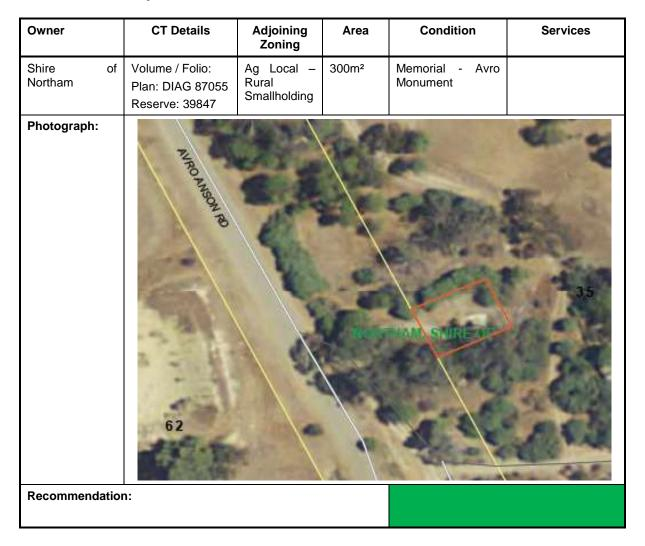
#### 4.70.3 Recommendation

It is recommended the reserve be retained by the Shire of Northam.



## 4.71 Mokine Reserve #2 – Lot 28827 Avro Anson Road, Mokine A1647

## 4.71.1 Summary



## 4.71.2 Comment

Mokine Reserve No.2 (Lot 28827 Avro Anson Road) is currently utilised as the site of the Avro Monument. The monument is located approximately 6 kilometres south east of the Clackline town site and 15 kilometres south west of the Northam town site. Surrounding the site are a number of Rural Smallholdings and some scattered bushland.

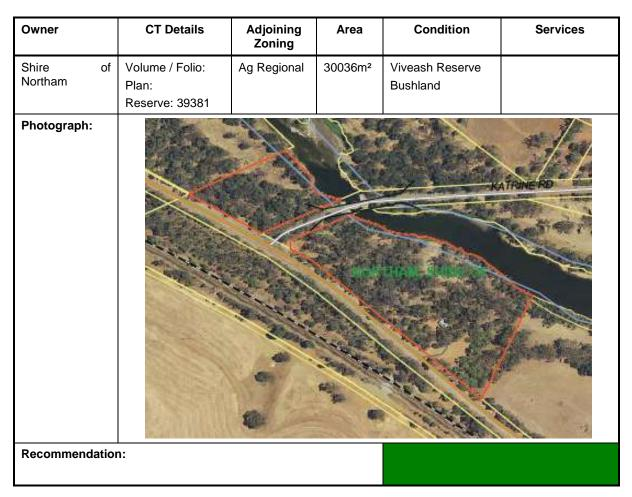
### 4.71.3 Recommendation

As the site contains a monument it is recommended it is retained by the Shire of Northam.



# 4.72 Katrine Reserve #I - Lot 28884 Northam-Toodyay Road, Katrine A1492

# 4.72.1 Summary



#### **4.72.2** Comment

Katrine Reserve No.1 (Lot 28884 Northam-Toodyay Road) is currently utilised as the Viveash Reserve. Viveash Reserve is located approximately 12 kilometres north west of the Northam town site along Northam-Toodyay Road. The site is bisected into two lots by Katrine Road and on the eastern edges is the Avon River, with Northam-Toodyay Road on the western edges. The lot slopes to the north east, and nearby to the south west is a steeply rising hill. The property is still quite well covered in bushland and contains one structure.

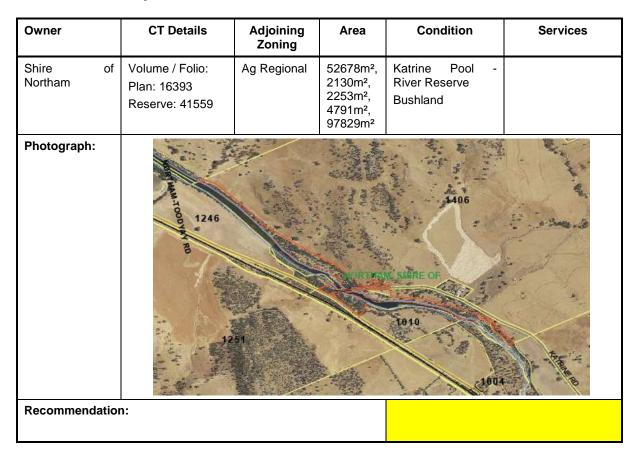
#### 4.72.3 Recommendation

As the site is the Viveash Reserve and contains the Katrine Toilets, bushland and a watercourse, it is recommended the Shire retains this land holding.



# 4.73 Katrine Reserve #2 - Lot 290, 212, 920, 629, 021 Katrine Road, Katrine A1966

## 4.73.1 Summary



#### **4.73.2** Comment

Katrine Reserve No.2 (Lot 290, 212, 920, 629, 021 Katrine Road) is the Katrine Pool river reserve. The largest land parcel is long and narrow and follows the Avon River for 1.5 kilometres north west from the Katrine Road and Northam-Toodyay Road intersection. The second largest land parcel also follows the river, but to the south east of the intersection for 1.3 kilometres. Both parcels are located on the northern bank of the Avon. The site is located approximately 12 kilometres north west of the Northam town site. The parcel is covered in bushland and slopes slightly down towards the river. The remaining parcels front Katrine Road and have slightly less vegetation cover. The site is vegetated and encompasses the Avon River and some floodplain.

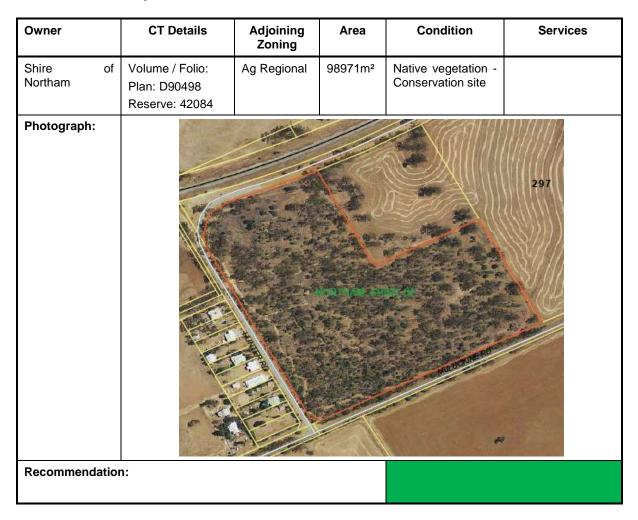
#### 4.73.3 Recommendation

It is recommended the Shire transfers to Department of Water.



# 4.74 Seabrook Reserve #I – Lot 29061 Muluckine Road, Seabrook A2048

## 4.74.1 Summary



#### **4.74.2** Comment

Seabrook Reserve No.1 (Lot 29061 Muluckine Road) is currently utilised as a conservation site. This is due to it being a remaining section of remnant vegetation in amongst cleared agricultural land. The property if located in Seabrook Village, approximately 6.5 kilometres south east of the Northam town centre. The site is bound by Muluckine Road to the south, Hunter Road to the west and the rail line to the north.

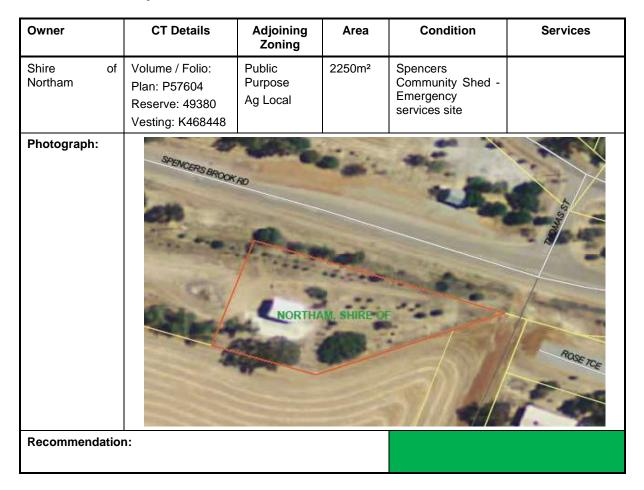
## 4.74.3 Recommendation

As a conservation site that contains native vegetation, it is recommended that the Shire of Northam retain the property.



# 4.75 Spencers Brook Reserve #I – Lot 500 Spencers Brook Road, Spencers Brook A15556

### 4.75.1 Summary



#### **4.75.2** Comment

Spencers Brook Reserve No.I (Lot 500 Spencers Brook Road) is currently utilised as a community centre within the Spencers Brook town site. The property contains the Spencers Community Shed. The site is cleared and contains two trees. To the south and west is cleared agricultural land, whilst to the north and east is the Spencers Brook town site.

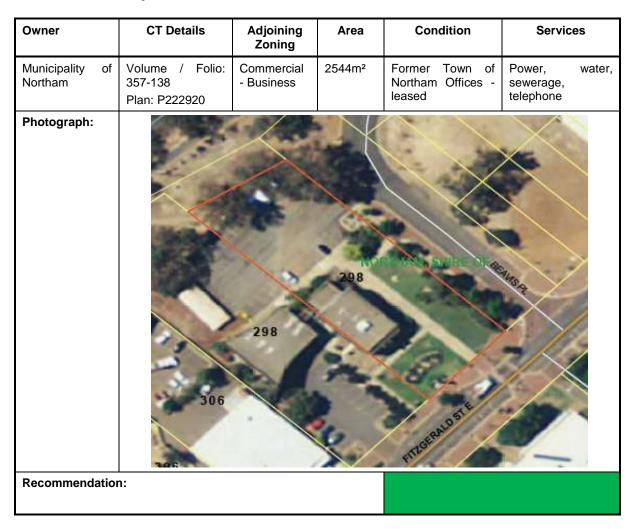
#### 4.75.3 Recommendation

As the property is utilised as a community centre, it is recommended that the Shire of Northam retain the site.



# 4.76 Northam Freehold #I - 298 Fitzgerald Street, Northam All140

## 4.76.1 Summary



#### **4.76.2** Comment

Northam Freehold No.1 (298 Fitzgerald Street) was previously the Town of Northam offices. The property is currently leased out to the Department of Treasury and Finance (Wheatbelt Development Commission and Department of Sport and Recreation). The site is located in the south-western end of the town centre and is a heritage listed property. The property has frontages with Beavis Place, Fitzgerald Street and the Avon River. There are also two car parks located on the lot, with the rear one, fronting the River, in need of some repair. The site contains some grassed areas and shade trees of a good quality. The former town offices can continue to be leased by the Shire.

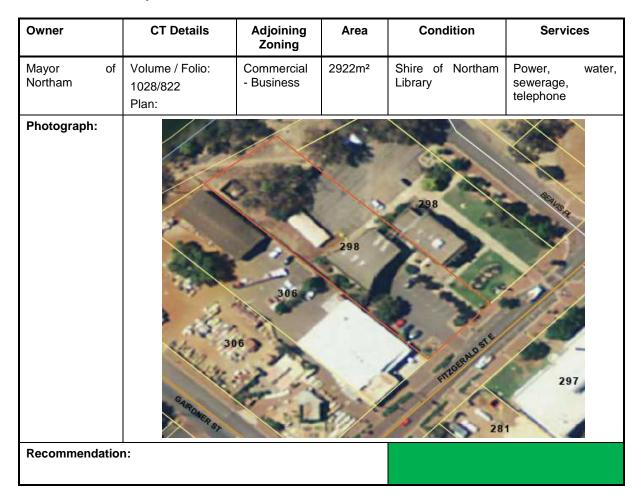
#### 4.76.3 Recommendation

As the site encompasses the former council offices for the Town of Northam as well as the town site's current library it is recommended that the Shire of Northam retain the property.



# 4.77 Northam Freehold #2 - 298 Fitzgerald Street, Northam All140

## 4.77.1 Summary



#### **4.77.2** Comment

Northam Freehold No.2 (298 Fitzgerald Street) is currently utilised as the Shire of Northam's library. The site is located in the south-western end of the town centre and is a heritage listed property. The property has frontages with Beavis Place, Fitzgerald Street and the Avon River. There are also two car parks located on the lot, with the rear one, fronting the River, in need of some repair. The site contains some grassed areas and shade trees of a good quality. The former town offices can continue to be leased by the Shire.

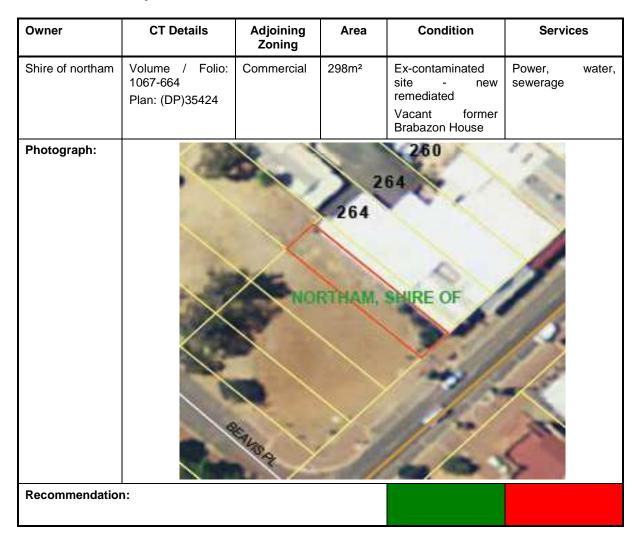
#### 4.77.3 Recommendation

As the site encompasses the former council offices for the Town of Northam as well as the town site's current library it is recommended that the Shire of Northam retain the property.



# 4.78 Northam Freehold #3 – Lot 202 Fitzgerald Street, Northam A14233

## 4.78.1 Summary



#### **4.78.2** Comment

Northam Freehold No.3 (Lot 202 Fitzgerald Street) is currently unutilised vacant land. It is in the town centre and a collection of vacant lots bound by Minson Avenue, Fitzgerald Street and Beavis Place. The site was the location of the former Brabazon House, and a Caltex service station which has led to the site requiring remediation, which has been done. There are a few scattered trees on the site, but for the most part it is level and bare soil. The lot(s) are near to the Avon River and the old Town of Northam offices.

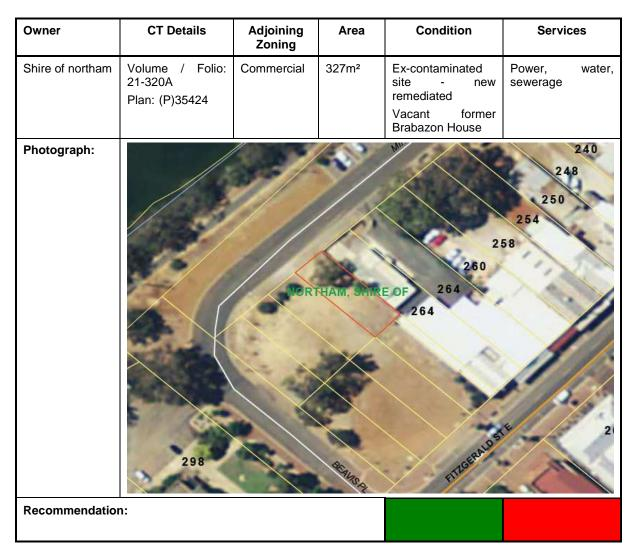
#### 4.78.3 Recommendation

It is recommended the Shire retains and develops the site.



# 4.79 Northam Freehold #4 – 32 Beavis Place, Northam A14679

# 4.79.1 Summary



#### **4.79.2** Comment

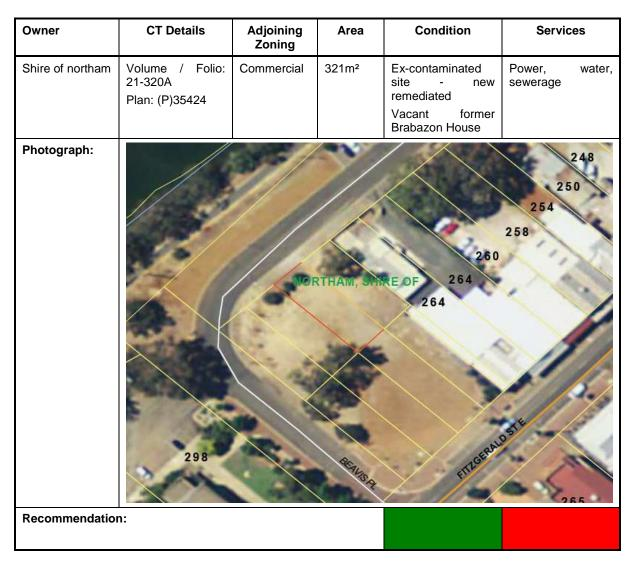
Northam Freehold No.4 (32 Beavis Place) is currently unutilised vacant land. It is in the town centre and a collection of vacant lots bound by Minson Avenue, Fitzgerald Street and Beavis Place. The site was the location of the former Brabazon House, and a Caltex service station, which has led to the site requiring remediation, which has been done. There are a few scattered trees on the site, but for the most part it is level and bare soil. The lot(s) are near to the Avon River and the old Town of Northam offices.

#### 4.79.3 Recommendation



# 4.80 Northam Freehold #5 - 31 Beavis Place, Northam A13580

# 4.80.1 Summary



#### **4.80.2** Comment

Northam Freehold No.5 (31 Beavis Place) is currently unutilised vacant land. It is in the town centre and a collection of vacant lots bound by Minson Avenue, Fitzgerald Street and Beavis Place. The site was the location of the former Brabazon House, and a Caltex service station, which has led to the site requiring remediation, which has been done. There are a few scattered trees on the site, but for the most part it is level and bare soil. The lot(s) are near to the Avon River and the old Town of Northam offices.

#### 4.80.3 Recommendation



# 4.81 Northam Freehold #6 – 30 Beavis Place, Northam A14680

# 4.81.1 Summary

Owner	CT Details	Adjoining Zoning	Area	Condition	Services
Shire of northam	Volume / Folio: 21-320A Plan: (P)35424	Commercial	333m²	Ex-contaminated site - new remediated Vacant former Brabazon House	Power, water, sewerage
Photograph:	298	NORTHA	AM, SPINE	250 260 264 264	
Recommendation	n:				

### **4.81.2** Comment

Northam Freehold No.6 (30 Beavis Place) is currently unutilised vacant land. It is in the town centre and a collection of vacant lots bound by Minson Avenue, Fitzgerald Street and Beavis Place. The site was the location of the former Brabazon House, and a Caltex service station, which has led to the site requiring remediation, which has been done. There are a few scattered trees on the site, but for the most part it is level and bare soil. The lot(s) are near to the Avon River and the old Town of Northam offices.

#### 4.81.3 Recommendation



# 4.82 Northam Freehold #7 – 32 Beavis Place, Northam A14676

# 4.82.1 Summary

Owner	CT Details	Adjoining Zoning	Area	Condition	Services
Shire of northam	Volume / Folio: 1685-728 Plan: (DP)35424	Commercial	392m²	Ex-contaminated site - new remediated Vacant former Brabazon House	Power, water, sewerage
Photograph:	298		RTHAM, ST	264 264	
Recommendation	n:				

### **4.82.2** Comment

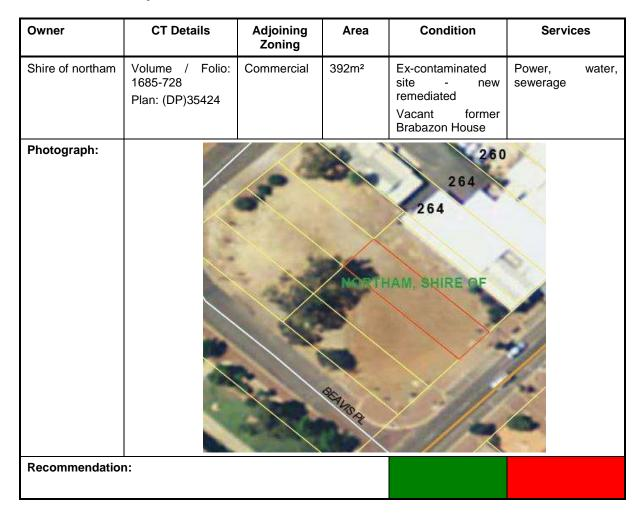
Northam Freehold No.7 (32 Beavis Place) is currently unutilised vacant land. It is in the town centre and a collection of vacant lots bound by Minson Avenue, Fitzgerald Street and Beavis Place. The site was the location of the former Brabazon House, and a Caltex service station, which has led to the site requiring remediation, which has been done. There are a few scattered trees on the site, but for the most part it is level and bare soil. The lot(s) are near to the Avon River and the old Town of Northam offices.

#### 4.82.3 Recommendation



# 4.83 Northam Freehold #8 - 31 Fitzgerald Street, Northam A14675

### 4.83.1 Summary



#### **4.83.2** Comment


Northam Freehold No.8 (31 Fitzgerald Street) is currently unutilised vacant land. It is in the town centre and a collection of vacant lots bound by Minson Avenue, Fitzgerald Street and Beavis Place. The site was the location of the former Brabazon House, and a Caltex service station, which has led to the site requiring remediation, which has been done. There are a few scattered trees on the site, but for the most part it is level and bare soil. The lot(s) are near to the Avon River and the old Town of Northam offices.

#### 4.83.3 Recommendation



# 4.84 Northam Freehold #9 - 30 Fitzgerald Street, Northam A14674

### 4.84.1 Summary



## **4.84.2** Comment

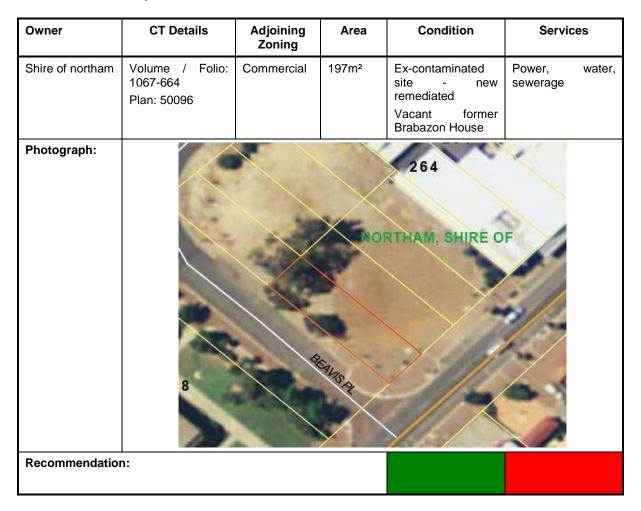
Northam Freehold No.9 (30 Fitzgerald Street) is currently unutilised vacant land. It is in the town centre and a collection of vacant lots bound by Minson Avenue, Fitzgerald Street and Beavis Place. The site was the location of the former Brabazon House, and a Caltex service station, which has led to the site requiring remediation, which has been done. There are a few scattered trees on the site, but for the most part it is level and bare soil. The lot(s) are near to the Avon River and the old Town of Northam offices.

#### 4.84.3 Recommendation



# 4.85 Northam Freehold #10 – Lot 29 Fitzgerald Street, Northam

## 4.85.1 Summary



#### 4.85.2 **Comment**


Northam Freehold No.10 (Lot 29 Fitzgerald Street) is currently unutilised vacant land. It is in the town centre and a collection of vacant lots bound by Minson Avenue, Fitzgerald Street and Beavis Place. The site was the location of the former Brabazon House, and a Caltex service station, which has led to the site requiring remediation, which has been done. There are a few scattered trees on the site, but for the most part it is level and bare soil. The lot(s) are near to the Avon River and the old Town of Northam offices.

#### 4.85.3 Recommendation



# 4.86 Northam Freehold #11 - 29 Minson Avenue, Northam A14677

# 4.86.1 Summary



#### 4.86.2 **Comment**

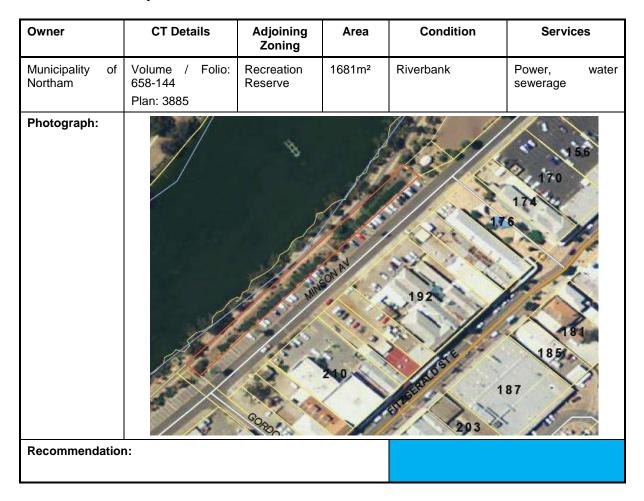
Northam Freehold No.11 (29 Minson Avenue) is currently unutilised vacant land. It is in the town centre and a collection of vacant lots bound by Minson Avenue, Fitzgerald Street and Beavis Place. The site was the location of the former Brabazon House, and a former Caltex service station site, which has led to the site requiring remediation, which has been done. There are a few scattered trees on the site, but for the most part it is level and bare soil. The lot(s) are near to the Avon River and the old Town of Northam offices.

#### 4.86.3 Recommendation



# 4.87 Northam Freehold #12 – Minson Avenue, Northam A13875

## 4.87.1 Summary



### **4.87.2** Comment

Northam Freehold No.12 (Minson Avenue) is a long, narrow parcel of land fronting the Avon River in the Northam town centre. The site is wedged between Minson Avenue car parking and the river and due to its narrow size is not overly developable. Currently, on the lot are a footpath and some shrubby vegetation. As the property is long and narrow and located in the Avon River's floodplain it is generally undevelopable.

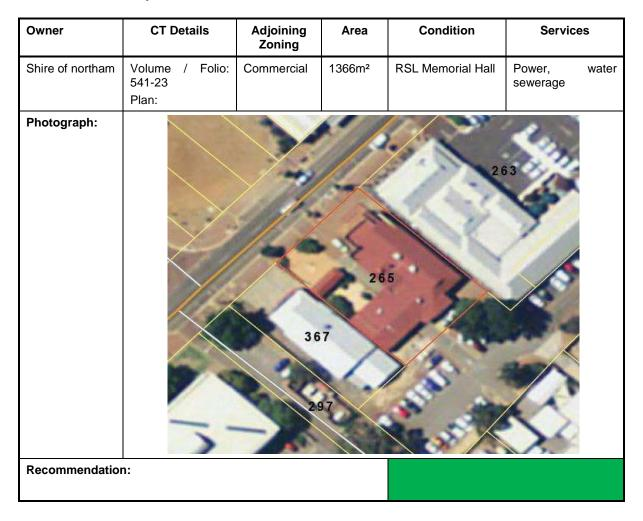
## 4.87.3 Recommendation

The property is near to Bernard Park and as such it is recommended that the property is converted to reserve, and combined into the adjoining Minson Avenue Road Reserve.



# 4.88 Northam Freehold #13 - 265 Fitzgerald Street, Northam A11138

# 4.88.1 Summary



#### **4.88.2** Comment

Northam Freehold No.13 (265 Fitzgerald Street) is currently utilised as the Returned Services League Memorial Hall. It is located in the centre of town near the Fitzgerald Street and Beavis place intersection. The hall takes up most of the lot, with the exception of a small courtyard at the front of the site.

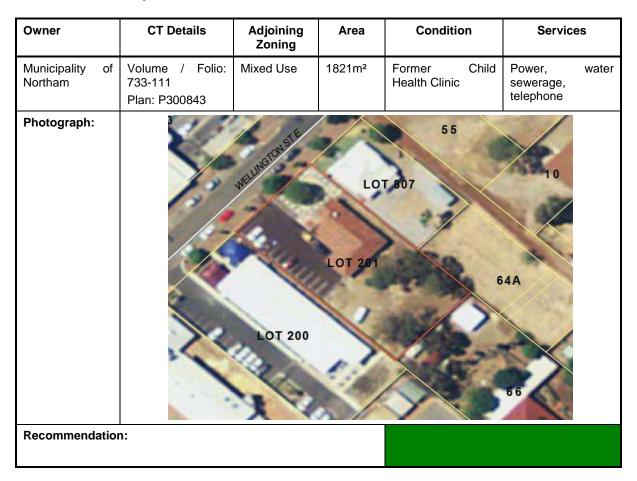
#### 4.88.3 Recommendation

It is recommended to retain the property.



# 4.89 Northam Freehold #14 - 63 Wellington Street, Northam A12515

# 4.89.1 Summary



#### **4.89.2** Comment

Northam Freehold No.14 (63 Wellington Street) is currently utilised leased to Uniting Church Homes. It is located centrally in the Northam town site. The property is well maintained and could find an alternative use if current users were transferred. This is due to its location near to the Northam Boulevard, and its central location. The lot is fenced, and flat, and contains some tress to the back of the property.

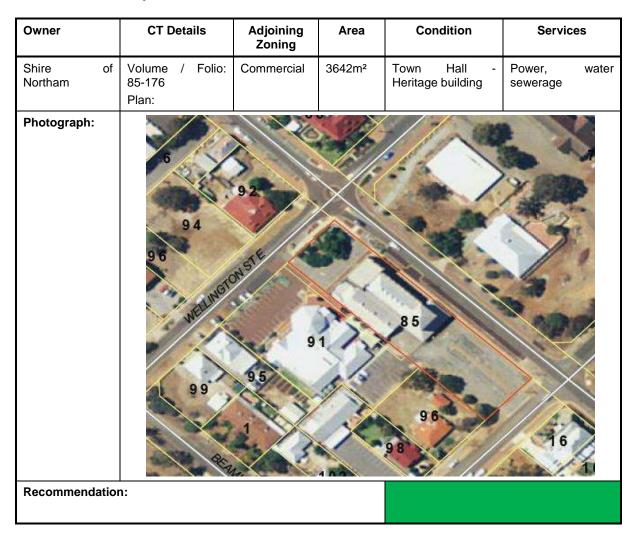
#### 4.89.3 Recommendation

It is recommended to continue leasing the site.



# 4.90 Northam Freehold #15 - 85 Wellington Street, Northam A13094

# 4.90.1 Summary



#### **4.90.2** Comment

Northam Freehold No.15 (85 Wellington Street) is the old town hall building. It is a heritage listed building located on the corner of Wellington and Gordon streets in the centre of Northam. The site contains some shading trees and car parking at the Wellington street frontage, with the back, on Duke Street, vacant land. The building is two levels high and of a good quality, therefore is of value to the town site.

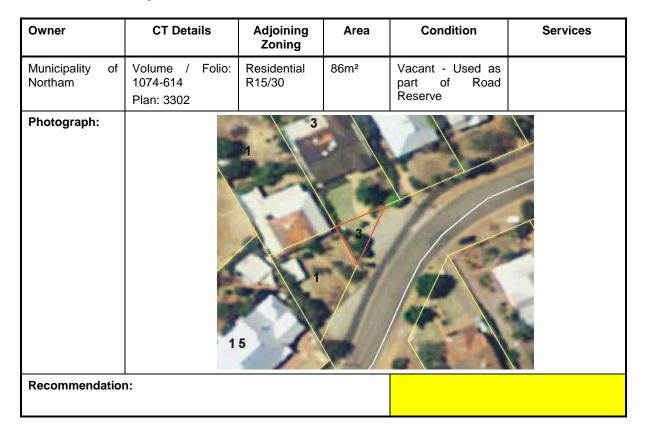
## 4.90.3 Recommendation

To ensure that the expensive maintenance costs of the heritage listed Northam Town Hall are met, it is recommended that the Shire of Northam retains the site.



# 4.91 Northam Freehold #16 - 3 Gregory Street, Northam A11369

## 4.91.1 Summary



### **4.91.2** Comment

Northam Freehold No.16 (3 Gregory Street) is currently utilised as a part of the road reserve. The site is approximately 500 metres south of the Northam town centre. The site contains some shade trees and is generally level. At only 86 square metres, recommend transfer to owner of 3 Gregory Street.

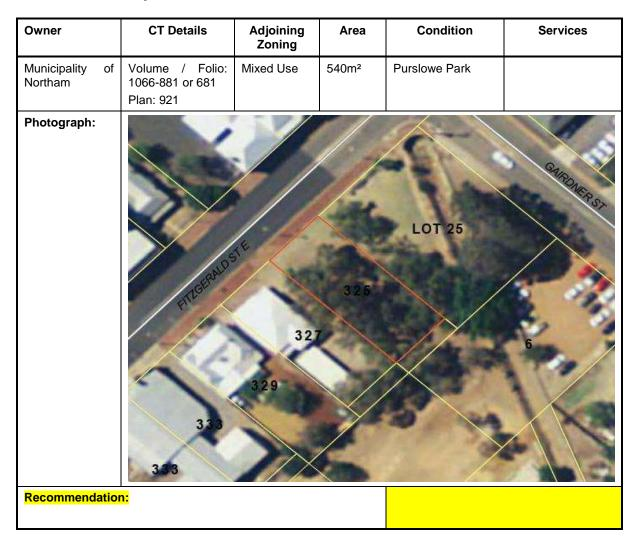
#### 4.91.3 Recommendation

It is recommended to sell the property to the owner of 3 Gregory Street.



# 4.92 Northam Freehold #17 - 321 & 325 Fitzgerald Street, Northam A11143

## 4.92.1 Summary



#### **4.92.2** Comment

Northam Freehold No.17 (321 & 325 Fitzgerald Street) is currently utilised as Purslowe Park. The park is located to the south west corner of the town centre across the road from the Avon Bridge Hotel. The park is flat, with some shade trees and grassed areas, suited to passive recreation. It has been earmarked for future sale, but may be needed for the King Creek drainage system if there is not an alternative site for a nutrient stripping basin. If it is not needed for this purpose it should be sold.

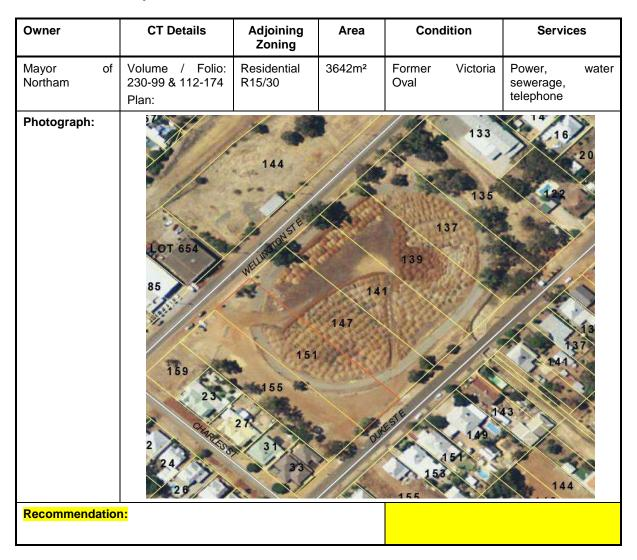
#### 4.92.3 Recommendation

As a park within the Northam town site, it is recommended that the Shire retain the site, including the lot that does not contain the drain.



# 4.93 Northam Freehold #18 – 155 & 151 Wellington Street, Northam A13100

## 4.93.1 Summary



#### **4.93.2** Comment

Northam Freehold No.18 (155 & 151 Wellington Street) is the site of the former Victoria Oval. It is located in the south-western portion of the town site. The blocks have two road frontages, Wellington Street and Duke Street. The property is located in a portion of town that contains a mix of light industrial, residential and community service based land uses. There is a drainage channel located across lots 194 and 195 Wellington Street. The site may be developed or sold.

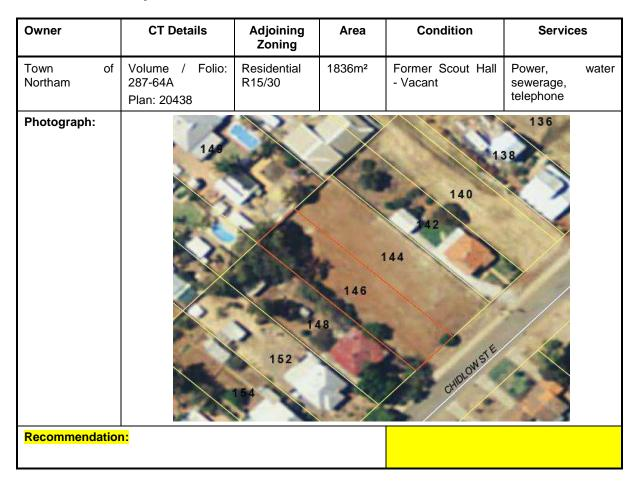
#### 4.93.3 Recommendation

It is recommended to sell the site.



# 4.94 Northam Freehold #19 - 144 & 146 Chidlow Street, Northam A15399 and A13561

## 4.94.1 Summary



#### **4.94.2** Comment

Northam Freehold No.19 (144 & 146 Chidlow Street) is currently unutilised vacant land zoned for R15/30 residential development. The site is approximately 500 metres south of the town centre. The surrounding area is made up of modest to good residential development. The topography at the site is basically level. A Scout Hall was formerly located on the site, which is now vacant land. The site may be retained, developed or sold.

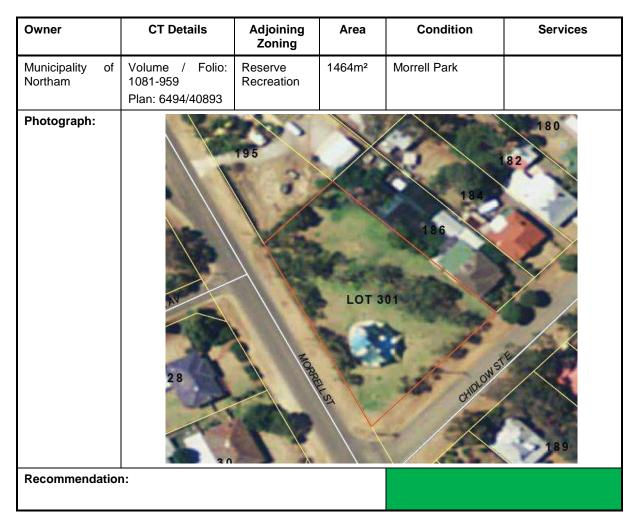
#### 4.94.3 Recommendation

It is recommended to sell the site.



# 4.95 Northam Freehold #20 – 301 Chidlow Street, Northam A12028

# 4.95.1 Summary



#### **4.95.2** Comment

Northam Freehold No.20 (301 Chidlow Street) is currently utilised as Morrell Park. The park is located approximately 1.5 kilometres south west of the Northam town centre. The site is grassed, and contains some shade trees. It is on a slight sloping gradient and is surrounded by developed residential land. Morrell Park has a relatively new playground equipment located on site.

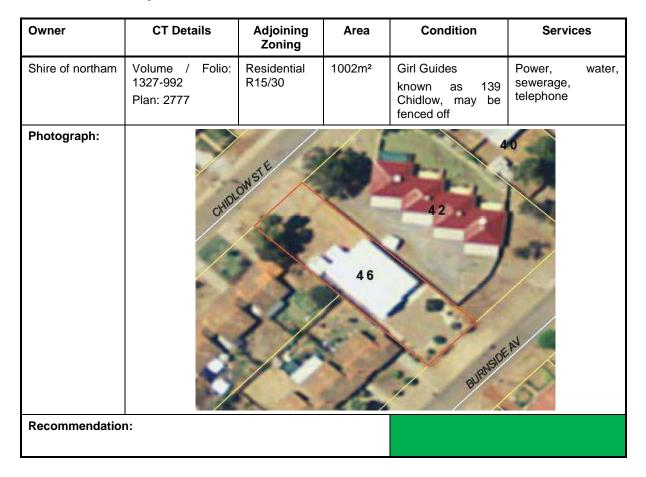
#### 4.95.3 Recommendation

As a park within the Northam town site, it is recommended that the Shire retains the site and continues to utilise it as a park.



# 4.96 Northam Freehold #21 – 46 Burnside Avenue, Northam A10382

### 4.96.1 Summary



#### **4.96.2** Comment

Northam Freehold No.21 (46 Burnside Avenue) is currently utilised as a Girl Guides Hall. The property is located approximately 500 metres south of the town centre. The surrounding area contains residential development of modest to good quality. The site slopes slightly towards Chidlow Street, the lot is fenced on all sides. The current improvements have limited usage other than as a meeting place.

#### 4.96.3 Recommendation

It is recommended to retain the site.



# 4.97 Northam Freehold #22 - 15 Gregory Street, Northam A11386

### 4.97.1 Summary

Owner	CT Details	Adjoining Zoning	Area	Condition	Services
Municipality of Northam	Volume / Folio: 839-80 Plan: 337(P)	Residential R15/30	1690 m²	Vacant Mervyn Street Road Reserve	
Photograph:	2	NOPTHAM.	SHIRE	21	
Recommendation	n:				

#### **4.97.2** Comment

Northam Freehold No.22 (15 Gregory Street) is currently unutilised. It is known as the Mervyn Street Road Reserve. The lot is located approximately I kilometre east of the Northam town centre. The property runs adjacent to Mervyn Street, with quite a long frontage to the street. The block is quite narrow, however, and is located along a road verge for the most part. It contains a few shade trees. The property is zoned residential and is 1690m<sup>2</sup>.

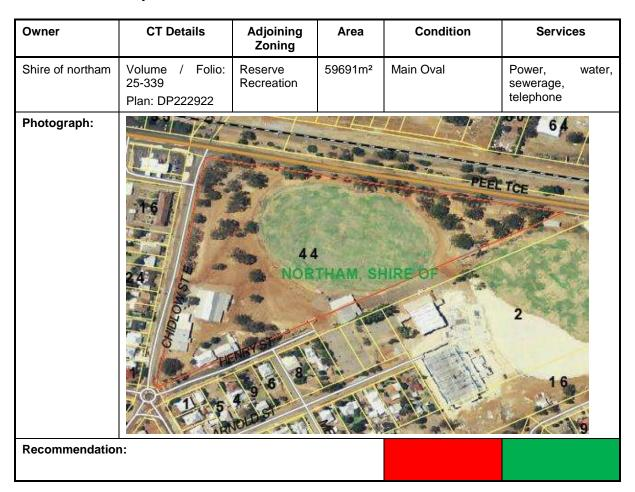
#### 4.97.3 Recommendation

It is recommended to combine the land with the road reserve.



## 4.98 Northam Freehold #23 – 44 Peel Terrace, Northam A14137

### 4.98.1 Summary



#### **4.98.2** Comment

Northam Freehold No.23 (44 Peel Terrace) is currently utilised as the Northam town sites main oval and sporting recreation reserve. The recreation site is located approximately I kilometre east of the Northam town centre. This site is the location of Northam's main sporting recreation facilities. The property is flat with grassed ovals used for sporting activities. The subject land also contains the SES Headquarters, Agricultural Society Pavillion and associates sheds, Jubilee Pavillion. There are some shade trees located on the site, mostly along the western and northern boundaries of the property. Advice from the Department of Regional Development and Lands is that Lot 21711 a Crown Grant in Trust for "Recreational Purposes Only". To convert to freehold the Trust would need to be removed, which is a separate process that Council would need to initiate. As the Northam town sites main sporting recreation reserve, and the site of the recreation centre, this site is a crucial part of the Northam town site.

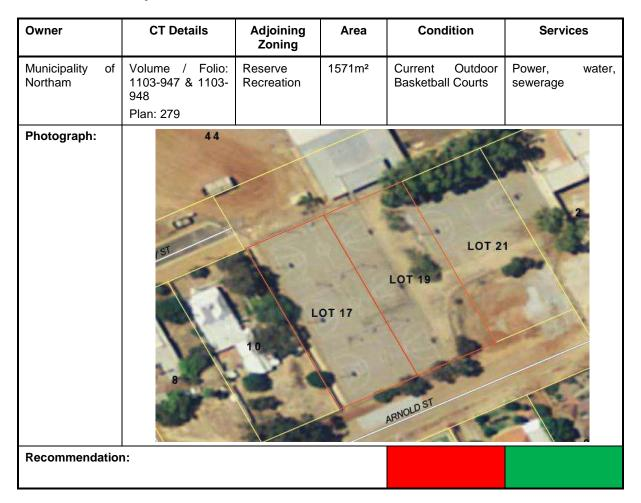
### 4.98.3 Recommendation

It is recommended for the Shire of Northam to retain the site. The option of removing the trust should be further explored.



# 4.99 Northam Freehold #24 – 17/19/21 Arnold Street, Northam A14139

## 4.99.1 Summary



#### **4.99.2** Comment

Northam Freehold No.24 (17/19/21 Arnold Street) are currently utilised as outdoor basketball courts. They are located adjacent to the Recreation Centre and Henry Street Oval, I kilometre east of the Northam town centre. The outdoor basketball courts are bitumen surfaced and the site is fenced, with some shade trees located at the north west end of the lot. There is also a gravel section at the south east end. In total there are four basketball courts on the site. The site is located adjacent to the main Northam sporting recreation reserve.

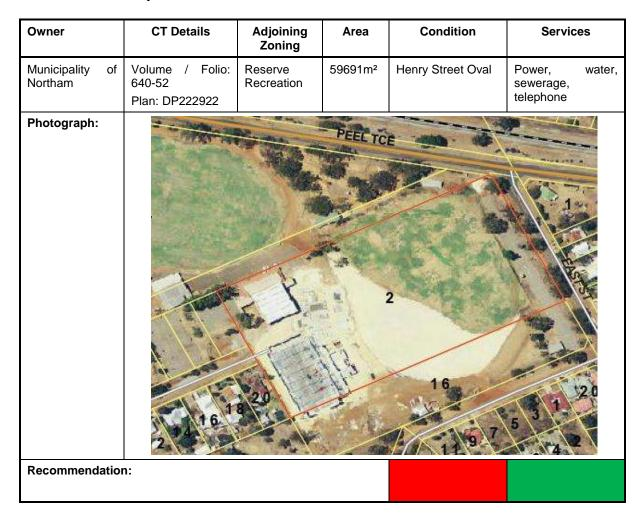
#### 4.99.3 Recommendation

It is recommended to retain the site despite the construction of indoor basketball facilities within the recreation centre.



## 4.100 Northam Freehold #25 – 2 East Street, Northam A14137

## 4.100.1 Summary



#### 4.100.2 Comment

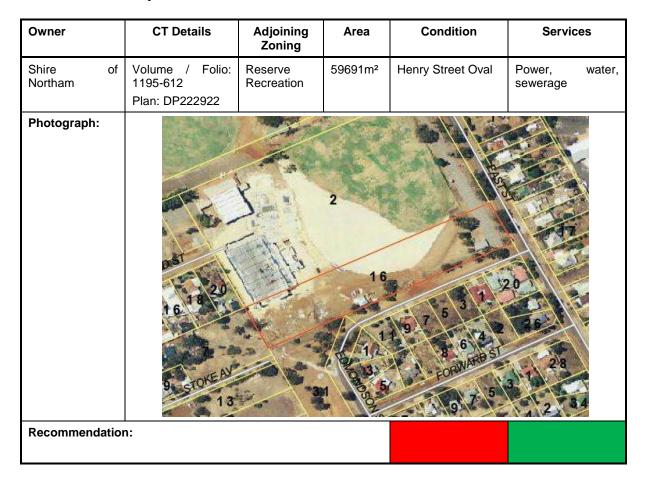
Northam Freehold No.25 (2 East Street) is currently utilised as the Henry Street Oval, located approximately I kilometre east of the Northam town centre. This site is the location of Northam's main sporting recreation facilities. The property is flat two grassed ovals used for sporting activities. There are some shade trees located on the site, mostly along the western and northern boundaries of the property. The sites old Recreation Centre has recently been demolished and a new centre is complete on the site. This is for indoor recreation activities, as well as to enhance the outdoor activities practiced at the site. As the Northam town sites main sporting recreation reserve, and the site of the recreation centre, this site is a crucial part of the Northam town site.

#### 4.100.3 Recommendation



# 4.101 Northam Freehold #26 – 16 East Street, Northam A14137

## 4.101.1 **Summary**



#### 4.101.2 Comment

Northam Freehold No.26 (16 East Street) is currently utilised as the Henry Street Oval, located approximately I kilometre east of the Northam town centre. This site is the location of Northam's main sporting recreation facilities. The property is used for sporting activities. There are some shade trees located on the site, mostly along the western and northern boundaries of the property. As the Northam town sites main sporting recreation reserve, and the site of the recreation centre, this site is a crucial part of the Northam town site.

### 4.101.3 Recommendation



# 4.102 Northam Freehold #27 – I Grey Street, Northam A15571

# 4.102.1 Summary

Owner	CT Details	Adjoining Zoning	Area	Condition	Services
Municipality of Northam	Volume / Folio: 561-25 Plan: 3281	Recreation Reserve	38000m²	Bernard Park to be lot 400 ct	Power, Water, Sewerage, telephone
Photograph:				T 400	
Recommendation	n:				

### 4.102.2 Comment

Northam Freehold No.27 (I Grey Street) is currently utilised as Bernard Park. Bernard Park is located in the centre of Northam's town site and is the central passive recreation facility in the town. As such it is an integral part of the town's visual and recreational amenity. The site is flat, with irrigated grass and shade tress located on the site. There is a children's playground, barbeque facilities and a Swan breeding enclosure all located on the parks grounds. Car parking is also another major land use on the Bernard Park site. As Bernard Park is in a prominent position in the centre of the Northam town site, and has a constructed sound shell, it is of substantial community value.

#### 4.102.3 Recommendation



# 4.103 Northam Freehold #28 – 3/5 Grey Street, Northam A15571

## 4.103.1 Summary

Owner	CT Details	Adjoining Zoning	Area	Condition	Servio	es
Municipality of Northam	Volume / Folio: 1095-846 Plan: 3281	Recreation Reserve	38000m²	Bernard Park	Power, Sewerage, telephone	Water,
Photograph:				THAM 110		
Recommendation	n:					

### 4.103.2 Comment

Northam Freehold No.28 (3 Grey Street) is currently utilised as Bernard Park. Bernard Park is located in the centre of Northam's town site and is the central passive recreation facility in the town. As such it is an integral part of the town's visual and recreational amenity. The site is flat, with irrigated grass and shade tress located on the site. There is a children's playground, barbeque facilities and a Swan breeding enclosure all located on the parks grounds. Car parking is also another major land use on the Bernard Park site. As Bernard Park is in a prominent position in the centre of the Northam town site, and has a constructed sound shell, it is of substantial community value.

#### 4.103.3 Recommendation



# 4.104 Northam Freehold #29 - 500 Minson Avenue, Northam A15571

## 4.104.1 **Summary**

Owner	CT Details	Adjoining Zoning	Area	Condition	Servic	es
Shire of northam	Volume / Folio: 435-904 Plan: 3281	Recreation Reserve	38000m²	Bernard Park	Power, Sewerage, telephone	Water,
Photograph:			LOT 4	400 -58 I		
Recommendation	1:					

#### 4.104.2 Comment

Northam Freehold No.29 (500 Minson Avenue) is currently utilised as Bernard Park. Bernard Park is located in the centre of Northam's town site and is the central passive recreation facility in the town. As such it is an integral part of the town's visual and recreational amenity. The site is flat, with irrigated grass and shade trees located on the site. There is a children's playground, barbeque facilities and a Swan breeding enclosure all located on the parks grounds. Car parking is also another major land use on the Bernard Park site. As Bernard Park is in a prominent position in the centre of the Northam town site, and has a recently constructed sound shell, it is of substantial community value.

### 4.104.3 Recommendation



# 4.105 Northam Freehold #30 - Part of Bernard Park, Northam A15571

## 4.105.1 **Summary**

Owner	CT Details	Adjoining Zoning	Area	Condition	Servio	ces
Municipality of Northam	Volume / Folio: 1348-994 Plan: 3281	Recreation Reserve	38000m²	Bernard Park	Power, Sewerage telephone	Water,
Photograph:			OT 400	3 0 3 2 3 6 0 5 8 1 9 6 8 5 8 7		
Recommendation	n:					

#### 4.105.2 Comment

Northam Freehold No.30 (Part of Bernard Park) is currently utilised as Bernard Park. Bernard Park is located in the centre of Northam's town site and is the central passive recreation facility in the town. As such it is an integral part of the town's visual and recreational amenity. The site is flat, with irrigated grass and shade trees located on the site. There is a children's playground, barbeque facilities and a Swan breeding enclosure all located on the parks grounds. Car parking is also another major land use on the Bernard Park site. As Bernard Park is in a prominent position in the centre of the Northam town site, and has a recently constructed sound shell, it is of substantial community value.

### 4.105.3 Recommendation



# 4.106 Northam Freehold #31 - 10/12/13 Nind Street and 15 Minson Avenue, Northam A15571

## 4.106.1 **Summary**

Owner	CT Details	Adjoining Zoning	Area	Condition	Services
Municipality of Northam	Volume / Folio: 1206-570 Plan: 3281	Recreation Reserve	38000m²	Bernard Park	Power, Water, Sewerage, telephone
Photograph:			OT 400	70 NIND S7 86 90 92	58
Recommendation	າ:				

#### 4.106.2 Comment

Northam Freehold No.31 (10/12/13 Nind Street and 15 Minson Avenue) is currently utilised as Bernard Park. Bernard Park is located in the centre of Northam's town site and is the central passive recreation facility in the town. As such it is an integral part of the town's visual and recreational amenity. The site is flat, with irrigated grass and shade trees located on the site. There is a children's playground, barbeque facilities and a Swan breeding enclosure all located on the parks grounds. Car parking is also another major land use on the Bernard Park site. As Bernard Park is in a prominent position in the centre of the Northam town site, and has a constructed sound shell, it is of substantial community value.

### 4.106.3 Recommendation



# 4.107 Northam Freehold #32 – 11 Nind Street, Northam A15571

## 4.107.1 Summary

Owner	CT Details	Adjoining Zoning	Area	Condition	Services
Municipality of Northam	Volume / Folio: 1076-771 Plan: 3281	Recreation Reserve	38000m²	Bernard Park Road Reserve	Power, Water, Sewerage, telephone
Photograph:			OT 400	M// M// 30 90	70
Recommendation	า:				

#### 4.107.2 Comment


Northam Freehold No.32 (Reserve 4171 Keane Street) is currently utilised as road reserve near Bernard Park. Bernard Park is located in the centre of Northam's town site and is the central passive recreation facility in the town. As such it is an integral part of the town's visual and recreational amenity. The site is flat, with irrigated grass and shade trees located on the site. There is a children's playground, barbeque facilities and a Swan breeding enclosure all located on the parks grounds. Car parking is also another major land use on the Bernard Park site. As Bernard Park is in a prominent position in the centre of the Northam town site, and has a constructed sound shell, it is of substantial community value.

#### 4.107.3 Recommendation



# 4.108 Northam Freehold #33 – 37 Minson Avenue, Northam A15571

## 4.108.1 Summary



#### 4.108.2 Comment

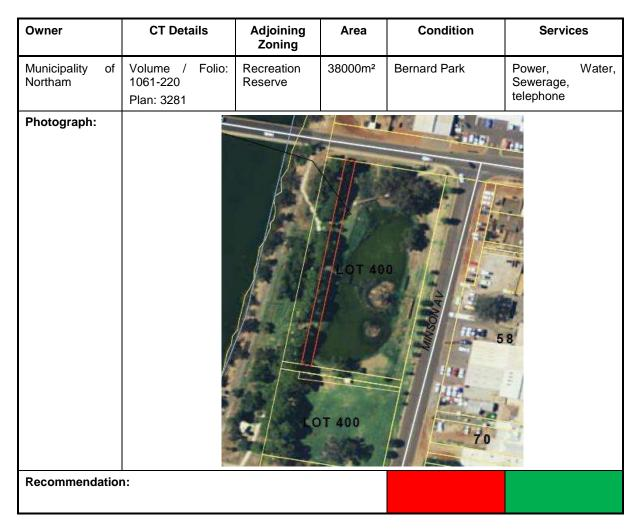
Northam Freehold No.33 (37 Minson Avenue) is currently utilised as Bernard Park. Bernard Park is located in the centre of Northam's townsite and is the central passive recreation facility in the town. As such it is an integral part of the town's visual and recreational amenity. The site is flat, with irrigated grass and shade trees located on the site. There is a children's playground, barbeque facilities and a Swan breeding enclosure all located on the parks grounds. Car parking is also another major land use on the Bernard Park site. As Bernard Park is in a prominent position in the centre of the Northam town site, and has a constructed sound shell, it is of substantial community value.

#### 4.108.3 Recommendation



## 4.109 Northam Freehold #34 – 6 Peel Terrace, Northam A15571

## 4.109.1 Summary



#### 4.109.2 Comment

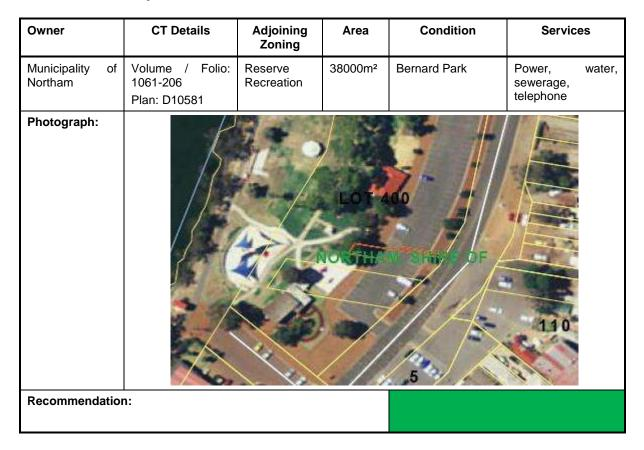
Northam Freehold No.34 (6 Peel Terrace) is currently utilised as Bernard Park. Bernard Park is located in the centre of Northam's town site and is the central passive recreation facility in the town. As such it is an integral part of the town's visual and recreational amenity. The site is flat, with irrigated grass and shade trees located on the site. There is a children's playground, barbeque facilities and a Swan breeding enclosure all located on the parks grounds. Car parking is also another major land use on the Bernard Park site. As Bernard Park is in a prominent position in the centre of the Northam town site, and has a constructed sound shell, it is of substantial community value.

### 4.109.3 Recommendation



# 4.110 Northam Freehold #35 - Minson Avenue (Bernard Park), Northam A14143

## 4.110.1 Summary



#### **4.110.2 Comment**

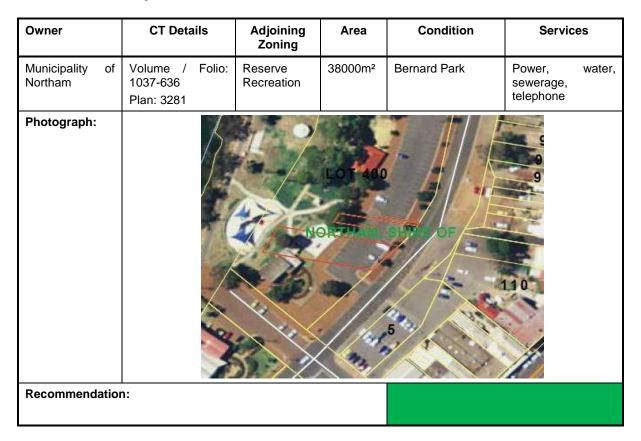
Northam Freehold No.35 (Minson Avenue (Bernard Park),) is currently utilised as part of Bernard Park. Bernard Park is located in the centre of Northam's town site and is the central passive recreation facility in the town. As such it is an integral part of the town's visual and recreational amenity. The site is flat, with irrigated grass and shade trees located on the site. There is a children's playground, barbeque facilities and a Swan breeding enclosure all located on the parks grounds. Car parking is also another major land use on the Bernard Park site. As Bernard Park is in a prominent position in the centre of the Northam town site, and has a constructed sound shell, it is of substantial community value.

#### 4.110.3 Recommendation



# 4.111 Northam Freehold #36 - Part of Bernard Park, Northam

## 4.111.1 Summary



### 4.111.2 Comment

Northam Freehold No.36 (Part of Bernard Park) is currently utilised as part of Bernard Park. Bernard Park is located in the centre of Northam's town site and is the central passive recreation facility in the town. As such it is an integral part of the town's visual and recreational amenity. The site is flat, with irrigated grass and shade trees located on the site. There is a children's playground, barbeque facilities and a Swan breeding enclosure all located on the parks grounds. Car parking is also another major land use on the Bernard Park site.

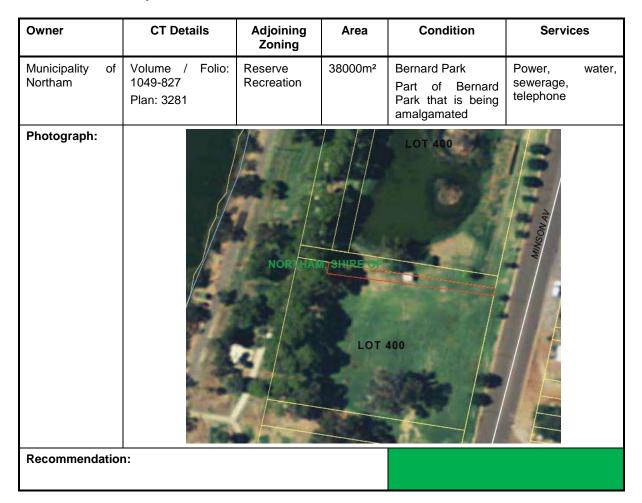
#### 4.111.3 Recommendation

As Bernard Park is in a prominent position in the centre of the Northam town site, and has a constructed sound shell, it is of substantial community value. For this reason it is important that the Shire of Northam retains the site.



## 4.112 Northam Freehold #37 - Part of Bernard Park, Northam A15571

## 4.112.1 Summary



### 4.112.2 Comment

Northam Freehold No.37 (Part of Bernard Park) is currently utilised as part of Bernard Park. Bernard Park is located in the centre of Northam's town site and is the central passive recreation facility in the town. As such it is an integral part of the town's visual and recreational amenity. The site is flat, with irrigated grass and shade trees located on the site. There is a children's playground, barbeque facilities and a Swan breeding enclosure all located on the parks grounds. Car parking is also another major land use on the Bernard Park site. As Bernard Park is in a prominent position in the centre of the Northam town site, and has a constructed sound shell, it is of substantial community value.

#### 4.112.3 Recommendation



## 4.113 Northam Freehold #38 - Minson Avenue, Northam A14157

## 4.113.1 Summary

Owner		CT Details	Adjoining Zoning	Area	Condition	Services
Municipality of Northam	of	Volume / Folio: 1064-502 or 1546- 597 Plan:	Reserve Recreation	790m², 4204m²	park at rear of ex town buildings Actually Minson Avenue pavement Part Rd Reserve	
Photograph:						
Recommendat	ior	1:				

#### **4.113.2 Comment**

Northam Freehold No.38 (Minson Avenue) is currently utilised as part park and part of Minson Avenue's street pavement. The site contains some of Bernard Park's car parking. Bernard Park is located in the centre of Northam's town site and is the central passive recreation facility in the town. As such it is an integral part of the town's visual and recreational amenity. The site is flat, with irrigated grass and shade trees located on the site. There is a children's playground, barbeque facilities and a Swan breeding enclosure all located on the parks grounds. Car parking is also another major land use on the Bernard Park site. As Bernard Park is in a prominent position in the centre of the Northam town site, and has a constructed sound shell, it is of substantial community value. For this reason it is important that the Shire of Northam retains the site. It is important to retain car parking adjacent to the site. This enables the park to be accessed easily, encouraging use of the facilities there.

### 4.113.3 Recommendation



## 4.114 Northam Freehold #39 - Minson Avenue, Northam A15571

## 4.114.1 Summary

Owner	CT Details	Adjoining Zoning	Area	Condition	Service	s
Municipality of Northam	Volume / Folio: 1103-949 Plan: 3281	Reserve Recreation	38000m²	Bernard Park	Power, sewerage, telephone	water,
Photograph:				154 156		
Recommendation	1:					

#### **4.114.2 Comment**

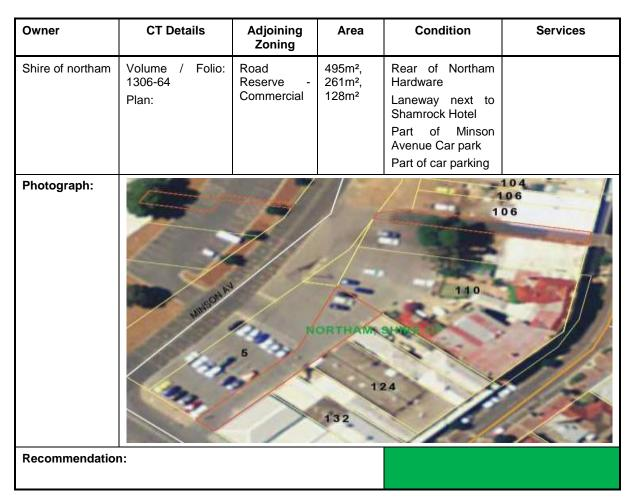
Northam Freehold No.39 (Minson Avenue) is currently utilised as part of Bernard Park. Bernard Park is located in the centre of Northam's town site and is the central passive recreation facility in the town. As such it is an integral part of the town's visual and recreational amenity. The site is flat, with irrigated grass and shade trees located on the site. There is a children's playground, barbeque facilities and a Swan breeding enclosure all located on the parks grounds. Car parking is also another major land use on the Bernard Park site. As Bernard Park is in a prominent position in the centre of the Northam town site, and has a recently constructed sound shell, it is of substantial community value.

### 4.114.3 Recommendation



## 4.115 Northam Freehold #40 - Minson Avenue, Northam A14153

## 4.115.1 Summary



### 4.115.2 Comment

Northam Freehold No.40 (Minson Avenue) is currently utilised as car parking. The car parking site is located behind Fitzgerald Street fronting businesses between Grey Street and the Shamrock Hotel and is accessed via Minson Avenue. The site is level and sealed, thus is good quality car parking that is part of the Car Parking Strategy. There may be an opportunity to sell or lease this carpark. Council in the past has indicated the Shire should provide Carparking over and above street parking to assist businesses and the community. However it is in the Shire's interest to seek a contribution from businesses that are receiving the benefit of land provided for parking.

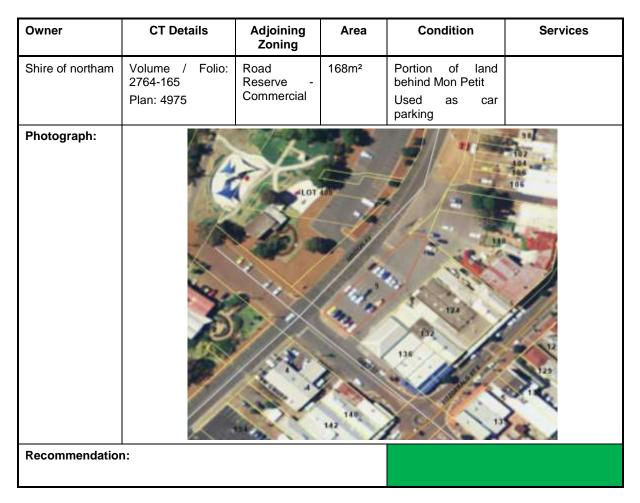
#### 4.115.3 Recommendation

As a car park in the centre of the Northam town site that is currently maintained by the Shire of Northam, it is recommended that the property is retained, with investigation of leasing the carpark to the businesses that benefit from its use.



## 4.116 Northam Freehold #41 - Minson Avenue, Northam A14152

## 4.116.1 Summary



#### **4.116.2 Comment**

Northam Freehold No.41 (Minson Avenue) is currently utilised as car parking. The car parking site is located behind Fitzgerald Street fronting businesses between Grey Street and the Shamrock Hotel and is accessed via Minson Avenue. The site is level and sealed, thus is good quality car parking that is part of the Car Parking Strategy.

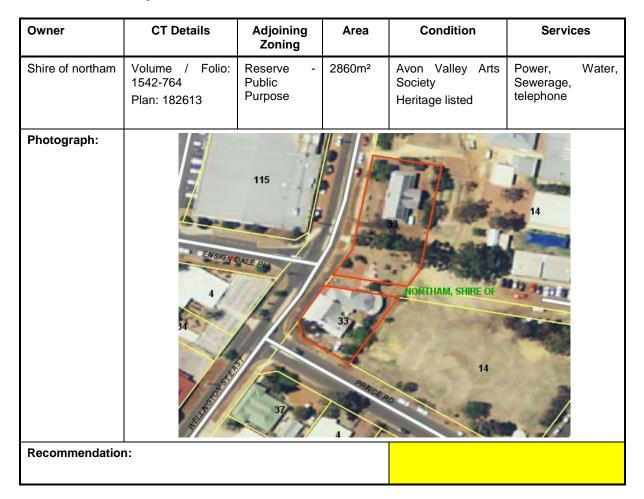
#### 4.116.3 Recommendation

As a car park in the centre of the Northam town site that is currently maintained by the Shire of Northam, it is recommended that the property is retained it is recommended that the property is retained, with investigation of leasing the carpark to the businesses that benefit from its use.



# 4.117 Northam Freehold #42 – 33 Wellington Street, Northam A13095

## **4.117.1 Summary**



#### **4.117.2 Comment**

Northam Freehold No.42 (33 Wellington Street) was used as the Avon Valley Arts Society and comprises of two separate buildings, namely the former Northam Post Office and the former Girls School. It is heritage listed. The site is located in the centre of the Northam town site and is bisected by a Water Corporation Reserve into two parcels of land. It is located on Wellington Street adjacent to the Coles Supermarket. The site contains two buildings and some scattered tree cover on land that slopes up towards the east.

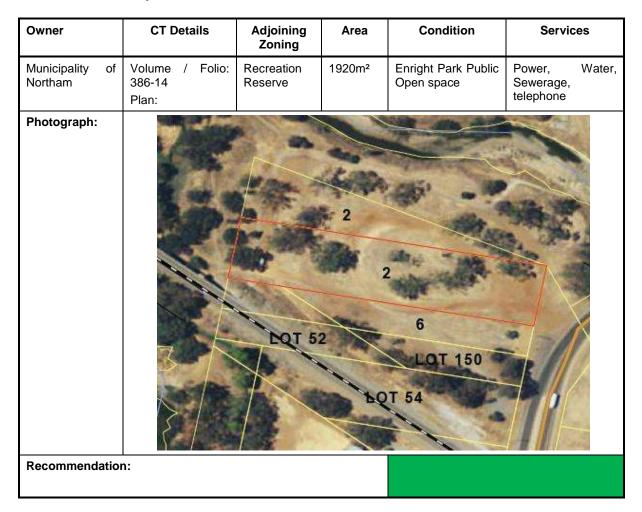
#### 4.117.3 Recommendation

It is recommended to dispose (including the option of lease) of the property containing the Old Post Office Building and Old Girls School Building.



# 4.118 Northam Freehold #43 - 2 Fitzgerald Street, Northam A10987

## **4.118.1 Summary**



### 4.118.2 Comment

Northam Freehold No.43 (2 Fitzgerald Street) is currently utilised as Enright Park public open space. The property is located to the north of the Northam town centre between the Avon River to the west, the Mortlock River to the north and the railway line to the south. Located on the banks of the junction of the Avon and Mortlock Rivers, this means that the lot is in the floodplain. The lot slopes to the north west and contains a few trees.

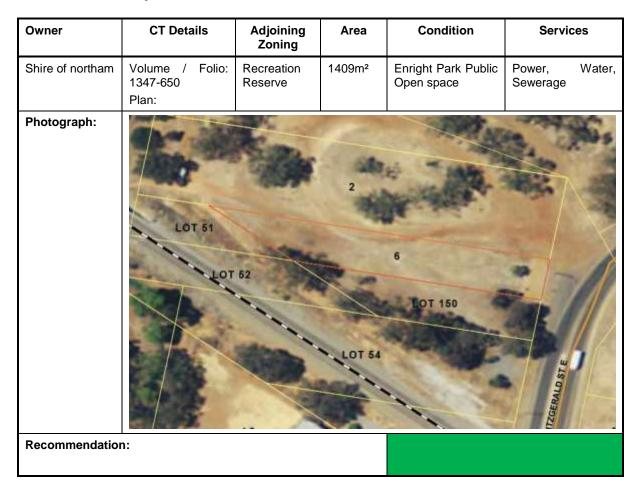
#### 4.118.3 Recommendation

As a park, and at the convergence of the Avon and Mortlock Rivers, which is below flood levels, it is recommended that the Shire of Northam retains the property.



# 4.119 Northam Freehold #44 - 6 Fitzgerald Street, Northam A14098

## 4.119.1 **Summary**



### **4.119.2 Comment**

Northam Freehold No.44 (6 Fitzgerald Street) is currently utilised as Enright Park public open space. The property is located to the north of the Northam town centre between the Avon River to the west, the Mortlock River to the north and the railway line to the south. Located on the banks of the junction of the Avon and Mortlock Rivers, this means that the lot is in the floodplain. The lot slopes to the north west and contains a few trees

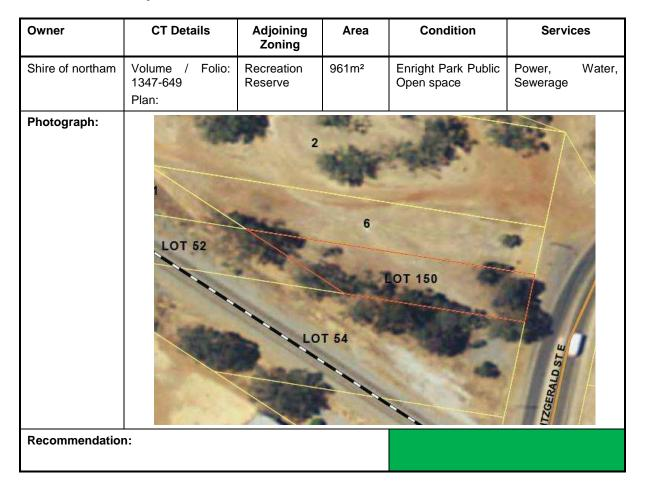
#### 4.119.3 Recommendation

As a park, and at the convergence of the Avon and Mortlock Rivers, which is below flood levels, it is recommended the Shire of Northam retains the property.



# 4.120 Northam Freehold #45 - Part of Enright Park, Northam A14099

## 4.120.1 **Summary**



## 4.120.2 Comment

Northam Freehold No.45 (Part of Enright Park) is currently utilised as Enright Park public open space. The property is located to the north of the Northam town centre between the Avon River to the west, the Mortlock River to the north and the railway line to the south. Located on the banks of the junction of the Avon and Mortlock Rivers, this means that the lot is in the floodplain. The lot slopes to the north west and contains a few trees

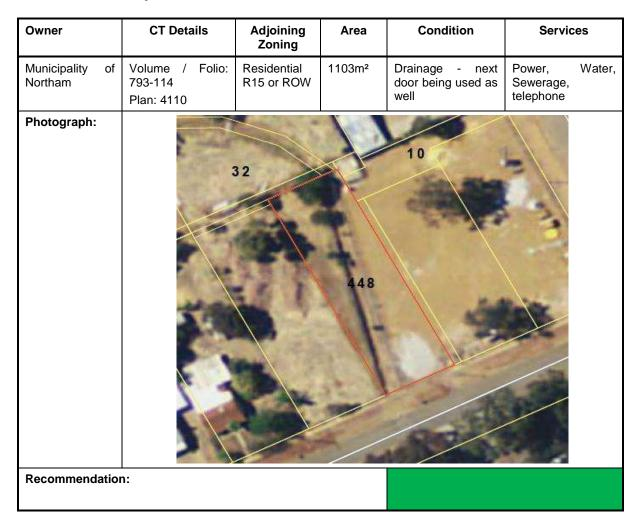
#### 4.120.3 Recommendation

As a park, and at the convergence of the Avon and Mortlock Rivers, which is below flood levels, it is recommended the Shire of Northam retains the property.



# 4.121 Northam Freehold #46 – 448 Fitzgerald Street, Northam A11201

## **4.121.1 Summary**



### 4.121.2 Comment

Northam Freehold No.46 (448 Fitzgerald Street) is currently utilised as a drainage channel reserve. The property is located approximately 1.5 kilometres south west of the Northam town centre. The area comprises of modest housing and the Water Supply . The site is practically completely level, fenced and contains some native grasses.

#### 4.121.3 Recommendation

As a drainage reserve it is recommended the Shire of Northam retains the property.



# 4.122 Northam Freehold #47 – 202 Mitchell Avenue, Northam A11612

## 4.122.1 **Summary**

Owner	CT Details	Adjoining Zoning	Area	Condition	Services
Shire of northam	Volume / Folio 1560-92 Plan: 9867	Reserve Public Open Space	5876m²	Vacant Part of KEP	
Photograph:			EOT 202		LOT
Recommendation	n:				

### **4.122.2 Comment**

Northam Freehold No.47 (202 Mitchell Avenue) is currently utilised as part of the KEP track (top edge). The lot is located approximately 2 kilometres south west of the Northam town centre and the southern portion of it is in the Avon Rivers floodway. This part of the lot has bushland whilst the northern two thirds are cleared. The lot is bound on its northern side, by Mitchell Avenue, and to the east by the railway line. This lot is utilised as a recreation reserve. In the future there may be a road nearby linking to the Poole Street bridge.

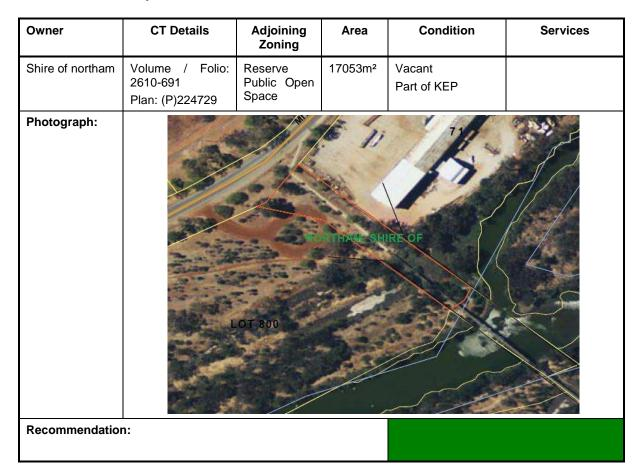
#### 4.122.3 Recommendation

As the site contains part of the KEP reserve and is located in the Avon River floodway it is recommended that the Shire of Northam retain to manage the presentation of the entry into town from Perth.



# 4.123 Northam Freehold #48 - Near to 202 Mitchell Avenue, Northam A11608

## 4.123.1 **Summary**



#### 4.123.2 Comment

Northam Freehold No.48 (Near to 202 Mitchell Avenue) is currently utilised as part of the KEP track. The site is 4.5 kilometres west of the Northam town centre, located to the South of Mitchell Avenue with frontage to the Avon River. The property has been partially cleared with some remaining eucalypt vegetation. The lot slopes south, towards the river. The only adjacent property is that of Holtfreters to the east. In the future there may be a road nearby linking to the Poole Street bridge.

#### 4.123.3 Recommendation

As the site contains part of the KEP reserve and is located in the Avon River floodway it is recommended that the Shire of Northam retain to manage the presentation of the entry into town from Perth.



# 4.124 Northam Freehold #49 – 800 (91) Mitchell Avenue, Northam A11608

## 4.124.1 **Summary**

Owner	CT Details	Adjoining Zoning	Area	Condition	Services
Shire of northam	Volume / Folio: 1101-290 Plan:	Reserve	21554m²	Vacant Land Southern side of Mitchell Ave between Holtfreters and railway	
Photograph:			LOT 8	00	
Recommendation	n:				

#### **4.124.2 Comment**

Northam Freehold No.53 (800 (91) Mitchell Avenue) is currently unutilised vacant land. The lot is located approximately 1.5 kilometres from the Northam town centre. It is bound by the Avon River to the south and Mitchell Avenue to the north. The southern portion, being closest to the Avon River, is moderately vegetated, whilst the northern half, closest to Mitchell Avenue is mostly cleared. The site contains a gravel drive through the north eastern corner. In the future there may be a road nearby linking to the Poole Street bridge.

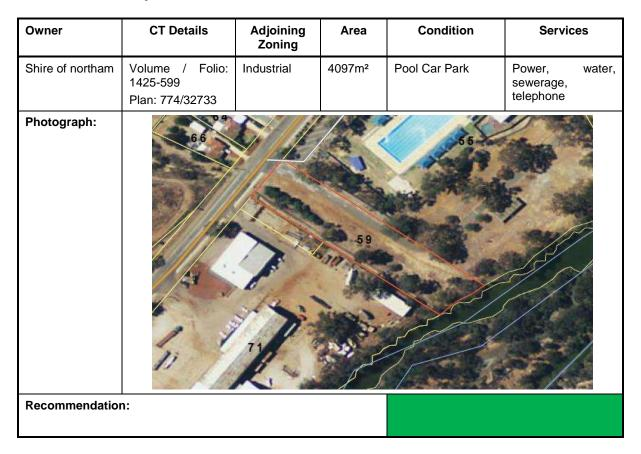
### 4.124.3 Recommendation

As the site contains part of the KEP reserve and is located in the Avon River floodway it is recommended that the Shire of Northam retain to manage the presentation of the entry into town from Perth.



# 4.125 Northam Freehold #50 – 59 Mitchell Avenue, Northam A11582

## 4.125.1 Summary



### 4.125.2 Comment

Northam Freehold No.49 (59 Mitchell Avenue) is currently utilised as the public swimming pool car park. The lot is located approximately 4 kilometres west of the Northam town centre on the south side of Mitchell Avenue, bound by the Avon River to the south. The site slopes towards the river. The swimming pool is located to the east and Holtfreters is to the west. The Shire is proposing to undertake stage 2 of the Northam Recreation Centre development, which includes a new aquatic centre. At that point, the Shire will have the option to sell the freehold land on which the existing pool is located, and this adjoining land also. This land also acts as a buffer to the former Holtfreters which is zoned light & service industry.

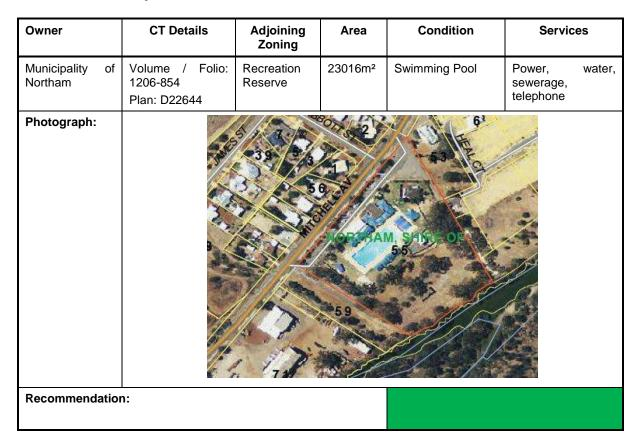
#### 4.125.3 Recommendation

It is recommended to retain at least until the pool is relocated.



# 4.126 Northam Freehold #51 - 55 Mitchell Avenue, Northam A11581

## 4.126.1 **Summary**



#### 4.126.2 Comment

Northam Freehold No.50 (55 Mitchell Avenue) is currently utilised as the Northam town site's public swimming pool. The lot is located approximately 4 kilometres west of the Northam town centre on the south side of Mitchell Avenue, bound by the Avon River to the south. The site contains some shading tress, also some buildings, shade structures and a swimming pool. The Shire will have the option to sell the property once an indoor aquatic facility is constructed at the Northam Recreation Centre.

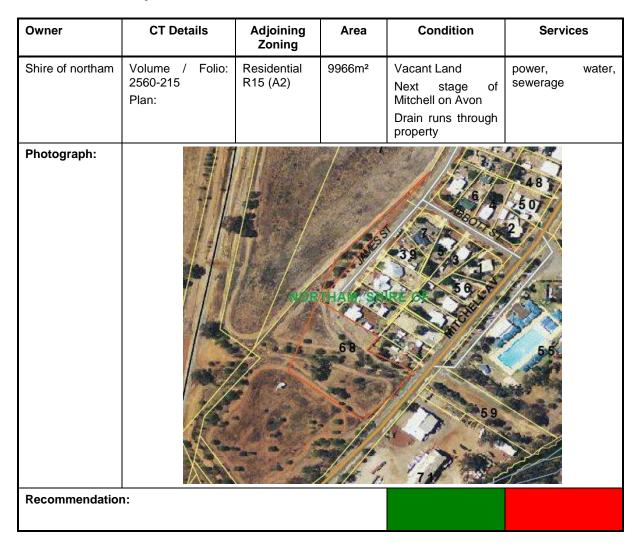
### 4.126.3 Recommendation

As the site is currently utilised as the Northam town site's public pool, it is recommended that the Shire of Northam retain the property for the time being.



# 4.127 Northam Freehold #52 – 68 Mitchell Avenue, Northam A14389

## 4.127.1 Summary



#### 4.127.2 Comment

Northam Freehold No.52 (68-70 Mitchell Avenue) is currently unutilised residential R15 zoned land. It is anticipated to be the next stage of Mitchell on Avon subdivision. A subdivision layout plan exists for Shire of Northam and Main Roads WA land between Mitchell Avenue and the Northam Hospital. It is likely that once a demand is established for residential land and development the Shire will subdivide this land.

#### 4.127.3 Recommendation

As the next stage of the Mitchell on Avon residential development, it is recommended for the Shire of Northam to retain the site and develop it as demand allows.



# 4.128 Northam Freehold #53 - 51 Tamplin Street, Northam A11604

## 4.128.1 **Summary**

Owner	CT Details	Adjoining Zoning	Area	Condition	Services
Shire of northam	Volume / Folio: 1369-629 Plan: 10593	Residential R15	58588m²	Vacant	
Photograph:					
Recommendation	า:				

#### 4.128.2 Comment

Northam Freehold No.51 (51 Tamplin Street) is currently unutilised residential R15 land. This parcel of land is cleared and located approximately 1.5 kilometres west of the town centre. The site is just to the west of existing residential development and is bound to the west by an existing rail line. The land slopes upwards to the north west, in the direction of Mt Ommaney, which overlooks the site. The Shire has the option to develop or sell this portion of land.

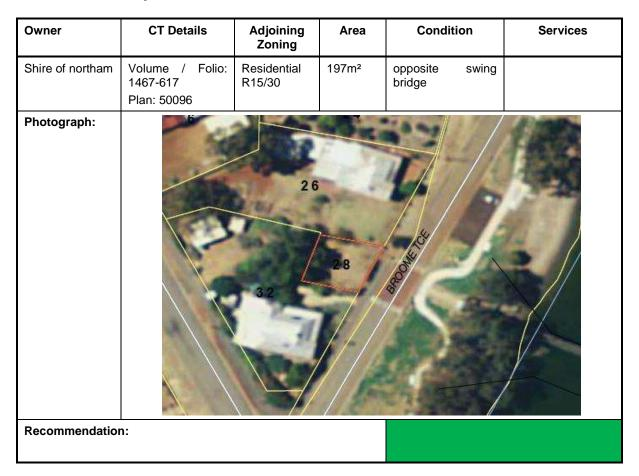
### 4.128.3 Recommendation

As the property is a large (58,588m²) residential zoned property, it is recommended the Shire of Northam develop or sell to a stakeholder willing to develop the parcel.



# 4.129 Northam Freehold #54 – 28 Broome Terrace, Northam A10062

## 4.129.1 Summary



#### 4.129.2 Comment

Northam Freehold No.54 (28 Broome Terrace) is currently utilised as the anchor site for suspension bridge cables. The site is located across the river from the Visitor Centre and the Northam town centre. It is used to hold up the cable bring that crosses the Avon River. Since the property is the anchor site for the cable suspension bridge that crosses the Avon River, it is needed.

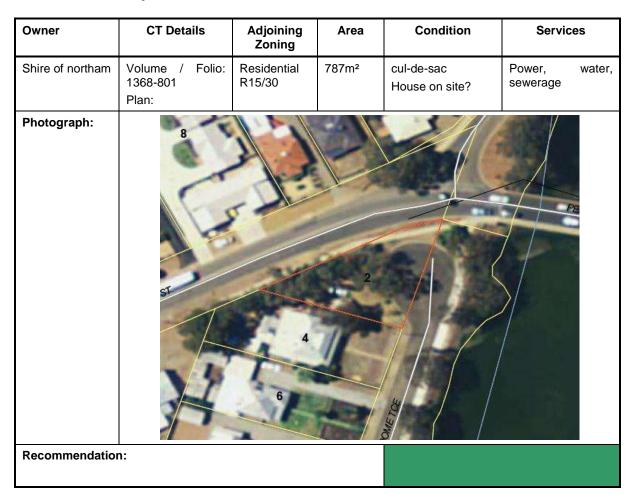
## 4.129.3 Recommendation

It is recommended the property is retained by the Shire.



# 4.130 Northam Freehold #55 - 2 Broome Terrace, Northam A10049

## 4.130.1 **Summary**



#### 4.130.2 Comment

Northam Freehold No.55 (2 Broome Terrace) is currently utilised as a small park and part of Broome Terrace's cul-de-sac. The lot is located across the Peel Terrace Bridge from the Northam town centre and Bernard Park. The lot is grassed and contains some shade trees as well as some bitumen in the portion that that makes up the cul-de-sac. The site is level and adjacent to the west of the Avon River.

### 4.130.3 Recommendation

It is recommended the property is retained as is.



# 4.131 Northam Freehold #56 – Part of Broome Terrace, Northam A13876

## **4.131.1 Summary**

Owner	CT Details	Adjoining Zoning	Area	Condition	Services
Municipality of Northam	Volume / Folio: 772-144 Plan:	Residential R15/30	11m²	Road Reserve	
Photograph:			THAM SI	IRE OF	
Recommendation	n:				

### 4.131.2 Comment

Northam Freehold No.56 (Part of Broome Terrace) is currently utilised as part of the road reserve on Broome Terrace. The property is located approximately 500 metres east of the Northam town centre. The property is only 11 square metres, and is on the corner of Broome Terrace and Stirling Street. The lot contains some road pavement within its boundaries, as well as some street verge.

## 4.131.3 Recommendation

It is recommended to amalgamate the land with the adjacent road reserve.



# 4.132 Northam Freehold #57 - Broome Terrace, Northam A13880

## 4.132.1 **Summary**

Owner	CT Details	Adjoining Zoning	Area	Condition	Services
Shire of northam, Municipality of Northam	1014-834	Residential R15/30	227m²	Vacant Land	
Photograph:		8	HAM. SHIF	RE OF	
Recommendation	on:				

## 4.132.2 Comment

Northam Freehold No.57 (Broome Terrace) is currently unutilised land zoned as Residential R15/30. It is part of the road verge on either side of Weld Street. There is one shade tree located along this stretch of reserve. There are no footpaths and on the opposite site of Broome Terrace, to the south east, there is a recreation reserve that fronts onto the Avon River.

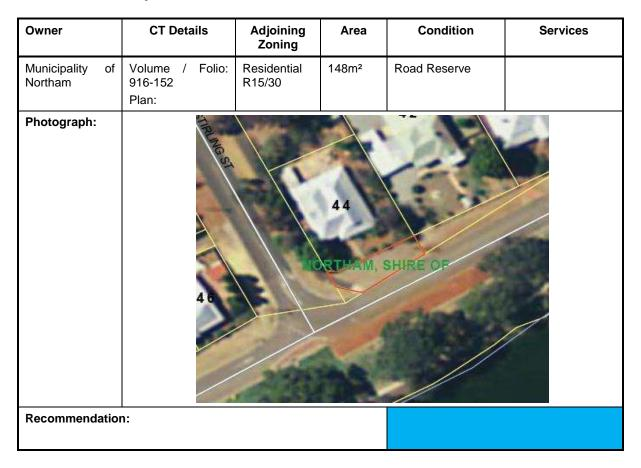
### 4.132.3 Recommendation

It is recommended to amalgamate the land with the road reserve.



# 4.133 Northam Freehold #58 – Part of Broome Terrace, Northam A13879

## 4.133.1 **Summary**



#### 4.133.2 Comment

Northam Freehold No.75 (Part of Broome Terrace) is currently utilised as a portion of the Broome Terrace road reserve. The property is located on the verge of Broome Terrace, near to the Stirling Street intersection. There are no shade trees, or a footpath on the lot, despite its location on the streets edge. Across the street to the south is the Broome Terrace recreation reserve that fronts onto the Avon River. The land may be sold to the adjoining land-owner or amalgamated with the road reserve.

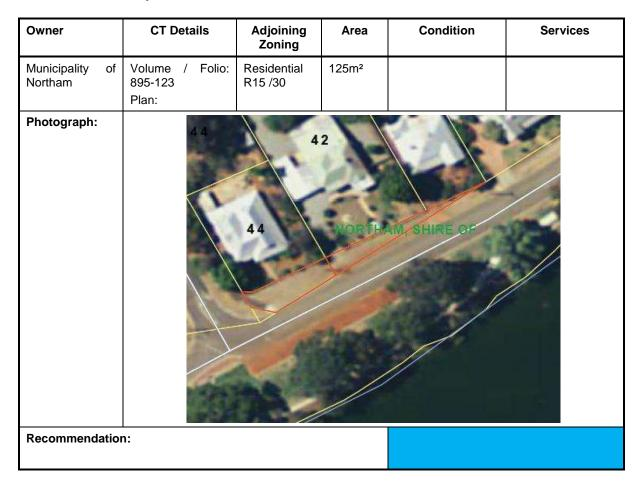
### 4.133.3 Recommendation

It is recommended to amalgamate with the adjacent road reserve.



# 4.134 Northam Freehold #59 – Part of Broome Terrace, Northam A13877

## 4.134.1 **Summary**



### 4.134.2 Comment

Northam Freehold No.76 (Part of Broome Terrace) is currently utilised as foreshore area. The site is vacant land along Broome Terrace.

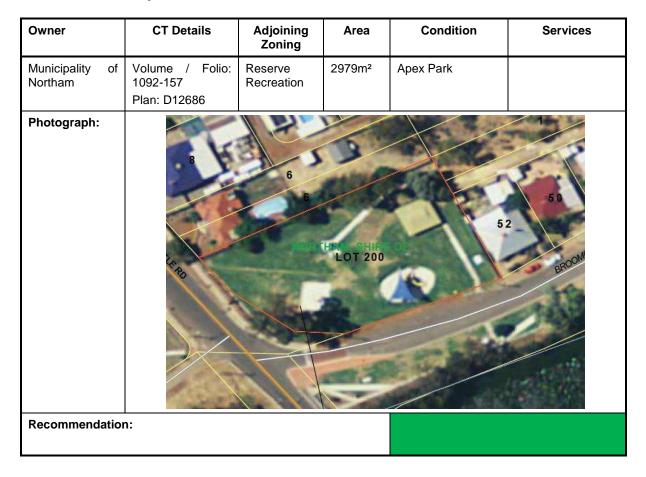
### 4.134.3 Recommendation

It is recommended to amalgamate with the adjacent road reserve.



# 4.135 Northam Freehold #60 - Newcastle/Broome Terrace, Northam A12132

## 4.135.1 Summary



## 4.135.2 Comment

Northam Freehold No.91 (Newcastle/Broome Terrace) is currently utilised as Apex Park. Apex park is located on the north side of the Avon River, across the Gairdner Street Bridge from the Northam town centre. The park is grassed, contains some shade trees and a children's playground. Across Broome Terrace is a passive recreation reserve that fronts the Avon River.

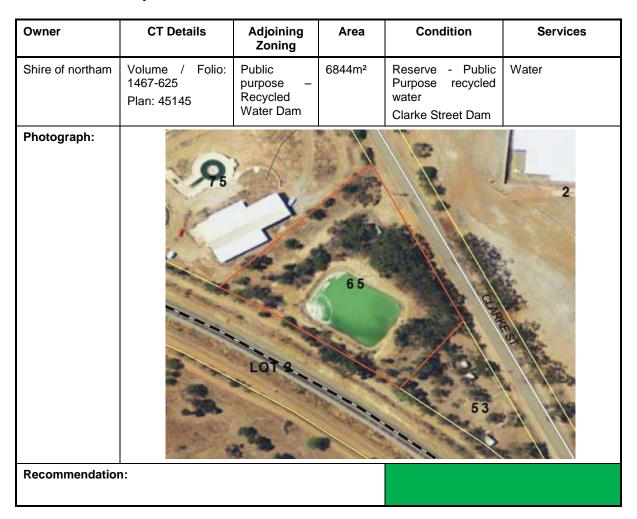
#### 4.135.3 Recommendation

As a park within the Northam town site it is recommended for the Shire to retain ownership of the property.



## 4.136 Northam Freehold #61 – 65 Clarke Street, Northam A10471

## 4.136.1 Summary



#### 4.136.2 Comment

Northam Freehold No.58 (65 Clarke Street) is currently utilised as the Clarke Street Dam, holding recycled water. The dam is located approximately 1.5 kilometres north of the Northam town centre and its purpose is to provide irrigation water for Council's Parks & Gardens. The dam is surrounded by some sparse vegetation, to the east is the Northam Trotting Track and to the west is the railway line. The area further west of the rail line is undeveloped, cleared land belonging to the CY O'Connor College of Tafe.

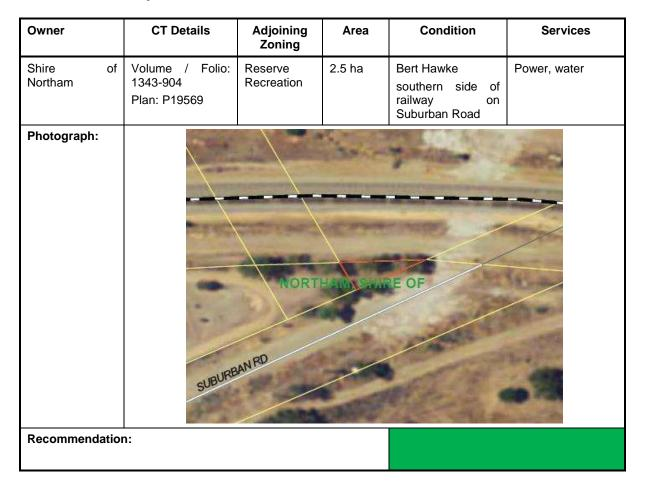
### 4.136.3 Recommendation

As the site contains a dam that is used to irrigation purposes, it is recommended the Shire of Northam retains the property.



# 4.137 Northam Freehold #62 – 42 Suburban Road, Northam A13091

## 4.137.1 Summary



### 4.137.2 Comment

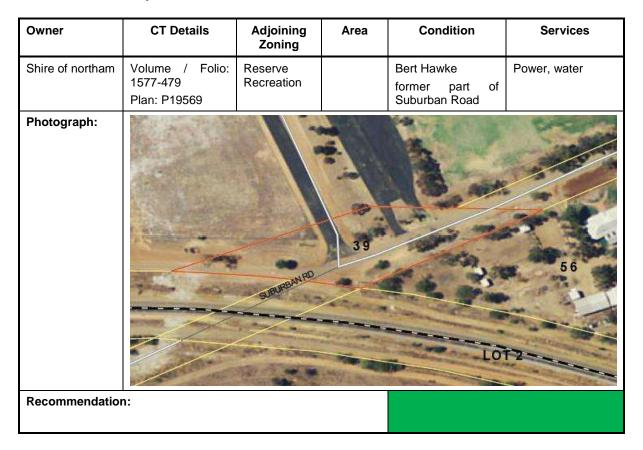
Northam Freehold No.59 (42 Suburban Road) is currently utilised as the Bert Hawke recreation reserve. The reserve is located approximately 2 kilometres from the Northam town centre. There are irrigated grass field on the sites eastern end, along with a car park and some club buildings. In the middle of the site are a dam and some scattered shade trees exist along the eastern and northern edges of the reserve. The majority of the site is cleared, unutilised land that is wedged between the Avon River to the north and the rail line to the south, with the site being 1.3 kilometres long and 300 metres wide. As a recreation reserve it is desirable that the Shire of Northam retain the site. The eastern end, however, is un-utilised, thus there is potential value in development or sale of that portion of the property

### 4.137.3 Recommendation



# 4.138 Northam Freehold #63 - 39 Suburban Road, Northam

## 4.138.1 **Summary**



#### 4.138.2 Comment

Northam Freehold No.60 (39 Suburban Road) is currently utilised as the Bert Hawke recreation reserve. The reserve is located approximately 2 kilometres from the Northam town centre. There are irrigated grass field on the sites eastern end, along with a car park and some club buildings. In the middle of the site are a dam and some scattered shade trees exist along the eastern and northern edges of the reserve. The majority of the site is cleared, unutilised land that is wedged between the Avon River to the north and the rail line to the south, with the site being 1.3 kilometres long and 300 metres wide.

#### 4.138.3 Recommendation



# 4.139 Northam Freehold #64 – I Suburban Road, Northam Al3091

## 4.139.1 Summary



### 4.139.2 Comment

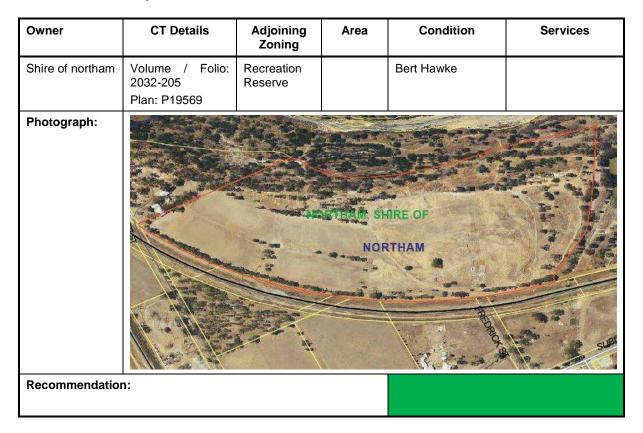
Northam Freehold No.61 (I Suburban Road) is currently utilised as the Bert Hawke recreation reserve. The reserve is located approximately 2 kilometres from the Northam town centre. There are irrigated grass field on the sites eastern end, along with a car park and some club buildings. In the middle of the site are a dam and some scattered shade trees exist along the eastern and northern edges of the reserve. The majority of the site is cleared, unutilised land that is wedged between the Avon River to the north and the rail line to the south, with the site being 1.3 kilometres long and 300 metres wide. Amalgamate with adjoining freehold lot.

### 4.139.3 Recommendation



# 4.140 Northam Freehold #65 – 50 Fredrick Street, Northam A13091

## 4.140.1 **Summary**



### 4.140.2 Comment

Northam Freehold No.62 (50 Fredrick Street) is currently utilised as part of the Bert Hawke Recreation reserve. The reserve is located approximately 2 kilometres from the Northam town centre. There are irrigated grass field on the sites eastern end, along with a car park and some club buildings. In the middle of the site are a dam and some scattered shade trees exist along the eastern and northern edges of the reserve. The majority of the site is cleared, unutilised land that is wedged between the Avon River to the north and the rail line to the south, with the site being 1.3 kilometres long and 300 metres wide.

#### 4.140.3 Recommendation



# 4.141 Northam Freehold #66 - 5 Suburban Road, Northam

## **4.141.1 Summary**

Owner	CT Details	Adjoining Zoning	Area	Condition	Services
Shire of northam	Volume / Folio: 2032-206 Plan: P19569	Recreation Reserve		Bert Hawke	
Photograph:		NO	RTHAM, SH	IR & Obs.	SIRING MEDICAL STATE OF THE STA
Recommendation	n:				

#### 4.141.2 Comment

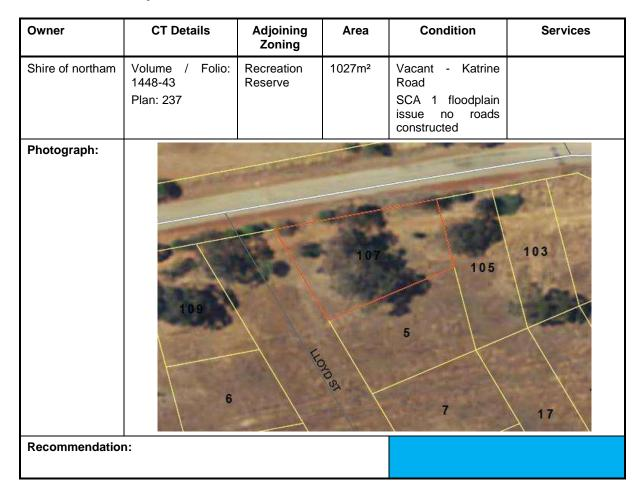
Northam Freehold No.63 (5 Suburban Road) is currently utilised as part of the Bert Hawke Recreation reserve. Northam Freehold No.49 (39 Suburban Road) is currently utilised as the Bert Hawke recreation reserve. The reserve is located approximately 2 kilometres from the Northam town centre. There are irrigated grass field on the sites eastern end, along with a car park and some club buildings. In the middle of the site are a dam and some scattered shade trees exist along the eastern and northern edges of the reserve. The majority of the site is cleared, unutilised land that is wedged between the Avon River to the north and the rail line to the south, with the site being 1.3 kilometres long and 300 metres wide.

### 4.141.3 Recommendation



# 4.142 Northam Freehold #67 - 107 Katrine Road, Northam A14100

## 4.142.1 Summary



#### 4.142.2 Comment

Northam Freehold No.64 (107 Katrine Road) is currently unutilised land on Katrine Road. There is an SCA I floodplain issue which creates difficulties in development of the site. The property is one of a series of parcels of land in this area owned by the Shire that has floodplain issues. The site is located approximately 2 kilometres north of the Northam town centre and about 150 metres north eats of a bend in the Avon River. The site is mostly cleared with some scattered trees on the site(s). The site is bound by Katrine Road to the north and east of the site and the Avon River to the west. The SCA I floodplain issue is a problem that constrains development of the site. It is suggested this could be converted to reserve, provided that RDL can convert the relevant area of reserve to freehold for the Shire.

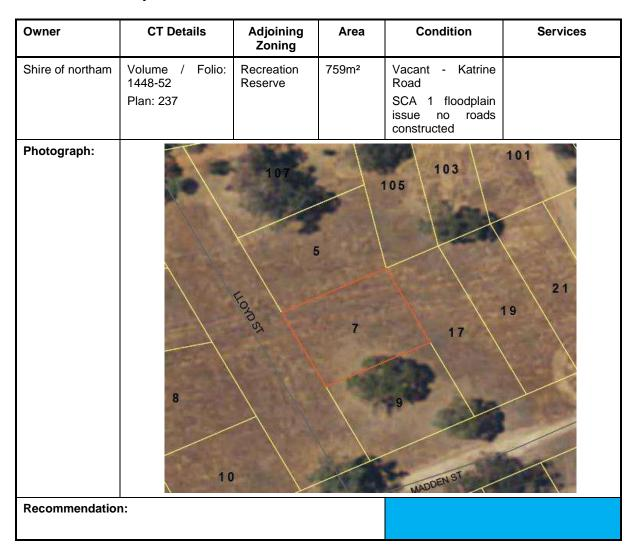
#### 4.142.3 Recommendation

It is recommended to convert to the land to foreshore reserve.



## 4.143 Northam Freehold #68 – 7 Lloyd Street, Northam A14106

## 4.143.1 Summary



### 4.143.2 Comment

Northam Freehold No.65 (7 Lloyd Street) is currently unutilised land on Katrine Road. There is an SCA I floodplain issue which creates difficulties in development of the site. The property is one of a series of parcels of land in this area owned by the Shire that has floodplain issues. The site is located approximately 2 kilometres north of the Northam town centre and about 150 metres north eats of a bend in the Avon River. The site is mostly cleared with some scattered trees on the site(s). The site is bound by Katrine Road to the north and east of the site and the Avon River to the west. The SCA I floodplain issue is a problem that constrains development of the site.

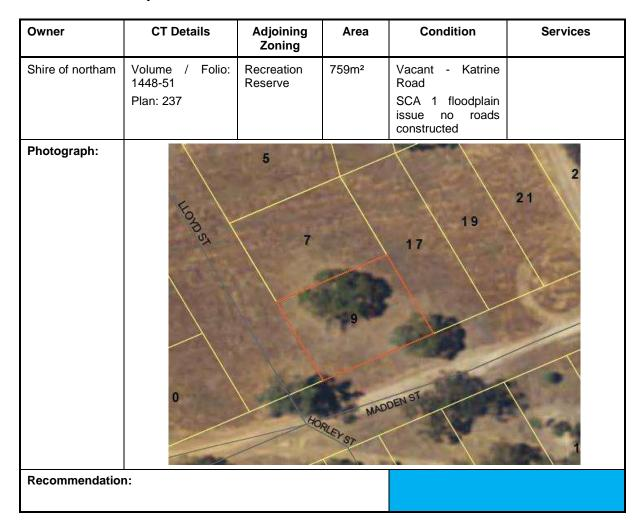
### 4.143.3 Recommendation

It is recommended to convert to the land to foreshore reserve.



## 4.144 Northam Freehold #69 – 9 Lloyd Street, Northam A14105

## 4.144.1 Summary



#### 4.144.2 Comment

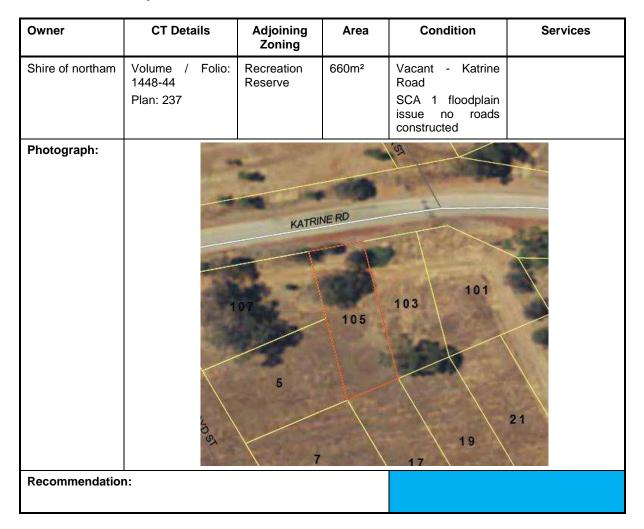
Northam Freehold No.66 (9 Lloyd Street) is currently unutilised land on Katrine Road. There is an SCA I floodplain issue which creates difficulties in development of the site. The property is one of a series of parcels of land in this area owned by the Shire that has floodplain issues. The site is located approximately 2 kilometres north of the Northam town centre and about 150 metres north eats of a bend in the Avon River. The site is mostly cleared with some scattered trees on the site(s). The site is bound by Katrine Road to the north and east of the site and the Avon River to the west. The SCA I floodplain issue is a problem that constrains development of the site.

#### 4.144.3 Recommendation



## 4.145 Northam Freehold #70 – 105 Katrine Road, Northam

## 4.145.1 Summary



#### 4.145.2 Comment

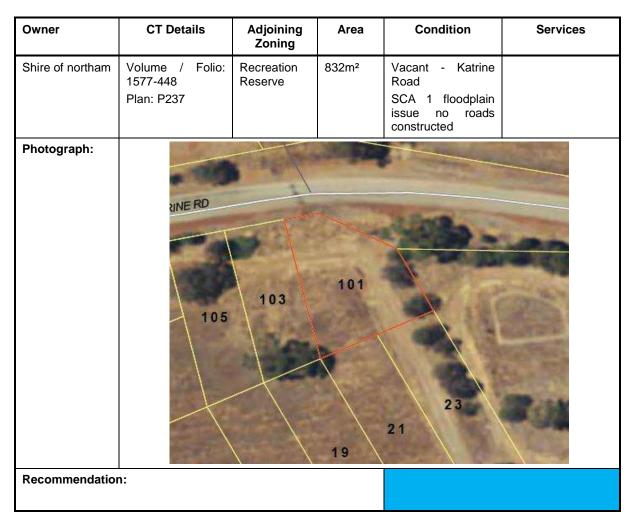
Northam Freehold No.67 (105 Katrine Road) is currently unutilised land on Katrine Road. There is an SCA I floodplain issue which creates difficulties in development of the site. The property is one of a series of parcels of land in this area owned by the Shire that has floodplain issues. The site is located approximately 2 kilometres north of the Northam town centre and about 150 metres north eats of a bend in the Avon River. The site is mostly cleared with some scattered trees on the site(s). The site is bound by Katrine Road to the north and east of the site and the Avon River to the west. The SCA I floodplain issue is a problem that constrains development of the site.

### 4.145.3 Recommendation



## 4.146 Northam Freehold #71 - 101 Katrine Road, Northam A14102

## 4.146.1 **Summary**



#### 4.146.2 Comment

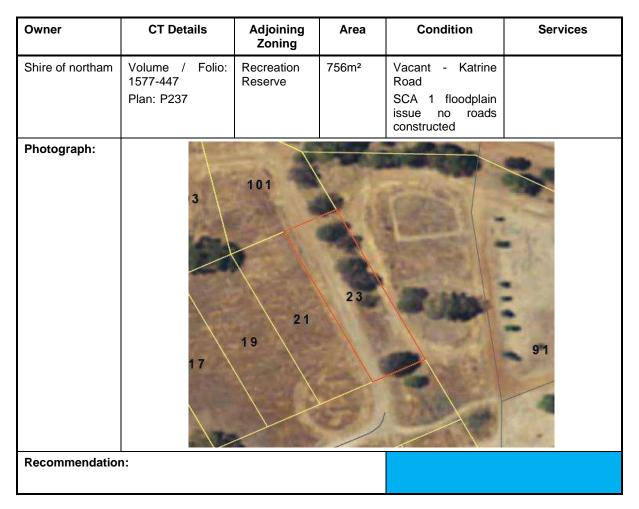
Northam Freehold No.68 (101 Katrine Road) is currently unutilised land on Katrine Road. There is an SCA I floodplain issue which creates difficulties in development of the site. The property is one of a series of parcels of land in this area owned by the Shire that has floodplain issues. The site is located approximately 2 kilometres north of the Northam town centre and about 150 metres north eats of a bend in the Avon River. The site is mostly cleared with some scattered trees on the site(s). The site is bound by Katrine Road to the north and east of the site and the Avon River to the west. The SCA I floodplain issue is a problem that constrains development of the site.

#### 4.146.3 Recommendation



## 4.147 Northam Freehold #72 - 23 Madden Street, Northam A14104

## 4.147.1 **Summary**



## 4.147.2 Comment

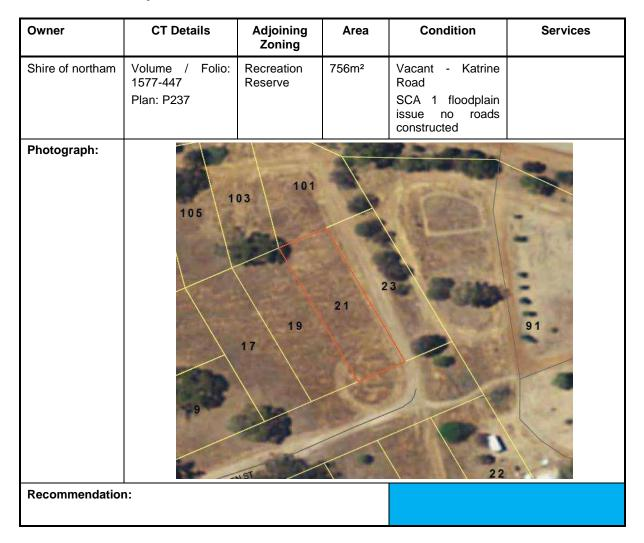
Northam Freehold No.69 (21 Madden Street) is currently unutilised land on Katrine Road. There is an SCA I floodplain issue which creates difficulties in development of the site. The property is one of a series of parcels of land in this area owned by the Shire that has floodplain issues. The site is located approximately 2 kilometres north of the Northam town centre and about 150 metres north eats of a bend in the Avon River. The site is mostly cleared with some scattered trees on the site(s). The site is bound by Katrine Road to the north and east of the site and the Avon River to the west. The SCA I floodplain issue is a problem that constrains development of the site.

#### 4.147.3 Recommendation



## 4.148 Northam Freehold #73 - 21 Madden Street, Northam A14103

## 4.148.1 Summary



#### 4.148.2 Comment


Northam Freehold No.70 (23 Madden Street) is currently unutilised land on Katrine Road. There is an SCA I floodplain issue which creates difficulties in development of the site. The property is one of a series of parcels of land in this area owned by the Shire that has floodplain issues. The site is located approximately 2 kilometres north of the Northam town centre and about 150 metres north eats of a bend in the Avon River. The site is mostly cleared with some scattered trees on the site(s). The site is bound by Katrine Road to the north and east of the site and the Avon River to the west. The SCA I floodplain issue is a problem that constrains development of the site.

#### 4.148.3 Recommendation



## 4.149 Northam Freehold #74 - 21 Mortlock Place, Northam A13356

## 4.149.1 Summary



## 4.149.2 Comment

Northam Freehold No.71 (21 Mortlock Place) is currently unutilised land on Katrine Road. There is an SCA I floodplain issue which creates difficulties in development of the site. The property is one of a series of parcels of land in this area owned by the Shire that has floodplain issues. The site is located approximately 2 kilometres north of the Northam town centre and about 150 metres north eats of a bend in the Avon River. The site is mostly cleared with some scattered trees on the site(s). The site is bound by Katrine Road to the north and east of the site and the Avon River to the west. The SCA I floodplain issue is a problem that constrains development of the site. The entire site is in the floodplain. The floodway boundary passes half way through the property, parallel to the Mortlock River, leaving approximately 800m2 for building construction.

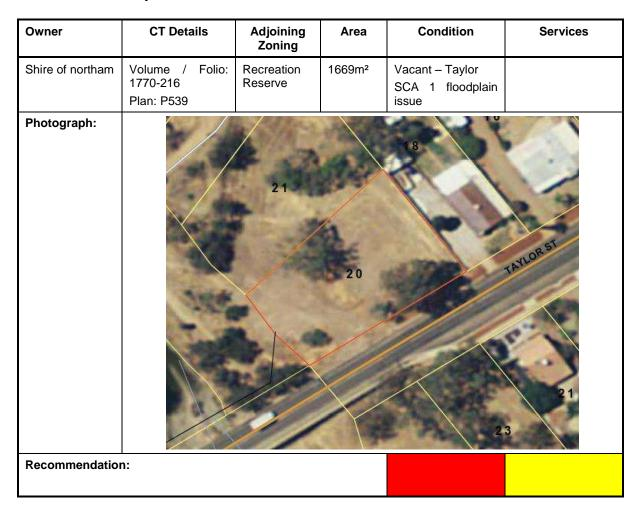
### 4.149.3 Recommendation

It is recommended to subdivide flooding portion of site and convert flooding section to reserve and sell remaining portion.



## 4.150 Northam Freehold #75 – 20 Taylor Street, Northam A13355

## 4.150.1 Summary



#### 4.150.2 Comment

Northam Freehold No.72 (20 Taylor Street) is located approximately 2 kilometres north of the town centre. The lot is currently unutilised land on Taylor Street. There is an SCA I floodplain issue which is why the then Town of Northam acquired the lots in 1994. The topography is basically level except for the areas bordering he river frontage. The vegetation is composed of native grasses and some shade trees. The SCA I floodplain issue is a problem that constrains development of the site. The entire site is in the floodplain. The floodway boundary passes half way through the property, parallel to the Mortlock River, leaving approximately 800m2 for building construction.

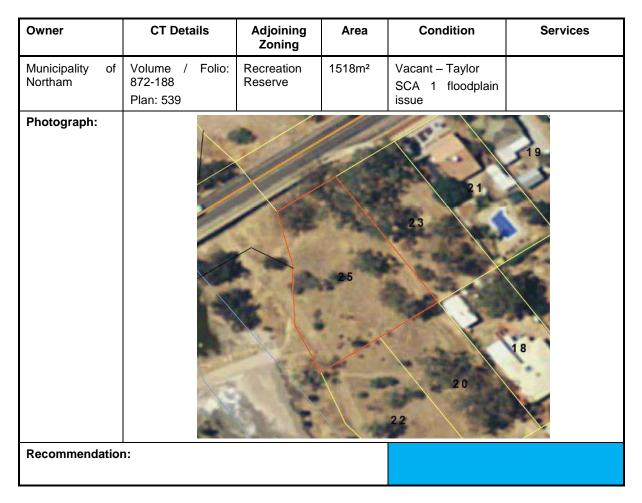
#### 4.150.3 Recommendation

It is recommended to subdivide flooding portion of site and convert flooding section to reserve and sell remaining portion.



## 4.151 Northam Freehold #76 – 25 Taylor Street, Northam A10808

## 4.151.1 Summary



### 4.151.2 Comment

Northam Freehold No.73 (25 Taylor Street) is located approximately 2 kilometres north of the town centre. The lot is currently unutilised land on Taylor Street. There is an SCA I floodplain issue on the site, this is due to its location on the eastern bank of the Mortlock River. The topography is basically level except for the areas bordering he river frontage. The vegetation is composed of native grasses and some shade trees. Lot is completely within the designated floodway. The SCA I floodplain issue is a problem that constrains development of the site.

#### 4.151.3 Recommendation



## 4.152 Northam Freehold #77 – Fermoy Avenue, Northam A10988

## 4.152.1 Summary

Owner	CT Details	Adjoining Zoning	Area	Condition	Services
Municipality of Northam	Volume / Folio: 931-81 Plan: 3302	Residential R15	121m²	Laneway off Fermoy Closure	
Photograph:		NIO READING AND	19	HIRE OF	
Recommendation	n:				

#### 4.152.2 Comment

Northam Freehold No.74 (Fermoy Avenue) is currently utilised as a laneway off Fermoy Avenue. It is in poor condition and opportunity constrained by its private ownership. It is located in close proximity to the Town Centre and Primary School. The laneway has many properties backing onto it, and these property owners were consulted for their opinion on what to do with the laneway during the recent, and ongoing, laneway review. Drainage infrastructure located within the subject land.

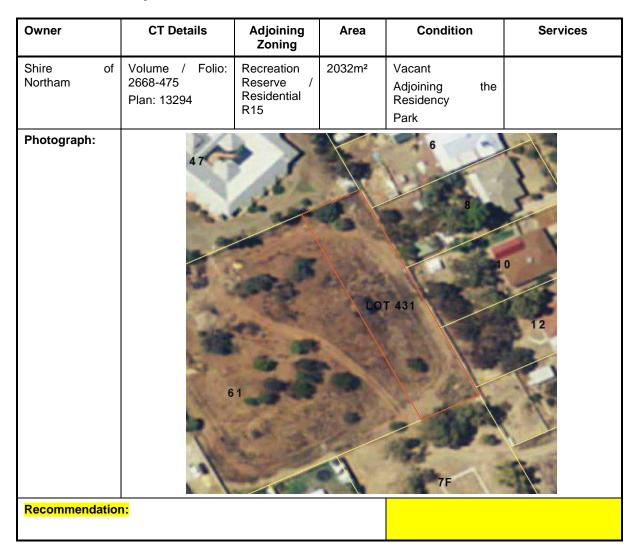
### 4.152.3 Recommendation

It is recommended to convert to Drainage Reserve.



# 4.153 Northam Freehold #78 - Lot 431 Burgoyne Street, Northam A12862

## 4.153.1 Summary



#### 4.153.2 Comment

Northam Freehold No.77 (Lot 431 Burgoyne Street) is currently vacant land. The property is located 2 kilometres from the town centre in a residential area with houses of average to good quality. The undeveloped site has the potential to be sold or developed, although it is land-locked, unless sold with Lot 399 (Friend Park marked 7F above), which is also owned by the Shire, or sold to an adjoining landowner such as Lot I or the Residency.

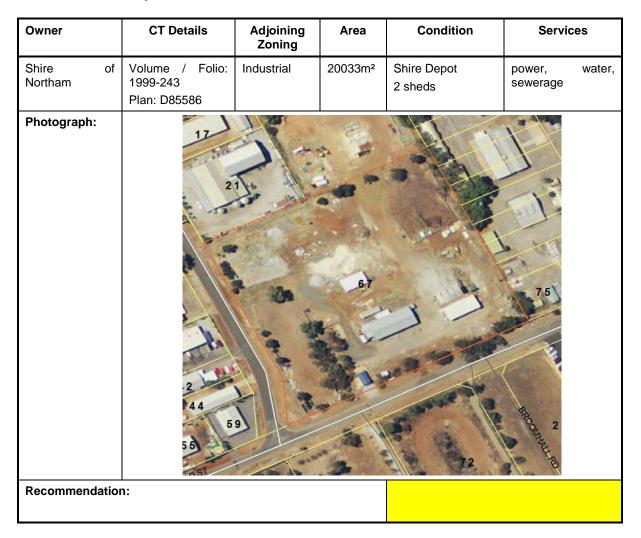
### 4.153.3 Recommendation

It is recommended to sell the undeveloped lot to an adjoining landowner.



## 4.154 Northam Freehold #79 – 67 Byfield Street, Northam

## 4.154.1 Summary



### 4.154.2 Comment

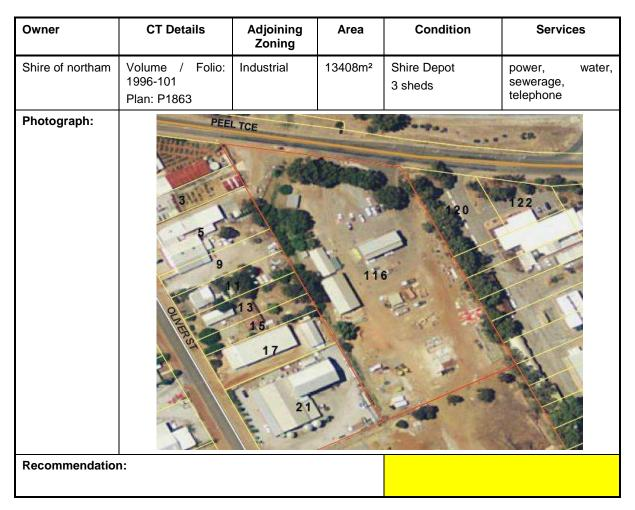
Northam Freehold No.78 (67 Byfield Street) is currently utilised as the Shire of Northam's work depot. It is located approximately 1.5 kilometres east of the Northam town centre. Council has removed the underground fuel storage tanks and an Environmental Consultant investigated and oversaw the remediation of contamination. The site has now been cleared for industrial or commercial use (ref DEC12112). This lot opens up onto Byfield Street, but to the north, and connected to this lot, is another parcel of land utilised as Northam's works depot that opens onto Peel Terrace. This particular lot contains two large sheds as well as a smaller shed, and contains some scattered trees along Oliver Street and Byfield Street as well as in the northern portion of the lot. Potential exists for Council to subdivide Oliver Street frontage into smaller lots to allow development of service commercial lots and sell the remaining portion to a larger industrial developments. Sale of the property would help fund a new depot development on an alternative Shire site, such as Yilgarn Avenue.

## 4.154.3 Recommendation: It is recommended to dispose of the property.



## 4.155 Northam Freehold #80 - 116 Peel Terrace, Northam A13092

## 4.155.1 **Summary**



#### 4.155.2 Comment

Northam Freehold No.79 (116 Peel Terrace) is currently utilised as the Shire of Northam's work depot. It is located approximately 1.5 kilometres east of the Northam town centre. This lot opens up onto Peel Terrace, but to the south, and connected to this lot, is another parcel of land utilised as Northam's works depot that opens onto Byfield Street. This particular lot contains three sheds, and is bordered by shade trees to the north, which is Peel Terrace, as well as to the east and west. The lot was classified as potentially contaminated, but following remediation, has now been cleared for commercial and industrial purposes (ref DEC12112). The site slopes slightly up towards the south. Council is proposing to construct a new Depot on Old Quarry Road and subsequently this lot could be made available for other commercial uses. The proposed sale of this land will be used to offset the costs of constructing the new Depot.

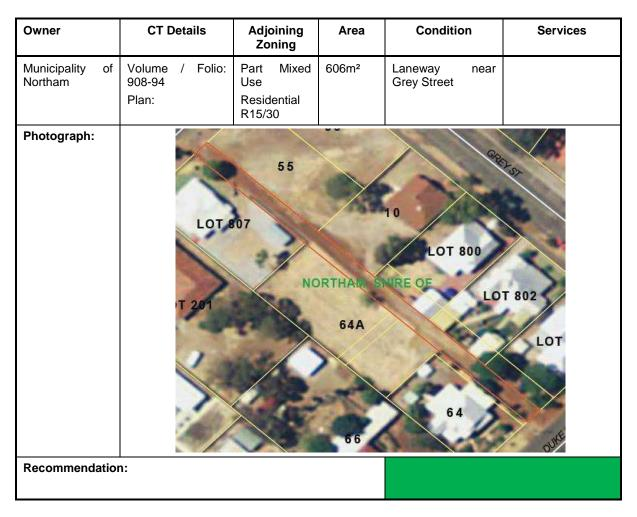
#### 4.155.3 Recommendation

Detailed Assessment on future of depot location required prior to final decision to retain or dispose.



## 4.156 Northam Freehold #81 – 64 Duke Street, Northam A13878

## 4.156.1 Summary



## 4.156.2 Comment

Northam Freehold No.80 (64 Duke Street) is currently utilised as a laneway near to Grey Street (known as Laneway No.6 in Laneway Review document). The laneway is located across the street from the Northam Boulevard in the town centre. It has recently been sealed and drainage improved along its length. A number of properties back onto the laneway and one requires it for access. The site slopes slightly up towards the south east side and there is a shading tree at the south eastern end.

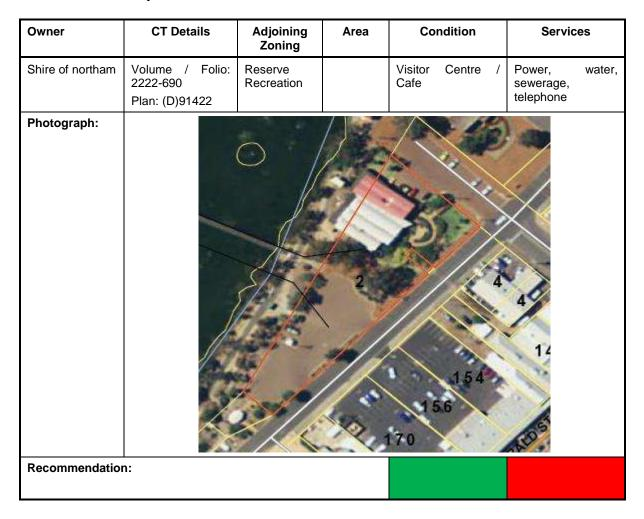
#### 4.156.3 Recommendation

It is recommended the Shire of Northam retain the laneway as it has recently been upgraded and is centrally located within the town site, as per recommendation of Laneway Review.



## 4.157 Northam Freehold #82 – 2 Grey Street, Northam A14320

## 4.157.1 Summary



#### 4.157.2 Comment

Northam Freehold No.81 (2 Grey Street) is currently utilised as the Northam Visitor Centre. The site is located in the town centre, on the floodplain. The building is on a raised platform due to this. The site contains a well maintained garden as well as car parking facilities for visitors to the centre. The building is adjacent to the Avon River, and the suspension bridge and water feature close to it. It is also located to the south of Bernard Park, the town's focal passive recreation reserve.

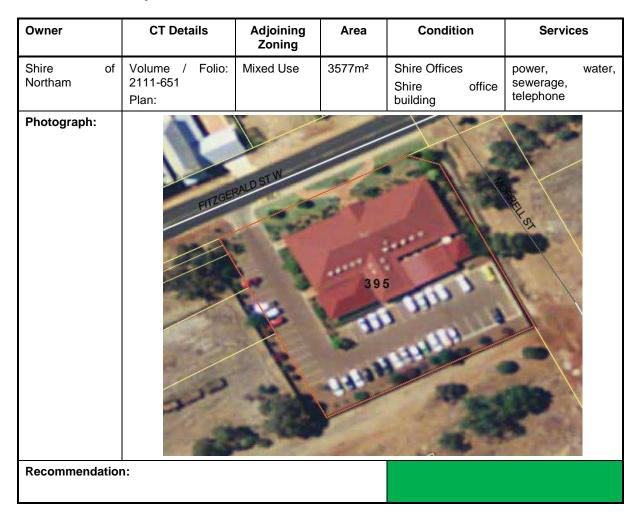
#### 4.157.3 Recommendation

It is recommended the Shire of Northam retain and develop the property as it is the location of the Northam Visitor's Centre.



## 4.158 Northam Freehold #83 – 395 Fitzgerald Street, Northam A14194

## 4.158.1 Summary



#### 4.158.2 Comment

Northam Freehold No.82 (395 Fitzgerald Street) is currently utilised as the Shire of Northam's council offices. The Shire Offices are located in the West End of Northam, approximately I kilometre south west of the town centre. The office site is located on Fitzgerald Street, and to the north east is the unconstructed Morrell Street. The area is comprised of run down and vacant structures and land. The site slopes slightly to the south east and contains the council building, a car park and some landscaped gardens.

#### 4.158.3 Recommendation

It is recommended the Shire retain the property as it is the current location of the Shire's Offices.



# 4.159 Northam Freehold #84 – 3 Dr Dunlop Drive, Northam A11237

## 4.159.1 Summary

Owner	CT Details	Adjoining Zoning	Area	Condition	Services
Municipality of Northam	Volume / Folio: 1012-841 Plan: 670	Residential R15	119m²	Heritage Monument Grave Site – Chidlow, Jones and Morrell	power, water, sewerage, telephone
Photograph:	6		12 RTHAM S  ORDU	5 3	
Recommendatio	n:				

#### 4.159.2 Comment

Northam Freehold No.83 (3 Dr Dunlop Drive) is currently utilised as a heritage listed monument. The property is located approximately 2 kilometres north east of the Northam town centre. The site is a historic grave site, which is located in an area of new residential development. The site contains no vegetation and only dry grass, with a small white monument that is the grave site.

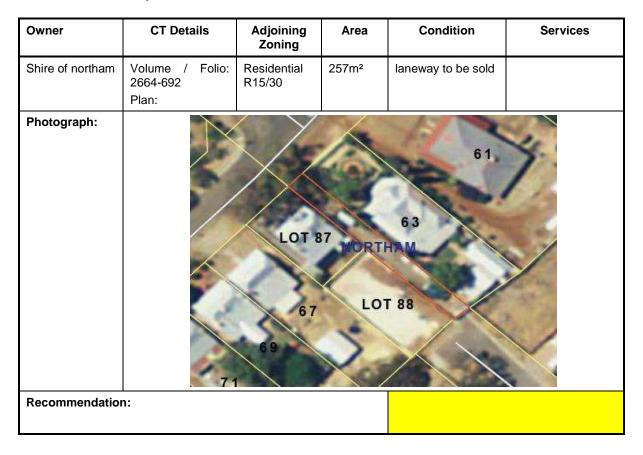
#### 4.159.3 Recommendation

At only 119m², and containing a historic gravesite, it is recommended for the Shire to retain the site.



# 4.160 Northam Freehold #85 - Lot 123 Chidlow Street East / Dutton Street, Northam A10336

## 4.160.1 Summary



#### 4.160.2 Comment

Northam Freehold No.84 (Dutton - Chidlow) is a laneway to be sold. Lot 123 has previously been leased to the adjoining landowners and is in the process of sale to them.

#### 4.160.3 Recommendation

It is recommended to sell the landholding.



## 4.161 Northam Freehold #86 - Part of Burlong Park, Northam

## **4.161.1 Summary**

Owner	CT Details	Adjoining Zoning	Area	Condition	Services
Municipality of Northam	Volume / Folio: 631-44 Plan:	Ag Regional	8747m²	Part of Burlong Park	
Photograph:					Z ORAS
Recommendation	1:				

#### 4.161.2 Comment

Northam Freehold No.85 (Part of Burlong Park) is currently unutilised as vacant land. The property is located approximately 4 kilometres south west of the Northam town centre, on the edge of Burlong Pool. The site is cleared of most of its vegetation, there are still a few shade trees remaining. The lot slopes slightly down towards the River on its western boundary, and to the east of the lot is a large hill. It is used for recreation and promotion of the history of Burlong Pool. There may be an opportunity to transfer the land to the Department of Water, otherwise the Shire could retain it for recreation.

### 4.161.3 Recommendation

It is recommended the Shire retains the site.



## 4.162 Northam Freehold #87 - Duke Street, Northam

## 4.162.1 Summary

Owner	CT Details	Adjoining Zoning	Area	Condition	Services
Municipality of Northam	Volume / Folio: 1061-204 Plan:	Reserve public Utility	341m²	Drainage Line	
Photograph:		149	143 43	1.37 1.41 SHIPNE OF	135
Recommendation	n:				

#### 4.162.2 Comment

Northam Freehold No.86 (Duke Street) is currently utilised as a drainage line. The lot is located approximately I kilometre south west of the Northam town centre. The site is located across the street from the former Victoria Oval. The drain drains towards the Avon River. The site is currently utilised as a drainage reserve within the Northam town site so should be retained.

## 4.162.3 Recommendation

It is recommended that the Shire of Northam retains the site for drainage.



## 4.163 Northam Freehold #88 - Grey Street, Northam

## 4.163.1 Summary

Owner	CT Details	Adjoining Zoning	Area	Condition	Services
Shire of northam	Volume / Folio: 1564-597 Plan:	Recreation Reserve	50m²	Street - Minson Ave near Friends Garage	
Photograph:		2	OPTHAT.	HIFT	4:
Recommendation	1:				

#### 4.163.2 Comment

Northam Freehold No.87 (Grey Street) juts out between the Minson Avenue Road Reserve and the Visitor Centre land parcel. The site is landscaped as is the rest of the space in front of the Visitor Centre, thus is incorporated into that parcel of land. The surrounding parcel of land (VC) also belongs to the Shire of Northam.

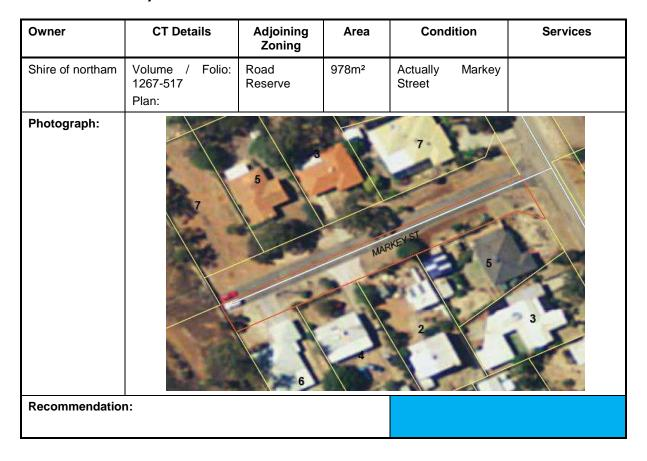
#### 4.163.3 Recommendation

It is recommended to amalgamate with surrounding Shire of Northam parcel.



## 4.164 Northam Freehold #89 - Lot 66 Markey Street, Northam A11948

#### 4.164.1 **Summary**



### 4.164.2 Comment

Northam Freehold No.88 (Lot 66 Markey Street) is actually Markey Street. The property is located approximately 2 kilometres from the Northam town centre. The surrounding residential properties are modest to good quality brick houses. Currently contains Markey Street. The lot is used as Markey Street reserve to allow access to private houses along the road reserve as well as to allow for future potential residential development.

#### 4.164.3 Recommendation

It is recommended to convert to reserve and amalgamate the land to the Markey Street Road Reserve.



## 4.165 Northam Freehold #90 - Lot 33 Chidlow Street, Northam

## 4.165.1 Summary

Owner	CT Details	Adjoining Zoning	Area	Condition	Services
Shire of northam	Volume / Folio: 268-210 Plan:	Road Reserve (Public Purpose – Drainage)	365m²	Drainage Line Chidlow-Duke	King Creek Drain line
Photograph:	49	143	141	NOP YAM SHIR	138
Recommendation	n:				

#### 4.165.2 Comment

Northam Freehold No.89 (Chidlow Street) is currently utilised as a drainage line between Chidlow and Duke Streets, in the block bound by Gairdner and Charles Streets. The Council has resolved to utilise this parcel of land as an overflow drainage network as part of the King Creek Realignment Project. This will mean the eventual filling in the current open drain and shaping a footpath over this parcel of land for pedestrian access and overflow drainage system.

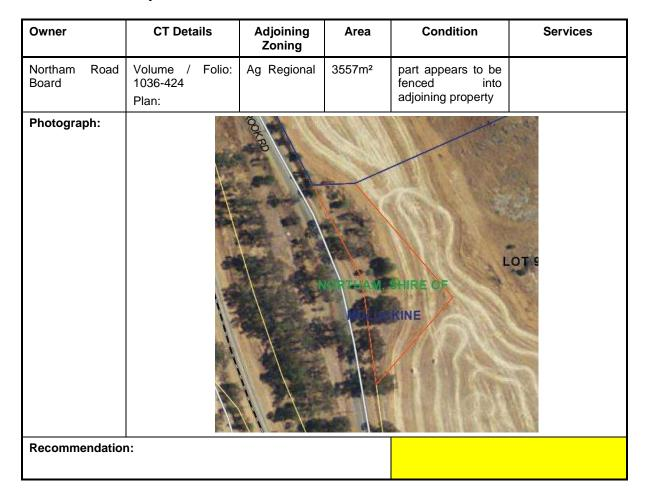
#### 4.165.3 Recommendation

The site is currently utilised as drainage reserve for the Northam town site and as such it is recommended for the Shire of Northam to retain the property.



## 4.166 Northam Freehold #91 - Spencers Brook Road, Northam

## 4.166.1 Summary



#### 4.166.2 Comment

Northam Freehold No.90 (Spencers Brook Road) is located approximately 4 kilometres south west of the Northam town centre. The parcel appears to be fenced into the adjoining property, and utilised by them. The two sites are predominately cleared and used for agricultural purposes. The privately owned property is on a steep hill that rises as you head east. To the west is Spencers Brook Road and the Avon River, and railway line.

### 4.166.3 Recommendation

It is recommended to sell the property to the adjoining owner, and amalgamate with the adjoining property.



## 4.167 Northam Freehold #92 – 170 Mitchell Avenue, Northam A13883

## 4.167.1 Summary

Owner	CT Details	Adjoining Zoning	Area	Condition	Services
Shire of northam	Volume / Folio: 1845-452 Plan: P7172	Reserve Recreation	206388m²	Mt Ommaney	
Photograph:					
Recommendation	n:				

## 4.167.2 Comment

Northam Freehold No.92 (170 Mitchell Avenue) is the location of Mt Ommaney. The site is approximately 2 kilometres west of the Northam town centre. This portion of Mt Ommaney is bisected into two parcels by a road that takes you to the top of the hill. It encompasses up the southern slopes of Mt Ommaney. The land slopes to the north quite substantially as a result. The southern boundary of the lot is Mitchell Avenue, whilst the eastern edge is the rail line. The slope is moderately covered in vegetation. As Mt Ommaney is a landmark of the Northam skyline, as well as a lookout over the town site so should be retained.

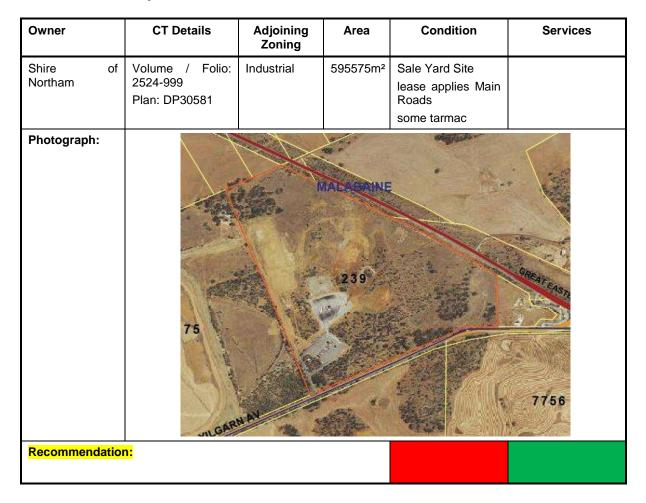
#### 4.167.3 Recommendation

It is recommended for the Shire of Northam to retain the property to prevent development occurring that is detrimental to its amenity.



## 4.168 Northam Freehold #93 - 239 Yilgarn Avenue, Northam A967

## 4.168.1 Summary



### 4.168.2 Comment

Northam Freehold No.93 (239 Yilgarn Avenue) is located on the eastern edges of the Northam town site, approximately 4.5 kilometres from the town centre. The parcel is zoned industrial. The site is bound by the Great Eastern Highway Bypass to the north and east, the Northam Turf Club to the west and Yilgarn Avenue to the south. The site slopes to the east where there is the summit of a hill. The site contains some moderate vegetation in the southern portion, along Yilgarn Avenue, and in the north western corner of the lot. It contains some sealed and unsealed parking facilities in the south western corner, which are being utilised as a truck parking area. The site is bound by the Great Eastern Highway Bypass to the north and east, the Northam Turf Club to the west and Yilgarn Avenue to the south. A deed exists with Main Roads WA signalling access and usage of site as a truck assembly area. The site may be a possible relocation site for the Shire Depot.

#### 4.168.3 Recommendation

It is recommend for development and retention by the Shire of Northam.



# 4.169 Northam Freehold #94 - Lot 21 Northam Cranbrook Road, Northam Allo

## 4.169.1 **Summary**

Owner	CT Details	Adjoining Zoning	Area	Condition	Services
Shire of Northam	Volume / Folio: 804-196 Plan: P1031	Ag Regional	1012m²	Vacant Land	
Photograph:	NORTH	NOP	HAM. SH	PARRAMATTA RD	
Recommendation	n:				

#### 4.169.2 Comment

Northam Freehold No.94 (Lot 21 Northam Cranbrook Road) is currently unutilised vacant land. It is located in amongst some residential housing in Mulakine, approximately 7 kilometres south east of the Northam town centre. The lot is located on the corner of Northam-York Road and Parramatta Road and is moderately vegetated. The land slopes slightly towards a watercourse a little to the east of the site.

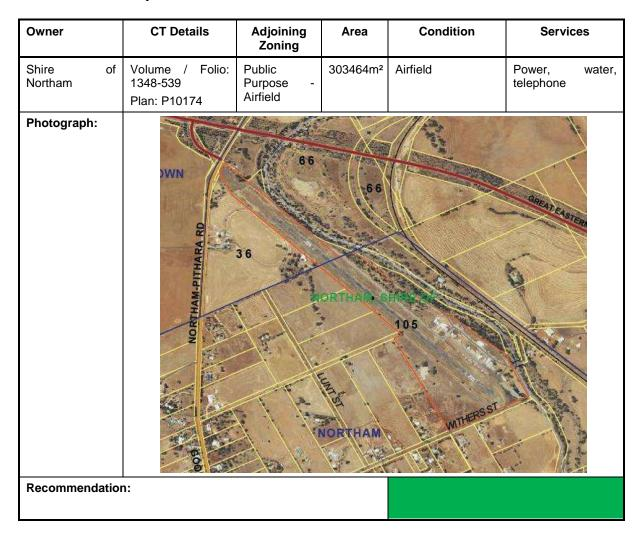
#### 4.169.3 Recommendation

It is recommended to sell as residential.



## 4.170 Northam Freehold #95 - Withers Road, Northam A12838

## 4.170.1 Summary



#### 4.170.2 Comment

Northam Freehold No.95 (Withers Road) is currently utilised as the Northam Airfield. The Airfield is located approximately 3.5 kilometres north east of the town centre. The property is located on the western edge of the Mortlock River. The site contains a 1,250 metre runway, some hangars and sheds and some scrublands near to the river. The lot slopes slightly down to the east, towards the river, hence the runway runs in a north-west to south-east direction.

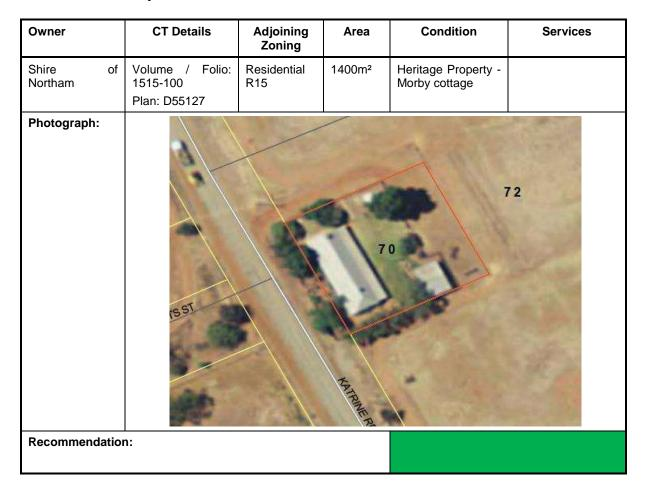
#### 4.170.3 Recommendation

It is recommended that the Shire of Northam retain ownership as the site contains the Northam Airfield.



## 4.171 Northam Freehold #96 – 70 Katrine Road, Northam A13075

## 4.171.1 **Summary**



#### 4.171.2 Comment

Northam Freehold No.96 (70 Katrine Road) is a heritage property, Morby Cottage. It is a heritage listed property that is located 2 kilometres north of the Northam town centre on Katrine Road, and one of the oldest houses in the State. The site is in the middle of some undeveloped, cleared land, with some rural residential development a bit further south. The property is fenced, on land sloping to the east-north-east. There is some shade tree cover around the heritage building.

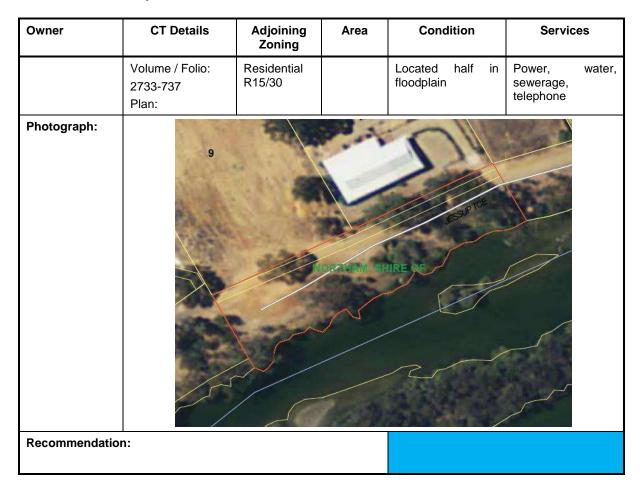
#### 4.171.3 Recommendation

As the property is heritage listed, it is recommended for the Shire of Northam to retain the property.



## 4.172 Northam Freehold #97 - Near Jessup Terrace, Northam

## 4.172.1 **Summary**



#### 4.172.2 Comment

Northam Freehold No.97 (Near Jessup Terrace) is located near to Jessup Terrace, near the Gairdner Street Bridge. The lot is located on the banks of the Avon River and is partially vegetated. It appears that part of the eastern portion is used as Jessup Terrace to access 7 Jessup Terrace (A11702), which is otherwise landlocked. The site slopes to the south, towards the Avon River. The narrow strips of land along the river from Jessup Terrace extends to the Northam Swimming Pool site.

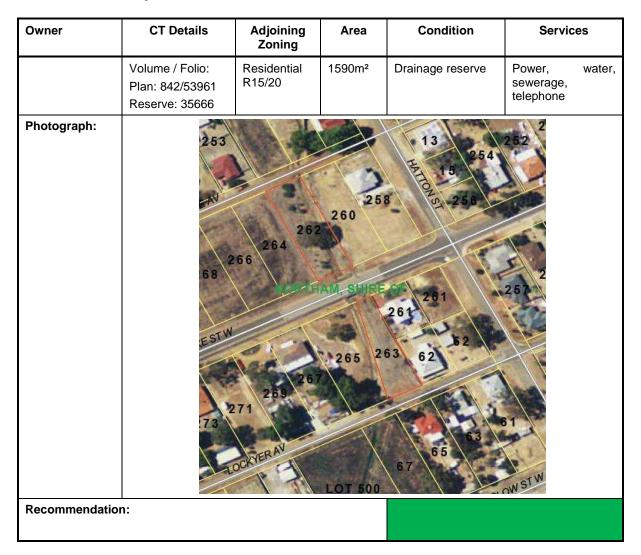
#### 4.172.3 Recommendation

It is recommended to convert freehold landholding to Jessup Terrace road reserve.



# 4.173 Northam Freehold #98 - 265 Duke Street, Northam A10693, A10692, A10709

## 4.173.1 Summary



#### 4.173.2 Comment

Northam Freehold No.98 (265 Duke Street) is utilised as a drainage reserve. The property fronts onto Wellington Street and is in a block bound by Hatton, Lockyer, Duke and Dick Streets. The property is quite level and slopes very slightly downwards to the north.

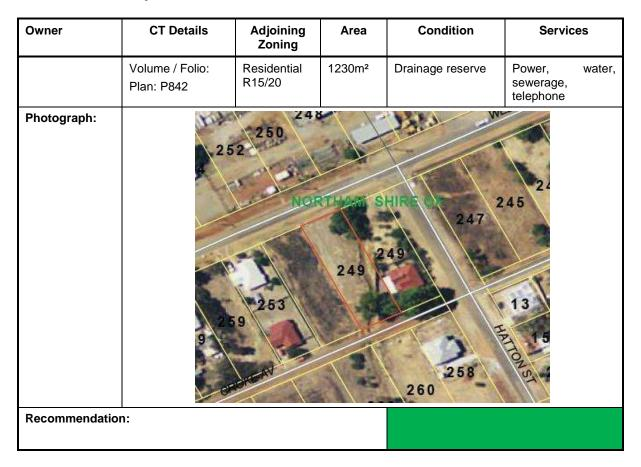
#### 4.173.3 Recommendation

As the property is a drainage reserve, it is recommended the Shire of Northam retains the site.



## 4.174 Northam Freehold #99 – 249 Wellington Street, Northam A14532

## 4.174.1 Summary



#### 4.174.2 Comment

Northam Freehold No.99 (249 Wellington Street) is utilised as a drainage reserve. The property fronts onto Wellington Street and is in a block bound by Hatton, Wellington, Duke and Dick Streets. The property is quite level and slopes very slightly downwards to the north. The property contains a few trees.

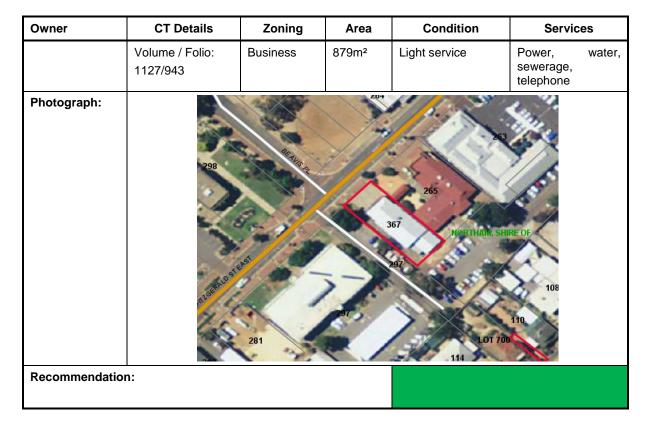
#### 4.174.3 Recommendation

As the property is a drainage reserve, it is recommended the Shire of Northam retains the site.



## 4.175 Northam Freehold #100 – 269 Fitzgerald Street, Northam A11139

## 4.175.1 Summary



#### 4.175.2 Comment

Northam Freehold No.100 (269 Fitzgerald Street) is the former St John's Ambulance Hall. The property fronts onto Fitzgerald Street where it joins Beavis Place. The property is quite level and adjoins the Northam Memorial Hall. The former St John's Ambulance Hall is considered to be in a fairly poor condition, and accordingly the recommendation is to demolish the building and retain the site for possible future commercial development.

#### 4.175.3 Recommendation

It is recommended the Shire demolishes the existing building, and the Shire of Northam retains the site.



# 4.176 Northam Reserve #I - Lot 449, 450, 470, 469, 471, 000 Great Eastern Highway, Northam A13869

## 4.176.1 Summary

Owner	CT Details	Adjoining Zoning	Area	Condition	Services
Shire of Northam	Volume / Folio: Plan: Reserve: 420 Vesting: L216115	Rural Residential	26078m², 15070m², 610608m², 18422m², 769973m², 288414m²	Commonage & Dog Pound Dog pound buildings and secured impound fencing, Bushland	Power, water, telephone
Photograph:		DNG	M. SEIA	18	130
Recommendation	n:				

#### 4.176.2 Comment

Northam Reserve No.1 (Lots 449, 450, 470, 469, 471 & 000 Great Eastern Highway) is located 5 kilometres west of Northam and is bisected by the Great Eastern Highway Bypass as well as a Goldfields Main Water Conduit. The site is currently utilised as the Northam town site's commonage including a number of land uses such as Landfill, Dog Pound, Car Impound Site and potential future Depot Site. The site contains some vegetation in the southern parts of the lots while the northern sections had been previously cleared and used for agricultural purposes. The property is fenced; however, the fence does not follow the property boundary in all places. The topography is undulating with some level areas existing.

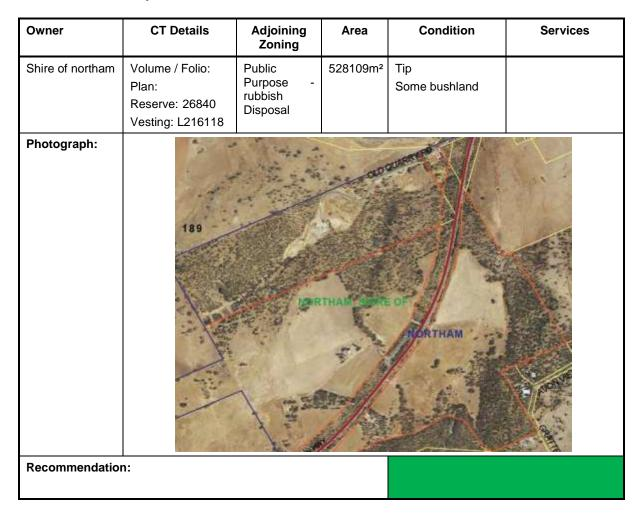
#### 4.176.3 Recommendation

Due to the large number of important utilities based land usages located on the site, it is recommended for the Shire of Northam to retain ownership of the site.



## 4.177 Northam Reserve #2 – Lot 468 Colebatch Road, Northam A13869

## 4.177.1 Summary



#### 4.177.2 Comment

Northam Reserve No.2 (Lot 468 Colebatch Road) is currently utilised as a rubbish disposal site. The property is located 5 kilometres west of Northam and is bisected by the Great Eastern Highway Bypass as well as a Goldfields Main Water Conduit. The site is also contains a number of other land uses such as Dog Pound, Car Impound Site and potential future Depot Site. The site contains some vegetation in the southern parts of the lots while the northern sections had been previously cleared and used for agricultural purposes. The property is fenced; however, the fence does not follow the property boundary in all places. The topography is undulating with some level areas existing.

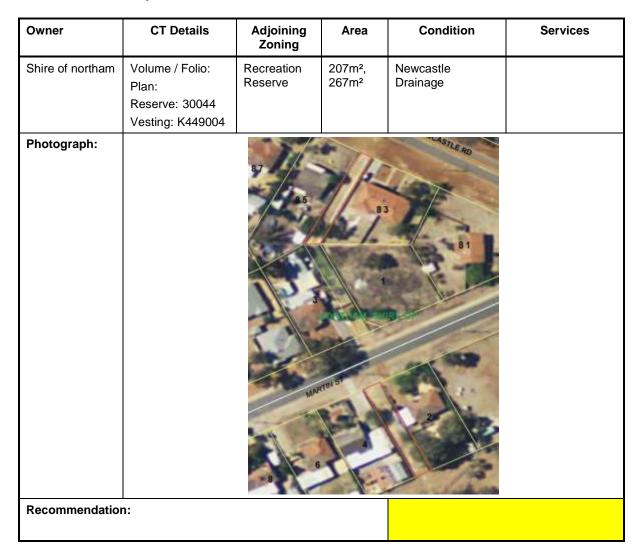
#### 4.177.3 Recommendation

It is recommended the Shire of Northam retains the property, since it contains a landfill site that serves Northam town site and surrounding areas.



# 4.178 Northam Reserve #3 - Lot 500, 502 Martin/Newcastle Street, Northam A12240

## 4.178.1 Summary



#### 4.178.2 Comment

Northam Reserve No.3 (Lot 500, 502 Martin/Newcastle Street) is currently utilised as a laneway and drainage reserve. The site is fairly level and lacking in vegetation. The reserve has had one half of it amalgamated with an adjoining property thus far. The surrounding area is residential, and fairly well fully developed.


## 4.178.3 Recommendation

As some of the property has already been amalgamated with an adjacent property, it is recommended to continue the process, by converting to freehold and selling.



## 4.179 Northam Reserve #4 - Lot 399 Freind Place, Northam A12862

## 4.179.1 Summary



#### 4.179.2 Comment

Northam Reserve No.4 (Lot 399 Freind Place) is currently utilised as Freind Park. The property is located 2 kilometres from the town centre in a residential area with houses of average to good quality. This property consists of two distinct pieces of land, Lot 399 is developed into a children play ground, whilst the adjoining lot, 431 is cleared and unutilised. The sites topography is level with some slight sloping to the east.

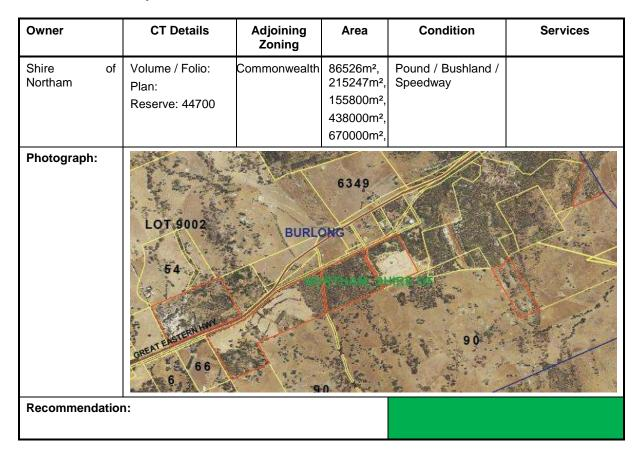
#### 4.179.3 Recommendation

It is recommended for the park's retention by the Shire.



# 4.180 Northam Reserve #5 - Lot 29078, 29079, 29080, 29081 29082 Great Eastern Highway, Northam A2380

## 4.180.1 **Summary**



### 4.180.2 Comment

Northam Reserve No.5 (Lots 29078, 29079, 29080, 29081, 29082 Great Eastern Highway) is currently utilised as the Northam Speedway and former Shire of Northam Pound facility, unutilised land and some is also leased to a farmer. The land parcels are zoned Agriculture local. The lot is located approximately 6 in five separate land parcels. A portion of the site is covered in bushland, but there are some cleared sections and tracks running through the bush.

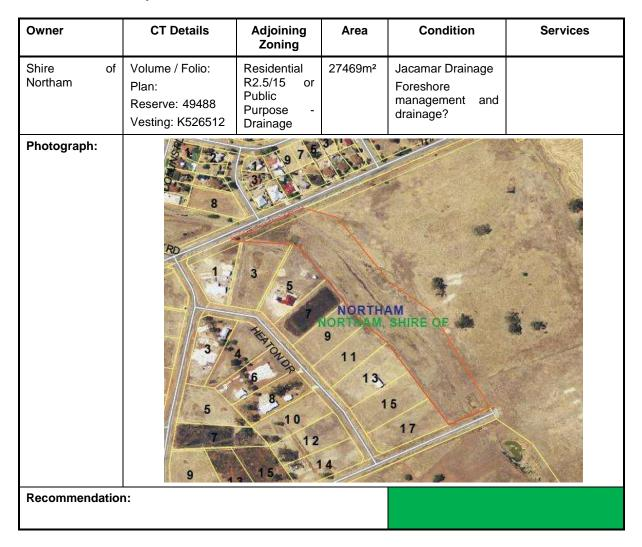
#### 4.180.3 Recommendation

It is recommended to retain the sites.



# 4.181 Northam Reserve #6 - Lot 300 Jacamar/Throssell Street, Northam

### 4.181.1 **Summary**



#### 4.181.2 Comment

Northam Reserve No.6 (Lot 300 Jacamar/Throssell Street) is currently utilised as drainage between Throssell Street and Jacamar Drive. This drainage is located approximately 2 kilometres south west of the Northam town centre. The site slopes downward towards the north, Throssell Street. It is a cleared site as it appears to be former farmland.

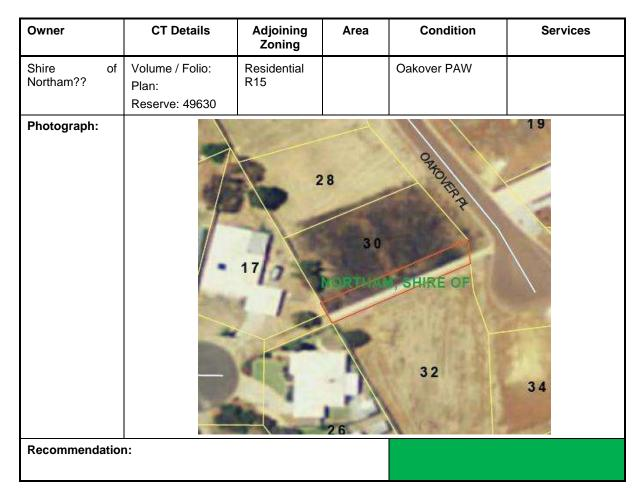
#### 4.181.3 Recommendation

As the site is a drainage reserve it is recommended for the Shire of Northam to retain the site.



## 4.182 Northam Reserve #7 - Lot 144 Oakover Road, Northam

## 4.182.1 **Summary**



## 4.182.2 Comment

Northam Reserve No.7 (Lot 144 Oakover Road) is currently utilised as a pedestrian access way. The access way links Hunter Place with Oakover Place. The parcel is narrow and cleared of vegetation, however, it contains a constructed footpath.

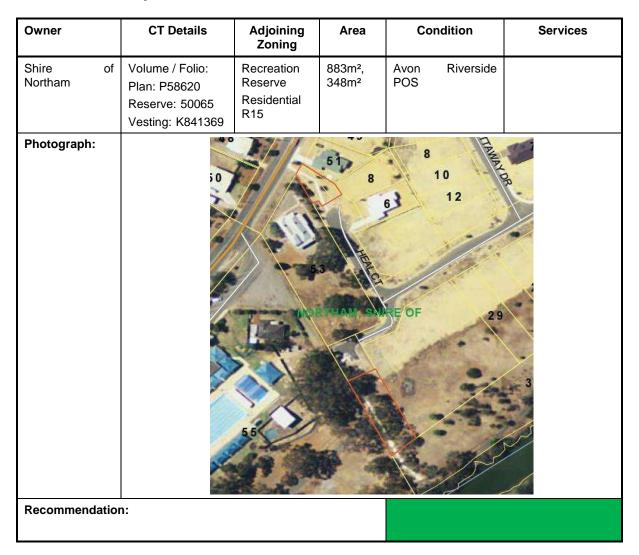
#### 4.182.3 Recommendation

The site is a pedestrian walkway and it is recommended it is retained by the Shire to continue to perform this usage.



## 4.183 Northam Reserve #8 - Lot 44, 46 Riverside Outlook, Northam A15460

## 4.183.1 **Summary**



## 4.183.2 Comment

Northam Reserve No.8 (Lot 44, 46 Riverside Outlook) is located in the north western corner of the new housing estate located between Mitchell Avenue and the Avon River. The site is located approximately I kilometre west of the Northam town centre and is located between the new estate and the Northam swimming pool. This block of undeveloped land is earmarked as future Public Open Space for the residents of the area.

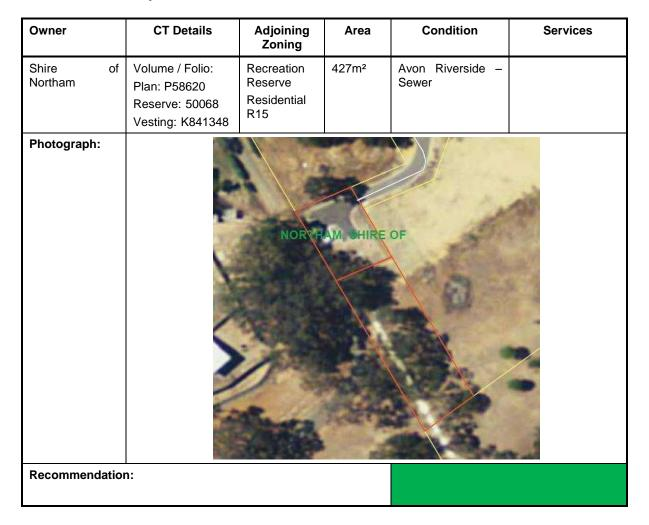
#### 4.183.3 Recommendation

As the site is earmarked as future Public Open Space, it is recommended that the Shire of Northam retain the property.



## 4.184 Northam Reserve #9 – Lot 45 Riverside Outlook, Northam A15459

### 4.184.1 Summary



#### 4.184.2 Comment

Northam Reserve No.9 (Lot 45 Riverside Outlook) is located in the south western corner of the new housing estate located between Mitchell Avenue and the Avon River. The site is located approximately I kilometre west of the Northam town centre and is located between the new estate and the Northam swimming pool. This parcel of undeveloped land is to become a drainage reserve in the new residential area.

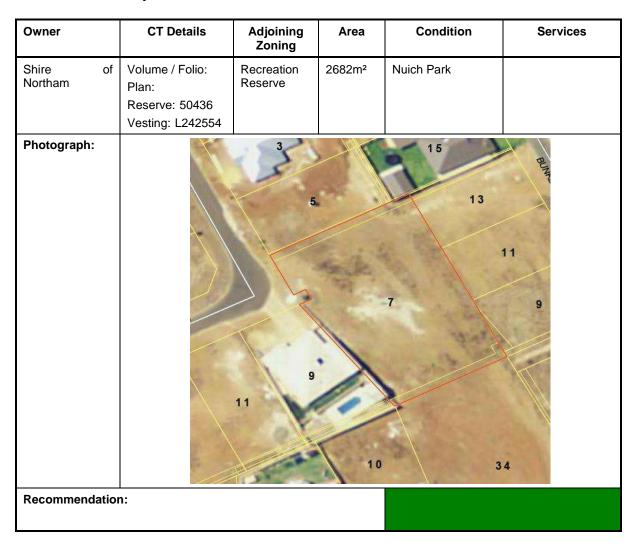
## 4.184.3 Recommendation

As the site is set to become a drainage reserve in the new residential area, it is recommended the Shire of Northam retains the property to allow this to occur.



## 4.185 Northam Reserve #10 - Lot 8002 Fairway Bend, Northam

## 4.185.1 Summary



#### 4.185.2 Comment

Northam Reserve No.10 (Lot 8002 Fairway Bend) is currently destined to become Nuich Park. Nuich Park has not been constructed yet as it is located in a new residential area. It is intended that it will be a park designed to allow use by disabled members of the community. It is located approximately 2 kilometres north east of the Northam town centre. The site slopes upwards towards the North West.

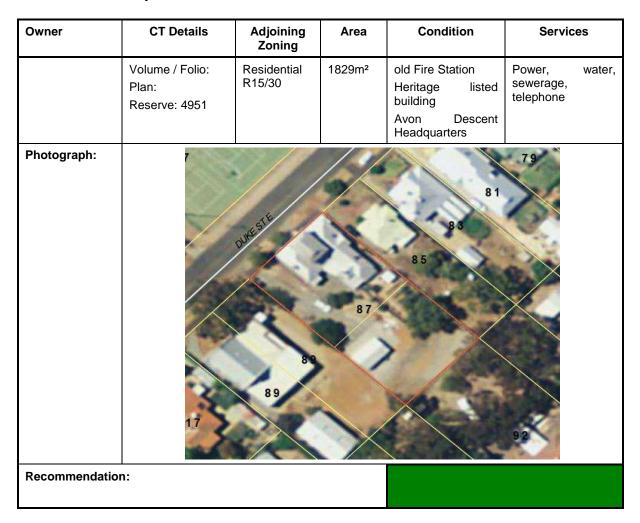
#### 4.185.3 Recommendation

As the site is set to become a drainage reserve in the new residential area, it is recommended the Shire of Northam retains the property to allow this to occur.



## 4.186 Northam Reserve #11 – 87 Duke Street, Northam A10590

## 4.186.1 Summary



### 4.186.2 Comment

Northam Reserve No.11 (87 Duke Street) is located in the town centre. It is a heritage listed structure, the old Fire station was formerly utilised as the Avon Descent Headquarters. It is now utilised as the Northam Toy Library and Men's Shed. The property is well maintained and due to its proximity to the centre of town, has alternative use potential. The site has a slight slope towards the road.

#### 4.186.3 Recommendation

It is recommended to retain the property and continue to use as it is.



## 4.187 Northam Reserve #12 - Lot 419 Mitchell Avenue, Northam A11669

## 4.187.1 Summary

Owner	CT Details	Adjoining Zoning	Area	Condition	Services
Shire of Northam	Volume / Folio: Plan: Reserve: 41452	Rural Residential	40469m²	Rushton Park - Motorcycle track	Power
Photograph:					
Recommendatio	n:				

#### 4.187.2 Comment

Northam Reserve No.12 (Lot 419 Mitchell Avenue) is currently utilised as a motorcycle track. It is located 5 kilometres west of Northam town and whilst located in a semi-rural area there is residential development to the east. The current land use has a detrimental effect upon the flora and soil, which, as such, has caused some soil erosion on the site. There is a water rainwater tank on the site as well as an observation box, starter box, facilities shed and toilet block. The property is fenced; this is in a fair condition. The topography of the site is defined by a central ridge, from which the land slopes in all directions. There is good potential for subdivision of the site, with good views in all directions. The land is zoned as rural residential, as part of the 'Waterfall Gully Special Residential Zone.'

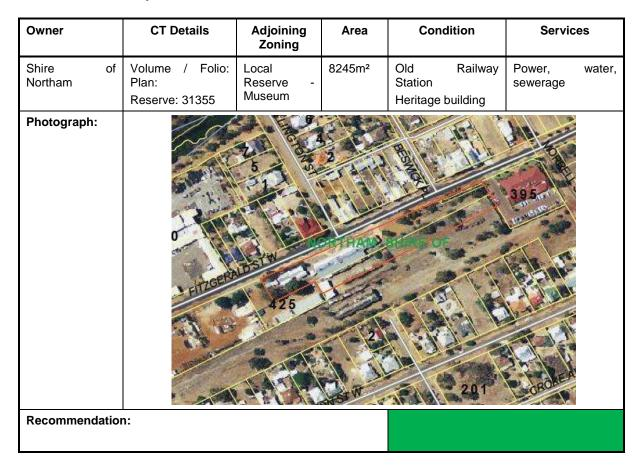
### 4.187.3 Recommendation

Since there is potential for development into the 'Waterfall Gully Special Residential Zone', it is recommended to seek to freehold, and sell the land for residential development.



# 4.188 Northam Reserve #13 - Lot 359, 370 Fitzgerald Street, Northam A11190

### 4.188.1 **Summary**



#### 4.188.2 Comment

Northam Reserve No.13 (Lot 359, 370 Fitzgerald Street) is the old Railway Station. The site is located approximately 1.5 kilometres south west from the town centre. The site is on land that is gently sloping to the south east, away from the Avon River. The property is adjacent to the former railway reserve for the town. The building is heritage listed. It is currently managed by community groups as a community centre and museum for tourist visitors.

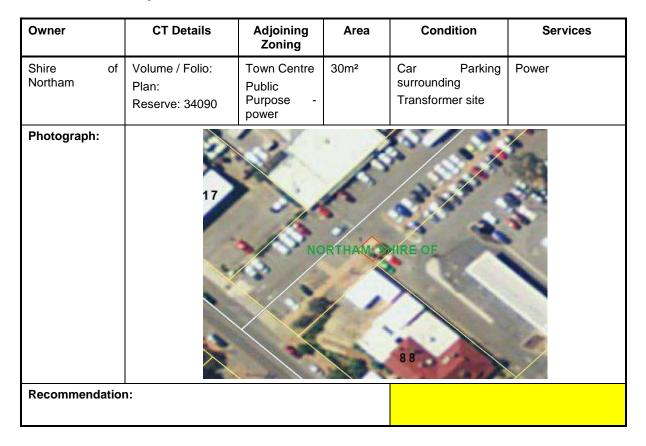
#### 4.188.3 Recommendation

As a heritage listed building that is also utilised as a museum by the community, it is recommended that the Shire retain ownership.



## 4.189 Northam Reserve #14 – Lot 426 Elizabeth Place, Northam

## 4.189.1 Summary



#### 4.189.2 Comment

Northam Reserve No.14 (Lot 426 Elizabeth Place) is currently utilised as a Western Power transformer site. The parcel is located near Woolworths Petrol Station in the car park. The site is in a central location in the Northam town site, yet is of a small size, at 30 metres square.

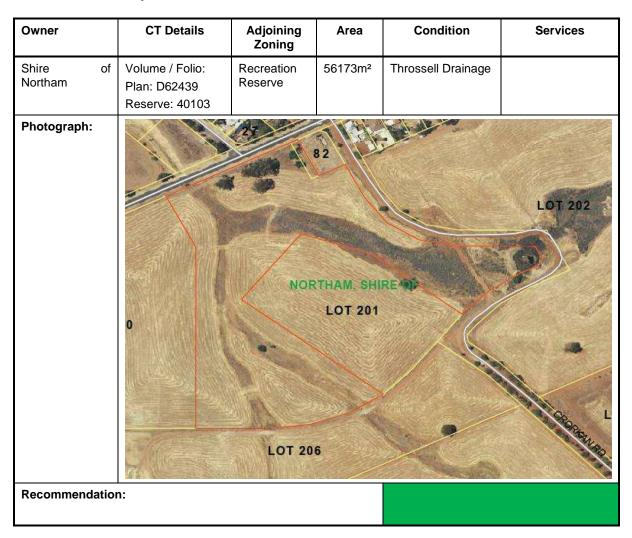
## 4.189.3 Recommendation

It is recommended to transfer the land to Western Power.



# 4.190 Northam Reserve #15 - Lot 29345 Throssell Street, Northam A12335

## 4.190.1 Summary



### 4.190.2 Comment

Northam Reserve No.15 (Lot 29345 Throssell Street) is currently utilised as Throssell Street drainage. The property is located approximately 1.5 kilometres south of the town centre. The site is cleared except for a few trees along Throssell Street. The land slopes towards the south of the site.

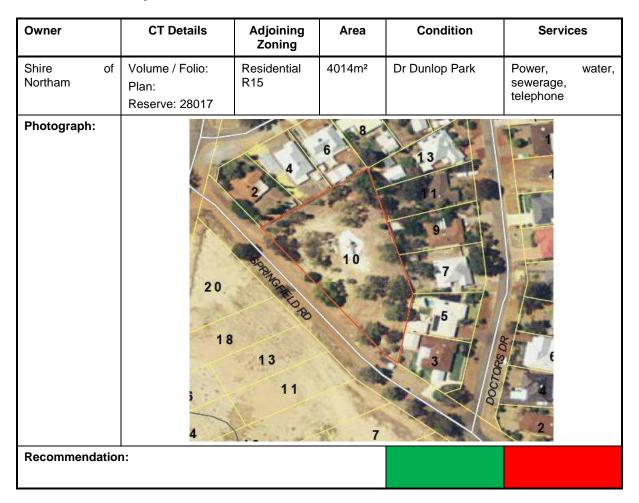
#### 4.190.3 Recommendation

As the site is currently utilised as a drainage reserve it is recommended that the Shire of Northam retains the property.



# 4.191 Northam Reserve #16 – Lot 344 Springfield Road, Northam A13190

## 4.191.1 **Summary**



#### 4.191.2 Comment

Northam Reserve No.16 (Lot 344 Springfield Road) is located approximately 2 kilometres north of the Northam town site. The property is currently utilised as Dr Dunlop Park, however it is not an attractive site at the current time. There is a long road frontage to Springfield Road. Rear access to properties backing onto reserve may be an issue; sealing Springfield Road may be required. The site slopes slightly towards the road.

#### 4.191.3 Recommendation

It is recommended to retain and upgrade remaining parklands.



# 4.192 Northam Reserve #17 - Lot 404 Wellington Street, Northam A13093

## 4.192.1 Summary

Owner	CT Details	Adjoining Zoning	Area	Condition	Services
Shire of Northam	Volume / Folio: Plan: 921 Reserve: 37532	Mixed Use	840m²	Drainage	
Photograph:		No	ORTHAW SE	8 IRE OF	
Recommendation:					

### 4.192.2 Comment

Northam Reserve No.17 (Lot 404 Wellington Street) is currently utilised as a park known as Rap Park. It is located to the south of the town site and is a triangular block. The site also contains a drainage reserve top the eastern side, and the whole site is fenced. The site is level and contains some shade trees. The property has limited commercial value due to its configuration.


### 4.192.3 Recommendation

As the site is currently utilised as a drainage reserve it is recommended that the Shire of Northam retains the property.



## 4.193 Northam Reserve #18 - Lot 403 Wellington Street, Northam A13093

## 4.193.1 Summary



#### 4.193.2 Comment

Northam Reserve No.18 (Lot 403 Wellington Street) is currently utilised as a park known as Rap Park. It is located to the south of the town site and is a triangular block. The site also contains a drainage reserve top the eastern side, and the whole site is fenced. The site is level and contains some shade trees. The property has limited commercial value due to its configuration.

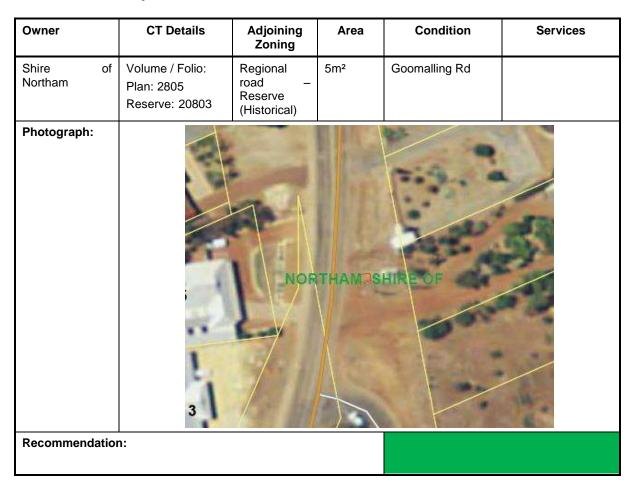
#### 4.193.3 Recommendation

As a park within the Northam town site, it is recommended that the Shire retains the property.



## 4.194 Northam Reserve #19 - Lot 26637 Goomalling Road, Northam A11264

## 4.194.1 Summary



#### 4.194.2 Comment

Northam Reserve No.19 (Lot 26637 Goomalling Road) is currently utilised as a section of regional road. The site is a grave site, which is located near the Goomalling Road and Gillett Road intersection, approximately 2 kilometres north east of the Northam town centre. The site is located on the road verge, almost upon Goomalling Road itself.

#### 4.194.3 Recommendation

As a historic grave site, it is recommended that the Shire retains the site.



## 4.195 Northam Reserve #20 - Lot 28501 Newcastle/Fernie Road, Northam A12249

## 4.195.1 Summary

Owner	CT Details	Adjoining Zoning	Area	Condition	Services
Shire of Northam	Volume / Folio: Plan: 10275 Reserve: 33063	Local Reserve		Newcastle Drainage	
Photograph:	99	27	95 26 21	91	
Recommendation	on:				

#### 4.195.2 Comment

Northam Reserve No.20 (Lot 28501 Newcastle/Fernie Road) is a laneway currently utilised as drainage, included in Laneway Review as Laneway No.19. The laneway is approximately 2 kilometres north west of the North town centre. Two of the four blocks with frontages on the laneway are Department of Housing premises. Social issues relating to anti-social behaviour and safety are key issues affecting this laneway. The land is currently reserved for drainage and provides a broader drainage function. It is currently closed to vehicles and can only be accessed by pedestrians.

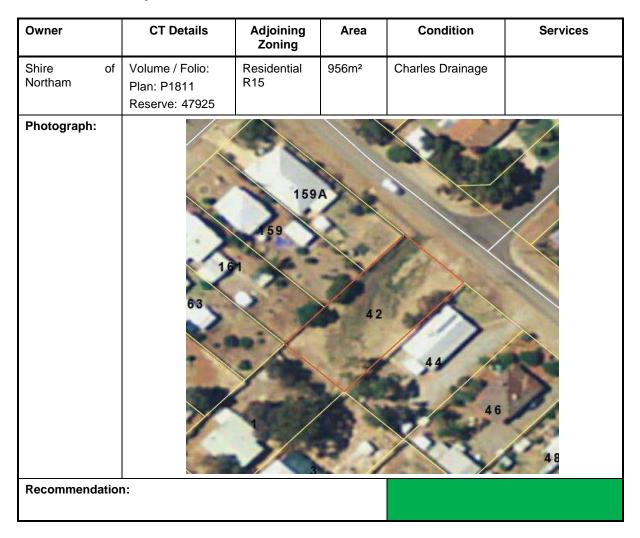
#### 4.192.3 Recommendation

It is recommended that the Shire of Northam close and amalgamate this laneway with adjoining properties as per Laneway Review, whilst retaining a drainage easement. Open drainage infrastructure exists and it is in the meantime recommended that restricted access to the land be implemented.



## 4.196 Northam Reserve #21 – Lot 421 Charles Street, Northam A10269

## 4.196.1 Summary



#### 4.196.2 Comment

Northam Reserve No.21 (Lot 421 Charles Street) is currently utilised as drainage. The lot is located approximately I kilometre south west of the Northam town centre, near the intersection of Charles Street and Burnside Avenue. The site is cleared, with only grass growing there. The lot is relatively level and is surrounded by residential dwellings.

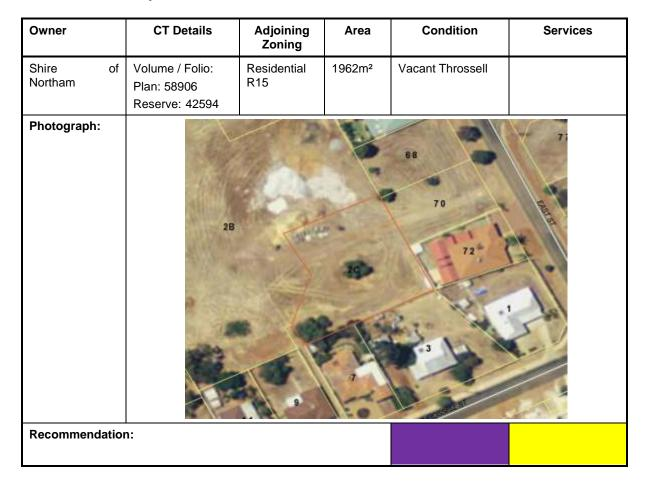
#### 4.196.3 Recommendation

As the site is currently utilised as a drainage reserve it is recommended that the Shire of Northam retain the property.



# 4.197 Northam Reserve #22 – Lot 424 Throssell/Strickland Avenue, Northam A12138

### 4.197.1 Summary



#### 4.197.2 Comment

Northam Reserve No.22 (Lot 424 Throssell/Strickland Avenue) is currently unutilised vacant residential R15 land. This land is located approximately 2 kilometres the Northam town centre. The properties only access at the current time is via a 3m PAW from Throssell Street. There are some lots that are still to be developed in the adjoining subdivision thus access may be possible from East Street. The first preference would be to sell to an adjoining land-owner so that the PAW access is not an issue. Alternatively staff would apply to convert the PAW to a public road and sell the property to the market in accordance with the Local Government Act.

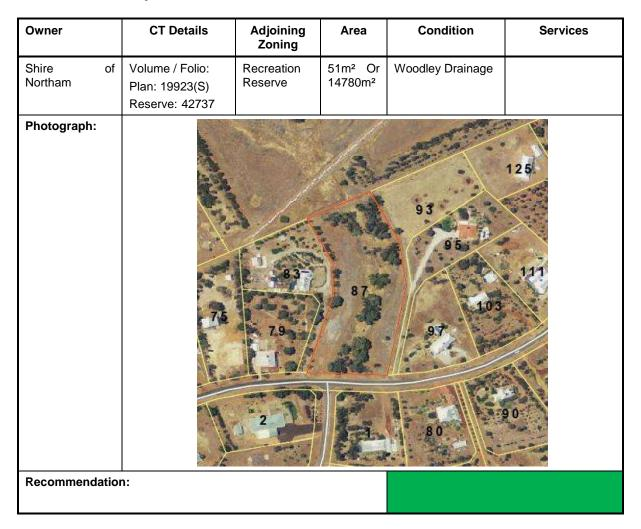
### 4.197.3 Recommendation

It is recommended the lot is freeholded and sold since there is residential development potential for the site.



# 4.198 Northam Reserve #23 - Lot 428 Woodley Farm Drive, Northam A13841

### 4.198.1 Summary



#### 4.198.2 Comment

Northam Reserve No.23 (Lot 428 Woodley Farm Drive) is currently utilised as drainage. The site is located 2 kilometres south east of the Northam town centre. The site slopes upwards to the south, and is mostly cleared, with a line of trees down the centre of the lot. The drainage lot is surrounded by rural residential developments, and as such plays a role as a reserve in the area.

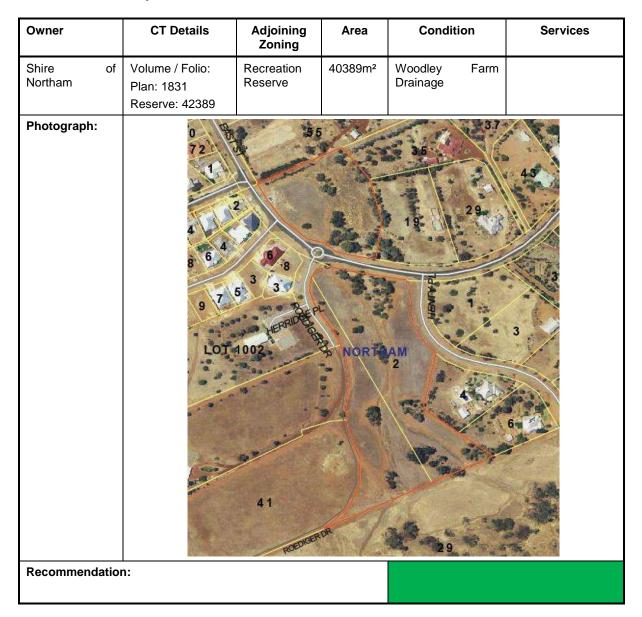
### 4.198.3 Recommendation

As the site is utilised as a drainage reserve it is recommended for the Shire of Northam to retain the property.



## 4.199 Northam Reserve #24 - Lot 29072 Woodley Farm Drive, Northam A13808

### 4.199.1 Summary



#### 4.199.2 Comment

Northam Reserve No.24 (Lot 29072 Woodley Farm Drive) is currently utilised as drainage. This site is located 2.5 kilometres west of the Northam town site. The site forms a natural drainage channel for the surrounding rural residential development.

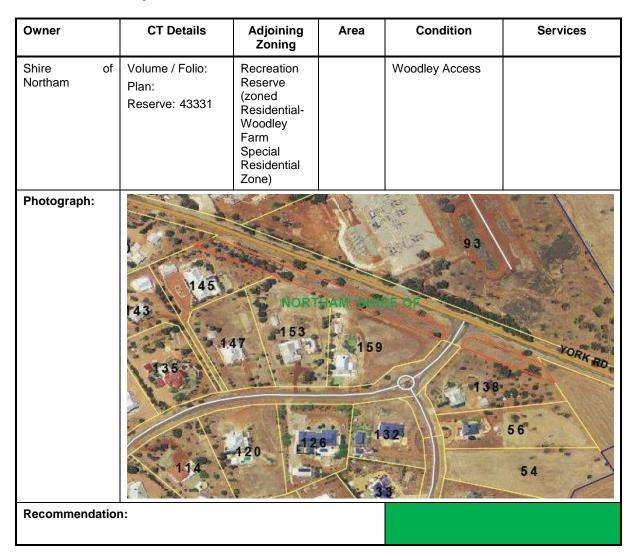
### 4.199.3 Recommendation

As the site is utilised as a drainage reserve it is recommended that the Shire of Northam retains the property.



## 4.200 Northam Reserve #25 - Lot 29131 York Road, Northam A14186

### 4.200.1 **Summary**



#### 4.200.2 Comment

Northam Reserve No.25 (Lot 29131 York Road) is two parcels of land along Northam-York Road that are bisected by Woodley Farm Drive. The property is located across from the Western Power substation, approximately 2.5 kilometres east of the Northam town centre. The site rises to the north west and is cleared of most of its vegetation. The long and narrow nature of the parcels, only being 15 metres wide, makes development of them difficult.

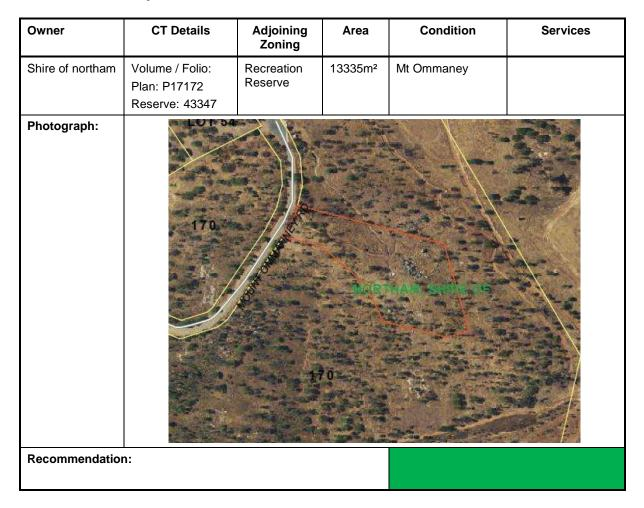
#### 4.200.3 Recommendation

It is recommended the Shire retains, since the site serves to buffer the Woodley Farm housing estate from York Road.



## 4.201 Northam Reserve #26 – Lot 29133 Mt Ommaney, Northam A13909

### 4.201.1 Summary



### **4.201.2 Comment**

Northam Reserve No.26 (Lot 29133 Mt Ommaney) is currently utilised as Mt Ommaney recreation reserve. The parcel is only a portion of the Mt Ommaney area, encompassing a portion of the hills southern slopes. The lot is located approximately 2 kilometres west of the Northam town centre. The northern end of the parcel fronts Mt Ommaney Road, and the site slopes steeply to the north west. There is a moderate level of vegetation on the site which is traversed by a few unsealed tracks.

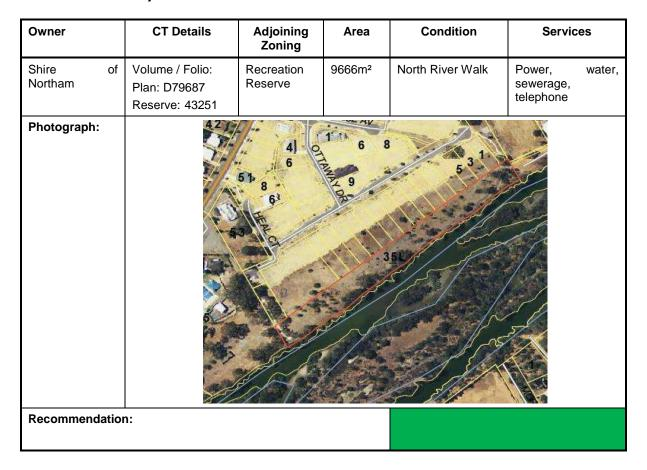
#### 4.201.3 Recommendation

As the property is utilised as a recreation reserve within the Shire of Northam, it is recommended that the property is retained.



## 4.202 Northam Reserve #27 - Lot 432 Riverside Outlook, Northam A14185

### 4.202.1 **Summary**



#### 4.202.2 Comment

Northam Reserve No.27 (Lot 432 Riverside Outlook) is a long strip of land between the Avon River and the new housing estate. The lot is situated approximately I kilometre east of the Northam town centre. There is some vegetation remaining on the lot, and as it is right on the river's edge, it is located in the floodplain. The zoning as recreation reserve is most likely the most compatible use for land so close to the water's edge. The site is located right on the edge of the Avon River, thus is most likely in the floodplain of the river.

#### 4.202.3 Recommendation

It is recommended for the Shire of Northam to retain the property to serve as public open space within the new subdivision.



## 4.203 Northam Reserve #28 - Lot 29136 Suburban Road, Northam A12806

## 4.203.1 **Summary**

Owner	CT Details	Adjoining Zoning	Area	Condition	Services
Shire of Northam	Volume / Folio: Plan: D31005 Reserve: 43258	Local reserve		Bert Hawke	
Photograph:			1001		
Recommendation	n:				

### 4.203.2 Comment

Northam Reserve No.28 (Lot 29136 Suburban Road) is currently utilised as Bert Hawke recreation facility. The reserve is located approximately 2 kilometres from the Northam town centre. There are irrigated grass field on the sites eastern end, along with a car park and some club buildings. In the middle of the site are a dam and some scattered shade trees exist along the eastern and northern edges of the reserve. The majority of the site is cleared, unutilised land that is wedged between the Avon River to the north and the rail line to the south, with the site being 1.3 kilometres long and 300 metres wide. This particular site constitutes a small portion of Berth Hawke, near to the Avon River and containing some shading tree cover. The property encompasses a small patch of tree cover on the edge of the Avon River and the Bert Hawke recreation reserve.

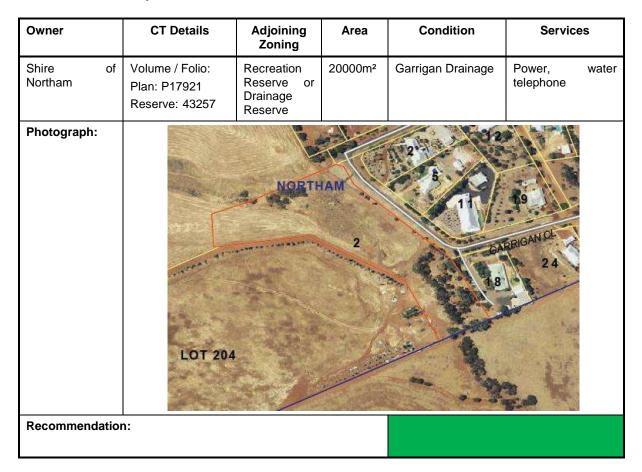
#### 4.203.3 Recommendation

It is recommended the property is amalgamated with the surrounding Bert Hawke land holdings.



## 4.204 Northam Reserve #29 – Lot 29137 Garrigan Close, Northam

### 4.204.1 **Summary**



#### 4.204.2 Comment

Northam Reserve No.29 (Lot 29137 Garrigan Close) is currently utilised as drainage. The lot is located approximately 1.5 kilometres south of the Northam town centre. The site slopes towards the west, and is mostly cleared land. There is a small pocket of shade tress located in the south eastern corner of the lot. To the west is cleared, undeveloped land and to the east is some rural residential style development.

### 4.204.3 Recommendation

As the property is utilised as a drainage reserve it is recommended that the Shire of Northam retain the site.



## 4.205 Northam Reserve #30 – Lot 433 Old York Road, Northam A13270

## 4.205.1 Summary

Owner	CT Details	Adjoining Zoning	Area	Condition	Services
Shire of Northam	Volume / Folio: Plan: Reserve: 43255	Local Reserve – River Reserve		Mortlock River	
Photograph:	SERD 1		HAM, SINS	C-1F	
Recommendation	n:				

### 4.205.2 Comment

Northam Reserve No.30 (Lot 433 Old York Road) is currently utilised as Mortlock River reserve. The location of the property is approximately 2 kilometres east of the Northam town centre. The lot is the Mortlock River itself, and as such is part of a floodplain. The site is moderately vegetated, encompasses a bend in the river, and is bound by the Northam Country Club to the north and the Northam light industrial estate to the south. As the property is actual the Mortlock River and adjacent lands, it is important that the Shire retain ownership as it cannot be developed. It should either be retained or transferred to the Dept of Water.

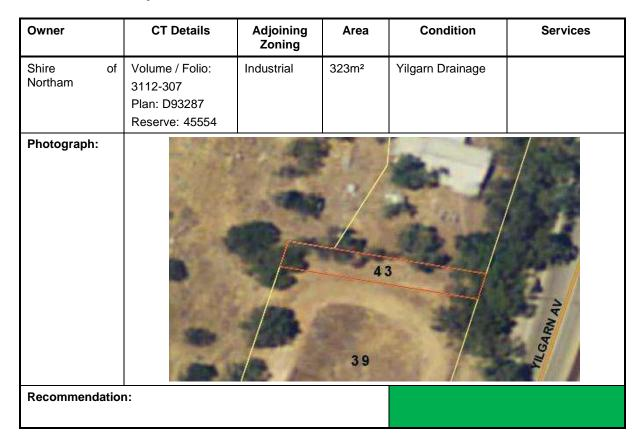
#### 4.205.3 Recommendation

It is recommended that the Shire liaise with the Department of Water to investigate possibility to transfer the reserve vesting.



# 4.206 Northam Reserve #31 – Lot 451 Yilgarn Avenue, Northam A14193

### 4.206.1 **Summary**



#### 4.206.2 Comment

Northam Reserve No.31 (Lot 451 Yilgarn Avenue) is currently utilised as drainage. The parcel is located approximately 2 kilometres east of the Northam town centre. To the west of the lot is the Mortlock River, which the drainage reserve drains into, thus the slope of the lot is to the west. There is some tree cover at the eastern end, where the lot fronts onto Yilgarn Avenue.

#### 4.206.3 Recommendation

As the site is utilised as a drainage reserve, it is recommended that the Shire of Northam retain the site.



## 4.207 Northam Reserve #32 - Lot 485 Charles Street, Northam

## 4.207.1 **Summary**

Owner	CT Details	Adjoining Zoning	Area	Condition	Services
Shire of Northam	Volume / Folio: Plan: Reserve: 46853			Charles St Drainage	
Photograph:	19	58 60	AVII, SHIRI	62	
Recommendation	n:				

## 4.207.2 Comment

Northam Reserve No.32 (Lot 485 Charles Street) is currently utilised as drainage.

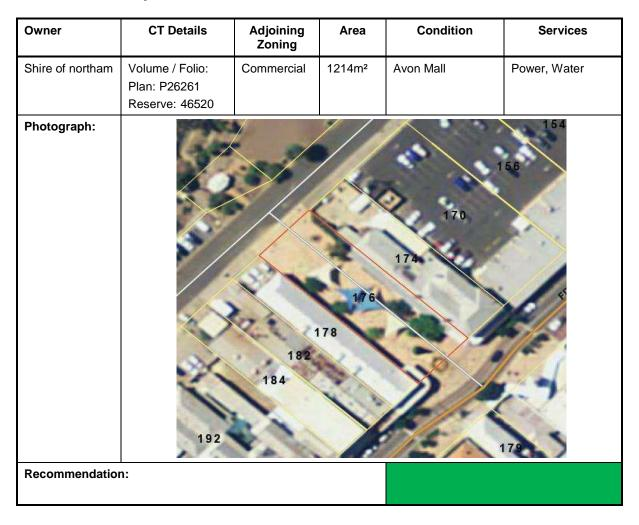
### 4.207.3 Recommendation

It is recommended that the Shire should retain the property as it is currently utilised as drainage.



## 4.208 Northam Reserve #33 - Lot 512 Fitzgerald/Minson Avenue, Northam A15572

## 4.208.1 **Summary**



#### 4.208.2 Comment

Northam Reserve No.33 (Lot 512 Fitzgerald/Minson Avenue) is currently utilised as Avon Mall. The mall is 60 metres long and runs between Fitzgerald Street and Minson Avenue where the Northam Boulevard meets Fitzgerald Street. The mall is paved and level, and contains a number of ornamental shade trees. At the present is an underutilised thoroughfare however, but despite this is a focal point of the town site.

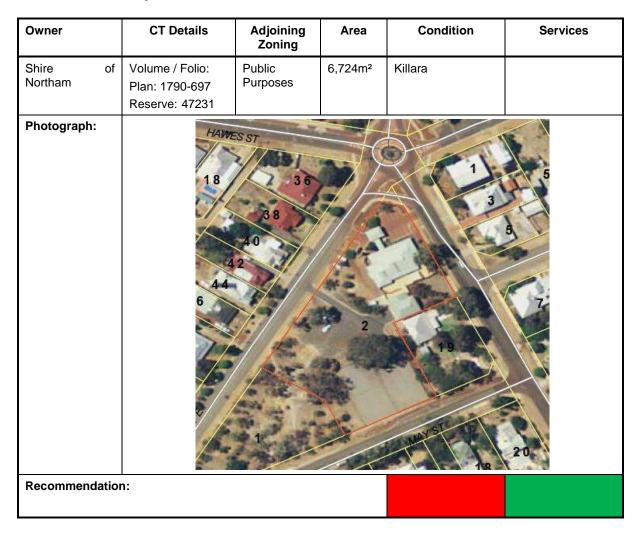
#### 4.208.3 Recommendation

As a potential pedestrian activity node and thoroughfare, it is recommended for the Shire of Northam to retain the property.



## 4.209 Northam Reserve #34 - Lot 501 Burgoyne/Chidlow Street, Northam A10335

## 4.209.1 Summary



#### 4.209.2 Comment

Northam Reserve No.34 (Lot 501 Burgoyne/Chidlow Street) is currently utilised as Killara Day Care. The lot is located 500 metres east of the Northam town centre. The site is quite level and is grassed as well as containing some shade trees. The property also contains a building and car park. The site is partially fenced and located adjacent to the May Reserve and next to the May Street Pre-Primary centre.

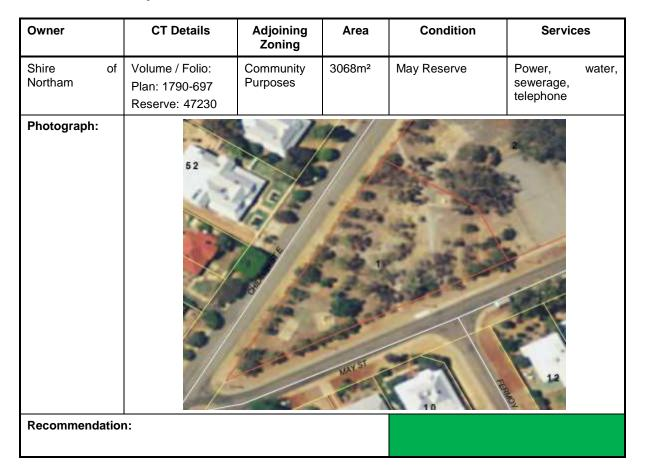
#### 4.209.3 Recommendation

Since the property contains a number of land uses including a reserve, day-care and pre-primary school, it is recommended that the Shire of Northam retains the site.



# 4.210 Northam Reserve #35 - Lot 654 May Street, Northam A10335

## 4.210.1 **Summary**



#### **4.210.2 Comment**

Northam Reserve No.35 (Lot 500 May Street) is currently utilised as May Reserve. May Reserve is located approximately 500 metres east of the town centre. The reserve is located on gently southwards sloping land and has some shade tree cover. The site is located within a developed residential area and is adjacent to a pre-primary and a day-care centre.

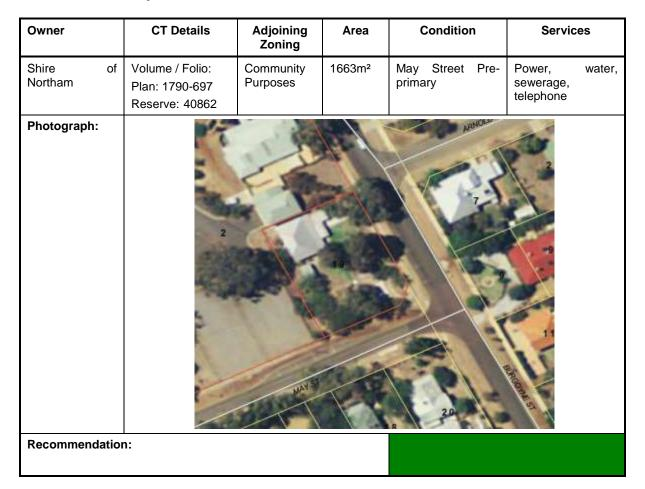
#### 4.210.3 Recommendation

Since the property contains a number of land uses including a reserve, day-care and pre-primary school, it is recommended that the Shire of Northam retains the site.



## 4.211 Northam Reserve #36 - Lot 547 Burgoyne/May Street, Northam A10334

## 4.211.1 Summary



#### 4.211.2 Comment

Northam Reserve No.36 (Lot 547 Burgoyne/May Street) is currently utilised as May Street Pre-primary. The lot is located 500 metres east of the Northam town centre. The site is quite level and is grassed as well as containing some shade trees. The property also contains a building and children's playground. The site is fenced and has car parking located on Burgoyne Street for users of the pre-primary facility. It is recommended the land is retained for community purposes. If the May Street Pre-Primary use goes elsewhere, it would be suitable for future Killara use.

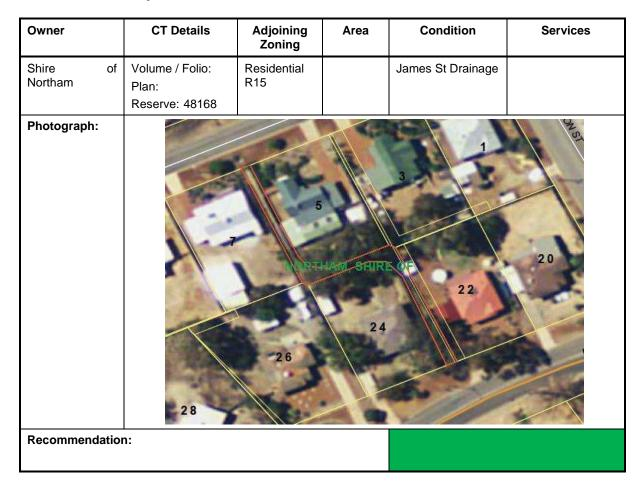
#### 4.211.3 Recommendation

It is recommended that the Shire of Northam should retain the site.



## 4.212 Northam Reserve #37 - Lot 548 James/Mitchell Avenue, Northam

### 4.212.1 **Summary**



### **4.212.2 Comment**

Northam Reserve No.37 (Lot 548 James/Mitchell Street) is currently utilised as drainage. The site runs between Mitchell Avenue and James Street near to Robinson Street. It is located approximately I kilometre west of the Northam town centre. The lot is shaded by a number of trees from neighbouring properties as the parcels small size inhibits any possibly of shade trees being grown in its boundaries. The site has a slight slope upwards to the north, away from the Avon River.

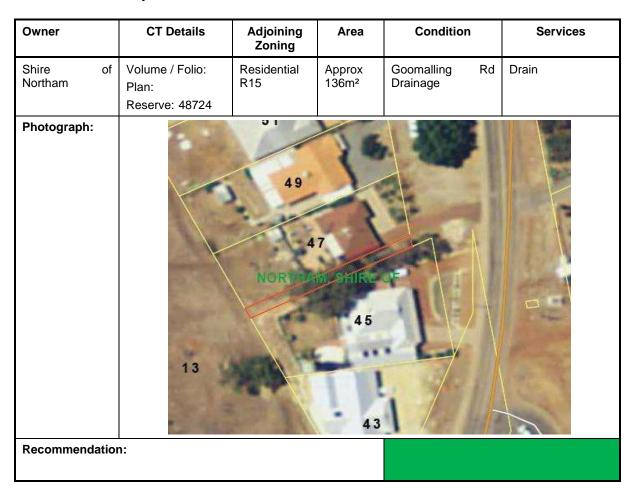
### 4.212.3 Recommendation

As the site is utilised as a drainage reserve it is recommended that the Shire of Northam retain the property.



## 4.213 Northam Reserve #38 - Lot 100 Goomalling Road, Northam

## 4.213.1 Summary



### **4.213.2 Comment**

Northam Reserve No.38 (Lot 100 Goomalling Road) is currently utilised as drainage. The property is located between 45 and 47 Goomalling Road. It is an area of land utilised for drainage purposes and water then.

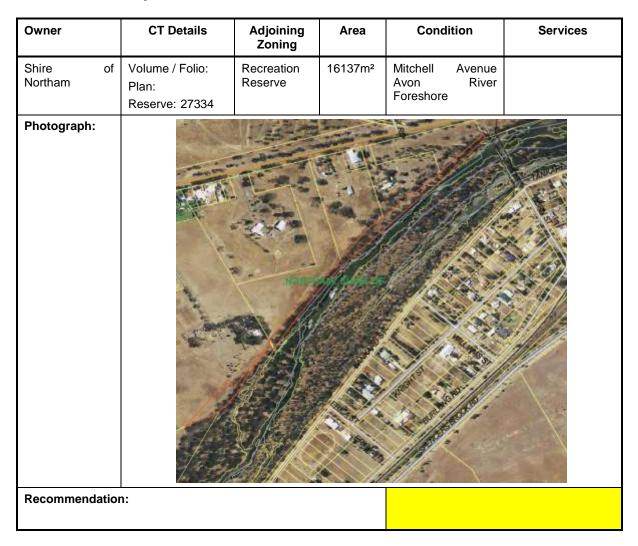
#### 4.213.3 Recommendation

As the site is utilised as drainage it is recommended that the Shire of Northam retain the property.



## 4.214 Northam Reserve #39 - Lot 28234 Mitchell Avenue, Northam A11628

## 4.214.1 **Summary**



#### 4.214.2 Comment

Northam Reserve No.39 (Lot 28234 Mitchell Avenue) is currently utilised as Mitchell Avon foreshore recreation reserve. The site is located approximately 3 kilometres from the Northam town centre. The lot is level and partially cleared of vegetation. The lot has no road access and its southern side backs onto the Avon River. As a recreation reserve located in close proximity of the Avon River it is recommended that the Shire of Northam retain the property or transfer to the Department of Water.

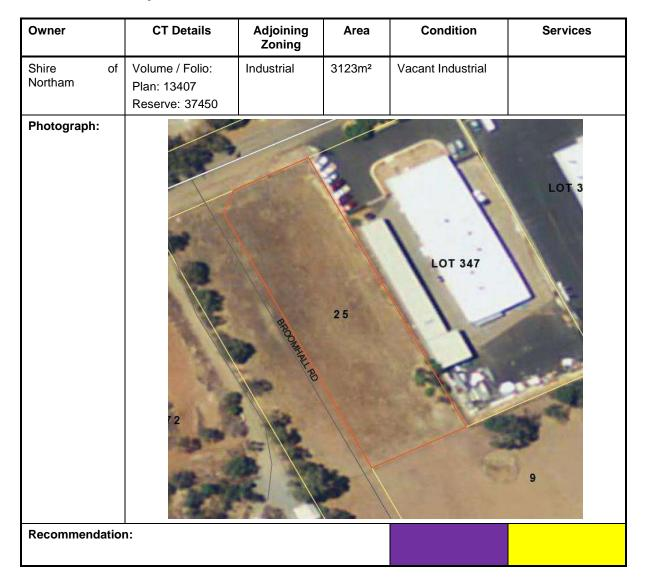
#### 4.214.3 Recommendation

It is recommended the Shire liaise with the Department of Water to seek to change reserve vesting.



## 4.215 Northam Reserve #40 - Lot 400 Byfield Street, Northam A10209

## 4.215.1 Summary



#### 4.215.2 Comment

Northam Reserve No.40 (Lot 400 Byfield Street) is currently unutilised vacant industrial land. The site is located approximately 3 kilometres north east of the Northam town centre. The topography of the site is practically level and the site is cleared. It is currently being utilised for the grazing of horses. The site is next to the currently unconstructed Broomehall Road reserve.

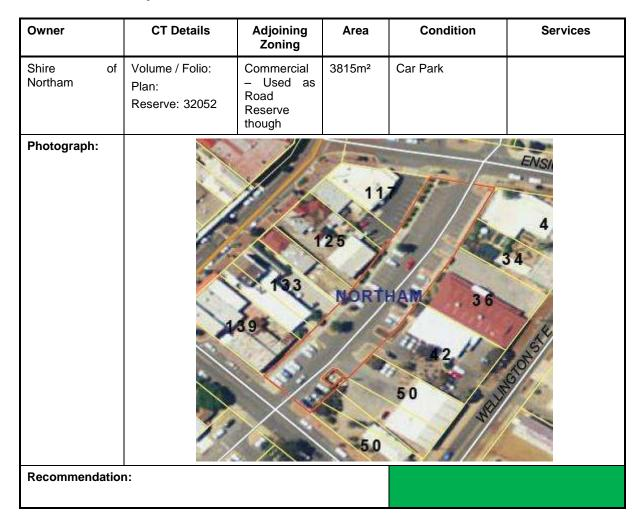
#### 4.215.3 Recommendation

It is recommended to convert Lot 400 to freehold and dispose of landholding, but retain Broomehill Road Reserve.



# 4.216 Northam Reserve #41 - Lot 366 Ensign Dale, Northam A11047

## 4.216.1 **Summary**



#### 4.216.2 Comment

Northam Reserve No.41 (Lot 366 Ensign Dale) is currently utilised as a town centre car park. The site s bitumised and line marked, as such is good quality parking for many business's along Fitzgerald Street. The land slopes very slightly towards the south, away from the Avon River.

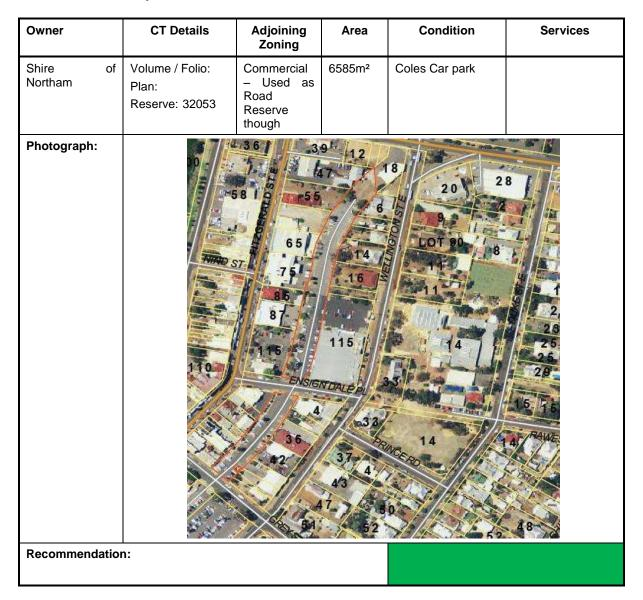
## 4.216.3 Recommendation

It is recommended the property be retained by the Shire of Northam as the site is utilised as a car park in the town centre, with an investigation to lease to the business(es) that use it.



# 4.217 Northam Reserve #42 - Lot 367 Ensign Dale, Northam A11045

## 4.217.1 **Summary**



#### 4.217.2 Comment

Northam Reserve No.42 (Lot 367 Ensign Dale) is currently utilised as the Coles car park. This is a tract of road that was once the rail line running through Northam. The car parking proved at this site is integral to businesses in the Northam town centre. The site is generally flat, but has a slight slope upwards to the west. There are a few shade trees, but for the most part the site is sealed and devoid of bare soil and vegetation.

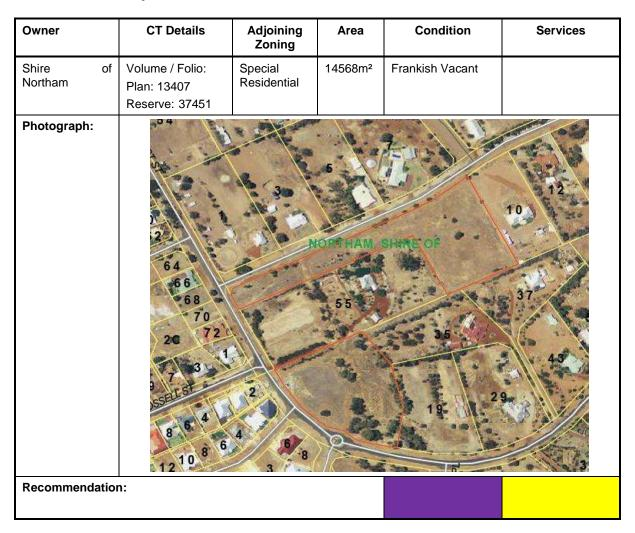
### 4.217.3 Recommendation

It is recommended the property be retained by the Shire of Northam as the site is utilised as a car park in the town centre, with an investigation to lease to the business(es) that use it.



## 4.218 Northam Reserve #43 – Lot 402 Frankish Road, Northam A10763

## 4.218.1 **Summary**



### 4.218.2 Comment

Northam Reserve No.43 (Lot 402 Frankish Road) is located approximately 3 kilometres east of the town centre. It has a long road frontage to Frankish Street and is currently unutilised vacant special residential. Whilst the lot has long frontage, the depth of the property is actually quite narrow. The adjoining owner has indicated that they are not interested in purchasing the property. The lot is located in an area full of larger semi-rural lots. The site is cleared and has a slight slope towards Frankish Road.

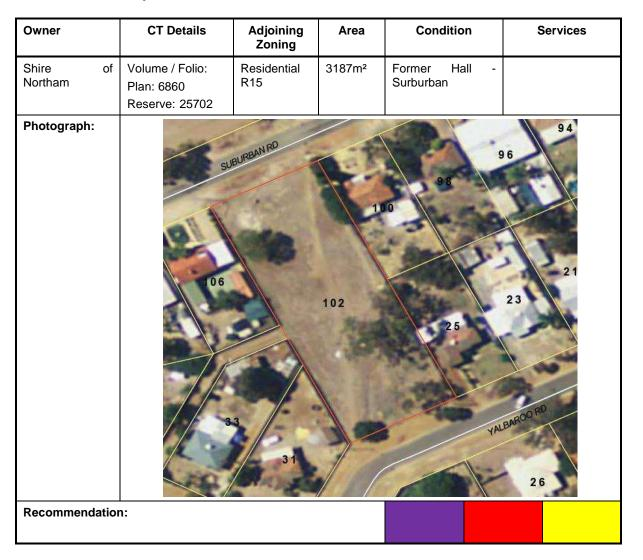
#### 4.218.3 Recommendation

It is recommended to convert to freehold and sell for development.



## 4.219 Northam Reserve #44 - Lot 28254 Suburban Road, Northam A12047

## 4.219.1 Summary



#### 4.219.2 Comment

Northam Reserve No.44 (Lot 28254 Suburban Road) is the site of a former Scout hall. It is zoned residential R15.The lot is located 2.5 kilometres from the Northam town centre, in a residential area comprising primarily of Homes West housing but with a land undeveloped site to the north owned by JWC White. The topography slopes slightly in a north western direction and the land is cleared of vegetation. There are two road frontages to the lot, Suburban Road and Yalbaroo Road.

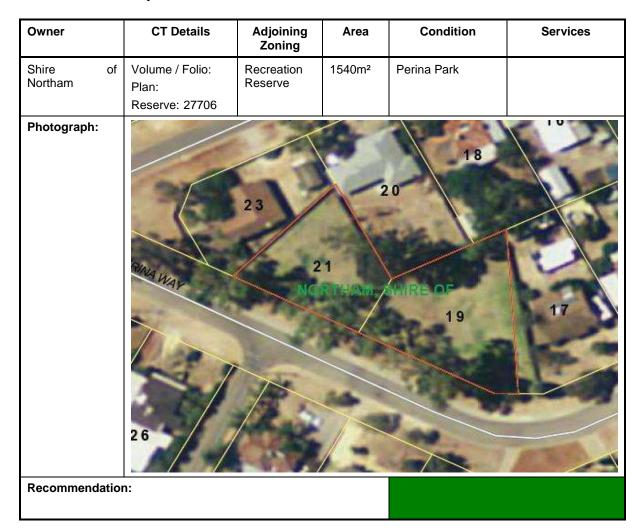
#### 4.219.3 Recommendation

It is recommended to convert to freehold, construct drainage easement and develop / sell residential lots.



## 4.220 Northam Reserve #45 – Perina Way, Northam A12468

## 4.220.1 Summary



#### **4.220.2 Comment**

Northam Reserve No.45 (Perina Way) is currently utilised as Perina Park. The park is located approximately 1.5 kilometres north west of the town centre. The lot is level, grassed and contains some shade trees. The property is surrounded by fully developed residential land. Since there is another Park not far away, the Shire could possibly sell.

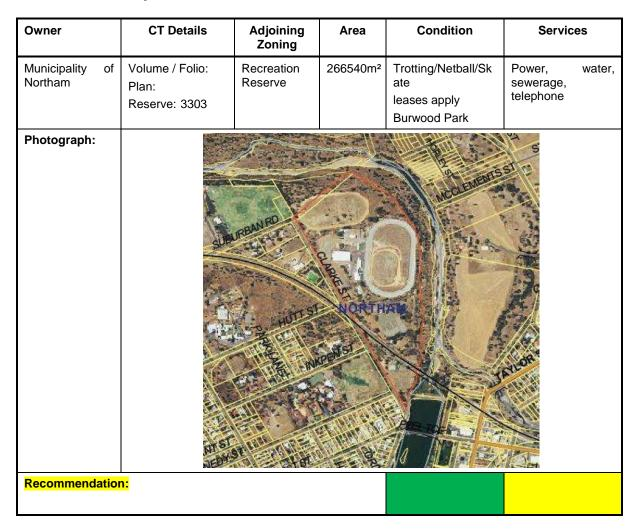
## 4.220.3 Recommendation

As a park within the Northam town site it is recommended that the Shire of Northam retain the property.



# 4.221 Northam Reserve #46 - Lot 28265, 28266 Clarke Street, Northam A15653

## **4.221.1 Summary**



#### **4.221.2 Comment**

Northam Reserve No.46 (Lot 28265, 28266 Clarke Street) is currently utilised as the Burwood Park sporting recreation reserve. The site contains trotting, greyhound, pistol club, netball (former) and skating facilities. The site is bound by Clarke Street to the north and the Avon River to the south and east. It is a generally level lot with a slight inclination down towards the river. Most of the site is cleared of vegetation, with a few shade trees. The railway line bisects the property between the skate park and netball courts. The Northam Harness Racing Club is investigating options for the creation of a 'crown land in trust' lease for the trotting / greyhound component.

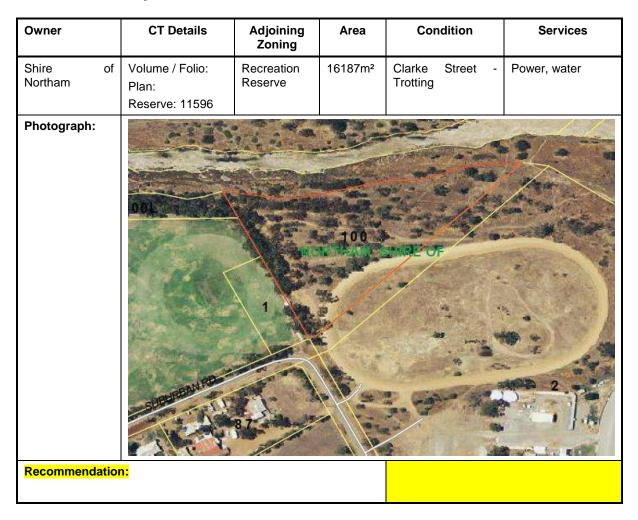
### 4.221.3 Recommendation

As the site is utilised as the Burwood Park sporting recreation reserve containing netball, trotting and skating facilities, it is recommended that the Shire of Northam retains most of the property, but relinquishes the portion used by the Harness Racing Club.



# 4.222 Northam Reserve #47 – Lot 228 Clarke Street, Northam A12005

## **4.222.1 Summary**



#### 4.219.2 Comment

Northam Reserve No.47 (Lot 228 Clarke Street) is currently utilised as Trotting Tracks recreation reserve. The lot is located approximately 1.5 kilometres from the town centre. The site is bound by the Bert Hawke Recreation Reserve to the north, the Avon River to the east and the trotting club to the west. The land is generally level with a slight inclination towards the Avon River in the east. The property is moderately covered with shading vegetation. Council has permitted the Harness Racing Club to make application to the Office of Regional Development & Lands for a 'crown grant in trust' to enable the land to be entrusted to the Club by Crown.

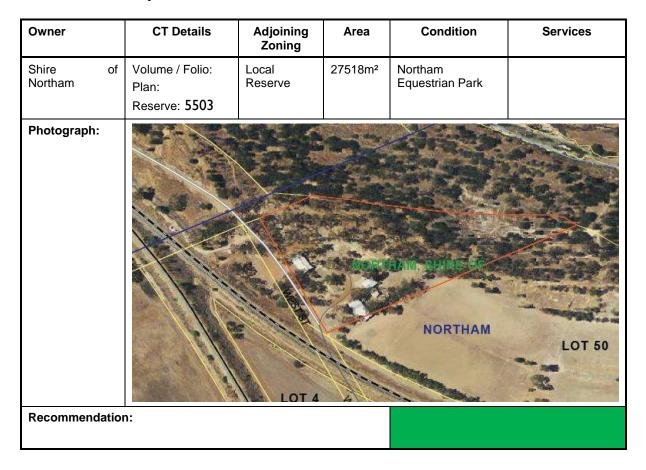
#### 4.222.3 Recommendation

As the site contains the Northam Trotting tracks it is recommended that the Club undertakes the process to have it entrusted to the Club by the Crown.



## 4.223 Northam Reserve #48 – Clarke Street, Northam A12808

### 4.223.1 **Summary**



#### **4.223.2 Comment**

Northam Reserve No.48 (Clarke Street) is currently utilised as the Northam Equestrian Track. The site is located to the north of the Bert Hawke Recreation Reserve, wedge between the Avon River to the north and the rail line to the south, approximately 2.5 kilometres North West of the Northam town centre. The site contains three buildings and contains some bushland. The lot slopes downwards to the north east, into the Avon River. The area is leased to the Equestrian Club.

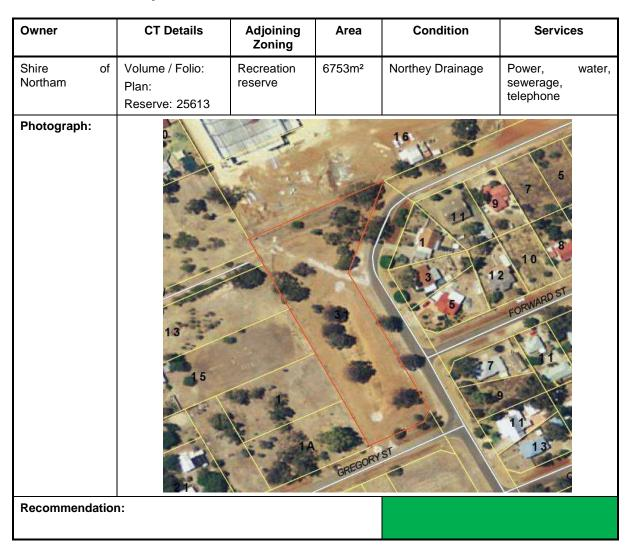
### 4.223.3 Recommendation

As the property is the site of the Northam Equestrian Track it is recommended that the Shire of Northam retain the site for this purpose.



## 4.224 Northam Reserve #49 - Lot 337 Edmondson Street, A13537

## 4.224.1 Summary



### 4.224.2 Comment

Northam Reserve No.49 (Lot 337 Edmondson Street) is currently utilised as drainage. The lot is located approximately I kilometre east of the Northam town centre in a residential area comprising predominantly of Homes West housing. Due to there being a large amount of drainage through the site the lots useable area is reduced from 6753m² to 4413m². The site is a flat level lot that is cleared with a few remaining shade trees. The site is located to the south of the Northam Recreation Centre and a number of vacant land parcels to the west.

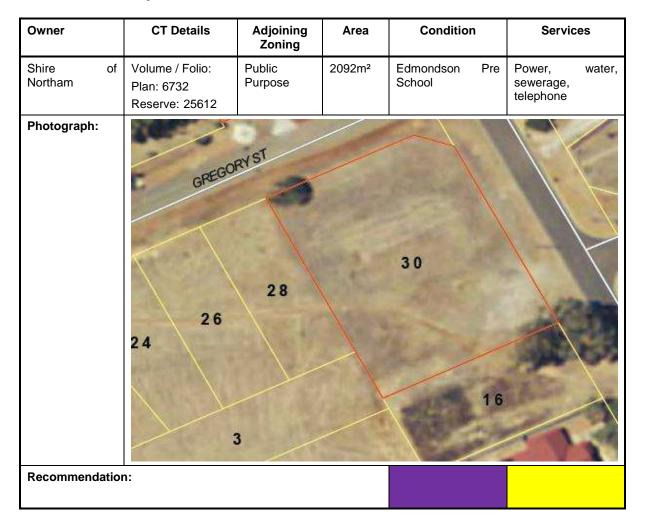
### 4.224.3 Recommendation

It is recommended to retain as is, for drainage.



## 4.225 Northam Reserve #50 - Lot 336 Edmondson Street, Northam A10772

## 4.225.1 Summary



#### 4.225.2 Comment

Northam Reserve No.50 (Lot 336 Edmondson Street) is an unutilised vacant site located approximately I kilometre east of the town centre. The surrounding area contains many vacant lots and Homes West housing. The site has two road frontages, Gregory Street and Edmondson Street. The is a slight slope towards the north of the site. There is an opportunity for conversion to freehold and sale.

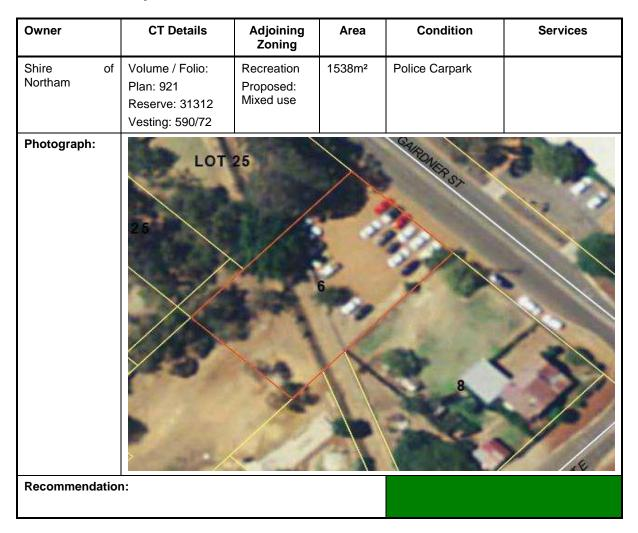
#### 4.225.3 Recommendation

Since the land is suitable for subdivision and residential development, it is recommended to convert to freehold and dispose of land holding.



## 4.226 Northam Reserve #51 – Lot 360 Gairdner Street, Northam A11144

## 4.226.1 Summary



### 4.226.2 Comment

Northam Reserve No.51 (Lot 360 Gairdner Street) is currently utilised as the police car park. The property is located to the south of the town centre. The lot is unimproved, except for a gravelled surface to facilitate car parking. It adjoins Purslowe Park on the western boundary and a disused railway reserve to the south. The railway reserve (37428) relies upon this lot for northern side road access. The site is also required for the King Creek drainage system.


#### 4.226.3 Recommendation

It is recommended to retain and lease the parking to the Northam Police (State Government).



# 4.227 Northam Reserve #52 – Lot 340 Fitzgerald Street, Northam

## 4.227.1 **Summary**



## 4.227.2 Comment

Northam Reserve No.52 (Lot 340 Fitzgerald Street) was formerly used as road reserve for Morrell Street. The property is located approximately I kilometre south west of the Northam town centre. The lot is cleared of vegetation and is level. To the east there is some undeveloped land that represents an opportunity for development.

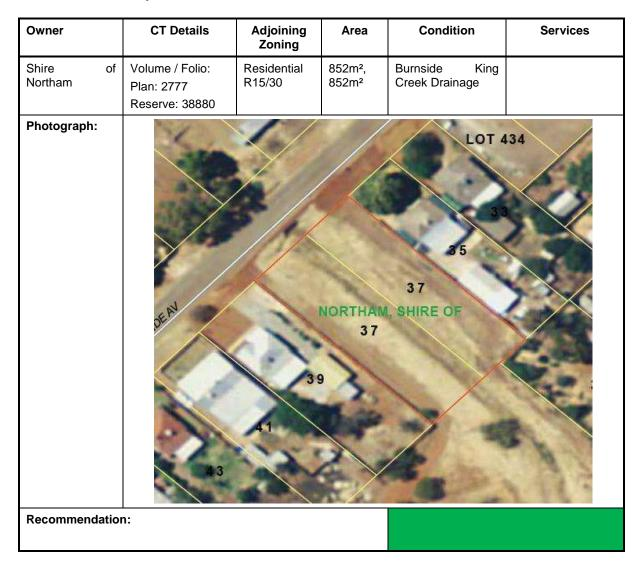
### 4.227.3 Recommendation

It is recommended to construct the Road Reserve subject to infill development.



## 4.228 Northam Reserve #53 – Burnside Avenue, Northam A14096 & A14097

## 4.228.1 **Summary**



#### 4.228.2 Comment

Northam Reserve No.53 (Burnside Avenue) is currently utilised as a drainage reserve. The lot is located to the south of the town centre in a residential area comprising of modest homes. The topography of the site is practically level and the lot is cleared of vegetation.

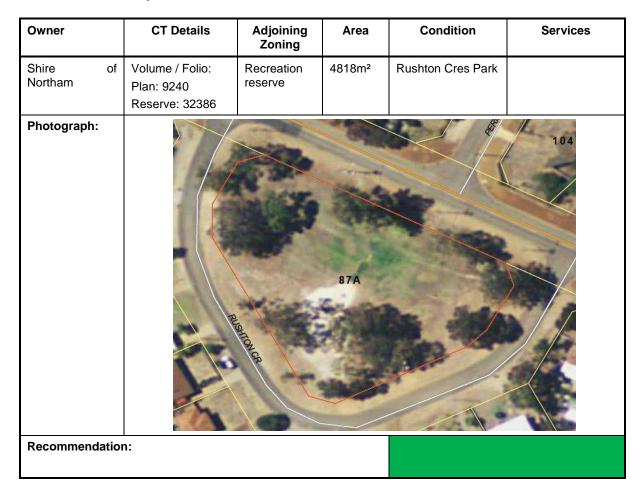
#### 4.228.3 Recommendation

It is recommended to retain for future drainage infrastructure to be installed.



# 4.229 Northam Reserve #54 - 87 Newcastle Road/Rushton Crescent, Northam A12242

## 4.229.1 **Summary**



### 4.229.2 Comment

Northam Reserve No.54 (87 Newcastle Road/Rushton Crescent) is currently utilised as Rushton Crescent Park. The site is located approximately 2 kilometres north west of the Northam town centre on slightly sloping land. The park is grassed with some shade trees located on the lot. The surrounding residential area is predominantly developed.

### 4.229.3 Recommendation

As a park within the Northam town site it is recommended that the Shire of Northam retain the property.



## 4.230 Northam Reserve #55 – Elizabeth Place, Northam Alli20

## 4.230.1 Summary

Owner	CT Details	Adjoining Zoning	Area	Condition	Services
Shire of Northam	Volume / Folio: Plan: Reserve: 32171	Commercial  – Utilised as car park	7220m²	Boulevard Parking	
Photograph:	217	187	185 185	ORTHAM 16'3	777
Recommendation	n:				

#### 4.230.2 Comment

Northam Reserve No.55 (Elizabeth Place) is part of the former rail reserve currently utilised as Boulevard Parking. This car parking is centrally located and integrated into the Boulevard's greater car parking facilities, on both sides of the shopping centre. The land slopes slightly towards the south east, and contains a few shade trees within the car park land area. This car parking is included in the Northam Car Parking Strategy.

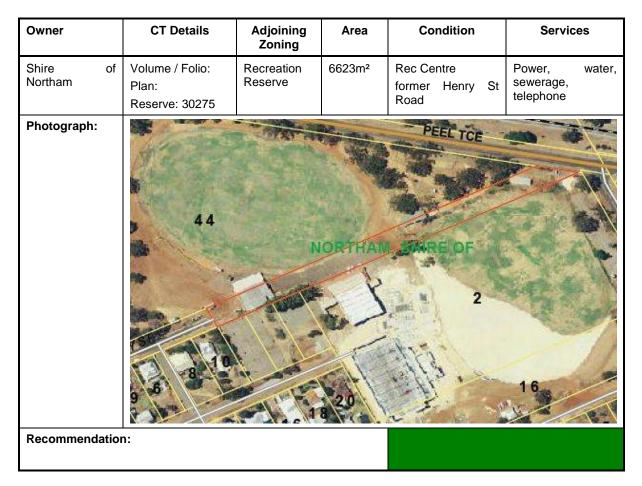
### 4.230.3 Recommendation

As the site is utilised as car parking within the Northam town centre, and near to the Northam Boulevard, it is recommended to sell the land to Northam Boulevard with reciprocal rights of access to the properties facing Fitzgerald Street and Share & Care.



## 4.231 Northam Reserve #56 - Peel Terrace, Northam A14138

## 4.231.1 Summary



#### 4.231.2 Comment

Northam Reserve No.56 (Peel Terrace) is currently utilised as part of the Northam Recreation Centre precinct. This landholding is the former road reserve of Henry Street. The site is located approximately I kilometre from the Northam town centre. The Recreation Centre is now a new building, with the former centre demolished. The site contains two irrigated grassed ovals, some shade trees and a BMX track. It is generally a flat site with a few constructed raised areas for spectators on the ovals.

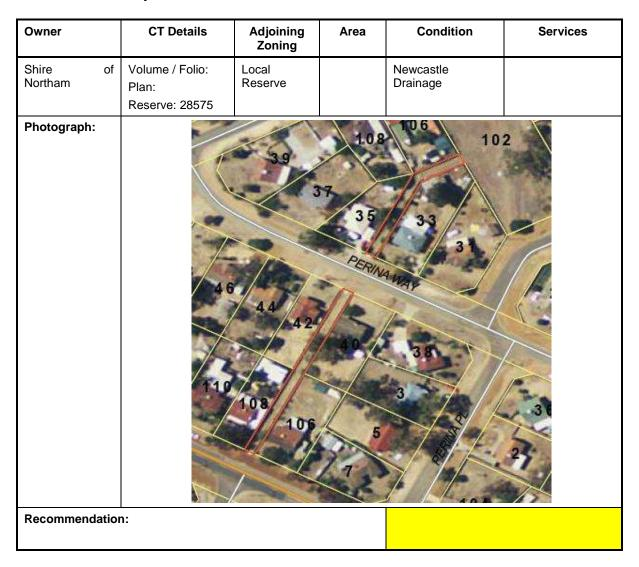
## 4.231.3 Recommendation

Due to the fact the Northam Recreation Centre is a brand new facility, it is recommended that the Shire of Northam retain the property.



## 4.232 Northam Reserve #57 – Newcastle Street, Northam A12261

## 4.232.1 **Summary**



#### 4.232.2 Comment

Northam Reserve No.57 (Newcastle Street) is a laneway that is currently utilised as drainage and was included within the Laneway Review (No.12). The lot is located approximately 2 kilometres north west of the Northam town centre. It is currently closed to vehicles and can only be accessed by pedestrians. The laneway is currently experiencing safety and anti-social behaviour issues which neighbouring land-owners are not happy with. The property is slightly sloping and cleared of vegetation.

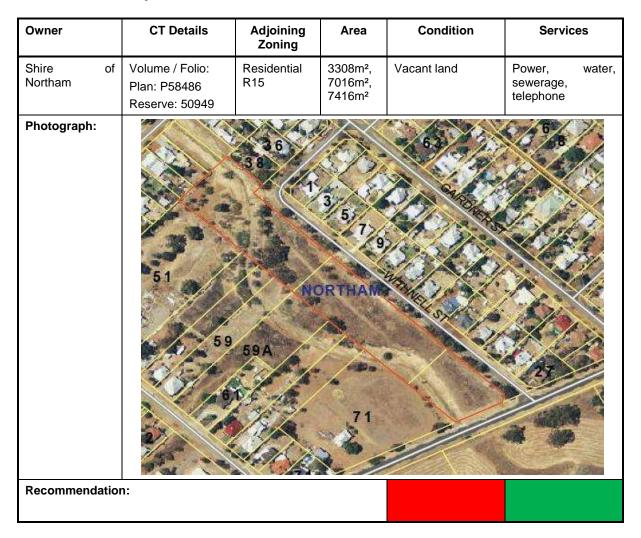
### 4.232.3 Recommendation

It is recommended that the Shire of Northam close and amalgamate this laneway with adjoining properties as per the Laneway Review.



# 4.233 Northam Reserve #58 – Lot 500, 501 & 502 Withnell Street, Northam A13448, A14665, A14666

## 4.233.1 **Summary**



#### 4.233.2 Comment

Northam Reserve No.58 (Lot 144 Oakover Place) is currently utilised as vacant land within the Northam town site. The site is located along the western side of Withnell Street. The street contains a fairly high proportion of state housing which will limit the developmental value of the site. Lot 502 is predominantly drainage reserve and the other two lots have some drainage function on them.

### 4.233.3 Recommendation

It is recommended for retention by the Shire of Northam of the drainage portions of the lot.



### 5.0 IMPLEMENTATION

As previously addressed, a number of the existing land reserves within the Shire of Northam are recommended to be retained, upgraded, developed or sold.

## 5.1 Retention of Land Holding

Many of the land holdings are utilised as drainage or recreation reserves, or are at risk of flooding. It is recommended that these properties are retained by the Shire of Northam for that particular purpose. Where indicated, the property could be developed for the benefit of the community.

This review recommends the retention of the parcel in relation to 177 land holdings.

## 5.2 Sale / Disposal / Transfer of Land Holding

In some instances the Shire of Northam has no use for the property, or it is in their best interests to dispose of the property to allow development to occur, or transfer to a more appropriate government agency. In these instances it is recommended that the Shire sell, disposal or transfer of the property.

This review recommends the sale of the parcel in relation to  $\frac{47}{2}$  land holdings.

## 5.3 Convert Land Holding to Freehold by Shire of Northam

In certain instances the Shire of Northam may feel it is in the Shire and the public's best interests to convert a freehold title to reserve, such as incorporation of small isolated land parcels into a road reserve.

This review recommends conversion in relation to 18 land holdings.