

Shire OI NOTINAM Heritage, Commerce and Lifestyle

Shire of Northam

Minutes Ordinary Council Meeting 21 March 2018





DISCLAIMER

In certain circumstances members of the public are not entitled to inspect material, which in the opinion of the Chief Executive Officer is confidential, and relates to a meeting or a part of a meeting that is likely to be closed to members of the public.

No responsibility whatsoever is implied or accepted by the Shire of Northam for any act, omission, statement or intimation occurring during Council or Committee meetings.

The Shire of Northam disclaims any liability for any loss whatsoever and howsoever caused arising out of reliance by any person or legal entity on any such act, omission or statement of intimation occurring during Council or Committee meetings.

Any person or legal entity who acts or fails to act in reliance upon any statement, act or omission made in a Council or Committee meeting does so at that person's or legal entity's own risk.

In particular and without derogating in any way from the broad disclaimer above, in any discussion regarding any planning application or application for a licence, any statement or intimation of approval made by any member or Officer of the Shire of Northam during the course of any meeting is not intended to be and is not taken as notice of approval from the Shire of Northam.

The Shire of Northam advises that anyone who has any application lodged with the Shire of Northam must obtain and should only rely on <u>WRITTEN CONFIRMATION</u> of the outcome of the application and any conditions attaching to the decision made by the Shire of Northam in respect of the application.

The Shire of Northam advises that any plans or documents contained within this agenda may be subject to copyright law provisions (*Copyright Act 1968*, as amended) and that the express permission of the copyright owner(s) should be sought prior to their reproduction. It should be noted that copyright owners are entitled to take legal action against any persons who infringe their copyright. A reproduction of material that is protected by copyright may represent a copyright infringement.





Contents

| 1. | DECL | ARATION OF OPENING |
|-----|--------------|-------------------------------------------------------------------------|
| 2. | ATTEN | IDANCE |
| | 2.1 2.2 | APOLOGIES |
| 3. | | OSURE OF INTERESTS |
| 4. | ANN | DUNCEMENT BY THE PRESIDING MEMBER (WITHOUT DISCUSSION)7 |
| 5. | PUBLI | C QUESTION/STATEMENT TIME9 |
| | 5.1 | PUBLIC QUESTIONS |
| 6. | 5.2 RESPO | PUBLIC STATEMENTS |
| 7. | RECE | IVING OF PETITIONS, PRESENTATIONS AND DEPUTATIONS |
| | 7.1 | PETITIONS9 |
| | 7.2 7.3 | PRESENTATIONS |
| 8. | | CATION FOR LEAVE OF ABSENCE |
| 9. | CON | FIRMATION OF MINUTES |
| | 9.1 9.2 | ORDINARY COUNCIL MEETING HELD 21 ST FEBRUARY 2018 |
| | 9.3 | 2018 |
| 10. | | BROUGHT FORWARD FOR THE CONVENIENCE OF THOSE IN THE C GALLERY |
| 11. | REPO | RTS OF COMMITTEE MEETINGS |
| | 11.1 | ART COLLECTION COMMITTEE MEETING HELD ON 15 TH FEBRUARY 2018 |
| | 11.2 11.3 | AUDIT COMMITTEE MEETING HELD ON 8 TH MARCH 201863 |
| | 11.4 | |
| 12. | OFFIC | CER REPORTS |
| | 12.1 | CEO'S OFFICE |
| | 12.2 | ENGINEERING SERVICES |
| | 12.3 | DEVELOPMENT SERVICES |



| | | 12.3.1 | Request for Reconsideration – Proposed Advertising Sign at Lot 801 (3484) Great Eastern Highway, Copley |
|-----|--------------|--------|--------------------------------------------------------------------------------------------------------------------------------------------|
| | | 12.3.2 | Proposed Change of Use to Restaurant – Tenancy 27, Northam Boulevard, 117 Fitzgerald Street, Northam331 |
| | | 12.3.3 | Proposed Granny Flat at 78 Vivian St, Grass Valley |
| | | | Application for Development Approval for Extensions to a Non-Conforming Use ('Single house') at Lot 87 (53) Hovea Crescent, Wundowie |
| | 12.4 | CORPO | ORATE SERVICES |
| | | 12.4.1 | Accounts & Statements of Accounts – February 2018375 |
| | | 12.4.2 | Financial Statement for the period ending 31st January 2018 |
| | | 12.4.3 | Outstanding Debt, Railways Football Club459 |
| | | 12.4.4 | Proposed Dogs Amendment Local Law 2018460 |
| | | 12.4.5 | Extractive Industries Amendment Local Law 2018 |
| 13. | 12.5 MATT | | AUNITY SERVICES |
| | 13.1 | | DSED PURCHASE OF LOT 1 GREAT EASTERN HIGHWAY, IAM |
| | 13.2 | POTEN | TIAL DISPOSAL OF LAND / COMMONWEALTH REGIONAL (TH FUNDS |
| 14. | MOTI | | WHICH PREVIOUS NOTICE HAS BEEN GIVEN |
| 15. | | | INESS APPROVED BY PERSON PRESIDING OR BY DECISION |
| 16. | DECL | ARATIO | N OF CLOSURE |



1. DECLARATION OF OPENING

The Shire President Cr C R Antonio declared the meeting open at 5:30pm.

Cr Antonio thanked the Council, staff and Gallery for attending.

2. ATTENDANCE

Council: Shire President Deputy President Councillors

C R Antonio M P Ryan J E Williams C L Davidson S B Pollard A J Mencshelyi T M Little J Proud C P Della

Staff:

Chief Executive OfficerJ B WhiteakerExecutive Manager Development ServicesC B HuntExecutive Manager Engineering ServicesC D KleynhansExecutive Manager Community ServicesR RaysonExecutive Manager Corporate ServicesC YoungExecutive Assistant – CEOA C MaxwellCoordinator Governance / AdministrationC F Greenough

Gallery:

Avon Valley Advocate Public: Eliza Wynn Sally Hart Maria Girak

2.1 APOLOGIES

Nil.

2.2 APPROVED LEAVE OF ABSENCE

Cr R W Tinetti has been granted leave of absence from 1st February 2018 to 31st March 2018 (inclusive).

Cr C L Davidson has been granted leave of absence from 22nd February 2018 to 31st March 2018 (inclusive).





3. DISCLOSURE OF INTERESTS

| ltem Name | ltem No. | Name | Type of Interest | Nature of Interest |
|------------------------------------------------------------------------------------------------------------------|-------------|-------------------|---------------------|-------------------------------------------------------------------------------------------------------------------------------------------------------------------------------------------------------------------------------------------------------------------|
| Art Collection Committee Meeting Held on 15th February 2018 | 11.1 | Cr C R Antonio | Impartiality | One of the portraits is of his father, D R Antonio. One of the portraits is of his uncle, A J Antonio. Impartial as the gentleman in the photos are his relatives. |
| Perth Adelaide National Highway (Orange Route) - Network Assessment Comment and Endorsement | 12.2.1 | Cr J E G Williams | Impartiality | In its current proposed form the Orange Route will bring heavy vehicle traffic considerably closer to her home and business premises. |
| Proposed Change of Use to Restaurant – Tenancy 27, Northam | 12.3.2 | Cr T M Little | Financial | His daughter owns Subway Northam and he is a Director of that business and needs to declare as she leases space from Perdamen Com Pty Ltd. |
| Boulevard, 117 Fitzgerald Street, Northam | | Cr J E G Williams | Impartiality | Impartiality as 2 of her sons work at Red Dot (part of the same shopping centre) one dependant one not. Impartiality only as the decision will not affect either son financially (as per previous Department of Local Government advice). |
| Accounts & Statements of Accounts – February 2018 | 12.4.1 | Cr C L Davidson | Proximity | Invoice 782 for gate located next to 16 and 19 Brown Road which is currently owned by him and next to his two properties. |
| Outstanding Debt, Railways Football Club | 12.4.3 | Cr A J Mencshelyi | Impartiality | He knows the Treasurer of the Club and has discussed the debt issue while he has been a customer in his business. The extent of his interest is minimal and is seeking to participate in the matter under section 5.68 of the Act. |
| | 12.4.3 | Cr C R Antonio | Impartiality | The Executives of Railways Football Club are known to him. He is distantly related to the author of the email from Railways Football Club. |



4. ANNOUNCEMENT BY THE PRESIDING MEMBER (WITHOUT DISCUSSION)

| Visitations of | and Consultations | | | |
|----------------|----------------------------------------------------------------------------------------------------------------------|--|--|--|
| 23/02/18 | Avon-Midland Zone Local Government Meeting - Lancelin | | | |
| 24/02/18 | Northam Women in Business Arabian Nights Ball | | | |
| 26/02/18 | State Waste Strategy Consultation - Northam | | | |
| 27/02/18 | Senses Northam Official Opening | | | |
| 27/02/18 | Meeting with Darren West, Laurie Graham & Hon Stephen Dawson, – Minister for the Environment, Disability Services | | | |
| 01/03/18 | Live Lighter Aged Care Games Official Opening - Northam | | | |
| 01/03/18 | Northam Chamber of Commerce Business After Hours | | | |
| 02/03/18 | WA Farmers Conference - Perth | | | |
| 07/03/18 | Shire of Northam Grass Valley Community Meeting | | | |
| 08/03/18 | Southern Brook Community Meeting AGM | | | |
| 09/03/18 | Relay for Life - Northam | | | |
| 10/03/18 | Wagin Woolarama | | | |
| 13/03/18 | Rural Health West Visit – Northam. Official Opening | | | |
| 14/03/18 | Northam Men's Shed Morning Tea | | | |
| 15/03/18 | Local Emergency Management Meeting - Northam | | | |
| 16/03/18 | TAFE Northam Graduation Ceremony | | | |
| Upcoming | <u>Events</u> | | | |
| 01/04/18 | Easter Sunday | | | |
| 05/04/18 | Local Health Advisory Group Meeting - Northam | | | |
| 05/04/18 | Northam Chamber of Commerce Business After Hours | | | |
| 06/04/18 | Avon Midland Zone Wheatbelt Conference – Jurien Bay | | | |
| 07/04/18 | Northam Motorsport Festival | | | |
| 08/04/18 | Northam Flying 50 Event | | | |
| 09/04/18 | AROC Meeting - Toodyay | | | |
| 12/04/18 | Regional Capital Alliance of WA Meeting - Perth | | | |

Operational Matters:

Department of Transport Licencing Agreement

The Shire of Northam have recently voted in favour of the continuation of an agreement with the Department of Transport for the provision of Licencing Services until 2022, thus providing a valuable community service.

<u>Current Grants</u>

The Shire of Community Grants round for the 2018 /2019 year remain open, and I encourage relevant groups to apply. Head to the Shire of Northam Website





for further details. There are also grants available for the "Adopt a Spot' Campaign and Quick Response Grants available, along with links to other possible grant fund websites.

Community Events

The Shire of Northam Supports a number of community events. One example is the Northam Motor Sports Festival, which is held over the weekend of the 7th and 8th April. There are links to community events on both the Shire Website and Social Media Pages.

Strategic Matters:

Regional Capitals Alliance Western Australia

The Shire of Northam continues to be a member of the Regional Capitals Alliance Western Australia (RCAWA). A combined population to over 250,000 regional West Australians, allows the RCAWA to aim for benefits to the entire regional Western Australia.

Major Projects

The Shire continues to hold discussions about connecting with people in our region who are interested in an Innovation Hub. Not only would an Innovation Hub provide a platform to connect with like minded entrepreneurs, but also bring together an inspiring community.

The Bilya Koort Boodja centre is nearing building completion. Following this, the internal fit out, including the interpretive work, will need to be completed before the exciting opening within the next couple of months.





5. PUBLIC QUESTION/STATEMENT TIME

- 5.1 PUBLIC QUESTIONS Nil.
- 5.2 PUBLIC STATEMENTS

Nil.

6. RESPONSE TO PREVIOUS PUBLIC QUESTIONS TAKEN ON NOTICE

The following response has been provided to Mrs Lawrence in relation to her questions taken on notice at the Ordinary Council meeting held on 21st February 2018.

I refer to your questions which were taken on notice at the Ordinary Council meeting held on 21st February 2018 in relation to the Northam Airfield and offer you the following response;

- Question 1: Why there is no information on the Shire of Northam website in relation to the Northam Airfield to promote this?
- Response 1: As it is a small airfield Officers had not considered the necessity of promoting this, however officers have taken this matter on board and will be developing some information to include on the Shire of Northam website.

Question 2: Is it possible to have a swipe card system for purchasing fuel?
 Response: 2: Officers can look into the swipe card system but the logistics may prove difficult. Officers will be investigating this matter in the near future and also look at how other airfields of a similar size manage this.

Should you have any further queries in relation to this matter please do not hesitate to contact Ms Cheryl Greenough on (08) 9622 6100.

7. RECEIVING OF PETITIONS, PRESENTATIONS AND DEPUTATIONS

7.1 PETITIONS Nil.





7.2 PRESENTATIONS

<u>Relay for Life – Sponsorship Support</u>

The Shire President presented a plaque from Relay for Life acknowledging Council's sponsorship and support for the 2018 event. The Shire President thanked Cr Pollard for receiving this on Councils behalf and recognised all who were involved and participated in the event.

7.3 DEPUTATIONS

Nil.

8. APPLICATION FOR LEAVE OF ABSENCE

RECOMMENDATION / COUNCIL DECISION

Minute No: C.3289

Moved: Cr Pollard Seconded: Cr Mencshelyi

That Council grant Cr C L Davidson leave of absence from 10th April 2018 to 17th May 2018 (inclusive).

CARRIED 9/0

9. CONFIRMATION OF MINUTES

9.1 ORDINARY COUNCIL MEETING HELD 21ST FEBRUARY 2018

RECOMMENDATION / COUNCIL DECISION

Minute No: C.3290

Moved: Cr Pollard Seconded: Cr Della

That the minutes of the Ordinary Council meeting held on Wednesday, 21st February 2018 be confirmed as a true and correct record of that meeting subject to the following amendment:

• Resolution C.3272 being amended from 'CARRIED 9/1' to 'CARRIED 9/0'.

CARRIED 9/0



9.2 NOTES FROM THE COUNCIL FORUM MEETING HELD 14TH MARCH 2018

RECOMMENDATION / COUNCIL DECISION

Minute No: C.3291

Moved: Cr Mencshelyi Seconded: Cr Proud

That Council receive the notes from the Council Forum meeting held Wednesday, 14th March 2018.

CARRIED 9/0

Clarification was sought from Cr Pollard in relation to the map in the Forum Notes outlining the RAV Route under item 12.2.1 - Perth Adelaide National Highway (Orange Route) - Network Assessment Comment and Endorsement of the Council. It was raised that there appears to be a gap from where the RAV 7 Route ends in Northam/CBH exit to where it recommences in Clackline with the proposed Orange Route. The Executive Manager Engineering Services advised that this portion of road is proposed to be dual carriage way and then would be assessed in terms of allowing this to be a RAV 7 Route.



Attachment 1




Heritage, Commerce and Lifestyle

Shire of Northam

Notes

Council Forum Meeting 14 March 2018







DISCLAIMER

These notes are yet to be dealt with by the Council. The Recommendations shown at the foot of each item have yet to be considered by the Council and are not to be interpreted as being the position of the Council. The minutes of the meeting held to discuss this agenda should be read to ascertain the decision of the Council.

In certain circumstances members of the public are not entitled to inspect material, which in the opinion of the Chief Executive Officer is confidential, and relates to a meeting or a part of a meeting that is likely to be closed to members of the public.

No responsibility whatsoever is implied or accepted by the Shire of Northam for any act, omission, statement or intimation occurring during Council or Committee meetings.

The Shire of Northam disclaims any liability for any loss whatsoever and howsoever caused arising out of reliance by any person or legal entity on any such act, omission or statement of intimation occurring during Council or Committee meetings.

Any person or legal entity who acts or fails to act in reliance upon any statement, act or omission made in a Council or Committee meeting does so at that person's or legal entity's own risk.

In particular and without derogating in any way from the broad disclaimer above, in any discussion regarding any planning application or application for a licence, any statement or intimation of approval made by any member or Officer of the Shire of Northam during the course of any meeting is not intended to be and is not taken as notice of approval from the Shire of Northam.

The Shire of Northam advises that anyone who has any application lodged with the Shire of Northam must obtain and should only rely on <u>WRITTEN CONFIRMATION</u> of the outcome of the application and any conditions attaching to the decision made by the Shire of Northam in respect of the application.

The Shire of Northam advises that any plans or documents contained within this agenda may be subject to copyright law provisions (*Copyright Act 1968*, as amended) and that the express permission of the copyright owner(s) should be sought prior to their reproduction. It should be noted that copyright owners are entitled to take legal action against any persons who infringe their copyright. A reproduction of material that is protected by copyright may represent a copyright infringement.







Preface

When the Chief Executive Officer approves these Notes for distribution they are in essence "informal notes."

At the next Ordinary Meeting of Council the Notes will be received, subject to any amendments made by the Council. The "Received" Notes are then signed off by the Presiding Person.

Please refer to the Ordinary Council meeting agenda and minutes for further information and details in relation to the matters and items discussed at the Forum meeting.

Unconfirmed Notes

These notes were approved for distribution on 16th March 2018.

11-tod

JASON WHITEAKER CHIEF EXECUTIVE OFFICER

Received Notes

These notes were received at an Ordinary Meeting of Council held on 21st March 2018.

Signed:

Note: The Presiding Member at the meeting at which the minutes were confirmed is the person who signs above.









Contents

| 1. | DECL | ARATION OF OPENING |
|-----|---------------------------|--------------------------------------------------------------------------------------|
| 2. | ATTE | NDANCE6 |
| 3. | 2.1 2.2 DISC | APOLOGIES |
| 4. | ANN | OUNCEMENT BY THE PRESIDING MEMBER (WITHOUT DISCUSSION)8 |
| 5. | | IC QUESTION/STATEMENT TIME |
| 6. | 5.1 5.2 RESP | PUBLIC QUESTIONS |
| 7. | RECE | IVING OF PETITIONS, PRESENTATIONS AND DEPUTATIONS |
| 8. | 7.1 7.2 7.3 APPL | PETITIONS |
| 9. | CON | FIRMATION OF MINUTES |
| | 9.1 9.2 | ORDINARY COUNCIL MEETING HELD 21 ST FEBRUARY 2018 |
| | 9.3 | NOTES FROM THE COUNCIL STRATEGIC COUNCIL MEETING HELD 28 TH FEBRUARY 2018 |
| 10. | | BROUGHT FORWARD FOR THE CONVENIENCE OF THOSE IN THE |
| 11. | REPC | PRTS OF COMMITTEE MEETINGS |
| | 11.1 | ART COLLECTION COMMITTEE MEETING HELD ON 15 TH FEBRUARY 2018 |
| | 11.2 11.3 | AUDIT COMMITTEE MEETING HELD ON 8 TH MARCH 2018 |
| 12. | OFFIC | CER REPORTS |
| | 12.1 | CEO'S OFFICE |
| | 12.2 | ENGINEERING SERVICES |
| | 12.3 | DEVELOPMENT SERVICES |
| | | |



Page | 4



| 14 M | arch 2 | 018 | Shire of Northam Heritoge, Cammerce and Literiyle |
|------|--------------|----------|--------------------------------------------------------------------------------------------------------------------------------------------|
| | | 12.3.2 | Proposed Change of Use to Restaurant – Tenancy 27 Northam Boulevard, 117 Fitzgerald Street, Northam |
| | | 12.3.3 | Proposed Granny Flat at 78 Vivian St, Grass Valley18 |
| | | 12.3.4 | Application for Development Approval for Extensions to a Non-Conforming Use ('Single house') at Lot 87 (53) Hoved Crescent, Wundowie |
| | 12.4 | | ORATE SERVICES |
| | | 12.4.2 | Financial Statement for the period ending 31st Januar 2018 |
| | | 12.4.3 | Outstanding Debt, Railways Football Club22 |
| | | 12.4.4 | Proposed Dogs Amendment Local Law 201822 |
| | | 12.4.5 | Extractive Industries Amendment Local Law 201722 |
| 13. | 12.5 MATI | | AUNITY SERVICES |
| | | 13.1 | Proposed Purchase of Lot 1 Great Eastern Highway Northam |
| 14. | MOT | IONS OF | WHICH PREVIOUS NOTICE HAS BEEN GIVEN |
| 15. | URG | ENT BUSI | NESS APPROVED BY PERSON PRESIDING OR BY DECISION .23 |
| 16. | DECL | ARATIC | N OF CLOSURE |







1. DECLARATION OF OPENING

The Shire President, Cr C R Antonio declared the meeting open at 5:30pm.

2. ATTENDANCE

Council: Shire President Deputy President Councillors

C R Antonio M P Ryan J E Williams C L Davidson S B Pollard A J Mencshelyi J Proud C P Della

Staff:

Chief Executive Officer Executive Manager Development Services Executive Manager Engineering Services Executive Manager Community Services Executive Manager Corporate Services Executive Assistant – CEO Coordinator Governance / Administration Manager Planning Services

Gallery: Avon Valley Advocate: Public: C B Hunt C D Kleynhans R Rayson C Young A C Maxwell C F Greenough K Nieuwoudt

J B Whiteaker

Eliza Wynn Jack Potter Carolyn Smart

2.1 APOLOGIES

Councillor

Page | 17

T M Little

2.2 APPROVED LEAVE OF ABSENCE

Cr R W Tinetti has been granted leave of absence from 1st February 2018 to 31st March 2018 (inclusive).

Cr C L Davidson has been granted leave of absence from 22nd February 2018 to 31st March 2018 (inclusive).







3. DISCLOSURE OF INTERESTS

| ltem Name | ltem No. | Name | Type of Interest | Nature of Interest |
|---------------------------------------------------------------------------------------------------------------|-------------|-------------------|---------------------|---------------------------------------------------------------------------------------------------------------------------------------------------------------------------------------------------------------------------------------------------------------|
| Art Collection Committee Meeting Held on 15th February 2018 | 11.1 | Cr C R Antonio | Impartiality | One of the portraits is of his father, D R Antonio. One of the portraits is of his uncle, A J Antonio. Impartial as the gentleman in the photos are his relatives. |
| Perth Adelaide National Highway (Orange Route) - Network Assessment Comment and Endorsement | 12.2.1 | Cr J E G Williams | Impartiality | In its current proposed form the Orange Route will bring heavy vehicle traffic considerably closer to her home and business premises. |
| Accounts & Statements of Accounts – February 2018 | 12.4.1 | Cr C L Davidson | Proximity | Invoice 782 for gate located next to 16 and 19 Brown Road which is currently owned by him and next to his two properties. |
| Outstanding Debt, Railways Football Club | 12.4.3 | Cr A J Mencshelyi | Impartiality | He knows the Treasurer of the Club and has discussed the debt issue while he has been a customer in his business. The extent of his interest is minimal and is seeking to participate in the matter under section 5.68 of the Act. |
| | 12.4.3 | Cr C R Antonio | Impartiality | The Executives of Railways Football Club are known to him. He is distantly related to the author of the email from Railways Football Club. |







4. ANNOUNCEMENT BY THE PRESIDING MEMBER (WITHOUT DISCUSSION)

There were no questions or clarification raised in relation to this matter.

5. PUBLIC QUESTION/STATEMENT TIME

5.1 PUBLIC QUESTIONS

Name: Jack Potter.

Question: Mr Potter queried whether he is entitled to what the Disability Discrimination Act states and entitled to use the Library?

Background

Mr Potter advised that he has been using the Library for a number of years and it is very important in his life. He advised that he is becoming more and more fragile and therefore required access to the Library on his gopher.

He has recently been advised by the Manager of the Library that he is not permitted to bring his gopher into the library and alternative options for accessing have been proposed. This includes being assisted into a wheelchair however he is not comfortable with this.

Response: The Chief Executive Officer advised that he is entitled to access the library and further advised that he, the CEO, is aware of the issue and it has been raised with the Executive Manager Community Services. An assessment has been undertaken by a member of the organisation where there is a level of expertise and it is Officers understanding that the library complies with the requirements in respect to disability access.

The Chief Executive Officer advised that he is happy to meet with Mr Potter on site with the Executive Manager Community Services in order to reach an outcome that is suitable for both parties.

Since the Forum meeting, a meeting with Mr Potter has been scheduled on Friday, 16th March 2018.

One (1) member of the Gallery departed the Council Chambers at 5:43pm.







Mr Whiteaker departed the Council Chambers at 5:43pm and returned at 5:43pm.

Ms Greenough and Mr Rayson departed the Council Chambers at 5:43pm.

Mr Rayson returned to the Council Chambers at 5:46pm.

Ms Greenough returned to the Council Chambers at 5:47pm.

Name: Carolyn Smart.

- Question 1: The Extractive Industry Local Law included within the agenda references buffer zones being 500m depending on the size of the operation. Clarification was sought in relation to how this works/calculated?
- **Response 1:** The Executive Manager Development Services advised that this depends on the scale of the extractive industry and is linked with the Local Planning Policy which provides guidance and parameters in relation to this.
- Question 2: In reference to the proposed application for an extractive industry near her property. It is believed that the distance from the crusher to her house has been calculated at 800m. Has consideration been given to the front of the property as this is considerably closer to the crusher and where they keep their stock. It was requested that Council consider the impacts and enforce appropriate conditions to ensure their quality of life is not impacted.
- **Response 2:** The Executive Manager Development Services advised that this is in relation to a current application which is being advertised. It is proposed that this will be submitted for Council consideration in either April or May 2018.

5.2 PUBLIC STATEMENTS

Nil.

6. RESPONSE TO PREVIOUS PUBLIC QUESTIONS TAKEN ON NOTICE

There were no questions or clarification raised in relation to this matter.

7. RECEIVING OF PETITIONS, PRESENTATIONS AND DEPUTATIONS





Shire of Northam

7.1 PETITIONS

Nil.

7.2 PRESENTATIONS

The Shire President advised that there will be a presentation in relation to Council's support for the Relay for Life at the Ordinary Council meeting.

7.3 DEPUTATIONS

Nil.

8. APPLICATION FOR LEAVE OF ABSENCE

There were no questions or clarification raised in relation to this matter.

9. CONFIRMATION OF MINUTES

9.1 ORDINARY COUNCIL MEETING HELD 21st FEBRUARY 2018

- A typographical error was identified within the minutes, under section 9.1 of the agenda where it details that resolution C.3272 was 'Carried 9/1'. It was advised that this should be detailed as 'Carried 9/0'. This amendment to the minutes has been included within the Ordinary Council meeting agenda.
- **9.2 NOTES FROM THE COUNCIL FORUM MEETING HELD 14TH MARCH 2018** There were no questions or clarification raised in relation to this matter.
- 9.3 NOTES FROM THE COUNCIL STRATEGIC COUNCIL MEETING HELD 28TH FEBRUARY 2018

There were no questions or clarification raised in relation to this matter.

10. ITEMS BROUGHT FORWARD FOR THE CONVENIENCE OF THOSE IN THE PUBLIC GALLERY

There were no agenda items brought forward.

11. REPORTS OF COMMITTEE MEETINGS

Cr C R Antonio declared an "Impartiality" interest in item 11.1 - Art Collection Committee Meeting Held on 15th February 2018 as one of the portraits is of his father, D R Antonio. One of the portraits is of his uncle, A J Antonio. Impartial as the gentleman in the photos are his relatives.









11.1 ART COLLECTION COMMITTEE MEETING HELD ON 15TH FEBRUARY 2018

- It was raised that there is a typographical error within the minutes (page 16 and 17 of the committee minutes) where it references section 3.58 of the Local Government Act however this is detailed in the minutes as '358'. Since the Forum Meeting, this has been corrected and highlighted accordingly within the Art Collection Committee minutes and Ordinary Council meeting agenda.
- Clarification was sought in relation to whether the families of those in the portraits have been contacted. The Executive Manager Community Services advised that this has not occurred at this stage however once the disposal requirements as detailed within the Local Government Act have been confirmed this will be undertaken.

11.2 AUDIT COMMITTEE MEETING HELD ON 8TH MARCH 2018

Clarification was sought in relation to:

- Why there is no officer comments for some of the items (e.g. 3.3, 3.17, 3.12). The Chief Executive Officer advised that this is due to the officer not having any response to the matter (e.g. more of an observation). It was advised that this could have been listed as 'noted'.
- The separation of complaints and ICS's. The Chief Executive Officer advised that these are treated separately from a process perspective and this was raised in relation to reporting. In the audit, it was raised that complaints are not reported separately to ICS's, however officers disagree with this finding as separate reports are generated for the Chief Executive Officer. The Chief Executive Officer reminded Elected Members that the audit was on customer service as a whole, not solely ICS's.
- Synergy Softs use, function and optimisation. The Chief Executive Officer advised that officers disagree with the findings in relation to the systems capabilities. Since the audit, Officers confirmed with IT Vision (software provider) that automated replies including the ICS number are not possible. Officer are currently investigating alternative options in terms of software platforms available. The Coordinator Governance / Administration confirmed that officers have since received confirmation in writing from IT Vision that the system is currently unable to perform this function. The Chief Executive Officer further advised that it is not possible with the current system however often a development to the system is possible, subject to Council paying for this which can then be utilised by other local governments.
- A query was put forward as to whether it unusual for officer to disagree on a number of findings of the audit. The Chief Executive Officer advised that this is not unusual and there are only three key







matters which officers do not agree with. It was further advised that timing was an issue from when the report was received and a response provided stating that there was a delay due to officers going on leave / Christmas period. The Chief Executive Officer advised that Council can use the audit to confirm whether it is comfortable with its system, processes and outcomes. If Council is not comfortable, or requires further detail to satisfy itself that the Councils customer service function is operating effectively, it can request staff to provide further evidence or determine actions to confirm this.

11.3 COMMUNITY SAFETY COMMITTEE MEETING HELD ON 16TH FEBRUARY 2018

Clarification was sought in relation to:

- The reference to Sawyers Valley. The Executive Manager Community Services advised that this is an error and will be removed. Since the Forum Meeting, this has been corrected within the Community Safety Committee minutes and Ordinary Council meeting agenda.
- A lot of actions have been included and whether these are being achieved. The Executive Manager Community Services advised that these are being actioned. It was advised that this committee is very proactive and previously achieved most actions within 12-18 months. The Chief Executive Officer advised that a lot of actions are easy to achieve and are ticking along in the background.
- Whether this is a resource hungry plan. The Chief Executive Officer advised that a lot of actions are administrative and many would be occurring in any case. The Executive Manager Community Services also advised that the committee facilitates a lot of actions and programs which are coordinated by external agencies or groups.

12. OFFICER REPORTS

12.1 CEO'S OFFICE

12.1.1 Policy G1.8 - Elected Member and Staff Interactions and Requests for Information

Clarification was sought in relation to:

 Whether there is a need for the policy. The Chief Executive Officer advised that there has not been an issue historically or an apparent need to develop this policy, however it was an action from the Better Practice Review which was undertaken. The Chief Executive Officer







advised that this provides Council with the opportunity to improve and be proactive towards achieving best practice.

- Whether the draft policy is similar to other local governments. The Chief Executive Officer advised that officers have reviewed other local government's policies however these vary, with a number of local governments not having a policy in place.
- Whether there are any occurrences where this policy may have been used in the past. The Chief Executive Officer confirmed that there are no occasions that can be recalled. It was advised that the policy is designed to provide guidance to Elected Members and staff in relation to the process.
- The query was raised in relation to elected member interaction with staff being. The Chief Executive Officer advised that he encourages Elected Members to contact the Executive Manager if it is specific to their service area, rather than go to the CEO directly in the first instance, this is now formally supported in the proposed policy.
- The Chief Executive Officer advised that officers are trying to ensure that the Council is a best practice local government and prefer to take the approach of dealing with a matter prior to an issue arising.
- The wording for section 5.94 under the scope and whether this is applicable to Elected Members or public. It was confirmed that this is for the public however could be altered slightly in order to make this clear. Since the Council Forum Meeting this reference has been updated within the Ordinary Council Meeting agenda.
- Reference to section 5.95 and whether this is applicable as it applies to the public. The Chief Executive Officer advised that this would be reviewed. Since the Council Forum Meeting this reference has been removed and updated within the Ordinary Council Meeting agenda. Advice has been provided to Cr Pollard who raised the query at the meeting, advising of the removal and that this was initially included to support the notion being put forward by that clause, however it is not required.

12.2 ENGINEERING SERVICES

Cr J E G Williams declared an "Impartiality" interest in item 12.2.1 - Perth Adelaide National Highway (Orange Route) - Network Assessment Comment and Endorsement as in its current proposed form the Orange Route will bring heavy vehicle traffic considerably closer to her home and business premises.

12.2.1 Perth Adelaide National Highway (Orange Route) - Network Assessment Comment and Endorsement

Clarification was sought in relation to:

 Whether the proposal is likely to proceed. The Chief Executive Officer advised that it has been discussed in a number of forums at state and







federal government level however the project is a significant cost being approximately \$1.6 billion. The Executive Manager Engineering Services advised that Main Roads WA have been acquiring land over the past 30 years and is more likely than ever to go ahead, however given the scope and cost it would be a significant commitment by both State and Federal Governments.

- Whether there is anything that the officers are not comfortable with. The Executive Manager Engineering Services advised that nothing stands out however have raised with Main Roads WA that the possibility of the route being extended to Northam entrance. This is not detailed in the report or recommendations however.
- Whether the report is different to that provided in October 2017. The Executive Manager Engineering Services advised that there are some minor changes. It was advised that a dual carriage way is proposed and would be able to cater for heavy vehicles up to a Networks 7 to allow these to travel to the metropolitan area.
- How much influence the Council had over the proposal. The Chief Executive Officer advised that this would depend on the rationale for changes and whether Main Roads agreed that there was valid reason or cause for changes.
- What the grading is for heavy vehicles travelling east bound from the western side of the Shire (i.e. Network 7). The Executive Manager Engineering Services took the question on notice. Since the Council Forum meeting it has been confirmed that the RAV7 Network within the







Shire ends at CBH and Yilgarn Ave Road Train Assembly Area. A map of the network is provided below:

Ms Greenough departed the Council Chambers at 6:20pm.

12.3 DEVELOPMENT SERVICES

12.3.1 Request for Reconsideration – Proposed Advertising Sign at Lot 801 (3484) Great Eastern Highway, Copley

Clarification was sought in relation to:

- A typographical error/wording in the last sentence prior to the recommendation. The Chief Executive Officer advised that this is a typographical error. This has been corrected within the Ordinary Council meeting agenda accordingly.
- The support provided by Main Roads WA for the existing sign and non-support for this application. The Executive Manager Development Services and Manager of Planning Services confirmed Main Roads WA's position in relation to the signage applications. It was advised that the written advice provided by Main Roads WA can be provided. This has been included within these Notes as Attachment 1 and 2. The Chief Executive Officer provided some clarification in respect to why Main Roads WA position had changed due to the crash data now available. It was further advised that the officer's recommendation is heavily based on Main Roads WA advice given it is their area of expertise. It was advised that it would not be worth consulting with them if their comments were not taken on board. The Manager of Planning Services further advised that increased signage may cause an over-proliferation of advertisements on the property and the broader locality causing a 'signage precinct' which will impact the amenity of the area.
- Whether the previous application was a variation of policy. The Executive Manager Development Services confirmed that the existing sign was a variation of policy due to being LED.
- Whether the tree referenced has been approved for removal. The Executive Manager Engineering Services advised that this would be subject to an application with Main Roads WA and officers are unsure whether this has been approved.
- Whether it would require an application if the rear side of the existing sign is used. The Chief Executive Officer advised that the angle of the existing sign would not allow for this, however could be argued in respect to whether it is a 'new' sign. It was further advised that if an additional structure is erected, it would be considered as a new sign and therefore require development approval.

Ms Greenough returned to the Council Chambers at 6:23pm.

One (1) member of the Gallery departed the Council Chambers at 6:28pm.





Shire of Northam Heritage. Commerce and Lifestyle

Attachment 1

Main Roads WA - Support for existing sign

| From: | HARTLEY-WEST Janet (NM) |
|----------|---------------------------------------------------------------------------------|
| Sent: | Friday, 8 September 2017 9:38 AM |
| To: | Kobus Nieuwoudt; Chadd Hunt |
| Subject: | 171299 - DVC Revised Report re. GEH Copley Review Lot 801 Great Eastern Highway |
| | Advertising Sign application |

Chadd and Kobus

Main Roads has reviewed the revised report from DVC Consultants in relation to the proposed advertising sign to be located at SLK 58.6 and offers the following comments.

Main Roads is prepared to support the application with the following conditions: As previously mentioned Main Roads is looking at road realignment and improvements in this area. Should the improvements affect the location of the sign it will be at the applicants cost and responsibility to remove and/or relocate the sign.

The sign will need to meet Main Roads Policy and Guidelines for Advertising Signs conditions in relation to luminance, transition and dwell time.

As previously discussed and highlighted in the revised report the actual crash rate has been calculated as 700 and is just under the average and critical crash rates of 731.6 and 733.5. Should the actual accident rate increase in the future Main Roads may remove its support for the advertising sign at this location.

Cheers Janet





Shire of Northam

Attachment 2

Main Roads WA - Advice not supporting the application

| From: | HARTLEY-WEST Janet (NM) |
|----------|------------------------------------------------------------------------|
| Sent: | Friday, 1 December 2017 9:20 AM |
| To: | Chadd Hunt |
| Cc: | Clinton Kleynhans |
| Subject: | 173678 - RE: Proposed Advertising Sign - Great Eastern Highway, Copley |

Chadd

Main Roads WA has reviewed the attached application for a second advertising sign located in Lot 801 (3484) Great Eastern Highway, Copley.

Main Roads does not support the installation of the proposed advertising sign for the following reasons:

- The accident history within 1km either side of the proposed location SLK 58.67 contains a total of 7 reported accidents including 1 Fatal, 1 Medical, 3 Property Damage only Major and 2 Property Damage Minor. The crash rate for this location calculated as per Appendix C of Main Roads Policy and Application Guidelines for Advertising Signs exceeds the average and critical crash rates for this section of highway.
- 2. Main Roads has confirmed with the applicant/land owner that they intend to replace the boundary fence along the boundary adjacent to Great Eastern Highway. This will more than likely involve the removal of the trees in the road reserve. The application for the second sign is to have the static sign located 80m north east of an existing sign because of the trees. As the trees are likely to be removed this will result in two signs within 80m of each other and does not meet the spacing requirements of Main Roads Policy

Please note that this sign application is amended to actually be back to back to the current sign and therefore located at SLK 58.6, the accident records now show 8 accidents within 1km of the sign including 1 Fatal and 1 medical pushing the existing crash rate above the average and critical crash rates as per MRWA policy. This location will be refused as well for the additional sign.

As discussed, last Friday between you, myself, Gren and Clinton we have taken this matter regarding the change in accident records up with the Manager Road Safety and a few others in Head Office. They are investigating how the change has occurred. They also advised that we need to assess the new application as a separate matter and use the accident records as recorded, therefore this application is not supported as it does not meet MRWA Crash Rate policy.

Main Roads has received a number of verbal complaints regarding the brightness of the existing sign. Would you please follow up with the sign owner for written confirmation that the sign is compliant with Main Roads Policy Appendix B Luminance and Illumination of Electronic Advertising signs. We need confirmation of the maximum luminance and that it complies with the specified levels particularly the commissioning levels.

Regards Janet







12.3.2 Proposed Change of Use to Restaurant – Tenancy 27, Northam Boulevard, 117 Fitzgerald Street, Northam

Clarification was sought in relation to:

• The location of the site subject to the item. The Chief Executive Officer advised that this is T27 and is demonstrated on the revised plan within the attachments.

12.3.3 Proposed Granny Flat at 78 Vivian St, Grass Valley

There were no questions or clarifications raised in relation to this item.

12.3.4 Application for Development Approval for Extensions to a Non-Conforming Use ('Single house') at Lot 87 (53) Hovea Crescent, Wundowie

Clarification was sought in relation to:

- The zoning and use of the land. The Manager Planning Services clarified that the use of the land must not cease for more than six months in order for it to continue as that non-confirming use. If this occurs, it must then be used in accordance with the zoning of the land within the Local Planning Scheme No. 6. It was further queried that if it was not occupied as a house for more than this time, whether it was permitted to continue as a residential use. The Manager Planning Services advised that this is difficult to prove and is much easier when dealing with commercial matters.
- Whether any submissions were received. The Manager Planning Services confirmed that no submissions were received. This has been updated within the Ordinary Council meeting agenda accordingly.

Mr Nieuwoudt departed the Council Chambers at 6:45pm.

12.4 CORPORATE SERVICES

Cr C L Davidson declared a "Proximity" interest in item 12.4.1 - Accounts & Statements of Accounts – February 2018 as invoice 782 for gate located next to 16 and 19 Brown Road which is currently owned by him and next to his two properties.

The Chief Executive Officer advised that although a proximity interest is declared, Cr Davidson is not required to leave the meeting and can participate under section 5.63 of the Local Government Act 1995:

5.63 Some interests need not be disclosed





| Council Forum Meeting Notes | |
|-----------------------------|--|
| 14 March 2018 | |



- S21 (b) Local Government (Administration) Regulations

an interest (not being an interest referred to in section 5.63(1)) relating to the payment by the local government of money that the local government is legally obliged to pay;

12.4.1 Accounts & Statements of Accounts – February 2018

There were no questions or clarifications raised in relation to this item.

The following queries were raised and responded to prior to the Forum meeting:

| Reference | \$ | Details Reference | Question | Query By | Answer |
|-----------|---------|----------------------------------------------|-----------------------------------------------|------------|------------------------------------------------------------------------------------------------------------------------------------------------------------------------------------------------------------------------------------------------------------------|
| 28944 | 3500.00 | Freshstart sausage sizzle - Aust Day | Quoted? Value for money? 1000 @ \$3.50? | Cr Pollard | Yes. The cost was to supply ingredients and cater for 500 x sausage sizzle and 500 x burgers |
| 28951 | 1650.00 | Training for 4 staff incl. Bev and Anast. | Bev and Anastasia | Cr Pollard | No, in total there was five staff, Bev, Anastasia, Vic, Kim and Nicole. |
| | 1100.00 | Training for 2 staff incl. Bev and Anast. | repeated? | | |
| 28953 | 3839.00 | J & A Builders - Amplimesh door repair | Value for money? | Cr Pollard | Market Value, works where for the replacement of the Amplimesh screen door (\$1,150) and replacement of chainlink fencing due to a break in, insurance claim pending |
| 28980 | 2562.00 | Perth Amusements - Aust Day | Value for money? | Cr Pollard | Yes. 3 quotes were received. Supplied were: 3 x amusement rides for 5 hours, associated staff to operate and manage rides, generator to supply power for the rides. Traditionally there is a surcharge levied for Public Holidays. |





| Reference | \$ | Details Reference | Question | Query By | Answer |
|-----------|-----------|--------------------------------------------|----------------------------------------------------------------------|------------|--------------------------------------------------------------------------------------------------------------------------------------------------------------------------------------------------------------------------|
| 29023 | 1080.00 | Perth facepainting - Aust Day | Value for money? | Cr Pollard | Yes. This is standard rate for provision of these services. As a local supplier, additional costs for travel have not been incurred. |
| 29034 | 2390.00 | OSH training - 2 staff | Value for money? | Cr Pollard | Yes, market rates. |
| 29044 | 5114.00 | Ballooning plinth | Value for money? | Cr Pollard | Yes. Based on quotes received.3 quotes were requested. 2 received. This was the cheapest quote, and they are a local supplier. |
| 29072 | 6270.00 | 3 Marri trees "inside fenceline" | In Tamma Road Reserve? If adjacent property, on charged? | Cr Pollard | These trees needed to be removed to construct a drainage easement through private property. |
| 29074 | 731.50 | Andy's - replace washing machine tap | \$\$ | Cr Pollard | Total works related with this invoice included, replace washing machine taps and reseat and replace taps to shower at Kuringal unit and repairs to cistern flush at Wundowie toilets |
| 29081 | 2497.00 | Fuel load reductions - various | Invoiced to landowners? | Cr Pollard | Correct, as part of the firebreak infringement process |
| 29086 | 6524.85 | Replace driveway 15 Mitchell Ave | Why? Invoiced to landowner? | Cr Pollard | Crossover had been damaged due to stormwater entering from the road, due to the change in profile of the new footpath the existing crossover had to be modified. Resident to contribute \$2,000. |
| | 1581.25 | Crossover Lobelia | Ditto | Cr Pollard | Shire included in footpath works, agreement by Resident that crossover policy to apply for cost sharing. |
| 34897 | 5178.44 | Standpipe water use Bakers Hill | On charged or all firefighting use? | Cr Pollard | Some on charged, some BFB, some roadworks. |
| EFT28953 | 9/02/2018 | J & A Building Pty Ltd | What is Amplimesh and where is this door? | Cr Antonio | Amplimesh is the new solid security door material, the damage occurred through a break-in at the Northam SES. |

Page | 20





| Reference | \$ | Details Reference | Question | Query By | Answer |
|-----------|------------|-------------------------------------------|-------------------------------------------------------------------------------|------------|---------------------------------------------------------------------------------------------------------------|
| EFT28942 | 9/02/2018 | Fire Mitigation Services | Is this sort of cost charged back to Ratepayers? | Cr Antonio | No, this is part of the grant we received to undertake fuel reduction works throughout the Shire. |
| EFT29014 | 16/02/2018 | Austral Mercantile Collections Pty Ltd | What amount of rates recovered would this sort of fee generate | Cr Antonio | 34 properties with the majority of charges levied ranging from \$600 to \$700. |
| EFT29131 | 23/02/2018 | Officeworks Superstores P/L | Could these sort of items be purchased locally? | Cr Antonio | No not in this case, however all stationary that can be purchased locally is. |

12.4.2 Financial Statement for the period ending 31st January 2018

There were no questions or clarifications raised in relation to this item.

The following queries were raised and responded to prior to the Forum meeting:

| Details Reference | Question | Query By | Answer |
|--------------------------------------------------|------------------------------------------------------------------------------------------------------------------------------------------------------------------------------|------------|-----------------------------------------------------------------------------------------------------------------------------------------------------------------------------------------------------------------------------------------------------------------------------------------------------------------------------------------------|
| Purchase freehold land Boulevard | Cost ytd \$20k plus paid Feb \$175k. Budget \$175k so overspend by \$20k? | Cr Pollard | No, the 20k was the deposit for the land plus the survey costs, total payment for the land is 175k, the 175k payment in February included GST, additional costs related to the survey of the land have been incurred over adopted budget, however this will be reimbursed by the purchaser as per the contract (\$4,450) |
| Revenue - Health | Why is health income under budget? | Cr Antonio | Lower than anticipated reimbursements due to health fines and works orders (offset reduced expenditure) |
| Expenditure Items under budget | Note comments about many. Items under budget, mostly due to timing. If these were brought into account on time, would expenditure be over or under budget. | Cr Antonio | If these items had been brought to account I would expect that we would be close to YTD budget |
| Depreciation of Assets. Purchase of Assets | What has caused the difference in these two items? | Cr Antonio | The 2016/17 Fair value adjustments increased the value of Buildings pushing up depreciation, increases to BFB plant and equipment and new buildings have also pushed up depreciation |
| Net Current Assets YTD | What has caused the big difference in YTD? | Cr Antonio | Predominantly lower than anticipated expenditure on capital works YTD |
| C/fwd. road items | Are these likely to occur this year? | Cr Antonio | At this stage all the C/fwd road jobs are expected to be completed this financial year |







Cr A J Mencshelyi declared an "Impartiality" interest in item 12.4.3 -Outstanding Debt, Railways Football Club as he knows the Treasurer of the Club and has discussed the debt issue while he has been a customer in his business. The extent of his interest is minimal and is seeking to participate in the matter under section 5.68 of the Act.

Cr C R Antonio declared an "Impartiality" interest in item 12.4.3 - Outstanding Debt, Railways Football Club as the Executives of Railways Football Club are known to him. He is distantly related to the author of the email from Railways Football Club.

12.4.3 Outstanding Debt, Railways Football Club

The Executive Manager Corporate Services advised that it is likely that this item would be withdrawn as a result of recent discussions with the Club which indicated that they would be entering into a payment arrangement.

Clarification was sought in relation to:

- Whether the fees were the same and paid by Federals Football Club. The Executive Manager Corporate Services advised that the fees were the same and paid in full.
- Whether any letters were sent regarding the debt or only invoices and notices. The Executive Manager Corporate Services advised that he has had numerous conversations and meetings with the club and is his understanding that the lines of communication have been open.
- Which year's fees had been paid. The Executive Manager Corporate Services advised that the fees were paid up to 2013 and for the 2015 season. Some background was provided in relation to the invoicing and fees as outlined within the report. The Executive Manager Corporate Services advised that officers cannot find any objection on file to the fees or any valid reason for not paying these.
- The amount charged and the previous fee prior to moving to Henry Street Oval/Recreation Centre. The Chief Executive Officer advised that Council resolved on 19th December 2012 to charge \$7,000 each year which would be reviewed annually. It is understood that this fee was similar to the amount charged when they were located at Jubilee Pavilion.

12.4.4 Proposed Dogs Amendment Local Law 2018

There were no questions or clarifications raised in relation to this item.

12.4.5 Extractive Industries Amendment Local Law 2017

Clarification was sought in relation to:







| Council | Forum | Meeting Notes | |
|---------|--------|---------------|--|
| 14 Marc | h 2018 | | |



• Whether this should be referenced as 2017 or 2018 local law. The Executive Manager Corporate Services advised that this should be 2018. This has since been updated within the Ordinary Council meeting agenda accordingly.

12.5 COMMUNITY SERVICES

Nil.

One (1) member of the Gallery departed the Council Chambers at 6:56pm.

The Shire President advised that there would be a short intermission.

The meeting reconvened at 6:58pm.

Ms Greenough entered the meeting at 6:59pm.

13. MATTERS BEHIND CLOSED DOORS

13.1 Proposed Purchase of Lot 1 Great Eastern Highway, Northam

One (1) member of the Gallery returned to the Council Chambers at 7:05pm.

14. MOTIONS OF WHICH PREVIOUS NOTICE HAS BEEN GIVEN

Nil.

15. URGENT BUSINESS APPROVED BY PERSON PRESIDING OR BY DECISION

Nil.

16. DECLARATION OF CLOSURE

The Shire President, Cr C R Antonio declared the meeting closed at 7:06pm.





9.3 NOTES FROM THE COUNCIL STRATEGIC COUNCIL MEETING HELD 28TH FEBRUARY 2018

RECOMMENDATION / COUNCIL DECISION

Minute No: C.3292

Moved: Cr Pollard Seconded: Cr Ryan

That Council receive the notes from the Strategic Council meeting held Wednesday, 28th February 2018.

CARRIED 9/0

10. ITEMS BROUGHT FORWARD FOR THE CONVENIENCE OF THOSE IN THE PUBLIC GALLERY

Nil.

11. REPORTS OF COMMITTEE MEETINGS

Cr C R Antonio declared an "Impartiality" interest in item 11.1 - Art Collection Committee Meeting Held on 15th February 2018 as one of the portraits is of his father, D R Antonio. One of the portraits is of his uncle, A J Antonio. Impartial as the gentleman in the photos are his relatives.

11.1 ART COLLECTION COMMITTEE MEETING HELD ON 15TH FEBRUARY 2018

Receipt of Minutes:

RECOMMENDATION / COUNCIL DECISION

Minute No: C.3293

Moved: Cr Della Seconded: Cr Mencshelyi

That Council receive the minutes from the Art Collection Committee meeting held Thursday, 15th February 2018.

CARRIED 8/1



Cr Pollard indicated that he would like to move that the minutes be noted rather than received. The Chief Executive Officer provided some clarification advising that this achieves the same outcome. It was advised that if there were concerns with the accuracy of the minutes this would be addressed at the next committee meeting. The process was clarified and it was advised that there are two elements when considering outcomes from committee meetings, the first element is receiving the minutes and the second element is considering this recommendations to Council from the meeting where the Council will make a decision in relation to these.

Adoption of Recommendations:

RECOMMENDATION

That Council:

- 1. Endorse the Art Collection Policy;
- 2. Dispose of the original photographic portraits from Attachment 2 as per its deaccessioning procedure with subject to the provision of Section 3.58 of the Local Government Act; and
- 3. Amend the Terms of Reference to give the Art Collection Committee the means to manage the display of the Art Collection.

Cr Pollard advised that he wished to move an alternative motion due to:

- The changes made to the Terms of Reference are not believed to be reflective of the intent. It was understood that these would be amended to expand on and include the management of art more broadly; and
- Further discussion was required in relation to the Art Collection Policy to distinguish between policy and procedure.

MOTION / COUNCIL DECISION

Minute No: C.3294

Moved: Cr Pollard Seconded: Cr Mencshelyi

That Council dispose of the original photographic portraits from Attachment 2 as per its deaccessioning procedure with subject to the provision of Section 3.58 of the Local Government Act.

CARRIED 8/1



Attachment 1



Shire of Northam Heritage, Commerce and Lifestyle

Shire of Northam

Minutes

ART COLLECTION COMMITTEE 15 February 2018







DISCLAIMER

This agenda has yet to be dealt with by the Council. The Recommendations shown at the foot of each item have yet to be considered by the Council and are not to be interpreted as being the position of the Council. The minutes of the meeting held to discuss this agenda should be read to ascertain the decision of the Council.

In certain circumstances members of the public are not entitled to inspect material, which in the opinion of the Chief Executive Officer is confidential, and relates to a meeting or a part of a meeting that is likely to be closed to members of the public.

No responsibility whatsoever is implied or accepted by the Shire of Northam for any act, omission, statement or intimation occurring during Council or Committee meetings.

The Shire of Northam disclaims any liability for any loss whatsoever and howsoever caused arising out of reliance by any person or legal entity on any such act, omission or statement of intimation occurring during Council or Committee meetings.

Any person or legal entity who acts or fails to act in reliance upon any statement, act or omission made in a Council or Committee meeting does so at that person's or legal entity's own risk.

In particular and without derogating in any way from the broad disclaimer above, in any discussion regarding any planning application or application for a licence, any statement or intimation of approval made by any member or Officer of the Shire of Northam during the course of any meeting is not intended to be and is not taken as notice of approval from the Shire of Northam.

The Shire of Northam advises that anyone who has any application lodged with the Shire of Northam must obtain and should only rely on <u>WRITTEN CONFIRMATION</u> of the outcome of the application and any conditions attaching to the decision made by the Shire of Northam in respect of the application.

The Shire of Northam advises that any plans or documents contained within this agenda may be subject to copyright law provisions (*Copyright Act 1968*, as amended) and that the express permission of the copyright owner(s) should be sought prior to their reproduction. It should be noted that copyright owners are entitled to take legal action against any persons who infringe their copyright. A reproduction of material that is protected by copyright may represent a copyright infringement.







Contents

| 1. | DECLARATION OF OPENING4 |
|----|-----------------------------------------------------------------------------------------------------------------------------------------|
| 2. | ATTENDANCE4 |
| | 2.1 APOLOGIES |
| | 2.2 APPROVED LEAVE OF ABSENCE |
| З. | DISCLOSURE OF INTERESTS |
| 4. | ELECTION OF A PRESIDING MEMBER |
| 5. | CONFIRMATION OF MINUTES |
| | 5.1 COMMITTEE MEETING HELD THURSDAY 28 SEPTEMBER 2017 |
| 6. | COMMITTEE REPORTS |
| | 6.1 ART COLLECTION POLICY |
| | 6.2 COUNCILLOR PORTRAITS |
| | With the portraits now in digital format, Officers can now take action to display or dispose of the portraits as the Committee sees fit |
| | The process of deaccessioning the original pieces should be revisited once the Art Collections Policy has been formally endorsed16 |
| | 6.3 UPDATE OF THE TERMS OF REFERENCE |
| 7. | URGENT BUSINESS APPROVED BY PERSON PRESIDING OR BY DECISION . 23 |
| 8. | DATE OF NEXT MEETING |
| 9. | DECLARATION OF CLOSURE |







1. DECLARATION OF OPENING

Mr Ross Rayson declared the meeting open at 4.05pm

2. ATTENDANCE

Committee:

Cr Julie Williams Cr Steven Pollard Ms Trish Hamilton Mr Michael Letch

Staff:

Ross Rayson Jaime Hawkins Brooke Evans

2.1 APOLOGIES

Cr Michael Ryan Anita Franklin

2.2 APPROVED LEAVE OF ABSENCE

3. DISCLOSURE OF INTERESTS

| ltem Name | Item No. | Name | Type of Interest | Nature of Interest |
|----------------------|----------|---------------|---------------------|-----------------------------------------|
| Councillor Portraits | 6.2 | Michael Letch | Impartiality | One of the portraits was of his father. |

4. ELECTION OF A PRESIDING MEMBER

In accordance with section 5.12 of the Local Government Act 1995. The members of a committee are to elect a presiding member from amongst themselves in accordance with Schedule 2.3, Division 1.

The members of a committee may elect a deputy presiding member from amongst themselves but any such election is to be in accordance with Schedule 2.3, Division 2.

Should the presiding member not be available or is unable or unwilling to perform the functions of presiding member, then the deputy presiding member, if any, may perform the functions of presiding member.

Two nominations were received to elect Cr Steven Pollard as the Presiding Member. Cr Steven Pollard accepted the nomination. No Deputy Presiding Member was elected.









5. CONFIRMATION OF MINUTES

5.1 COMMITTEE MEETING HELD THURSDAY 28 SEPTEMBER 2017

COMMITTEE DECISION

Minute No: AR 075

Moved: Mr Michael Letch Seconded: Ms Trish Hamilton

That Council receive the minutes from the Art Collection Committee meeting held Thursday, 28 September 2017 as a true and correct record of that meeting.

CARRIED 5/0









6. COMMITTEE REPORTS

6.1 ART COLLECTION POLICY

| Address: | |
|-----------------------------|---------------------------------------------------|
| Owner: | Shire of Northam |
| File Reference: | |
| Reporting Officer: | Jaime Hawkins, Community Development Officer |
| Responsible Officer: | Ross Rayson, Executive Manager Community Services |
| Voting Requirement | Simple Majority |

BRIEF

Council officers are wishing to develop Policies and Procedures in order to provide a clear direction for the Shire of Northam's Art Collection development and management.

ATTACHMENTS

Attachment 1:Draft Art Collections PolicyAttachment 2:Draft Art Collections Procedures

BACKGROUND / DETAILS

The Art Collection Committee previously engaged in discussions regarding reviewing the collection and disposing of some pieces.

Shire Officers researched deaccessioning and disposal processes, including statutory and ethical considerations. The findings of this research led Officers to conclude that a Collection Management Policy should be developed and endorsed by the Art Collection Committee and Council.

Officers have developed a draft Art Collection Policy for consideration of the Arts Collection Committee. Additionally, draft Art Collection Procedures outlining processes on conservation, acquisition, donations, bequests, deaccession and disposal of artwork, have also been developed. These Procedures comply with all current regulations, as well as national and international codes of ethics, and regularly updated accordingly.

The draft policy is at attachment A. The Art Collection Management procedure is attached at Attachment B for information.

CONSIDERATIONS

Strategic Community / Corporate Business Plan Theme Area 2 Community Well Being







| ART COLLECTION COMMITTEE Meeting Minute | es |
|-----------------------------------------|----|
| 15 February 2018 | |



| Outcome 2.2 | There are a variety of recreation and leisure activities for all |
|---------------|------------------------------------------------------------------|
| | ages, across the Shire of Northam |
| Theme Area 6: | Governance and Leadership |
| Outcome 6.3: | The Shire of Northam council is a sustainable, responsive, |
| | innovative and transparent organisation. |

Financial / Resource Implications

Council has an annual budget allocation for the ongoing management and maintenance of the art collection.

Legislative Compliance

N/A

Policy Implications N/A

Stakeholder Engagement / Consultation

N/A

Risk Implications

N/A

OFFICER'S COMMENT

The adoption of the draft Policy for the management of the Shire of Northam Art Collection will assist the Committee and Officers through the provision of clear direction and to ensure continuity of management of the Collection and transition between future committee members and officers.

The Draft Procedures are in keeping with current national and international codes of ethics, particularly in relation to deaccession and disposal of artwork.

DISCUSSION

The Committee raised their concerns with the Policy that had been circulated to the Committee via email prior to the meeting.

 The term 'memorabilia': the Shire of Northam's Art Collection does not include any memorabilia. This is a term relevant to the Historical Society rather than the Art Collection.

Mr Ross Rayson advised that at present this was correct, however for the purpose of the policy, at some point in time, memorabilia may come under the Council care.







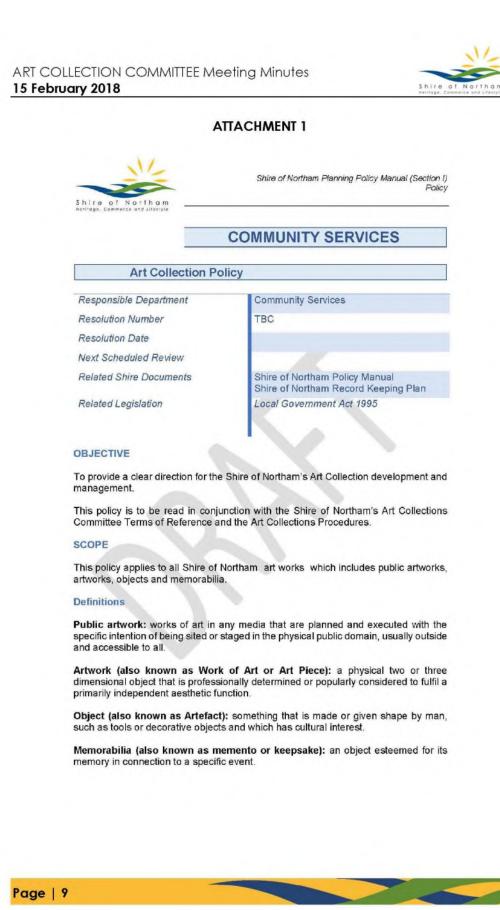
- Spelling mistakes need to be corrected.
- 'Council holds the Art Collection in trust for the community.' The words 'in trust' should be removed from this sentence as this is not correct.
- Throughout the Policy the singular and plural of Art Collection is used. This should be consistent throughout and it was agreed that is should be referred to as singular.
- The definition of 'deaccession' should be added to the Policy.

Mr Ross Rayson advised that the discussed changes would be made.

| COMMITTEE | DECISION | |
|--------------|------------------------------------|-------------|
| Minute No: | AR 076 | |
| Moved: | Cr Julie Williams | |
| Seconded: | Ms Trish Hamilton | |
| That Council | endorse the Art Collection Policy. | |
| | | CARRIED 5/0 |

















Council holds the Art Collection in trust for the community. Council is responsible for the proper stewardship of this valuable asset and will provide maximum exposure, utilisation and benefits for the community and Council.

Council will maintain the Shire of Northam Art Collections Committee, subject to the Terms of Reference. As per the Terms of Reference the Shire of Northam Art Collections Committee will report to Council and make appropriate advice and recommendations in accordance to the Art Collections Procedures. These procedures cover:

- Conservation and Management
- Acquisition and Development
- Donations and Bequests
- Deaccession and Disposal
- Loans
- Public Access, Display and Exhibitions
- Public Art
- · Objects and Memorabilia







ATTACHMENT 2

Shire of Northam Art Collection Procedures

- 1. Conservation and Management
 - The collection will be managed and documented by appropriately qualified staff.
 - b. Council will seek community and industry expertise to advise on the management of the collection. This expertise will be harnessed through the Shire of Northam Art Collections Committee, and other recognised visual arts, museum, and educational organisations.
 - c. The Shire of Northam Art Collections Committee will provide a report to Council on the valuation, insurance, conservation and maintenance of the collection. This report will make recommendations for budget allocation and conservation.
 - d. Budget allocations for the care and maintenance of the art collection will be in line with general asset management strategies and will be developed in consultation with these directives.
 - All works on display, in storage, in transit and on loan will be appropriately insured.
 - f. Public artwork and art on display will be accompanied by appropriate signage that acknowledges the artist and the name of the work.
- 2. Acquisition and Development
 - a. New acquisitions will consolidate the existing selection.
 - The Shire of Northam will not be bound to acquire any artwork or accept any donations.
 - c. All acquisitions will be made on the advice and recommendation of the Shire of Northam Art Collections Committee.
 - New acquisitions will primarily be from emerging and established artists living and working in the Shire of Northam and surrounding districts.
 - Consideration will be given to public safety, display, storage, conservation and transport issues of a potential acquisition.
 - f. Artwork acquisition and donation, including public art will be
 - considered based on the following criteria:
 - i. Excellence quality of design and execution based on conceptual rationale and innovation;
 - ii. Diversity range of media catering to a diverse audience;
 - iii. Originality essence of artwork not copying an existing one;
 - iv. Feasibility affordability and long-term cultural value or investment potential;
 - v. Location appropriateness of the work to the chosen site including integration with landscaping and architecture;
 - vi. Conservation durability, robustness and ongoing maintenance requirements;







- vii. Interpretation works that reflect the Shire's history, culture or sense of place;
- viii. Public safety ensuring there is no unacceptable level of risk associated with any public art proposal;
- ix. Useful life ephemeral or permanent;
- x. Interaction encourages audience participation.
- g. The following themes will be the main focus for future direction of the collection. Priority acquisition will be given to filling "gaps" in the collection to ensure a comprehensive body of work across these themes.
 - i. Shire of Northam natural and built environment;
 - ii. Shire of Northam heritage;
- Recommendations for the purchase of artwork can be made by Council, Chief Executive Officer, Executive Manager of Community Services and the Shire of Northam Art Collections Committee.
- The Chief Executive Officer or Executive Manager of Community Services may approve the purchase of acquisitions of artworks within the available adopted budget funds, after consultation with the Shire of Northam Art Collections Committee.
- j. The winning artwork from the Shire of Northam Art Award will be acquisitioned. Acquisitions of other artworks from the art award and exhibition will be made in accordance to Procedure 2.
- 3. Donations and Bequests
 - a. Every effort should be made to encourage gifts of works to enhance the Council's collection consistent with these procedures.
 - b. At the time of acquisition the costs associated with conservation, restoration, preparation, presentation and storage will be estimated and considered as part of the cost of acquiring the work.
 - c. Conditional gifts will be discouraged, and other than in exceptional circumstances, donors of works of art will relinquish all rights, except copyright, to the object, if the donor is the copyright holder.
- 4. Deaccession and Disposal
 - The Shire of Northam retains the right to dispose of artworks if they are deemed unsuitable at any stage.
 - b. Recommendations for the disposal of any artwork will be the
 - responsibility of the Shire of Northam Art Collections Committee. c. Work will be deaccessioned in accordance with section 3.58 of the Local Government Act 1995 – Disposing of Property.
 - Works will be considered for deaccessioning and disposal based on the following Criteria:
 - The artwork is in poor condition or damaged beyond reasonable repair;
 - Do not meet the requirements of Procedure 2. Acquisition and Development;
 - iii. The artwork is a duplicate;
 - iv. The artwork can no longer be suitably stored by the Council;









- The item should be returned to the Aboriginal, Torres Strait or other community group from which it came;
- vi. The original owner/donor's relative has proven legal title to it.
- Where a work has been nominated for removal from the Art Collection it will be fully documented before disposal including:
 - Accession number (if one exists) and description;
 - Provenance;
 - Advice of legal status of the object;
 - Reason for deaccession;
 - Value:
 - Any additional information from advisors.
- f. The method of disposal of the artwork will be attempted in the following order:
 - Return the work to the donor, or the donor's nearest living relative;
 - ii. Transfer the object to another not for profit collecting institution;
 - iii. Exchange with another not for profit collecting institution;
 - iv. Selling at a public auction;
 - v. Destroying the artwork if beyond preservation.
- g. Procedure 4.f.iv. will only be applied after the Council can demonstrate that it has offered the deaccessioned artwork to the donor and/or other collecting institutions.
- h. In the event of procedure 4.f.iv, being applied, members of the Shire of Northam Art Collections Committee, Council, the Chief Executive Officer and the Executive Manager of Community Services should not be allowed to purchase deaccessioned works.
- Where the works have been offered for sale, the funds obtained are to be employed to purchase future acquisitions.
- 5. Loans
 - a. The Shire of Northam will not accept permanent or indefinite loans, inwards or outwards.
 - b. All loans will be for a fixed time and will be documented on a loans register.
 - c. A Memorandum of Understanding will be drawn up between the Shire of Northam and the party wishing to loan the work to or from the Shire, outlining the terms and responsibilities of the loan.
 - Costs associated with transport and installation of the artwork will be the responsibility of the lender.
 - e. All loans are to be insured and properly cared for in keeping with the standards outlined in these procedures.
- 6. Public Access, Display and Exhibitions
 - The collection will be documented and information made available to the public.
 - b. The collection will be exposed to as wide an audience as possible, and this may encompass the use of temporary displays in appropriate public places, including Council buildings and facilities.







- c. The possibility of work from the collection being included in travelling exhibitions will be considered subject to appropriate loan agreements being reached as per procedure 5.
- d. Display of artwork in Council buildings and facilities is at the discretion of the Shire of Northam Art Collections Committee.

7. Public Art

- Artwork commissioned or acquired for the outdoors, such as a sculpture or built form, will be included as part of the Shire of Northam Art Collection.
- b. Public art sites should be significant or strategically important public places, with visibility and/or accessibility and the site must be in public ownership. Sites that may be selected should be:
 - Highly visible to the community
 - Places of high pedestrian activity
 - Places of high recreational activity
 - Places of civic importance and/or cultural significance.
- Public art will be acquired either by acquisition, commission or bequest.
- d. Public artworks are to be robust in nature, needing minimal maintenance over the first 10 year period, except where a temporary installation work is specifically commissioned.
- 8. Objects and Memorabilia
 - a. The Shire of Northam Art Collection will encompass relevant heritage objects and memorabilia material, a repository for unique and significant resources relating to the natural and social environment within the Shire of Northam.
 - b. The function of the collection for objects and memorabilia is to allow interpretation of a regional resource to promote education, enjoyment and community participation.







6.2 COUNCILLOR PORTRAITS

| Address: | |
|-----------------------------|---------------------------------------------------|
| Owner: | Shire of Northam |
| File Reference: | |
| Reporting Officer: | Ross Rayson, Executive Manager Community Services |
| Responsible Officer: | Ross Rayson, Executive Manager Community Services |
| Voting Requirement | Simple Majority |

BRIEF

The Arts Collection Committee wish to reach a conclusion on the method of display of past Councillor Portraits. With the view to deaccession the original individual portraits.

ATTACHMENTS

| Attachment 1: | Thumbnail p | hotographs | of past | Councillor | Portraits |
|---------------|----------------------------------------------|------------|---------|---------------|-------------|
| Attachment 2: | (to be provide List of the pho Gallery | | | the Councillo | r Portraits |

BACKGROUND / DETAILS

The display of Councillor Portraits was tabled at an Arts Collection Meeting on 5 May 2016. It was suggested that the portraits be scaled down and displayed in one frame, and then a decision be made regarding the original pieces.

The original portraits have since been photographed to high resolution, excluding one which remains missing. These digital images of the portraits are now in the possession of the Shire of Northam.

Previous suggestions of what to do with the original pieces include gifting the portraits to the family of the Councillor or donating them to Main Roads for their historical records.

CONSIDERATIONS

Strategic Community / Corporate Business Plan

| Theme Area 2 | Community Well Being |
|---------------|------------------------------------------------------------------|
| Outcome 2.2 | There are a variety of recreation and leisure activities for all |
| | ages, across the Shire of Northam |
| Theme Area 6: | Governance and Leadership |
| Outcome 6.3: | The Shire of Northam council is a sustainable, responsive, |
| | innovative and transparent organisation. |







Financial / Resource Implications

There is a budget allocation for the management of the art collection Legislative Compliance N/A

Policy Implications N/A

Stakeholder Engagement / Consultation

N/A

Risk Implications

N/A

OFFICER'S COMMENT

With the portraits now in digital format, Officers can now take action to display or dispose of the portraits as the Committee sees fit.

The process of deaccessioning the original pieces should be revisited once the Art Collections Policy has been formally endorsed.

Officers are recommending that the portraits be disposed of. Previous suggestions for this included gifting the portraits to the family of the Councillor/s or donating them to Main Roads for their historical records.

DISCUSSION

Mr Ross Rayson advised that all but one item of the Councillor Portraits Gallery have been located. An additional item has been added to the list provided; a portrait of Mr Doug Morgan. All the portraits have been photographed and will be framed together.

A number of the portraits are in poor condition and will have to be repaired. It is yet to be determined whether these items should be part of the state archives.

It is planned that the portraits will be returned to the families.

Cr Steven Pollard advised that there is a procedure outlined in Section 3.58 of the Local Government Act for disposing of property, this will determine the way in which the portraits will be deaccessioned.





| COMMITTEE | DECISION |
|--------------|----------------------------------------------------------------------------------------|
| Minute No: | AR 077 |
| Moved: | Mr Ross Rayson |
| Seconded: | Mr Michael Letch |
| That Council | dispose of the original photographic portraits from Attachmer |
| | eaccessioning procedure with subject to the provision of Sectio cal Government Act. |
| I | CARRIED 5/ |







ATTACHMENT 1







ART COLLECTION COMMITTEE Meeting Minutes 15 February 2018 **ATTACHMENT 2** Minute: AR.044 Moved: Ms Anne Ashman Seconded: Cr Ulo Rumjantsev That the photographing of the images listed below be undertaken at a cost of \$35.00 per image, totalling a cost of \$560.00. 1. Herbert William Hancock esq by C.M. Nixon (Northam), Not Dated Charles Edward Dempster esq by C.M. Nixon (Northam), Not Dated
 David Thomas Morrell esq 1900-1907 C.M. Nixon (Northam) 4. Patrick O'Driscoll esq 1921-1924 by C.M. Nixon (Northam) 5. John Michael Carroll esq 1913-1921 by C.M. Nixon (Northam) 6. John Taylor Cooke esq by C.M. Nixon (Northam), Not Dated 7. James Wilkerson esq 1877-1900 by C.M. Nixon (Northam) 8. William Simon Dempster esq 1876-1892 by C.M. Nixon (Northam) 9. Jacob Delmage esq 1873-1876 by C.M. Nixon (Northam) 10.I.J. (Jenny) Sheehan – President – 1996-2001, Artist Unknown 11.David Ross Antonio – President – 1978-1996, Artist Unknown 12. A.W. (Bert) Llewellyn - Shire of Northam President - 2001-?, Artist Unknown 13. A.J. Antonio esq - Chairman - 1959-1976, Framed by Chris Brown at The Works in Northam 14. Edward Alfred Letch - Chairman - 1924-1940, Framed by Chris Brown at The Works in Northam 15. C.W. Martin - Chairman - 1940-1946, Framed by Chris Brown at The Works in Northam 16.Sketch of TAE Letch, Not dated, by Anne Ashman CARRIED 5/0







6.3 UPDATE OF THE TERMS OF REFERENCE

| Address: | |
|-----------------------------|---------------------------------------------------|
| Owner: | Shire of Northam |
| File Reference: | |
| Reporting Officer: | Ross Rayson, Executive Manager Community Services |
| Responsible Officer: | Ross Rayson, Executive Manager Community Services |
| Voting Requirement | Simple Majority |

BRIEF

ATTACHMENTS

Attachment 1: Draft Amended Terms of Reference

BACKGROUND / DETAILS

Officers have reviewed the Art Collection Committee Terms of Reference as per the draft at attachment 1.

CONSIDERATIONS

Strategic Community / Corporate Business Plan

| Theme Area 2 | Community Well Being |
|---------------|-------------------------------------------------------------------------------------------------------------|
| Outcome 2.2 | There are a variety of recreation and leisure activities for all ages, across the Shire of Northam |
| Theme Area 6: | Governance and Leadership |
| Outcome 6.3: | The Shire of Northam council is a sustainable, responsive, innovative and transparent organisation. |
| Outcome 6.4: | The Elected Members of the Shire of Northam provide accountable, strong and effective community leadership. |
| | |

Financial / Resource Implications

There is a budget allocation for the management of the art collection

Legislative Compliance N/A

Policy Implications

N/A

Stakeholder Engagement / Consultation

Page | 20





N/A

Risk Implications

N/A

OFFICER'S COMMENT

Officers have provided some amendments to the Terms of Reference, in the areas of membership of the committee, and the duties and responsibilities of the committee. Additionally, an AVAS representative has been added to the committee membership.

DISCUSSION

Mr Michael Letch advised that the Art Collection Committee has been operating outside the Terms of Reference. The Terms of Reference should be broadened to state, 'All matters to do with the art collection and associated matters' or 'All matters pertaining to art.'

Further to this, it was suggested that the word Collection be removed from the title of the Committee. Name suggestions: 'Art Committee' 'Art Advisory Committee'

Cr Steven Pollard pointed out that the Terms of Reference included 'principal of displaying out.' However, he wasn't sure that the current display is sufficient. Mr Michael Letch advised that the he felt the paintings needed to be displayed in schools, the library and banks.

Mr Ross Rayson advised that it was resolved at the last meeting that another Art Exhibition be held and that the art works should not be placed where they aren't manned for reasons of damage and theft. There have been previous discussions about loaning the art works to businesses, however the issue of insurance remains unsolved.

Cr Steven Pollard believes that one display/exhibition per year is insufficient. Mr Michael Letch added that only a third of the collection is displayed during an exhibition and only approximately 200 people come through, therefore a rolling display of the collection in Shire owned spaces should be organised.

Cr Steven Pollard advised that the Terms of Reference should be amended to include 'Committee to make recommendation regarding the display of the collection'.









Mr Ross Rayson advised that there were a number of things to consider when displaying the collection, including:

- Who is going to do the regular changes of the rolling display;
- Does the Council need to consider a permanent space to hang the whole collection, through a long term strategic plan;
- Unmanned buildings have a potential for theft and damage; and
- Who insures the art works if they aren't hung in Shire buildings.

Cr Steven Pollard questioned the value of the paintings to determine the cost of any potential damage and theft. The valuation list for the Art Collection would be sent to Cr Steven Pollard.

COMMITTEE DECISION

Minute No: AR 078

Moved: Mr Michael Letch Seconded: Ms Trish Hamilton

That Council amend the Terms of Reference to give the Art Collection Committee the means to manage the display of the Art Collection.

CARRIED 4/1







ATTACHMENT 1

Shire of Northam Art Collection Committee Terms of Reference 2017 to 2019

TERMS OF REFERENCE

SHIRE OF NORTHAM ART COLLECTION COMMITTEE

1. Objectives of the Shire of Northam Art Collection Committee

The primary objective of the Shire of Northam Art Collection Committee is to make recommendations to Council and Chief Executive Officer on the composition of the Shire of Northam's Art Collection.

2. Powers of the Shire of Northam Art Collection Committee

The committee is a formally appointed committee of Council and is responsible to that body. The committee does not have executive powers or authority to implement actions in areas over which the CEO has legislative responsibility and does not have any delegated financial responsibility. The committee does not have any management functions and cannot involve itself in management processes or procedures.

The committee is to report to Council and provide appropriate advice and recommendations on matters relevant to its terms of reference in order to facilitate informed decision-making by Council in relation to the legislative functions and duties of the local government that have not been delegated to the CEO.

3. Membership

The committee shall consist of elected members, designated Shire of Northam employees and community members as follows:

- Three (3) Elected Members;
- One (1) Representative from Avon Valley Art Society (AVAS)
- Up to two (2) community representatives (to be invited by way of public advertisement).
- Chief Executive Officer or nominated representative, i.e Executive Manager Community Services

All members have full voting rights.

4. Meetings

The committee shall meet as and when required.

Additional meetings shall be convened at the discretion of the presiding member.

5. Reporting

Minutes and recommendations of each committee meeting shall be presented to the next Ordinary Meeting of the Council.











Shire of Northam Art Collection Committee Terms of Reference 2017 to 2019

6. Duties and Responsibilities

The duties and responsibilities of the Committee will be to make recommendations to Council in regard to:-

- · Care of the collection;
- .
- To make recommendation to Council in regard to the acquisition and/or disposal of works from the Shire's collection;
- Recommend Policy changes relating to the future direction of the collection.
- 7. Tenure of Membership

Shall be in accordance with the Local Government Act, section 5.11.

8. Committee

8.1 Chairperson

The members shall appoint the Chairperson.

8.2 Secretary

As appointed by the Executive Manager Community Services.

8.3 Quorum

The quorum at any meeting shall be half plus one of the number of officers. Therefore the number for a Quorum shall be four (4) voting members.

8.4 Voting

Shall be in accordance with the Local Government Act, Section 5.21

8.5 Minutes

Shall be in accordance with the Local Government Act, Section 5.22.

8.6 Who Acts If No Presiding Member

Shall be in accordance with the Local Government Act, Section 5.14.

8.7 Meetings

Meetings shall be generally open to the public pursuant to Section 5.23 of the Local Government Act and include question time for members of the pursuant to Section 5.24 of the Local Government Act.











Shire of Northam Art Collection Committee Terms of Reference 2017 to 2019

8.8 Members Interests to be Disclosed

Members of the Committee are bound by the provisions of the Local Government Act Section 5.65 with respect to disclosure of financial, impartiality or proximity interests.

8.9 Code of Conduct

Members of the committee are bound by Council's Code of Conduct.



3





7. URGENT BUSINESS APPROVED BY PERSON PRESIDING OR BY DECISION

Procedure for the Art Collection

The Committee expressed concerns that a number of the items included in the Procedure provided should be included in the Policy instead.

Mr Ross Rayson advised that the Officers would review both the procedure and policy and circulate updated documents via email. If the Committee were satisfied with the changes, the amended Policy would be put forward to Council.

8. DATE OF NEXT MEETING

The next meeting of the Shire of Northam's Art Collection Committee is to be held in the Shire's Council Chambers at 4:00pm on Thursday the 19th of April 2018.

9. DECLARATION OF CLOSURE

There being no further business, Cr Steven Pollard declared the meeting closed at 5:25pm.

| inutes of the Northam Art Committee held on Thursday, 15 ive been confirmed as a true and correct record |
|-------------------------------------------------------------------------------------------------------------|
| Chairperson |
| Date |
| |
| |
| |
| |







11.2 AUDIT COMMITTEE MEETING HELD ON 8TH MARCH 2018

Receipt of Minutes:

RECOMMENDATION / COUNCIL DECISION

Minute No: C.3295

Moved: Cr Antonio

That Council receive the minutes from the Audit Committee meeting held Thursday, 8th March 2018.

CARRIED 9/0

Adoption of Recommendations:

RECOMMENDATION / COUNCIL DECISION

Minute No: C.3296

Moved: Cr Antonio

That Council:

- 1. Adopt the Audit Compliance Return 2017 as attached for submission to the Department of Local Government and Communities;
- 2. Receives the outstanding rates report; and
- 3. Receives the Customer Service Audit 2017 as attached and request an update on the implementation of recommendations/comments at the end of six (6) months to track progress.

CARRIED 9/0



Attachment 1



Shire of Northam Heritage, Commerce and Lifestyle

Shire of Northam

Minutes

Audit Committee Meeting

8 March 2018





DISCLAIMER

These minutes are yet to be dealt with by the Council. The Recommendations shown at the foot of each item have yet to be considered by the Council and are not to be interpreted as being the position of the Council. The minutes of the meeting held to discuss this agenda should be read to ascertain the decision of the Council.

In certain circumstances members of the public are not entitled to inspect material, which in the opinion of the Chief Executive Officer is confidential, and relates to a meeting or a part of a meeting that is likely to be closed to members of the public.

No responsibility whatsoever is implied or accepted by the Shire of Northam for any act, omission, statement or intimation occurring during Council or Committee meetings.

The Shire of Northam disclaims any liability for any loss whatsoever and howsoever caused arising out of reliance by any person or legal entity on any such act, omission or statement of intimation occurring during Council or Committee meetings.

Any person or legal entity who acts or fails to act in reliance upon any statement, act or omission made in a Council or Committee meeting does so at that person's or legal entity's own risk.

In particular and without derogating in any way from the broad disclaimer above, in any discussion regarding any planning application or application for a licence, any statement or intimation of approval made by any member or Officer of the Shire of Northam during the course of any meeting is not intended to be and is not taken as notice of approval from the Shire of Northam.

The Shire of Northam advises that anyone who has any application lodged with the Shire of Northam must obtain and should only rely on <u>WRITTEN CONFIRMATION</u> of the outcome of the application and any conditions attaching to the decision made by the Shire of Northam in respect of the application.

The Shire of Northam advises that any plans or documents contained within this agenda may be subject to copyright law provisions (*Copyright Act 1968*, as amended) and that the express permission of the copyright owner(s) should be sought prior to their reproduction. It should be noted that copyright owners are entitled to take legal action against any persons who infringe their copyright. A reproduction of material that is protected by copyright may represent a copyright infringement.







Contents

| 1. | DEC | CLARATION OF OPENING | 4 |
|----|------|-----------------------------------------------------------|-----|
| 2. | ATTE | ENDANCE | 4 |
| | 2.1 | APOLOGIES | 4 |
| | 2.2 | APPROVED LEAVE OF ABSENCE | 4 |
| 3. | DISC | CLOSURE OF INTERESTS | 4 |
| 4. | CO | NFIRMATION OF MINUTES | 4 |
| | 4.1 | COMMITTEE MEETING HELD 13TH NOVEMBER 2017 | 4 |
| 5. | CO | MMITTEE REPORTS | 5 |
| | 5.1 | COMPLIANCE AUDIT RETURN | 5 |
| | | RATES RECOVERY | |
| | 5.3 | CUSTOMER SERVICE AUDIT | .24 |
| 6. | URG | SENT BUSINESS APPROVED BY PERSON PRESIDING OR BY DECISION | .63 |
| 7. | DAT | E OF NEXT MEETING | .63 |
| 8. | DEC | CLARATION OF CLOSURE | .63 |







1. DECLARATION OF OPENING

The Presiding Member, Cr C R Antonio declared the meeting open at 4:28pm.

2. ATTENDANCE

Committee:

Shire President Councillors

Staff:

| Chief Executive Officer |
|-----------------------------------------|
| Executive Manager Corporate Services |
| Executive Assistant – CEO |
| Coordinator Governance / Administration |
| Rates Officer |
| |

Cr C R Antonio Cr A J Mencshelyi Cr J Proud

J B Whiteaker C Young A C Maxwell C F Greenough C Redmond

2.1 APOLOGIES

Nil.

2.2 APPROVED LEAVE OF ABSENCE

Cr C L Davidson has been granted leave of absence from 22nd February 2018 to 31st March 2018 (inclusive).

3. DISCLOSURE OF INTERESTS

Nil.

4. CONFIRMATION OF MINUTES

4.1 COMMITTEE MEETING HELD 13TH NOVEMBER 2017

RECOMMENDATION / COMMITTEE DECISION

Minute No: AU.092

Moved: Cr Mencshelyi Seconded: Cr Proud

That the minutes of the Audit Committee meeting held on Monday, 13th November 2017 be confirmed as a true and correct record of that meeting.

CARRIED 3/0









5. COMMITTEE REPORTS

5.1 COMPLIANCE AUDIT RETURN

| Address: | N/A |
|----------------------|-----------------------------------------|
| Owner: | N/A |
| File Reference: | 1.6.1.6 |
| Reporting Officer: | Cheryl Greenough |
| | Coordinator Governance / Administration |
| Responsible Officer: | Colin Young |
| | Executive Manager Corporate Services |
| Voting Requirement | Simple Majority |

BRIEF

This report is for Council to adopt the Compliance Audit Return (CAR) for 2017.

ATTACHMENTS

Attachment 1: Compliance Audit Return 2017.

BACKGROUND / DETAILS

Under the Local Government (Audit) Regulations 1996, a Local Government is required to carry out a Compliance Audit for the period 1 January to 31 December of each year. The certified return should be submitted to the Director General, Department of Local Government and Regional Development by 31 March each year.

The Compliance Audit Return must be:

- 1. Presented to Council at a meeting of the Council;
- 2. Be adopted by the Council; and
- 3. Recorded in the minutes of the meeting at which it is adopted.

In relation to the year 2017 a copy of the return is to be submitted for Councillor's perusal, comment and adoption by Council prior to 31 March 2018. It is necessary for the Shire President and the Chief Executive Officer to sign off the return as a certified copy.

The 2017 Compliance Audit Return has been completed in house, with the CEO and senior staff reviewing and approving the completed return.

The compliance review process provides both the CEO and the Council with an additional element of accountability through a check on internal management systems, procedures and record keeping and this demonstrates







the Shire's emphasis on improving its good governance, compliance, and best practice.

CONSIDERATIONS

Strategic Community / Corporate Business Plan

Theme Area 6: Governance & Leadership

Outcome 6.3: The Shire of Northam council is a sustainable, responsive, innovative and transparent organisation.

Financial / Resource Implications

N/A.

Legislative Compliance

- Local Government Act 1995;
- Local Government (Functions and General) Regulations 1996;
- Local Government (Administration) Regulations 1996;
- Local Government (Elections) Regulations 1997;
- Local Government (Audit) Regulations 1996;
- Local Government (Rules of Conduct) Regulations 2007.

Policy Implications

N/A

Page | 69

Stakeholder Engagement / Consultation

All senior staff were asked to review the document and make any comments.

Risk Implications

The Compliance Audit Return reviews Council's compliance with legislation and assists in minimising risk.

OFFICER'S COMMENT

The standard of compliance in 2017 was exemplary. For context purposes, in 2014 compliance had improved only marginally from previous years with an achievement of 89% compliance. In 2015 non-compliance or partial non-compliance related to only two out of 87 items included in the Compliance Return.

In the 2016 one error occurred which related to human error, failing to complete the requirements of advertising a Regional Price Policy prior to adoption of the policy. The Shire intends to negate any future errors by including in the Policy a requirement to advertise as per the LG Act.







The Shire has sound management systems and procedures. The above example of non-compliance reflected inconsistent or incomplete compliance and human error, and not any systemic failure.

The Shire has achieved 100% compliance in the 2017 Compliance Audit.

RECOMMENDATION / COMMITTEE DECISION

Minute No: AU.093

Moved: Cr Proud Seconded: Cr Mencshelyi

That Council adopt the Audit Compliance Return 2017 as attached for submission to the Department of Local Government and Communities

CARRIED 3/0

Discussion

Ms Greenough provided an overview of the Compliance Audit Return (CAR) Process and how this is undertaken (undertaken by Ms Greenough and reviewed by key Officers and the Executive Managers).





8 March 2018





Department of Local Government, Sport and Cultural Industries - Compliance Audit Return



Northam - Compliance Audit Return 2017

Certified Copy of Return

Please submit a signed copy to the Director General of the Department of Local Government, Sport and Cultural Industries together with a copy of section of relevant minutes.

Commercial Enterprises by Local Governments

| No | Reference | Question | Response | Comments | Respondent |
|----|-----------------------------------|------------------------------------------------------------------------------------------------------------------------------------------------------------------------------|----------|------------------------------------------------------------|------------------|
| 1 | s3.59(2)(a)(b)(c) F&G Reg 7,9 | Has the local government prepared a business plan for each major trading undertaking in 2017. | N/A | Northam has not undertaken any major trading in 2017 | Cheryl Greenough |
| 2 | s3.59(2)(a)(b)(c) F&G Reg 7,10 | Has the local government prepared a business plan for each major land transaction that was not exempt in 2017. | N/A | Northam has not undertaken any major trading in 2017 | Cheryl Greenough |
| 3 | s3.59(2)(a)(b)(c) F&G Reg 7,10 | Has the local government prepared a business plan before entering into each land transaction that was preparatory to entry into a major land transaction in 2017. | N/A | Northam has not undertaken any major trading in 2017 | Cheryl Greenough |
| 4 | s3.59(4) | Has the local government given Statewide public notice of each proposal to commence a major trading undertaking or enter into a major land transaction for 2017. | N/A | Northam has not undertaken any major trading in 2017 | Cheryl Greenough |
| 5 | s3.59(5) | Did the Council, during 2017, resolve to proceed with each major land transaction or trading undertaking by absolute majority. | N/A | Northam has not undertaken any major trading in 2017 | Cheryl Greenough |









Department of Local Government, Sport and Cultural Industries - Compliance Audit Return



Department of Local Government, Sport and Cultural Industries

| No | Reference | Question | Response | Comments | Respondent |
|----|--------------------------------|-------------------------------------------------------------------------------------------------------------------------------------------------------|----------|-------------------------------------------|------------------|
| 1 | s5.16, 5.17, 5.18 | Were all delegations to committees resolved by absolute majority. | N/A | No committees have delegated authority | Cheryl Greenough |
| 2 | s5.16, 5.17, 5.18 | Were all delegations to committees in writing. | N/A | As above | Cheryl Greenough |
| 3 | s5.16, 5.17, 5.18 | Were all delegations to committees within the limits specified in section 5.17. | N/A | As above | Cheryl Greenough |
| 4 | s5.16, 5.17, 5.18 | Were all delegations to committees recorded in a register of delegations. | N/A | As above | Cheryl Greenough |
| 5 | s5.18 | Has Council reviewed delegations to its committees in the 2016/2017 financial year. | N/A | No committees have delegated authority | Cheryl Greenough |
| 6 | s5.42(1),5.43 Admin Reg 18G | Did the powers and duties of the Council delegated to the CEO exclude those as listed in section 5.43 of the Act. | Yes | | Cheryl Greenough |
| 7 | s5.42(1)(2) Admin Reg 18G | Were all delegations to the CEO resolved by an absolute majority. | Yes | · | Cheryl Greenough |
| 8 | s5.42(1)(2) Admin Reg 18G | Were all delegations to the CEO in writing. | Yes | | Cheryl Greenough |
| 9 | s5.44(2) | Were all delegations by the CEO to any employee in writing. | Yes | | Cheryl Greenough |
| 10 | s5.45(1)(b) | Were all decisions by the Council to amend or revoke a delegation made by absolute majority. | N/A | None were revoked or amended | Cheryl Greenough |
| 11 | s5.46(1) | Has the CEO kept a register of all delegations made under the Act to him and to other employees. | Yes | 5 | Cheryl Greenough |
| 12 | s5.46(2) | Were all delegations made under Division 4 of Part 5 of the Act reviewed by the delegator at least once during the 2016/2017 financial year. | Yes | | Cheryl Greenough |
| 13 | s5.46(3) Admin Reg 19 | Did all persons exercising a delegated power or duty under the Act keep, on all occasions, a written record as required. | Yes | | Cheryl Greenough |

Disclosure of Interest

| No | Reference | Question | Response | Comments | Respondent |
|----|-----------|------------------------------------------------------------------------------------------------------------------------------------------------------------------------------------------------------------------------------------------------------------------------------------------------|----------|----------|------------------|
| 1 | s5.67 | If a member disclosed an interest, did he/she ensure that they did not remain present to participate in any discussion or decision-making procedure relating to the matter in which the interest was disclosed (not including participation approvals granted under \$5.68). | Yes | | Cheryl Greenough |
| 2 | s5.68(2) | Were all decisions made under section 5.68(1), and the extent of participation allowed, recorded in the minutes of Council and Committee meetings. | Yes | | Cheryl Greenough |





Department of



Audit Committee Meeting Minutes 8 March 2018



Department of Local Government, Sport and Cultural Industries - Compliance Audit Return

| No | Reference | Question | Response | Comments | Respondent |
|----|------------------------------------------------------|----------------------------------------------------------------------------------------------------------------------------------------------------------------------------------------------------------------------------------------------------------------------------------------------------|----------|----------|------------------|
| 3 | s5.73 | Were disclosures under section 5.65 or 5.70 recorded in the minutes of the meeting at which the disclosure was made. | Yes | | Cheryl Greenough |
| 4 | s5.75(1) Admin Reg 22 Form 2 | Was a primary return lodged by all newly elected members within three months of their start day. | Yes | | Cheryl Greenough |
| 5 | s5.75(1) Admin Reg 22 Form 2 | Was a primary return lodged by all newly designated employees within three months of their start day. | Yes | | Cheryl Greenough |
| 6 | s5.76(1) Admin Reg 23 Form 3 | Was an annual return lodged by all continuing elected members by 31 August 2017. | Yes | - | Cheryl Greenough |
| 7 | s5.76(1) Admin Reg 23 Form 3 | Was an annual return lodged by all designated employees by 31 August 2017. | Yes | 71 | Cheryl Greenough |
| 8 | s5.77 | On receipt of a primary or annual return, did the CEO, (or the Mayor/ President in the case of the CEO's return) on all occasions, give written acknowledgment of having received the return. | Yes | - | Cheryl Greenough |
| 9 | s5.88(1)(2) Admin Reg 28 | Did the CEO keep a register of financial interests which contained the returns lodged under section 5.75 and 5.76 | Yes | | Cheryl Greenough |
| 10 | s5.88(1)(2) Admin Reg 28 | Did the CEO keep a register of financial interests which contained a record of disclosures made under sections 5.65, 5.70 and 5.71, in the form prescribed in Administration Regulation 28. | Yes | | Cheryl Greenough |
| 11 | s5.88 (3) | Has the CEO removed all returns from the register when a person ceased to be a person required to lodge a return under section 5.75 or 5.76. | Yes | | Cheryl Greenough |
| 12 | s5.88(1) | Have all returns lodged under section 5.75 or 5.76 and removed from the register, been kept for a period of at least five years, after the person who lodged the return caased to be a council member or designated employee. | Yes | | Cheryl Greenough |
| 13 | s5.103 Admin Reg 34C & Rules of Conduct Reg 11 | Where an elected member or an employee disclosed an interest in a matter discussed at a Council or committee meeting where there was a reasonable belief that the impartiality of the person having the interest would be adversely affected, was it recorded in the minutes. | Yes | | Cheryl Greenough |
| 14 | s5.70(2) | Where an employee had an interest in any matter in respect of which the employee provided advice or a report directly to the Council or a Committee, did that person disclose the nature of that interest when giving the advice or report. | Yes | | Cheryl Greenough |



4



Shir

Audit Committee Meeting Minutes 8 March 2018

Department of Local Government, Sport and Cultural Industries - Compliance Audit Return

| Local Government, Sport and Cultural Industries VestERMANDITIONLA No Reference Question Response Comments Respondent | | | | | | |
|-------------------------------------------------------------------------------------------------------------------------------|----------------------------|----------------------------------------------------------------------------------------------------------------------------------------------------------------------------------------------------------------------------------------------------------------------------------------------------------------------------------------------|----------|-----------------------------------|------------------|--|
| No | Reference | Question | Response | Comments | Respondent | |
| 15 | s5.70(3) | Where an employee disclosed an interest under s5.70(2), did that person also disclose the extent of that interest when required to do so by the Council or a Committee. | Yes | | Cheryl Greenough | |
| 16 | s5.103(3) Admin Reg 34B | Has the CEO kept a register of all notifiable gifts received by Council members and employees. | Yes | | Cheryl Greenoug | |
| Dispo | sal of Property | | | - 1 - | | |
| No | Reference | Question | Response | Comments | Respondent | |
| 1 | s3.58(3) | Was local public notice given prior to disposal for any property not disposed of by public auction or tender (except where excluded by Section 3.58(5)). | Yes | 24. | Cheryl Greenough | |
| 2 | s3.58(4) | Where the local government disposed of property under section 3.58(3), did it provide details, as prescribed by section 3.58(4), in the required local public notice for each disposal of property. | Yes | | Cheryl Greenoug | |
| Elect | ions | 11 | | | | |
| No | Reference | Question | Response | Comments | Respondent | |
| 1 | Elect Reg 30G (1) | Did the CEO establish and maintain an electoral gift register and ensure that all 'disclosure of gifts' forms completed by candidates and received by the CEO were placed on the electoral gift register at the time of receipt by the CEO and in a manner that clearly identifies and distinguishes the candidates. | Yes | | Cheryl Greenougl | |
| Finan | ice | | | | | |
| No | Reference | Question | Response | Comments | Respondent | |
| 1 | s7.1A | Has the local government established an audit committee and appointed members by absolute majority in accordance with section 7.1A of the Act. | Yes | | Cheryl Greenoug | |
| 2 | s7.1B | Where a local government determined to delegate to its audit committee any powers or duties under Part 7 of the Act, did it do so by absolute majority. | N/A | Does not have delegated authority | Cheryl Greenoug | |
| 3 | s7.3 | Was the person(s) appointed by the local government to be its auditor, a registered company auditor. | Yes | | Cheryl Greenoug | |
| 4 | s7.3, 7.6(3) | Was the person or persons appointed by the local government to be its | Yes | | Cheryl Greenoug | |







Department of Local Government, Sport and Cultural Industries - Compliance Audit Return



| No | Reference | Question | Response | Comments | Respondent |
|----|--------------|----------------------------------------------------------------------------------------------------------------------------------------------------------------------------------------------------------------------------------------------------------------------------------------------------------------------------------------------------------------------------------------------------------------------------|----------|----------|------------------|
| 5 | Audit Reg 10 | Was the Auditor's report for the financial year ended 30 June 2017 received by the local government within 30 days of completion of the audit. | Yes | | Cheryl Greenough |
| 6 | s7.9(1) | Was the Auditor's report for the financial year ended 30 June 2017 received by the local government by 31 December 2017. | Yes | | Cheryl Greenoug |
| 7 | S7.12A(3) | Where the local government determined that matters raised in the auditor's report prepared under s7.9 (1) of the Act required action to be taken by the local government, was that action undertaken. | N/A | 2 | Cheryl Greenough |
| 8 | S7.12A (4) | Where the local government determined that matters raised in the auditor's report (prepared under 57.9 (1) of the Act) required action to be taken by the local government, was a report prepared on any actions undertaken. | N/A | 5 | Cheryl Greenough |
| 9 | 57.12A (4) | Where the local government determined that matters raised in the auditor's report (prepared under s7.9 (1) of the Act) required action to be taken by the local government, was a copy of the report forwarded to the Minister by the end of the financial year or 6 months after the last report prepared under s7.9 was received by the local government whichever was the latest in time. | N/A | | Cheryl Greenough |
| 10 | Audit Reg 7 | Did the agreement between the local government and its auditor include the objectives of the audit. | Yes | | Cheryl Greenough |
| 11 | Audit Reg 7 | Did the agreement between the local government and its auditor include the scope of the audit. | Yes | | Cheryl Greenough |
| 12 | Audit Reg 7 | Did the agreement between the local government and its auditor include a plan for the audit. | Yes | | Cheryl Greenough |
| 13 | Audit Reg 7 | Did the agreement between the local government and its auditor include details of the remuneration and expenses to be paid to the auditor. | Yes | | Cheryl Greenough |
| 14 | Audit Reg 7 | Did the agreement between the local government and its auditor include the method to be used by the local government to communicate with, and supply information to, the auditor. | Yes | | Cheryl Greenough |

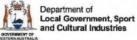


4



Shire of Northam Heritage. Commerce and Lifestyle

Department of Local Government, Sport and Cultural Industries - Compliance Audit Return



| No | Reference | Question | Response | Comments | Respondent |
|----|-----------------------------|----------------------------------------------------------------------------------------------------------------------------------------------------------------------------------------------------------------------------------------------------------------------------------------------------|----------|--------------------------------------------------------------------------------------|---------------------|
| 1 | s5.56 Admin Reg 19DA (6) | Has the local government adopted a Corporate Business Plan. If Yes, please provide adoption date of the most recent Plan in Comments. This question is optional, answer N/A if you choose not to respond. | Yes | 16/8/17 | CHFRYI GREENOUGH |
| 2 | s5.56 Admin Reg 19DA (6) | Has the local government adopted a modification to the most recent Corporate Business Plan. If Yes, please provide adoption date in Comments. This question is optional, answer N/A if you choose not to respond. | N/A | 1 | CHERYL GREENOUGH |
| 3 | s5.56 Admin Reg 19C (7) | Has the local government adopted a Strategic Community Plan. If Yes, please provide adoption date of the most recent Plan in Comments. This question is optional, answer N/A if you choose not to respond. | Yes | 16/8/17 | CHERYL GREENOUGH |
| 4 | s5.56 Admin Reg 19C (7) | Has the local government adopted a modification to the most recent Strategic Community Plan. If Yes, please provide adoption date in Comments. This guestion is optional, answer N/A if you choose not to respond. | N/A | | CHERYL GREENOUGH |
| 5 | S5.56 | Has the local government adopted an Asset Management Plan. If Yes, in Comments please provide date of the most recent Plan, pius if adopted or endorsed by Council the date of adoption or endorsement. This question is optional, answer N/A if you choose not to respond. | Yes | 25/1/17 adopted update was to cover roads, footpaths, bridges and drainage. | Cheryl Greenough |
| 6 | S5.56 | Has the local government adopted a Long Term Financial Plan. If Yes, in Comments please provide date of the most recent Plan, plus if adopted or endorsed by Council the date of adoption or endorsement. This question is optional, answer N/A if you choose not to respond. | Yes | 15/3/17 C2980 | Cheryl Greenough |
| 1 | \$5.56 | Has the local government adopted a Workforce Plan. If Yes, in Comments please provide date of the most recent Plan plus if adopted or endorsed by Council the date of adoption or endorsement. This question is optional, answer N/A if you choose not to respond. | Yes | Was adopted 15/3/17 This document is now under review. | Cheryl Greenough |

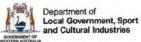
6 of 10





Shire of Northam

Department of Local Government, Sport and Cultural Incustries - Compliance Audit Return



| No | Reference | Question | Response | Comments | Respondent |
|----|-------------------------------------|-----------------------------------------------------------------------------------------------------------------------------------------------------------------------------------|----------|----------------------------------------------------|------------------|
| 1 | Admin Reg 18C | Did the local government approve the process to be used for the selection and appointment of the CEO before the position of CEO was advertised. | N/A | CEO has been employed for 5 years. | Cheryl Greenough |
| 2 | s5.36(4) s5.37(3), Admin Reg 18A | Were all vacancies for the position of CEO and other designated serior employees advertised and did the advertising comply with s.5.36(4), 5.37(3) and Admin Reg 18A. | N/A | N | Cheryl Greenough |
| 3 | Admin Reg 18F | Was the remuneration and other benefits paid to a CEO on appointment the same remuneration and benefits advertised for the position of CEO under section 5.36(4). | N/A | θ . | Cheryl Greenough |
| 4 | Admin Regs 18E | Did the local government ensure checks were carried out to confirm that the information in an application for employment was true (applicable to CEO only). | N/A | | Cheryl Greenough |
| 5 | s5.37(2) | Did the CEO inform council of each proposal to employ or dismiss a designated senior employee. | N/A | No new senior staff have been employed in 2017. | Cheryl Greenough |

Official Conduct

| No | Reference | Question | Response | Comments | Respondent |
|----|--------------|---------------------------------------------------------------------------------------------------------------------------------------------------------------------------------------------|----------|-----------------------------------------|------------------|
| 1 | s5.120 | Where the CEO is not the complaints officer, has the local government designated a senior employee, as defined under s5.37, to be its complaints officer. | Yes | Executive Manager Corporate Services | Cheryl Greenough |
| 2 | s5.121(1) | Has the complaints officer for the local government maintained a register of complaints which records all complaints that result in action under s5.110(6)(b) or (c). | Yes | | Cheryl Greenough |
| 3 | s5.121(2)(a) | Does the complaints register maintained by the complaints officer include provision for recording of the name of the council member about whom the complaint is made. | Yes | | Cheryl Greenough |
| 4 | s5.121(2)(b) | Does the complaints register maintained by the complaints officer include provision for recording the name of the person who makes the complaint. | Yes | | Cheryl Greenough |
| 5 | s5.121(2){c) | Does the complaints register maintained by the complaints officer include provision for recording a description of the minor breach that the standards panel finds has occured. | Yes | | Cheryl Greenough |
| 6 | s5.121(2)(d) | Does the complaints register maintained by the complaints officer include the provision to record details of the action taken under s5.110(6)(b) or (c). | Yes | | Cheryl Greenough |

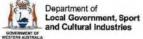
Page | 14

-6





Department of Local Government, Sport and Cultural Industries - Compliance Audit Return



| No | Reference | Question | Response | Comments | Respondent |
|----|------------------------|----------------------------------------------------------------------------------------------------------------------------------------------------------------------------------------------------------------------------------------------------------------------------------------------------------------------------------------------------------------------------------------------------------------|----------|----------|---------------------|
| 1 | s3.57 F&G Reg 11 | Did the local government invite tenders on all occasions (before entering into contracts for the supply of goods or services) where the consideration under the contract was, or was expected to be, worth more than the consideration stated in Regulation 11(1) of the Local Government (Functions & General) Regulations (Subject to Functions and General Regulation 11(2)). | Yes | | Cheryl Greenough |
| 2 | F&G Reg 12 | Did the local government comply with F&G Reg 12 when deciding to enter into multiple contracts rather than inviting tenders for a single contract. | N/A | | Cheryl Greenough |
| 3 | F&G Reg 14(1) & (3) | Did the local government invite tenders via Statewide public notice. | Yes | | Cheryl Greenough |
| 4 | F&G Reg 14 & 15 | Did the local government's advertising and tender documentation comply with F&G Regs 14, 15 & 16. | Yes | | Cheryl Greenough |
| 5 | F&G Reg 14(5) | If the local government sought to vary the information supplied to tenderers, was every reasonable step taken to give each person who sought copies of the tender documents or each acceptable tenderer, notice of the variation. | N/A | | Cheryl Greenough |
| 6 | F&G Reg 16 | Did the local government's procedure for receiving and opening tenders comply with the requirements of F&G Reg 16. | Yes | | CHERYL GREENOUGH |
| 7 | F&G Reg 18(1) | Did the local government reject the tenders that were not submitted at the place, and within the time specified in the invitation to tender. | Yes | | Cheryl Greenough |
| 8 | F&G Reg 18 (4) | In relation to the tenders that were not rejected, did the local government assess which tender to accept and which tender was most advantageous to the local government to accept, by means of written evaluation criteria. | Yes | | Cheryl Greenough |
| 9 | F&G Reg 17 | Did the information recorded in the local government's tender register comply with the requirements of F&G Reg 17. | Yes | | Cheryl Greenough |
| 10 | F&G Reg 19 | Was each tenderer sent written notice advising particulars of the successful tender or advising that no tender was accepted. | Yes | | CHERYL GREENOUGH |
| 11 | F&G Reg 21 & 22 | Did the local governments's advertising and expression of interest documentation comply with the requirements of F&G Regs 21 and 22. | Yes | | Cheryl Greenough |







Department of Local Government, Sport and Cultural Industries - Compliance Audit Return

| | | ent of vernment, Sport ural Industries |
|----|-----------|----------------------------------------------|
| No | Reference | Question |

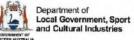
| No | Reference | Question | Response | Comments | Respondent |
|----|---------------------------|------------------------------------------------------------------------------------------------------------------------------------------------------------------------------------------------------------------------------------------------------------------------------------------|----------|----------|---------------------|
| 12 | F&G Reg 23(1) | Did the local government reject the expressions of interest that were not submitted at the place and within the time specified in the notice. | Yes | | Cheryl Greenough |
| 13 | F&G Reg 23(4) | After the local government considered expressions of interest, did the CEO list each person considered capable of satisfactorily supplying goods or services. | Yes | | Cheryl Greenough |
| 14 | F&G Reg 24 | Was each person who submitted an expression of interest, given a notice in writing in accordance with Functions & General Regulation 24. | Yes | 1 | CHERYL GREENOUGH |
| 15 | F&G Reg 24AD(2) | Did the local government invite applicants for a panel of pre-qualified suppliers via Statewide public notice. | N/A | 1 | CHERYL GREENOUGH |
| 16 | F&G Reg 24AD(4) & 24AE | Did the local government's advertising and panel documentation comply with F&G Regs 24AD(4) & 24AE. | N/A | 5 | CHERYL GREENOUGH |
| 17 | F&G Reg 24AF | Did the local government's procedure for receiving and opening applications to join a panel of pre-qualified suppliers comply with the requirements of F&G Reg 16 as if the reference in that regulation to a tencer were a reference to a panel application. | N/A | | CHERYL GREENOUGH |
| 18 | F&G Reg 24AD(6) | If the local government to sought to vary the information supplied to the panel, was every reasonable step taken to give each person who sought detailed information about the proposed panel or each person who submitted an application, notice of the variation. | N/A | | CHERYL GREENOUGH |
| 19 | F&G Reg 24AH(1) | Did the local government reject the applications to join a panel of pre- qualified suppliers that were not submitted at the place, and within the time specified in the invitation for applications. | N/A | | CHERYL GREENOUGH |
| 20 | F&G Reg 24AH(3) | In relation to the applications that were not rejected, did the local government assess which application (s) to accept and which application(s) were most advantageous to the local government to accept, by means of written evaluation criteria. | N/A | | CHERYL GREENOUGH |
| 21 | F&G Reg 24AG | Did the information recorded in the local government's tender register about panels of pre-qualified suppliers, comply with the requirements of F&G Reg 24AG. | N/A | | CHERYL GREENOUGH |
| 22 | F&G Reg 24AI | Did the local government send each person who submitted an application, written notice advising if the person's application was accepted and they are to be part of a panel of pre-qualified suppliers, or, that the application was not accepted. | N/A | | CHERYL GREENOUGH |







Department of Local Government, Sport and Cultural Industries - Complianco Audit Return



| No | Reference | Question | Response | Comments | Respondent |
|----|-------------|-------------------------------------------------------------------------------------------------------------------------------------------------------------------------------------------------------------------------------------------------------------------------------------------------------------------------------|----------|----------|---------------------|
| 23 | F&G Reg 24E | Where the local government gave a regional price preference in relation to a tender process, did the local government comply with the requirements of F&G Reg 24E in relation to the preparation of a regional price preference policy (only if a policy had not been previously adopted by Council). | Yes | | CHERYL GREENOUGH |
| 24 | F&G Reg 24F | Did the local government comply with the requirements of F&G Reg 24F in relation to an adopted regional price preference policy. | Yes | 1 | CHERYL GREENOUGH |
| 25 | F&G Reg 11A | Does the local government have a current purchasing policy in relation to contracts for other persons to supply goods or services where the consideration under the contract is, or is expected to be, \$150,000 or less. | Yes | 2 | Cheryl Greenough |

I certify this Compliance Audit return has been adopted by Council at its meeting on

| Signed Mayor / President, Northam Signed CE | EO, Northam |
|---------------------------------------------|-------------|
| S | |
| | 10 of 10 |
| Page 17 | |





5.2 RATES RECOVERY

| Address: | Various |
|-----------------------------------------------------------------------------------------|--------------------------------|
| Owner: | Shire of Northam |
| File Reference: | N/A |
| Reporting Officer: | Codey Redmond Rates Officer |
| Responsible Officer: Colin Young Executive Manager Corporate Services | |
| Voting Requirement | |

BRIEF

This report is to advise the Council/Audit committee of the current level of outstanding rates and the current action in place to recover them.

ATTACHMENTS

Nil.

BACKGROUND / DETAILS

The following table provides a summary in relation to the number and type of rateable properties in the Shire of Northam:

| RATE CATEGORY | NO OF PROPERTIES |
|------------------------------|------------------|
| AG - Local | 440 |
| AG-Reg | 332 |
| Differential - GRV | 4,205 |
| Small Rural Holdings | 93 |
| UV to GRV - Differential GRV | 11 |
| UV to GRV - GRV | 1,008 |
| Total Rateable Properties | 6,089 |
| Non-Rateable | 716 |
| Total Properties | 6,805 |

The following table provides a summary in relation to the debt outstanding:









| | Current Year | Previous Year | 2 Years Outstanding | 3 Years Outstanding Or Greater | Total |
|-----------------------------|-----------------|------------------|------------------------|--------------------------------------|--------------|
| Rates | 1,646,094.85 | 356,349.17 | 185,622.38 | 448,098.72 | 2,636,165.12 |
| Fees, Services & charges | 242,391.52 | 169,578.18 | 96,097.52 | 290,074.78 | 798,142.00 |
| TOTAL | 1,888,486.37 | 525,927.35 | 281,719.90 | 738,173.50 | 3,434,307.12 |

The Shire of Northam is aware of financial pressures which are currently being experienced within the community. This is being reflected by a significant increase in outstanding rates at the end of financial years.

High levels of outstanding rate debt can indicate a range of issues, including affordability and historically poor debt recovery processes. As such it is the priority of Council to ensure that the current increasing trend is reversed through the current debt recovery process, ensuring that all possible avenues are used to reduce the debt including;

- The promotion of payment plans for those residents in financial hardship
- Reminding overdue ratepayers that legal action could commence, and
- Commencing legal action where necessary

CONSIDERATIONS

Strategic Community / Corporate Business Plan

Theme Area 6: Governance & Leadership

Outcome 6.3: The Shire of Northam council is a sustainable, responsive, innovative and transparent organisation.

Financial / Resource Implications

The Shire will be responsible for the upfront payment of legal costs for overdue assessments which are referred to the Shire's debt recovery agent for recovery action through the Magistrate's Court. Under the provisions of section 6.56 of the Local Government Act 1995 these costs are recoverable from the ratepayers involved – the individual amounts are added to the assessments as soon as the costs have been incurred.

Legislative Compliance

The Local Government Act 1995, Section 6.56(1) allows a Council to recover money owed to the Council and associated costs:

6.56. (1) If a rate or service charge remains unpaid after it becomes due and payable, the local government may recover it, as well as the costs of proceedings, if any, for that recovery, in a court of competent jurisdiction.







Policy Implications Nil.

Stakeholder Engagement / Consultation

Rates Notice issued, Final Notice Issued, additional notice or letter and/or telephone call may be made by the Rates Officer. If there is no response, unpaid assessments are then referred to the Shire's debt recovery agent (Austral) – which starts the process with a Letter of Demand.

Risk Implications

If outstanding debt continues to increase, Council cash flows will be impacted.

OFFICER'S COMMENT

In an effort to maximise recovery of outstanding rates and charges and reduce overall rate debt, the Shire has been developing strategies to address the issue.

If Ratepayers, who are unable to pay by either of the Instalment options shown on their Rate Notice, make contact with us, we encourage them to make an alternative payment arrangement. This allows them to pay their rates over time by weekly or fortnightly payments.

For the 2017/2018 financial year we have placed a stronger importance on the timing of the letters we have sent and their due dates. Final Notices were sent in October 2017, 3 weeks after the rates were due to be paid. At this point we began an additional process of contacting the overdue ratepayers where possible and try to get a payment arrangement in place if they were unable to pay in full.

In early November, a month after the Final Notice was sent, all overdue Ratepayers with no payment arrangement in place and with overdue rates in excess of \$1,000 were referred to Austral. A Letter of Demand was then sent by Austral to advise that legal action was imminent if the letter was not responded to.

Additional resources were committed to the process of obtaining and/or confirming postal addresses and other contact details (telephone and/or email) in an effort to ensure ratepayers were aware of the debt and the consequences of non-payment. Starting from the first week in January and going forward in small batches we have begun to issue legal action against ratepayers who we have been unable to contact or who have made no arrangements to pay.

Legal action will continue on ratepayers who have still not paid 14 days after the bailiff has served the Claim, or made arrangements to pay. Default







Judgment from the Court is obtained and Austral is then requested to proceed to issue a Property Seizure & Sale Order (PSSO) through the Court. Once issued, a PSSO authorises a Bailiff to identify and seize any freehold goods owned by the ratepayer/s. Any seized goods, if payment is not forthcoming, could be auctioned, with the proceeds coming to the Shire.

If the Bailiff cannot locate any freehold goods to the value of the rates debt, the PSSO can then proceed against the ratepayer's land, with the Bailiff then taking the necessary steps to potentially auction the rateable property.

In addition to recovering the current outstanding, we are also looking to resolve issues with the following properties with several years' outstanding rates which for various reason we have not been able to recover:

- A15862 A15881 (20 lots) \$157,101.67 an incomplete subdivision in Bakers Hill owned by deregistered company. We have tracked down and contacted the last mortgagee, who has confirmed they are also trying to recover funds on this subdivision and are taking steps to have titles issued so they can proceed to sale. We have forwarded the accounts to this mortgagee however they have not paid them or indicated they intend to pay them. If the mortgagee is unwilling to pay, the next step will be to organise the sale however contact with the mortgagee is a required step for taking legal action against a deregistered company.
- A16091, A16090, A16032, A16022 (25 Lots) \$20,276.33 a subdivision in Spencers Brook owned by a deregistered company. We are considering proceeding with action under section 6.64 of the Local Government Act 1995 which would result in the transfer of the land to the Shire or the Crown (some lots have no road access and are on the edge of a floodplain). Officers have contacted several of the mortgagees-inpossession (different lots have different mortgagees), although there is an added difficulty as the mortgagees vary from lot to lot and there are at least 5 parties who need to be contacted. Through our conversations or meetings with the mortgagees we have also discussed the possibility of them joining forces to amalgamate the lots in the subdivision back to a single lot to be used and/or sold as farmland due to constraints on this land. Several of the parcels were recently offered for sale by a mortgagee but we have confirmed that all potential buyers have withdrawn their interest in the land to these encumbrances.
- A15423 \$12,908.27- a foreign investment property which has been all but abandoned by the owners who live in France. We have contacted the owners who advised that the land has been listed for sale. The local real estate agent who has the listing advised last week that there have been no offers on the land to date and that the price has recently been







reduced. Legal action would be cost-prohibitive as the ratepayers live overseas. Action could be taken under Section 6.64, however has not been undertaken at this stage as the land is already listed for sale by a local agent.

- A10888 \$12,003.16 arrears which were previously deferred rates when the owners were eligible pensioners. The owners are separated and both refuse to pay the rates. The assessment has now been referred to Austral with a Claim out for service. When the Claim is served we can proceed to a PSSO if there is no response after 14 days.
- A11546 \$6,289.42 rates have been written off by Council to transfer the land to the Crown. It is currently with Department of Lands for the transfer which is due to be completed in March 2018.
- A13169 \$39,668.30 abandoned land in flood plain and Recreation Reserve. Part of the same Reserve as A11546 and will be subject to the same process upon the conclusion of transfer. Rates will need to be written off.
- A13191 \$47,726.37 abandoned land in flood plain and Recreation Reserve. It is proposed that this be transferred to the Crown or Shire. Part of the same Reserve as A11546 and will be subject to the same process upon the conclusion of transfer.
- A10691 \$50,543.67 Shire attempted to sell for non-payment of rates but no buyers were interested, will change into Shires name for future sale.

Recovered/Resolved Debts:

- A11388 \$31,571.63 Property sold by public auction and rates recovered at settlement from sale.
- A154 \$12,238.55 Sold via Keystart Loans and outstanding rates recovered at settlement.
- A16138 A16273 (53 lots) \$107,568.50 subdivider went into liquidation. Rates were able to be recovered from mortgagee and all lots have since been transferred to the mortgagee's name.
- A10509 \$57,460.71 Sold by Council with remainder written off by Council (resolution C.3011).







CARRIED 3/0

RECOMMENDATION / COMMITTEE DECISION

Minute No: AU.093

Moved: Cr Mencshelyi Seconded: Cr Proud

That Council receives the outstanding rates report.

Discussion

Clarification was sought in relation to the non-rateable properties. Mr Redmond confirmed that this includes Reserves, Crown Land, Churches, Shire land and premises such as the Police Office.

Discussion was held around the action being taken to recover the debt and it was advised that there is more of a focus in respect to recovering the debt compared to previous years. This includes pursuing legal action and selling land. Further discussion was held around the process taken in respect to recovering the debt and advised that there is an increase in payment plans with Officers taking action straight away.

Clarification was sought in relation to the location of some of the properties listed and the progress towards recovering these rates.









5.3 CUSTOMER SERVICE AUDIT

| Address: | N/A |
|----------------------|-----------------------------------------|
| Owner: | N/A |
| File Reference: | 1.6.1.6 |
| Reporting Officer: | Cheryl Greenough |
| | Coordinator Governance / Administration |
| Responsible Officer: | Colin Young |
| | Executive Manager Corporate Services |
| Voting Requirement | |

BRIEF

This report is for Council to consider the Customer Service Audit for 2017 for adoption.

ATTACHMENTS

Attachment 1: Customer Service Audit.

Attachment 2: Auditors comments.

BACKGROUND / DETAILS

In July 2017 under the direction of the CEO, staff called for quotes from qualified business to conduct a Customer Service Audit on the Shire of Northam.

Aveling provided the best quote and most comprehensive specifications. Based on this information Aveling were appointed to conduct the Audit.

The Audit was designed to provide both the CEO and the Council with an additional element of accountability through a check on complaints policies and procedures, communication plans, employee codes of conduct, training records, record keeping and customer service processes.

CONSIDERATIONS

Strategic Community / Corporate Business Plan

Theme Area 6: Governance & Leadership

- Outcome 6.2: Residents and other stakeholders are actively listened to and their input into decision-making processes is valued.
- Outcome 6.3: The Shire of Northam council is a sustainable, responsive, innovative and transparent organisation.







Financial / Resource Implications

\$5,573 plus GST for the report.

Legislative Compliance

There is no legislative requirement to hold a Customer Service Audit, however it is best practice.

Policy Implications

N/A.

Stakeholder Engagement / Consultation

All senior staff were asked to review the document and make any comments.

Risk Implications

It is best practice to undertake this audit as it will assist in identifying areas for improvements which may result in reducing any risk associated with this matter.

OFFICER'S COMMENT

On Monday 4th November 2017 Aveling conducted an Audit on the Shire of Northam's Customer Service processes using a survey of 100 random customers and a site visit to the Shire offices.

On 18 December 2017 Aveling provided a report covering the following topics:

- 1. Executive Summary and Scoring;
- 2. Personnel involved in the Audit;
- 3. Observations Report (Customer Satisfaction);
- 4. Observations Report (Customer Complaints);
- 5. External Customer Survey Report;
- 6. Internal Customer Survey;
- 7. Scoring System Definitions;
- 8. Referenced Documents; and
- 9. General Attachments.

A copy of the report is attached for Council's perusal. The major areas identified for improvement works are detailed below, along with management responses:

The report highlights that while there is some useful documentation in place, much of it is either uncontrolled or does not meet the document control requirements of AS/NZS ISO 9001, Quality Management Systems. This makes it difficult to identify latest versions or whether documents have been distributed. A prime example is the Customer Service Charter, an MS Word document which had no document references attached and over 90% of survey respondents claimed they had not seen.







In a similar line, it appears that training in customer service has also been neglected, with the most recent documented training being conducted over 2 years previously, in 2015.

Setting aside the above negatives, it should be noted that the organisation appears to be run professionally from a customer service point of view and this is reflected in the customer survey responses. If the Shire can concentrate its efforts on improving the following issues, they stand in good stead to provide quality services to residents and business.

These efforts include;

Key Findings:

"It is suspected that significant numbers of complaints have been closed out on the ICS system, without being actually closed. Examples of this include where a letter has been sent by Shire staff requesting action and then closed on the system, but no follow up visit to ensure that the action has been completed. It appears that these issues are often closed out when a letter or instruction is provided by the Shire, as opposed to when remedial action is completed. This places the Shire at a significant risk in terms of legal liability or insurance claims.

There are no document control records for the customer service process to indicate currency, approval or circulation of documents. There is also no real link between the complaints process and the customer service charter. There is a customer feedback form in the service charter that includes a very brief reference to complaints, but it does not bear any resemblance to the complaints procedure.

The customer service charter is well written, however the majority or customer responses indicated that it has not been publicised as well as it could have been. It is recommended that a shortened version be produced and displayed in public areas.

No information on whistleblower complaints is included in the Shire complaints process.

No Key Performance Indicators (KPI's) have been set to monitor the number of requests/complaints or their close out times. It was also noted that statistical reports do not current provide a clear picture of the types or numbers of customer requests and close outs. There is no differentiation between complaints and customer requests in reports. This also tends to disguise or hamper any true analysis of performance in this area.

The Shire ICS appears to do a lot more than what is currently being used for. It is suspected that a relatively minor outlay could provide significant savings in





| Audit Committee Meeting Minute | S |
|--------------------------------|---|
| 8 March 2018 | |



terms of manpower and cost by automating reply letters or emails and using the GIS features to map issues for follow up and close out.

Provided records indicate that customer service training has not occurred since September 2015."

| Q# | Audit Questions | Comments | | Management Comment |
|------|-----------------------------------------------------------------------------------------------------------------------------------------------------------------------------------------------------------------------------------------------------------------------------------------------------------------------------|----------------------------------------------------------------------------|-------------------------------------------------------------------------------------------------------------------------------------------------------------------------------------------------------------------------------------------------------------------------------------------------------------------------------------------------------------------------------------------------------------------------------------------------|------------------------------------------------------------------------------------------------------------------------------------------------------------------------------------------------------------------------------------------------------------------------------------------------------------------------------------------------------------------------------------------------------------------------------------------------------------------------------------------------------|
| | Commitment | 2.5 | 17/6 | |
| 3.1 | Does the organisation have a customer service Code of Conduct? | oes the 2 The Customer Service Charter supplied is an uncontrolled word | | Disagree that it is uncontrolled. Staff will present the Promapp System to the Audit Committee to highlight its control document. It is agreed that we need to clearly highlight in the process how we are communicating our Charter to the Community. |
| 3.9 | Has the organisation determined and provided the resources needed for the establishment, implementation, maintenance and continual improvement of the CMS (including people, environmental and infrastructure requirements)? | 2 | The Shire uses the ICS system to log complaints and requests. This system is a synergysoft package This appears to do a lot more than what is currently being used for. It is suspected that a relatively minor outlay could provide significant savings in terms of manpower and cost by automating reply letters or emails and using the GIS features to map issues for follow up and close out. | Disagree with some elements of this comment. It is staffs understanding that the Synergy Module is being used to its optimum, adding to this understanding is that the Shire of Northam is one of the "early adopters" of the Synergy ICS system and as a consequence there are a number of 'bugs' and improvements which are needed. Staff are currently clarifying whether or not Synergy can be better utilised. ITV support will be providing comment. |
| 3.10 | Is customer service included in the business plan? (WSM) If so, what elements of customer service do you regularly monitor? (WSM) | 2 | While there is a customer service charter and reports are compiled for elected members and as part of the quarterly report card, there was no evidence available to suggest that customer service forms part of a formal business plan. Customer service requests and closeouts are reported monthly and quarterly, but no KPI appears to exist on this data. | Disagree, page 61 of the corporate Business Plan identifies that the Shire of Northam has an objective of providing 'Outstanding Customer Service' Agree there are no established key performance indictors in the Corporate Business Plan although there are performance indicators established in the Customer Service charter |
| 3.15 | .15Has the organisation established and communicated the responsibilities and authorities for the effective operation of the CMS? (ISO90012.5Provided records indicate that customer service training has been conducted for 68 staff however this has no occurred since Septembe 2015. | | Whilst there has not been any formal training, staff have been trained informally. Formal training will be implemented in 2018 | |
| 3.16 | Has the documented information required | 2 | Workplace guidelines (September 2016, p33) | All staff are provided with the Workplace Guidelines as well as |

Page | 27





| | by the standard and necessary for the effective implementation and operation of the Customer Service System been established? (ISO9001 7.5) | | contains brief information on the basics of customer service. Assume that all new employees get this book and? Go through it? Further work is required in the areas of implementation (close outs and training) and monitoring (KPI's and statistical reporting). | signed to say they have seen them | |
|------|---------------------------------------------------------------------------------------------------------------------------------------------------------------------|---|-------------------------------------------------------------------------------------------------------------------------------------------------------------------------------------------------------------------------------------------------------------------------------------------------|--------------------------------------------------------------------------------------------------------------------------------------------------------------------------------------------------------------------------------------|--|
| 4.21 | Does senior management receive regular reports about the effectiveness of the complaints system against measurable objectives? (ISO10002 8.4) | 2 | There is no differentiation between complaints and customer requests in reports. This tends to disguise or hamper any true analysis of performance in this area. | Disagree. In Synergy there is a drop down box titled 'Type' which asks if the item is a request, complaint, enquiry or Internal. As a consequence there is a differentiation with separate reports able to be run. | |

Positive outcomes from the Audit

| Q# | Audit Questions | Score | Evidence (& Ref) and Comments | Management Comment |
|-----|-------------------------------------------------------------------------------------------------------------------------|-------|-------------------------------------------------------------------------------------------------------------------------------------------------------------------------------------------------------------------------------------------------------------------------------------------------------------------------------------------------------------------------------------------------------------------------------------|----------------------------------------------------------|
| 3.3 | Has top management taken accountability for the effectiveness of the Code? (ISO10001 4.8) | 3.5 | The Customer Service Charter has been authorised by Jason Whiteaker, as CEO. There was evidence that the CEO updates himself regularly on the ICS system and intervenes where he sees fit. He also organises the reports to council. | |
| 3.5 | Is the Code clear, concise and written in simple language? (ISO10001 6.4) | 3.5 | The customer service charter is well written and copies have been made available in the main reception area (at times), however the majority or customer responses indicated that it has not been publicised as well as it could have been. It is recommended that a shortened version be produced and displayed in a similar manner to the City of Cockburn example shown in section 11. | Suggested improvements noted and will be implemented. |
| 3.6 | Is compliance with the Code practical and achievable? (ISO10001 6.4) | 4 | Full compliance is achievable with minor training and supervision to ensure better closeout of issues. | Noted |
| 3.7 | Have customer requirements and applicable statutory and regulatory requirements been determined, met and | 2.5 | The charter meets statutory requirements and from the customer survey it appears that most customers are reasonably satisfied with Shire performance (even if | Noted |

Page | 28





| | communicated throughout the organisation? (ISO9001 4.1) | | they were not aware of it existence). Procedures dictate that serious complaints regarding councillors and senior staff are processed through the PSC or CCC. | |
|------|----------------------------------------------------------------------------------------------------------------------------------------------------------------------------------------------------------------------------------------------------------------|-----|--------------------------------------------------------------------------------------------------------------------------------------------------------------------------------------------------------------------------------------------------------------------------------------------------------------------------------------------------------------------------------------------------------------------------------------------------------------------------------------------------------------------------------------------------------------------------------------------------------------------------------------------------------------------------------------------------------------------------------------------------------------------------------------------------------------|-------------------------------------------------------------|
| 3.14 | Are organisational roles, responsibilities and authorities identified on organisational charts? (ISO9001 5.3) | 3.5 | The Shire corporate matrix indicates that the Executive Manager – Corporate Services is the key officer responsible for the area of customer service and complaints. This describes the responsibilities to provide internal and external customer service for the Shire including; • Front counter service, • Telephone service, • Department of Transport licencing, • Charter & processes, and • Information Statement. This audit was commissioned by Ms. Cheryl Greenough, Governance & Administration Coordinator. The Shire Community Development officer is identified as responsible for managing internal and external communication, although it is unclear whether there is a crossover to customer service. | Noted |
| 3.17 | Do you use quality control concepts in managing customer service? (WSM) Do you differentiate service levels by product (WSM) Do you differentiate customer service levels by customer type? (WSM) | 3 | Customer feedback form is provided in the Customer Service Charter for compliments and complaints, this is now augmented by the new online customer service request system. | |
| 3.18 | Has the criteria for managing customer service been established together with responsibilities, methods, measurements and related performance indicators needed to ensure the effective operation and control? (ISO10001 6.5) | 2.5 | The customer service charter includes general service standards, as well as a set of more precise standards, many of which could be fairly easily measured. This document makes an ideal start, but lacks any effort in undertaking the monitoring or measurement process. Basic statistics are collected on the number of opened-vs- closed customer requests but as discussed earlier, these statistics are flawed by early closeouts. | Monitoring and measurement improvement suggestions noted |

Page | 29





| | COMMITMENT | 4 | 15.5/4 (15.5/20) | |
|-----|----------------------------------------------------------------------------------------------------------------------------------------|-----|------------------------------------------------------------------------------------------------------------------------------------------------------------------------------------------------------------------------------------------------------------------------------------------------------------------------------------------------------------------------------------------------------------------------------------------------------------------------------------------------------------------------------------------------|-------------------------------------|
| 4.1 | Does the organisation has a written policy and procedures to support your complaints management process? (ISO10002 5.2) | 4 | Detailed complaint management procedures were supplied. These are a controlled document, last edited 27/09/2017. | |
| 4.2 | Is the policy widely published and are staff are informed about it? | 3.5 | The Shire has just commenced an online system for reporting of complaints and customer requests. This dovetails directly into the existing ICS system and provides the customer with a reference number for follow up. | |
| 4.3 | Can customers readily access your complaints policy (e.g. on your website)? (ISO10002 4.2 & 4.3) | 4 | The website includes a complaints process page that links the Shire minor breach form. This should be updated to include a link to the online customer request process, which should in turn be updated to include the word 'complaint'. | Noted |
| 4.4 | Does the complaints policy outline any statutory responsibilities for reviewing certain categories of decisions? | 4 | The website complaints process identifies methods of making a complaint of a minor breach (internally), a major breach (via Department of Local Government and Communities (DLGC)) and appeals (via the Ombudsman). Wording on the website should be updated to DLGC, although the current link points to the correct site. | Noted, correct link will be updated |
| | PLANNING | 3 | 12.5/4 (12.5/20) | |
| 4.5 | Is the system is properly resourced including human and technological resources? | 3.5 | Records show that customer service training was last conducted in September 2015. There is no detail provided as to the content, or whether it includes the complaints process. There have been a number of new hires in the customer service area since training was last done. The Customer Service Charter includes a designated complaints officer and requirement to investigate and advise on serious complaints within 10 working days. Colin Young is the designated officer and | Noted |





Shire

Audit Committee Meeting Minutes 8 March 2018

| 4.6 | Have top management allocated adequate resources to promote access to, and operation of the system? (ISO10002 5.3.1) | 3.5 | The Shire has appointed the Executive Manager – Corporate Services as its complaints officer. This position is assisted by the Administration & Governance Coordinator and the whole process is monitored regularly by the CEO. | Noted |
|------|--------------------------------------------------------------------------------------------------------------------------------------------------------------------------------------------------------------------------------------------------------------------|-----|----------------------------------------------------------------------------------------------------------------------------------------------------------------------------------------------------------------------------------------------------------------------------------------------------------------------------------------------------------------------------------------------------------|-------|
| 4.7 | Are complaints handling points of contact publicised through a range of points, such as your website and at customer service centres? | 4 | The complaints process document identifies owner, Colin Young and expert Jodi White. The website information on the complaints process also identifies Colin Young and the primary contact. | Noted |
| | PROCEDURES | 2.5 | 32/12 (32/60) | |
| 4.9 | Is information on how to make a complaint is easy to understand? | 2.5 | Information on both a minor breach and a more serious complaint is fairly easy to find on the Shire website. The new online customer request is also used for complaints but this is less clear, as the word 'complaint' has been omitted. There was no indication whether this was an oversight on deliberate, as the system was still in a release or trial phase. | Noted |
| 4.11 | Is information is provided to complainants about complaints stages, either verbally or in writing? | 4 | The complaints process is well described. Complainants are given a traceable number and advised that their complaint has been received. They also have a contact name and are advised how long it will take to respond. | Noted |
| 4.15 | Is complaint information systematically recorded and monitored for consistency, e.g.: • who referred complaint, • complaints type, • work unit/region where complaint arose, • timeframe for deciding complaint, • outcome. | 3.5 | The complaints process (as opposed to customer requests) appears to be working well, with notifications & tracking numbers supplied to complainants, timelines & escalation procedures and notification of outcomes all supplied in a timely manner. | Noted |
| 4.16 | (ISO10002 8.1) Do complaints staff have authority to take action to remedy complaints and to make or recommend changes to | 3.5 | All internal complaints are investigated and actioned by departmental managers, with more serious complaints handled by the Executive Manager – Corporate | Noted |







| | | have the authority to implement required actions. | |
|-----------------------------------------------------------------------------------------------------------------------------|--------------------------------|--------------------------------------------------------------------------------------------------------------------------------------------------------------------------------------------------------------|-------|
| 4.18 Does the organis monitor the progre complaints and ac complainants reasons for devi from target timelin | ess of dvise of ation | Complaints are monitored through the ICS system, with timeframes attached where necessary. There is no automated trigger for timelines but the system appears to work well nonetheless. | Noted |

RECOMMENDATION / COMMITTEE DECISION

Minute No: AU.094

Moved: Cr Proud Seconded: Cr Mencshelyi

That Council receives the Customer Service Audit 2017 as attached and request an update on the implementation of recommendations/comments at the end of six (6) months to track progress.

CARRIED 3/0

Discussion/Comment

The detailed findings of the audit are enclosed, staff advised that it did not agree with some of the findings (as a result Management have placed comments / clarifications next to each of the findings).


Discussion was held around Councils current system (Synergy) where the consultant believes is the system was capable of functions not currently being utilised by the Shire of Northam, which would assist in improving our customer service. It was advised, that upon investigation staff do not believe the mentioned function are available with Council's current licence.

Discussion was held around the survey sample as this was a small response. Mr Whiteaker advised that it depends on what it is based off (e.g. population or the estimated number of customers).

It was outlined that there are actions for improvement which will be implemented by staff, it should also be noted that there are many positives taken from the audit.














8



| udit Committee M March 2018 | Meeting Minu | tes | | | Shire of No Heilige, Connece |
|-----------------------------------------------------------------------|---------------|----------------------------------------|-------------------------|-----------------------------------|---------------------------------|
| AVELINC addry - Redensity - 9 - Hearing Section 1 – Executive : | , U | ustomer Service Man | agement Sy s | tem Audit | |
| A | UDIT DATE: | 4 th December 2017 | AUDITOR: | Bob Mulligan | |
| A | VERAGE SCORE: | 2.2 (Systems) 3.0 (Customer Survey) | | 2 | |
| | | | ms for some majo | r areas but may not have achieved | |

Maintaining a high level of customer satisfaction is a significant challenge for many organisations. One way of meeting this challenge is to put in place and use a customer satisfaction code of conduct (or Charter). A customer satisfaction code of conduct consists of promises and related provisions that address issues such as service delivery, handling of personal information of customers, advertising and stipulations concerning particular attributes of a product or service. A customer satisfaction code of conduct can be part of an effective approach to complaints management. This involves:

- complaints prevention, by making use of an appropriate customer satisfaction code of conduct;
- internal complaints handling, for instances when expressions of dissatisfaction are received;
- external dispute resolution, for situations in which complaints cannot be satisfactorily dealt with internally.

This audit was conducted using International Standards ISO 10001, ISO 10002 and references to the ISO 9000 series of Standards. These provide guidance to assist organisations in determining that its customer satisfaction code provisions meet customer needs and expectations, and that the customer satisfaction code is accurate and not misleading. Use of these Standards can:

- enhance fair trade practices and customer confidence in an organisation;
- improve customer understanding of what to expect from an organisation in terms of its products and relations with customers, thereby reducing the likelihood of misunderstandings and complaints;
- potentially decrease the need for new regulations governing an organisation's conduct towards its customers.

AVELING were contacted by the Shire of Northam to conduct Customer Service Auditing. The agreed scope consisted of the following components;

- 1. Document review of relevant Shire of Northam policies, procedures and records,
- 2. Production and administration of an electronic customer service survey,

Page 3 of 30









AVELING safety · leadership · e-learning

Customer Service Management System Audit

Shire of Norhham Relider Commerce and Lifestyle

- 3. Development of an audit proforma to AS/NZS ISO 10001:2012 & 10002:2014,
- 4. Interviews with key Shire of Northam staff to gain perspectives on internal relationships and issues, and
- 5. A site verification visit.

ISO 10001 contains guidance on codes of conduct for organisations related to customer satisfaction. Such codes of conduct can decrease the probability of problems arising and can eliminate causes of complaints and disputes which can decrease customer satisfaction.

ISO 10002 contains guidance on the internal handling of product-related complaints. By fulfilling the promises given in a customer satisfaction code of conduct, organisations decrease the likelihood of problems arising because there is less potential for confusion regarding customer expectations concerning the organisation and its products.

ISO 9000 provides the fundamental concepts, principles and vocabulary for quality management systems (QMS) and provides the foundation for other QMS standards. This International Standard is intended to help the user to understand the fundamental concepts, principles and vocabulary of quality management, in order to be able to effectively and efficiently implement a QMS and realize value from other QMS standards.

This International Standard proposes a well-defined QMS, based on a framework that integrates established fundamental concepts, principles, processes and resources related to quality, in order to help organisations realize their objectives. It is applicable to all organisations, regardless of size, complexity or business model. Its aim is to increase an organisation's awareness of its duties and commitment in fulfilling the needs and expectations of its customers and interested parties, and in achieving satisfaction with its products and services.

The quality management principles are:

- customer focus;
- leadership;
- engagement of people;
- process approach;
- improvement;
- evidence-based decision making;
- relationship management.

There is some useful documentation in place, but much of it is either uncontrolled or does not meet the document control requirements of AS/NZS ISO 9001, Quality Management Systems. This makes it difficult to identify latest versions or whether documents have been distributed. A prime example is the Customer Service Charter, an MS Word document which had no document references attached and over 90% of survey respondents claimed they had not seen.

Page 4 of 30







AVELING safety · leadership · e-learning

Customer Service Management System Audit



In a similar line, it appears that training in customer service has also been neglected, with the most recent documented training being conducted over 2 years previously, in 2015.

Setting aside the above negatives, it should be noted that the organisation appears to be run professionally from a customer service point of view and this is reflected in the customer survey responses. If the Shire can concentrate its efforts on improving the following issues, they stand in good stead to provide quality services to residents and business. These efforts include;

- Complete close out and verification of all complaints (both to the complainant and issue),
- · Adopting a standardised document control system (most likely run by records) across the Shire,
- Better documentation of the induction and training process for all staff.

KEY FINDINGS

It is suspected that significant numbers of complaints have been closed out on the ICS system, without being actually closed. Examples of this include where a letter has been sent by Shire staff requesting action and then closed on the system, but no follow up visit to ensure that the action has been completed. It appears that these issues are often closed out when a letter or instruction is provided by the Shire, as opposed to when remedial action is completed. This places the Shire at a significant risk in terms of legal liability or insurance claims.

There are no document control records for the customer service process to indicate currency, approval or circulation of documents. There is also no real link between the complaints process and the customer service charter. There is a customer feedback form in the service charter that includes a very brief reference to complaints, but it does not bear any resemblance to the complaints procedure.

The customer service charter is well written, however the majority or customer responses indicated that it has not been publicised as well as it could have been. It is recommended that a shortened version be produced and displayed in public areas.

No information on whistleblower complaints is included in the Shire complaints process.

No Key Performance Indicators (KPI's) have been set to monitor the number of requests/complaints or their close out times. It was also noted that statistical reports do not current provide a clear picture of the types or numbers of customer requests and close outs. There is no differentiation between complaints and customer requests in reports. This also tends to disguise or hamper any true analysis of performance in this area.

The Shire ICS appears to do a lot more than what is currently being used for. It is suspected that a relatively minor outlay could provide significant savings in terms of manpower and cost by automating reply letters or emails and using the GIS features to map issues for follow up and close out.

Provided records indicate that customer service training has not occurred since September 2015.

Page 5 of 30










Customer Service Management System Audit



The Shire has just commenced an online system for reporting of complaints and customer requests. The website should be updated for clarification to include the word 'complaint'.

SECTION 2 - PERSONNEL INVOLVED IN THE AUDIT

| BM | Bob Mulligan | CG | Cheryl Greenough |
|----|-----------------|----|---------------------|
| JW | Jason Whiteaker | СН | Chadd Hunt |
| RS | Records Staff | FC | Front Counter Staff |











Customer Service Management System Audit

SECTION 3 - OBSERVATIONS REPORT (CUSTOMER SATISFACTION ISO 10001:2012)

| Q# | Audit Question (& Ref) | Score | Evidence (& Ref) and Comments |
|-----|--------------------------------------------------------------------------------------------------------------------------------------------------------------------------------------------------------------------------|-------|--------------------------------------------------------------------------------------------------------------------------------------------------------------------------------------------------------------------------------------------------------------------------------------------------------------------------------------------------------------------------------------------------------------------------------------------------------------------------------------------------------------------------------------------------------------------------------------------------------------------------------------------------------------------------------------------------------------------------------------|
| | Commitment | 2.5 | 17/6 |
| 3.1 | Does the organisation have a customer service Code of Conduct? (WSM) | 2 | Customer Service Charter supplied is an uncontrolled word document. This is written as addressing th community but there is no indication of how it is communicated to them. |
| 3.2 | Have you determined the external and internal issues that are relevant to your organisation's purpose and the achievement of oustomer satisfaction in the organisation's strategic direction? (ISO10001 6.2) | 2 | Charter identifies major stakeholders and attempts to provide them with workable solutions. The mail areas missing are stakeholder closeout and reporting to elected members. The elected member month report for October 2017 appears to be flawed closeout numbers. It shows approximately 30% of year 1 date requests are still not closed, but does not seem to trigger any aiam. It is also suspected that significant numbers of complaints have been closed out on the ICS system without being actually closed. Examples of this include where a letter has been sent by Shrie sta requesting action and then closed on the system, but no follow up visit to ensure that the action has bee completed. |
| 3.3 | Has top management taken accountability for the effectiveness of the Code? (ISO10001 4.8) | 3.5 | Customer Service Charter authorised by Jason Whiteaker, as CEO. There was evidence that the CEC updates himself regularly on the ICS system and intervenes where he sees fit. He also organises the reports to council. |
| 3.4 | Has input been gained to identify and assess the needs of customers in the development of the Code and procedures? (ISO10001 6.3) | 2 | There are no document control records for the process to indicate community consultation in th development. |
| 3.5 | Is the Code clear, concise and written in simple language? (ISO10001 6.4) | 3.5 | The customer service charter is well written and copies have been made available in the main reception area (at times), however the majority or customer responses indicated that it has not been publicized a well as it could have been. It is recommended that a shortened version be produced and displayed in similar manner to the City of Cockburn example shown in section 11. |
| 3.6 | Is compliance with the Code practical and achievable? (ISO10001 6.4) | 4 | Full compliance is achievable with minor training and supervision to ensure better closeout of issues. |

Page 7 of 30









| | | | ice Management System Audit |
|------|------------------------------------------------------------------------------------------------------------------------------------------------------------------------------------------------------------------------------------------|-----|---------------------------------------------------------------------------------------------------------------------------------------------------------------------------------------------------------------------------------------------------------------------------------------------------------------------------------------------------------------------------------------------------------------------------------------------------------------------------------------------------------------------------------------------------------------------------------------------------------------------------------------------------------------------------|
| | Capacity | 2 | 8/4 |
| 3.7 | Have customer requirements and applicable statutory and regulatory requirements been determined, met and communicated throughout the organisation? (ISO9001 4.1) | 2.5 | The charter meets statutory requirements and from the customer survey it appears that most customers are reasonably satisfied with Shire performance (even if they were not aware of it existence). Procedures dictate that serious complaints regarding councilors and serior staff are processed through the PSC or CCC. |
| 3.8 | Have the objectives been established at relevant departmental and individual levels with the business? | 1.5 | No Key Performance Indicators (KPI's) have been set to monitor the number of requests/complaints or their close out times. This should be completed as a priority after the next round of staff training. |
| 3.9 | Has the organisation determined and provided the resources needed for the establishment, implementation, maintenance and continual improvement of the CMS (including people, environmental and infrastructure requirements)? | 2 | The Shire uses the ICS system to log complaints and requests. This system is a synergysoft package This appears to do a lot more than what is currently being used for. It is suspected that a relatively minor outlay could provide significant savings in terms of mancower and cost by automating reply letters or emails and using the GIS features to map issues for follow up and close out. |
| 3.10 | Is customer service included in the business plan? (WSM) If so, what elements of customer service do you regularly monitor? (WSM) | 2 | While there is a customet service charter and reports are compiled for elected members and as part of the quarterly report card, there was no evidence available to suggest that customer service forms part of a formal business plan. Customer service requests and closeouts are reported monthly and quarterly, but no KPI appears to exist on this data. |
| | Visibility | 2 | 7/3 |
| 3.11 | Is the Code well publicized to both internal and external customers? (ISO10001 4.4) | 3 | The Shire complaints process is published on its website, including a contact for the complaints officer. Opin Young The Shire has also very recently added an online process for submitting outsomer requests. There does seem to be some disconnect between the terms 'customer request' and 'customer complaints and it is suggested that these terms could be combined in the one system. The online reporting is currently for customer requests and the complaints page of the website still uses the complaint of minor breach form. The automation of the online complaints, which already occurs internally, would further streamline systems. |
| 3.12 | Does it contain sufficient information to provide understanding of its commitment and processes? (ISO10001 4.7) | 2 | Customer Service Charter contains sufficient information to meet the Standards, but does not indicate how it will be communicated either internally or externally. |
| 3.13 | Is it relevant and responsive to customer needs? (ISO10001 4.6) | 2 | These issues are difficult to assess given that over 90% of customer survey respondents claimed that they had not seen it. |

Page 8 of 30





ortham

| A | AVELING Custo | omer Ser | vice Management System Audit | |
|------|-------------------------------------------------------------------------------------------------------------------------------------------------------------------------------------------------------------------|----------|---------------------------------------------------------------------------------------------------------------------------------------------------------------------------------------------------------------------------------------------------------------------------------------------------------------------------------------------------------------------------------------------------------------------------------------------------------------------------------------------------------------------------------------------------------------------------------------------------------------------------------------------------------------------------------------------------------------------------------------------------------------------------------------------------|--|
| | Implementation | 2.5 | 11/4 | |
| 3.14 | Are organisational roles, responsibilities and authorities identified on organisational charts? (ISO9001 5.3) | 3.5 | The Shire corporate matrix indicates that the Executive Manager – Carporate Services is the key officer responsible for the area of customer service and complaints. This describes the responsibilities to provide internal and external customer service for the Shire including. • Front counter service, • • Telephone service, • • Department of Transport licencing, • • Information Statement. • This audit was commissioned by Ms. Cheryl Greenough, Governance & Administration Coordinator. The Shire Community Development officer is identified as responsible for managing internal and external communication, although it is unclear whether there is a crossover to customer service. | |
| 3.15 | Has the organisation established and communicated the responsibilities and authorities for the effective operation of the CMS? (ISC9001 7.4) | 2.5 | Provided records indicate that customer service training has been conducted for 68 staff, however this has not occurred since September 2015. | |
| 3.16 | Has the documented information required by the standard and necessary for the effective implementation and operation of the Customer Service System been established? (ISOS001 7.5) | 2 | Workplace guidelines (September 2016, p33) contains brief information on the basics of customer service. Assume that all new employees get this book and? Go through it? Further work is required in the areas of implementation (close outs and training) and monitoring (KPI's and statistical reporting). | |
| 3.17 | Do you use quality control concepts in managing customer service? (WSM) Do you differentiate service levels by product. (WSM) Do you differentiate customer service levels by customer type? (WSM) | 0 | Customer feedback form is provided in the Customer Service Charter for compliments and complaints, this is now augmented by the new online customer service request system. | |







| | 1/ |
|---|-----|
| | |
| - | 200 |
| | |

| 1. Sta | AVELING Custor | mer Ser | vice Management System Audit |
|--------|--------------------------------------------------------------------------------------------------------------------------------------------------------------------------------------------------------------------------------------------|---------|---------------------------------------------------------------------------------------------------------------------------------------------------------------------------------------------------------------------------------------------------------------------------------------------------------------------------------------------------------------------------------------------------------------------------------------------------------------------------------------------------------------------------------------------------------------------------------------------------------------|
| | Monitoring | 2 | 8/4 |
| 3.18 | Has the criteria for managing customer service been established together with responsibilities, methods, measurements and related performance indicators needed to ensure the effective operation and control? (ISO10001 6.5) | 2.5 | The customer service charter includes general service standards, as well as a set of more precise standards, many of which could be fairly easily measured. This document makes an ideal start, but lacks any effort in undertaking the monitoring or measurement process. Basic statistics are collected on the number of opened-vs-closed customer requests but as discussed earlier, these statistics are flawed by early closeouts. |
| 3.19 | Has any attempt made to estimate the cost of oustomer service failures? (WSM) Do you seek to measure the costs of providing different levels of service? (WSM) Do you have internal service? (WSM) external measures? (WSM) | 1.5 | Customer service failures in local government generally only cause in a lack of satisfaction, however consideration must also be given to potential costs resulting from; Loss of industry and business confidence, Loss of tourism or sporting opportunities, and Reduction or loss of funding opportunities. Whilst these are often difficult to measure accurately, some measure of business confidence in Shire services should be alternated. It was noted in the customer service survey responses that some comment was already made on the effects on business. |
| 3.20 | Do you monitor the internal customer service climate a regular basis? (WSM) | 2 | There is no formal system in place for monitoring customer satisfaction and no previous audits or surveys have been conducted. |
| 3.21 | How often do you perform customer service audits in your organisation? (WSM) How important are the audit results regarded? (WSM) | 2 | See above, this is the first audit however there does seem to be a genuine desire for improvement and there was a level of acceptance of the process across all departments shown during the interview process. |
| | Continual Improvement | 1.5 | 9.5/6 |
| 3.22 | How often is the Code reviewed? (ISO10001 8.4) | 1 | The Customer Service Charter is not controlled or dated, although the MS Word document supplied was last modified on 22/04/2016. |
| 3.23 | Does the organisation possess a copy of AS/NZS ISO 10001 and is that used in the review process? (ISO10001 8.4) | 1 | The organisation has not used ISO 10001 to develop its procedures and only loosely follows the ISO 9001 concepts of quality management. Further work needs to be done, especially in the areas of document control & labelling and content management. |
| 3.24 | Is there a defined process for the determining the need for changes to the QMS and managing their implementation? | 2 | It is felt that this audit is intended as a starting point for the continuous improvement process in customer service, by providing a gap analysis with the Standards. |

Page 10 of 30









-

| 27 | When changes are made to the Code or procedures, how are they communicated to staff and customers? (ISO10001 8.5 Annex I) | 2 | The Shire will need to ensure that changes to documents are ophrtolled and that new (ourrent) version are easily identifiable. Changes to upblic chanters or documents need to be advertised on the Shire website and posted in public areas. |
|----|--------------------------------------------------------------------------------------------------------------------------------------------------------|-----|------------------------------------------------------------------------------------------------------------------------------------------------------------------------------------------------------------------------------------------------------------------------------------------------------------------------------------------------------------------------------------------------------------|
| _ | | | |
| 26 | When changes are planned are they carried out in a controlled way and actions taken to mitigate any adverse effects? | 1 | Too early to tell at this stage. This area will need to be monitored following the audit to ensure that desired outcomes are achieved. |
| 25 | Are KPI results and/or other statistical measures used to review the performance of the organisation's customer service? (ISO10001.6.5 & 8.2) | 2.5 | An elected member monthly report and quarterly report card are produced which both include basic ICS statistics. These do not however offer any insight into long term open items or provide a performance target. As discussed previously, it was considered that a number of requests had been closed out without verification and that the statistics may not therefore show the true picture. |
| 25 | Are KPI results and/or other statistical measures used to review the performance of the | | statistics. These do not however offer any insight into long term open items or provide a pe |

| A. | |
|---------------|------|
| \cap | |
| CY. | |
| U | |
| \sim | |
| | |
| Page 11 of 30 | |
| | Nor. |









Customer Service Management System Audit

SECTION 4 - OBSERVATIONS REPORT (CUSTOMER COMPLAINTS ISO 10002:2014)

| Q# | Audit Question (& Ref) | Score | Evidence (& Ref) and Comments |
|-----|-------------------------------------------------------------------------------------------------------------------------------|-------|----------------------------------------------------------------------------------------------------------------------------------------------------------------------------------------------------------------------------------------------------------------------------------------------------------------------------------|
| | Commitment | 4 | 15.5/4 |
| 4.1 | Does the organisation has a written policy and procedures to support your complaints management process? (ISO10002.5.2) | 4 | Detailed complaint management procedures were supplied. These are a controlled document, last edite 27/09/2017. |
| 4.2 | Is the policy widely published and are staff are informed about it? | 35 | The Shire has just commenced an online system for reporting of complaints and customer requests. Thi dovetails directly into the existing ICS system and provides the customer with a reference number for follow up. |
| 4.3 | Can customers readily access your complaints policy (e.g. on your website)? (ISO10002 4.2 & 4.3) | 4 | The website includes a complaints process page that links the Shire minor breach form. This should b updated to include a link to the chline customer request process, which should in turn be updated t include the word 'complaint'. |
| 4.4 | Does the complaints policy outline any statutory responsibilities for reviewing certain categories of decisions? | 4 | The website complaints process identifies methods of making I complaint of a minor breach (internally a major breach (via Department of Local Government and Communities (DLGC)) and appeals (via th Ombudsman). Wording on the website should be updated to DLGC, although the current link points to th correct site. |
| | Planning | 3 | 12.5/4 |
| 4.5 | Is the system is properly resourced including human and technological resources? | 35 | Records show that customer service training was last conducted in September 2015. There is no deta provided as to the content, or whether it includes the complaints process. There have been a number on new hires in the customer service area since training was last done. |
| | | 3.5 | The Customer Service Charter includes a designated complaints officer and requirement to investigate and advise on serious complaints within 10 working days. Colin Young is the designated officer and this area appears adequate. |
| 4.6 | Have top management allocated adequate resources to promote access to, and operation of the system? (ISO10002 5 3.1) | 35 | The Shire has appointed the Executive Manager – Corporate Services as its complaints officer. This position is assisted by the Administration & Covernance Coordinator and the whole process is monitorer regularly by the CEO. |

Page 12 of 30







-

| | | | netitages Commune and Liberiste |
|------|----------------------------------------------------------------------------------------------------------------------------------------------------------|-----|-----------------------------------------------------------------------------------------------------------------------------------------------------------------------------------------------------------------------------------------------------------------------------------------------------------------------------------------------------------------------------------------------------------------------------------------------------------------------------------------------------------------------------------------------------------------------------------------------------------------------------------------------|
| 4.7 | Are complaints handling points of contact publicised through a range of points, such as your website and at customer service centres? | 4 | The complaints process document identifies owner, Colin Young and expert Jodi White. The website information on the complaints process also identifies Colin Young and the primary contact. |
| | | | The complaints process appears to work well, apart from the close out part. It appears that items are often closed out when a letter or instruction is provided by the Shire, as opposed to when remedial action is completed. |
| | | | This places the Shire at a significant risk in terms of legal or insurance claims. Two examples of premature closeout are shown below; |
| 4.8 | Has a process of performance monitoring been established to ensure efficient and effective handling of the complaints process? (ISO10002 5.3.2) | 1.5 | A resident had complained about their neighbour's overgrown block being a fire hazard. Shire action was to send the block owner a letter instructing them to reduce the hazard. This was then closed on the ICS system. It was assumed (by Shire officers) that the original complainant would contact them again if work was not completed, however if a fire occurred that damaged the complainant's property, it could likely be prover that the Shire knew of the risk but failed in its Duty to take sufficient action. |
| | | | 2. An inspection was conducted by Shire officers that found a person living in a shed at Bakers hill that was not considered if torn habitation. Shire action was to send the block owner a letter instructing that they were not to live in the shed and to make application for a dwelling. This was then closed on the ICS system. No action was taken to check whether the person/s had subsequently moved out. In the relatively unlikely event that the shed caught fire and a fatality resulted, there could be interesting questions asked by the coroner as to why the Shire knew the building was occupied and took no real action. |
| | Procedures | 2.5 | 32/12 |
| 4.9 | Is information on how to make a complaint is easy to understand? | 25 | Information on both a minor breach and a more serious complaint is fairly easy to find on the Shire website. The new online customer request is also used for complaints but this is less clear, as the word 'complaint' has been omitted. There was no indication whether this was an oversight on deliberate, as the system was still in a release or trial phase. |
| 4.10 | Are customer complaints promoted by senior, management as an opportunity to improve organisation performance? | 2 | Customer complaints are reviewed by senior management, right through to the CEO. There was no evidence that they are seen as a beneficial opportunity however, including in their statistical reporting. All complaints or customer requests are lumped together for statistical reporting, whether it be a staff complaint, or a request to have a pothole repaired. |
| 4.11 | Is information is provided to complainants about complaints stages, either verbally or in writing? | 4 | The complaints process is well described. Complainants are given a traceable number and advised that their complaint has been received. They also have a contact name and are advised how long it will take to respond. |
| 4.12 | Do complaints management guidelines align with organisational standards, such as Customer Service Standards and Code of Conduct? | 2 | There is no real link between the complaints process and the customer service charter. There is a customer feedback form in the service charter that includes a very brief reference to complaints, but it does not bear any resemblance to the complaints procedure. |

Page 13 of 30







-

| -Son | AVELING Custo | omer Serv | ice Management System Audit |
|------|-----------------------------------------------------------------------------------------------------------------------------------------------------------------------------------------------------------------------------------------------------------------|-----------|---------------------------------------------------------------------------------------------------------------------------------------------------------------------------------------------------------------------------------------------------------------------------------------|
| 4.13 | Does the organisation have procedures for the complaints process that outline the stages, timelines and primary areas of responsibility for managing complaints? | 3 | Clear timelines are provided in the complaints process but there was little information available on how often these timelines are achieved. There are no statistical reports on the achievement, or otherwise, of set timelines. |
| 4.14 | Are complaints closed out and recorded once agreed actions are complete? (ISO10002.7.9) | 2.5 | As previously noted, at least some complaints appear to be closed out prematurely and without verification of work orders being completed. |
| 4.15 | Is complaint information systematically recorded and monitored for consistency, e.g.: • who referred complaint, • complaints type, • work unit/region where complaint arose, • timeframe for deciding complaint, • outcome. (ISO10002.8.1) | 3.5 | The complaints process (as opposed to customer requests) appears to be working well, with notifications & tracking numbers supplied to complainants, timelines & escalation procedures and notification of outcomes all supplied in a timely manner. |
| 4.16 | Do complaints staff have authority to take action to remedy complaints and to make or recommend changes to procedures? | 3.5 | All internal complaints are investigated and actioned by departmental managers, with more serious complaints handled by the Executive Manager – Corporate Services. All of these officers have the authority to implement required actions |
| 4.17 | Is training is provided in areas such as interviewing skills, dealing with difficult people, dispute resolution, writing in plain English and oustomer relations? | 2 | Training has been conducted on customer service, but there was no indication as to whether this included complaints resolution. This training was last conducted over 2 years ago and there is no documented evidence to indicate that it has been followed up since that time. |
| 4.18 | Does the organisation monitor the progress of complaints and advise complainants of reasons for deviation from target timelines? | 3 | Complaints are monitored through the ICS system, with timeframes attached where necessary. There is no automated trigger for timelines but the system appears to work well nonetheless. |
| 4.19 | Is complaints information, including the identity of complainants, treated confidentially wherever possible or necessary? (ISO10002.4.7) | 2 | There was no information available to suggest that confidentiality has been considered in terms of complaints and this should be included in future updates of the process. |
| 4.20 | Are procedures are in place to manage whistle- blower complaints in accordance with the Public Interest Disclosure Act? | 2 | No information on whistleblower complaints is included in the Shire complaints process. |

Page 14 of 30



8 March 2018

Audit Committee Meeting Minutes



shire of Northam Heirage, Compete and Litestre

| | Monitoring | 2 | 6/3 |
|------|-------------------------------------------------------------------------------------------------------------------------------------------------------------------------------------------------------------------------------------------------|-----|----------------------------------------------------------------------------------------------------------------------------------------------------------------------------------------------------------------------------------------------------------------------------------------------------------------------------------------------------------------------------------------------------------------------------------------------------------------------------------------------------------------------------------------------------------|
| 4.21 | Does senior management receive regular reports about the effectiveness of the complaints system against measurable objectives? (ISO1002 8.4) | 2 | There is no differentiation between complaints and customer requests in reports. This tends to disguise or hamper any true analysis of performance in this area |
| 4.22 | Does senior management regularly review the complaints system's effectiveness? (ISO10002 8.6) | 2 | As discussed above, the lack of separation of the reports makes this difficult. |
| 4.23 | Are details of reviews and actions taken to improve services published to staff and the public? (ISO10002.8.6.3) | 2 | The quarterly report card is circulated widely and includes ICS statistics for customer service requests (including compaints), but does not look at includual cases or outcomes. Further it does not differentiate between complaints and work requests. |
| | Continuous Improvement | 2 | 11/5 |
| 4.24 | Does the organisation have a system to collect organisation-wide complaints data (including divisional and regional complaints data)? | 3.5 | The Shire uses the ICS system from SynergySoft to collect data and at the time of the site visit was in the process of extending this to receive online reports from customers. The system appears to be significantly more capable than what it is currently used for and investigations with the software supplier should be undertaken to see what improvements can be made in terms of; Differentiation between complaints and work requests, Statistical reporting, and Functional automation of standardised letters and emails. |
| 4.25 | Is complaints data collected in sufficient detail to facilitate comparisons with previous periods and identify system-wide or recurring complaints? | 2 | There is insufficient data collected to categorise report types (complaints-vs-work requests) for any rea comparison |
| 4.26 | Does the complaints manager or coordinator compile reports for senior management based on the analysis of the data, which include recommendations for: • complaint reduction strategies, or • improvements to business processes | 2.5 | Reports are compiled monthly (for elected members) and quarterly (for the report card), however these are both basis numerical reports and do not provide any level of detail that would support continuous improvement in this area. |
| 4.27 | Are complaints reports and recommendations are considered on a regular basis by senior management for systems improvement? | 2 | There was no minuted meeting records available to suggest that complaints are considered by the executive management team. |

Page 15 of 30









| 4.28 | Internal publications to raise awareness of roles in the complaints handling process and how complaints contribute to service improvement? Sub Total Section 4 | 2 | report card. 77/28 |
|------|-------------------------------------------------------------------------------------------------------------------------------------------------------------------------|----------|--------------------------------------------------------------------------------------------------------|
| | Is information about your organisation's complaints management system is included in | | Again, this does not seem to have been considered, apart from the basic data provided on the guarterly |
| 154 | AVELING safety-headership-e-learning Custor | ner Serv | vice Management System Audit |

SECTION 5 - EXTERNAL CUSTOMER SURVEY REPORT

A customer survey was designed using the SoGoSurvey platform. This consisted of 12 questions to gauge customer satisfaction with Shire of Northam services and was emailed (and received) to 453 individual customers. The survey included both multiple choice, free text and span gauge answers. The first mailing attracted only 21 responses, so further reminders were sent, resulting in a response rate of 26.7% (121 responses). Whilst this number is still fairly low, it is still considered statistically valid.

It should be noted in this type of survey that requests to people who have neutral views on performance are often met with no reply and it is usually only those who have strong opinions that respond. This can bias the outcome of the survey by providing false negative indicators, however questions 6, 9, 10 and 12 were designed to assess respondent motivation.

Over three quarters of the survey respondents were Shire ratepayers that had conducted personal dealings with the Shire within the past three months, indicating recent data. The majority stated that they dealt with the Shire 3-4 times per year or more, but over 90% claimed that they had never seen a customer service charter. The majority of respondents identified the quality of customer service as positive or neutral and felt that staff understood and responded to their needs in a positive & timely manner.

Most respondents identified that they would speak highly of the Shire and its staff. They also felt that the levels of customer service were the same or better, when compared to similar organisations.

In the free-text questions, there were a range of responses and opinions provided, but these should be read in the context of the overall number of responses to the survey and the motivation of respondents noted in paragraph 2 (above).

Question 9 asked how respondents would compare the levels of customer service to similar organisations, 69% answered the same or better. Question 10 then followed up with free text asking why they felt that way. Around 50% of these comments were positive.


The final survey question asked for any final comments, questions or concerns. Again, there were a mix of responses. The biggest concern amongst customers appear to be the lack of ownership of issues. Whilst it is often the case that complex problems may need input from various Shire department, clients expressed frustration at having to deal with multiple officers and needing to re-state their case to each. It is felt that if one officer took ownership of an issue, this would provide a much more positive outcome.

Page 16 of 30















Customer Service Management System Audit



1 Poor Performance (20%)

The Organisation has no formal management systems in place and appears unaware of their full legal requirements. A significant number of major items were found deficient. Employees may be poorly trained and controlled.

2 Reasonable or Compliant Systems but Incomplete Implementation (40%)

The Organisation has in place management systems for some major areas but may not have achieved full implementation. Actions items are closed out as required.

3 Minimum Normal Requirement (60%)

The Organisation has in place good management systems for all major areas that are legally compliant and fully implemented. Regular internal and external audits are conducted and all actions items are closed out as required. Only minor items were found deficient.

4 Very Good Performance (75%)

The Organisation has in place good, robust management systems for all major areas that are legally compliant and fully implemented. Regular internal and external audits are conducted and all actions items are closed out as required. There is also evidence of an operating continuous improvement system and industry benchmarking. Only minor items were found deficient.

5 Best Practice Performance (>95%)

The Organisation has in place good, robust management systems for all major areas that are legally compliant and fully implemented. Regular internal and external audits are conducted and all actions items are closed out as required. There is also evidence of an operating continuous improvement system and industry benchmarking. Only minor items were found deficient.

Page 18 of 30









AVELING safety + leadership + e-learning

Customer Service Management System Audit

SECTION 8 - REFERENCED DOCUMENTS

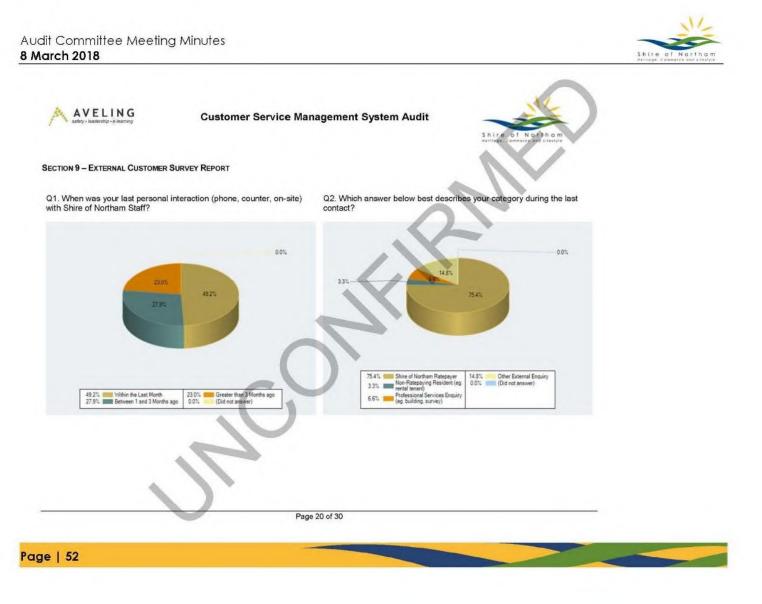
- ISO 9001:2015 Quality management systems Requirements
- AS/NZS ISO 10001:2012 Quality management Customer satisfaction Guidelines for codes of conduct for organisations
- AS/NZS ISO 10002:2014 Guidelines for complaint management in organisations
- Shire of Northam Copy of Customer Service Training (Excel)
- Shire of Northam Strategic Community Plan (pdf)
- Shire of Northam Community Engagement Plan (pdf)
- Shire of Northam Manage Complaints (pdf)
- Shire of Northam Customer Service Charter (Word)
- Shire of Northam Code of Conduct Staff (pdf)
- Shire of Northam Workplace Guidelines September 2016 (pdf)
- Shire of Northam Elected member monthly report
- Shire of Northam Quarterly report card

Page 19 of 30



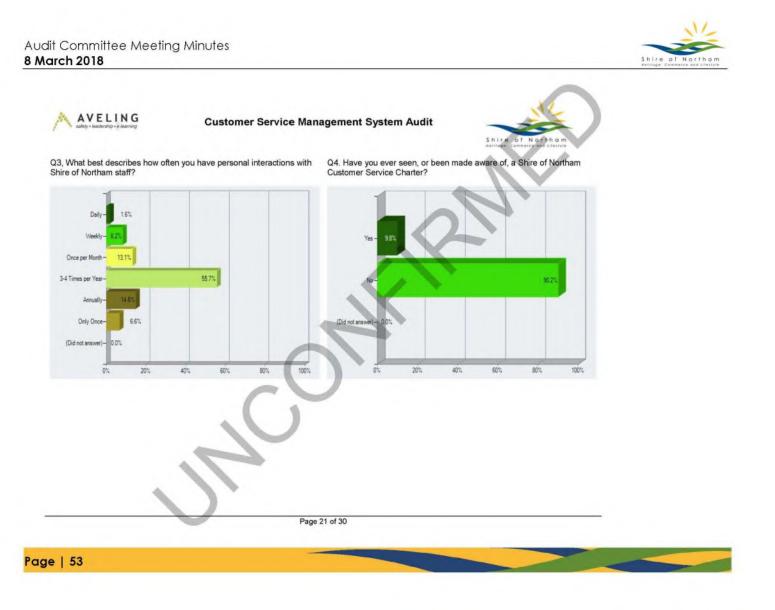












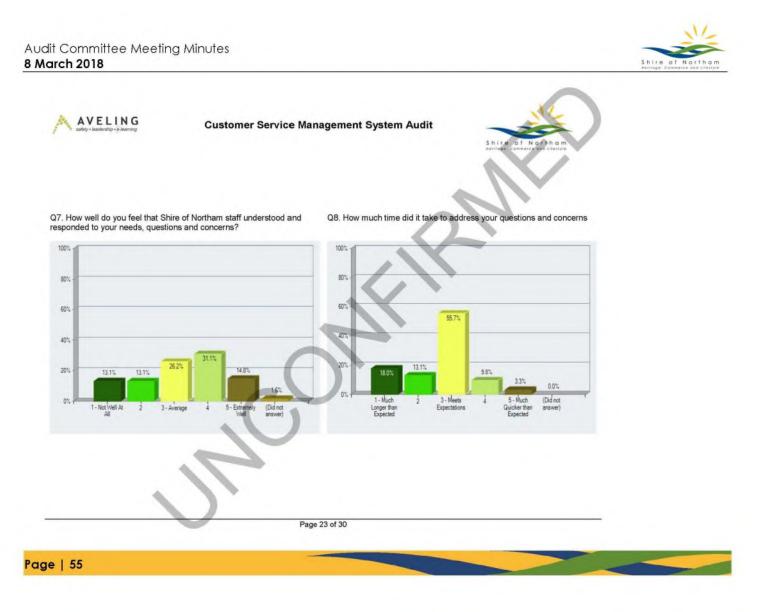

























Customer Service Management System Audit



Q10. Please tell us why you feel that way.

- Always helpful other than when I filled a request for street trees and waited nearly 2 years and had to follow up several times.
- Managers and their assistants will try to avoid speaking with the customers. Bad leadership with no humanistic skills or care for the job.
- Deal with a lot of Shires and response times are good in comparison.
- Same sort of response time as other Shires.
- The staff at the Shire are always courteous and friendly and always follow things through.
- Shire has been very poorly led at both council and senior management levels. Supervisory staff within the works department border on incompetent.
- Inadequate answers from Planning Management.
- Asked for dangerous part of road to be worked on no response.
- They are completely out of touch with the real world and anti-development.
- Months of back and forth emails and phone calls with no satisfactory resolution.
- Always had friendly customer service as I expect in all organisations.
- Most of the staff are there for a paycheck not to do a good job or the right thing by the community.
- · Generally have not had too much of an issue getting a response from the Northam Shire.
- Queries were handled quickly and immediately, not requiring me to return, etc.
- · Very bossy, not understanding.
- Most times it is very good but the ranger service is very poor.
- I don't feel they give a shit about the ratepayer.
- My problem was resolved and the reception staff member was friendly.
- Staff were understanding and responsive to my concerns.

Page 25 of 30
Page | 57







AVELING safety • leadership • e-learning

Customer Service Management System Audit



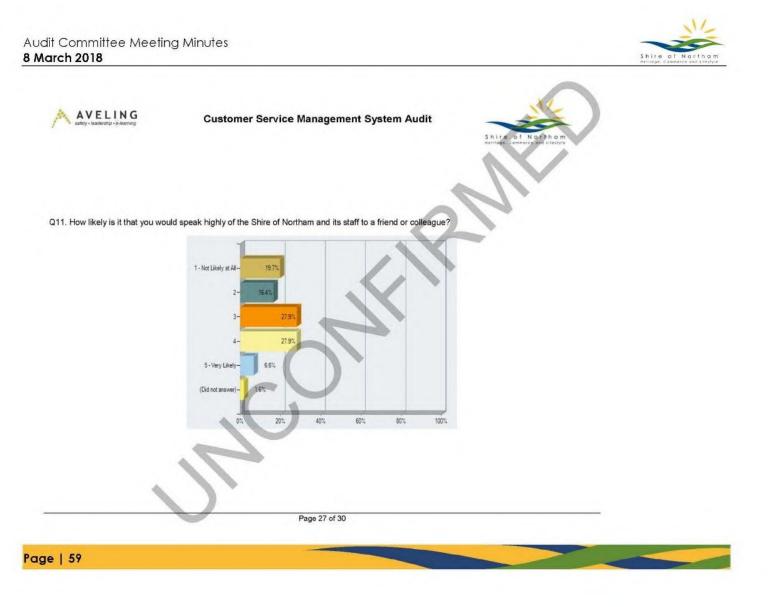
- I am a rate payer. Also chair of 2 community groups and work closely with Shire staff. Some issues take longer to resolve as they include outside services.
- No consistency with who you speak to.
- Some areas of council are great, some are poor, sometime way too old school
- I think they listened and responded to me on the 2 items i addressed with the shire.
- Face to face, friendly and efficient.
- More polite staff and less waiting time than in other Shire offices I have been in contact with.
- The licensing side have been very helpful in the past the shire planning department come across very arrogant and seem to have a chip on their shoulder.
- Senior Staff have little regard for their ratepayers and have the ability to engage with them. Snr staff are not friendly nor helpful to work with.
- The smaller shires we deal with have a smaller and more personal workforce.
- All my concerns have been personally addressed by the staff and answers have been supplied.
- My perception is there is a distinct holier than thou self-importance that treats people as objects. They have forgotten what 'public service' means.
- Do not respond to get the job done effectively in an acceptable time frame. Have to keep going back with the same complaints & I still not satisfied.
- The shire do what is required, no more no less!
- They only have 2 at the front counter and sometimes there is quite a line up but then they are efficient workers.
- Pay huge rates for little to no service.
- They seem to listen well but don't do what they say they will do.
- It's quicker to get in and out.
- There not friendly there just there to do a job.

Page 26 of 30















AVELING

Customer Service Management System Audit



Q12. Do you have any other recommendations, comments, questions or concerns that will help improve the customer service provided by the Shire of Northam?

- No one can make a decision and you have to deal with 10 people and go round in circles to still get no resolution.
- I would like the shire to preserve the establish trees that the town and surround have rather than cutting so many of them down.
- Excellent staff member on front counter Jack and Barbara. Others very ill informed and lack any interest in helping. CEO disengaged, indifferent.
- Another survey to simply go through the motions and tick a local government management objective.
- It's not a good thing to say when talking about the Shire Policies ... "it's not worth the paper it's printed on!"
- Respond to clients queries and action taken on rectifying there concerns.
- Make the staff realise they are here to help the ratepayers not the other way around!!
- Everyone should be treated equal regardless of where you reside in this town. Complaints should be taken seriously & acted on.
- Later opening hours (5pm) as it is difficult to get there after work and they are closed on the weekends.
- Get some new staff on the counter.
- I believe they do a good job apart from the ranger.
- Try helping, try talking and stop threatening legal action for the slightest infraction.
- Not through personal experience, but am aware through discussions, the planning/building staff could be eminently more helpful than they are currently.
- Importance of feedback from Res/RtPyr to Shire to resolve issues. Working as a Team.
- In building, have 1 person dealing with your folder.
- If you say you're going to return a call then do it and don't pass the buck through the shire staff.
- Tidy up the town help everyone go ahead stop knocking ideas.
- Shire send out fire notices to rate payers about fire hazards what about looking after the verges that are fire hazards.
- · I have had regular contact with the Shire office staff over the last eight years, I would say the standard of service has improved during that time.
- Have all staff attend a customer service course.
- Senior staff have excellent employee packages but fail in having the right impersonal or knowledge skills. CEO show little leadership direction.

Page 28 of 30








AVELING **Customer Service Management System Audit** Mainly listen to people for what they want, try to help with their enquiries by directing to the right person, not answer enquiries with little ٠ knowledge. Deal with feral cats immediately. Listened to my submission re the taking down of the old hospital. . See people who walk through the door as real people with feelings. The Northam shire council is filled with are self-important arses who don't ٠ care. Listen, absorb, react appropriately, I pay your wages you inefficient money wasters. . Not much privacy at the counter. ٠ Focus on real issues and assist businesses to grow. . Mostly very accommodating of our requests. Anti-social behaviour is a large problem & tolerated by the authorities, not good enough. . Put words into actions. Follow issues through to a finality.

Page 29 of 30













6. URGENT BUSINESS APPROVED BY PERSON PRESIDING OR BY DECISION

Nil.

7. DATE OF NEXT MEETING

The next Audit Committee meeting is proposed to be held on 23rd May 2018 unless otherwise advised.

8. DECLARATION OF CLOSURE

There being no further business the Presiding Member, Cr C R Antonio declared the meeting closed at 4:54pm.

"I certify that the Minutes of the Audit Committee meeting held on Thursday, 8th March 2018 have been confirmed as a true and correct record."

Presiding Member

__ Date







11.3 COMMUNITY SAFETY COMMITTEE MEETING HELD ON 16TH FEBRUARY 2018

Receipt of Minutes:

RECOMMENDATION / COUNCIL DECISION

Minute No: C.3297

Moved: Cr Williams

That Council receive the minutes from the Community Safety Committee meeting held Friday, 16th February 2018.

CARRIED 9/0

Cr Williams sought clarification in relation to the process of how something occurred at the meeting rather than the accuracy of the minutes. The Chief Executive Officer referred to his advice provided at item 11.1 advising that there are two elements when considering outcomes from committee meetings and if the matter is not in relation to the recommendation from the committee it was suggested that this be dealt with at the next committee meeting.

Adoption of Recommendations:

RECOMMENDATION / COUNCIL DECISION

Minute No: C.3298

Moved: Cr Williams

That Council accepts the updates made to the Community Safety and Crime Prevention Action Plan.

CARRIED 9/0



Attachment 1



Shire of Northam Heritage, Commerce and Lifestyle

Shire of Northam

Minutes

Community Safety Committee 16 February 2018







NOTICE PAPER

Shire of Northam Community Safety Committee

16 February 2018

Committee Members

I inform you that a Community Safety Committee meeting will be held in the Council Chambers, located at 395 Fitzgerald Street, Northam on 16 February 2018 at 2pm.

Yours faithfully

Jason Whiteaker Chief Executive Officer









DISCLAIMER

This agenda has yet to be dealt with by the Council. The Recommendations shown at the foot of each item have yet to be considered by the Council and are not to be interpreted as being the position of the Council. The minutes of the meeting held to discuss this agenda should be read to ascertain the decision of the Council.

In certain circumstances members of the public are not entitled to inspect material, which in the opinion of the Chief Executive Officer is confidential, and relates to a meeting or a part of a meeting that is likely to be closed to members of the public.

No responsibility whatsoever is implied or accepted by the Shire of Northam for any act, omission, statement or intimation occurring during Council or Committee meetings.

The Shire of Northam disclaims any liability for any loss whatsoever and howsoever caused arising out of reliance by any person or legal entity on any such act, omission or statement of intimation occurring during Council or Committee meetings.

Any person or legal entity who acts or fails to act in reliance upon any statement, act or omission made in a Council or Committee meeting does so at that person's or legal entity's own risk.

In particular and without derogating in any way from the broad disclaimer above, in any discussion regarding any planning application or application for a licence, any statement or intimation of approval made by any member or Officer of the Shire of Northam during the course of any meeting is not intended to be and is not taken as notice of approval from the Shire of Northam.

The Shire of Northam advises that anyone who has any application lodged with the Shire of Northam must obtain and should only rely on <u>WRITTEN CONFIRMATION</u> of the outcome of the application and any conditions attaching to the decision made by the Shire of Northam in respect of the application.

The Shire of Northam advises that any plans or documents contained within this agenda may be subject to copyright law provisions (*Copyright Act 1968*, as amended) and that the express permission of the copyright owner(s) should be sought prior to their reproduction. It should be noted that copyright owners are entitled to take legal action against any persons who infringe their copyright. A reproduction of material that is protected by copyright may represent a copyright infringement.







Contents

| 1. | DECLARATION OF OPENING | | | | | |
|----|-----------------------------------------------------------------|--|--|--|--|--|
| 2. | ATTENDANCE | | | | | |
| | 2.1 APOLOGIES | | | | | |
| | 2.2 APPROVED LEAVE OF ABSENCE | | | | | |
| З. | DISCLOSURE OF INTERESTS | | | | | |
| 4. | ELECTION OF A PRESIDING MEMBER | | | | | |
| 5. | CONFIRMATION OF MINUTES | | | | | |
| | 5.1 COMMITTEE MEETING HELD 13 OCTOBER 2017 | | | | | |
| 6. | COMMITTEE REPORTS | | | | | |
| | 6.1 COMMUNITY SAFETY AND CRIME PREVENTION PLAN ACTION UPDATE | | | | | |
| | 6.2 COMMUNITY SAFETY AND CRIME PREVENTION ACTION PLAN REVIEW 20 | | | | | |
| 7. | URGENT BUSINESS APPROVED BY PERSON PRESIDING OR BY DECISION .36 | | | | | |
| 8. | DATE OF NEXT MEETING | | | | | |
| 9. | DECLARATION OF CLOSURE | | | | | |







1. DECLARATION OF OPENING

Acting Chairperson Mr Ross Rayson declared the meeting open at 2.03pm.

The quorum of voting Members is 15. The Committee has reached a quorum.

2. ATTENDANCE

Committee Members:

Chairperson Councillor Executive Manager Community Services Northam Police Wundowie Police Northam Roadwise Committee Health Representative LDAG Northam Chamber of Commerce Department Education Department of Sport and Recreation Department of Housing Local Youth Services Representative Local Youth Services Representative Community Representative Cr Julie Williams Cr Michael Ryan Mr Ross Rayson SSGT Geoff Dickson SGT Jamie Cresswell Mr Cliff Simpson Mr Greg Bentley Mrs Rose Power Ms Esther Bliss Mrs Sharon Bray Ms Emma Draper Mr Attila Mencshelyi Mr Jim Hauraki Ms Jane Atterby Mr Denis Beresford

Committee Ex-Officio Members:

Wundowie Police Community Development Officer Community Services Administration SC Laura Allen Mrs Michelle Blackhurst Ms Brooke Evans

2.1 APOLOGIES

Holyoake Ms Eloise Fewster Department Child Protection and Family Support Mrs Dawn Lamperd

2.2 APPROVED LEAVE OF ABSENCE

Councillor

Cr Rob Tinetti

3. DISCLOSURE OF INTERESTS

| ltem Name | ltem No. | Name | Type of Interest | Nature of Interest |
|-----------|-------------|------|---------------------|--------------------|
| | | | | |
| | | | | 5 |









4. ELECTION OF A PRESIDING MEMBER

In accordance with section 5.12 of the Local Government Act 1995. The members of a committee are to elect a presiding member from amongst themselves in accordance with Schedule 2.3, Division 1.

The members of a committee may elect a deputy presiding member from amongst themselves but any such election is to be in accordance with Schedule 2.3, Division 2.

Should the presiding member not be available or is unable or unwilling to perform the functions of presiding member, then the deputy presiding member, if any, may perform the functions of presiding member.

Four nominations were received to elect Cr Julie Williams as the Presiding Member. Cr Julie Williams accepted the nomination.

Two nominations were received to elect Mr Attila Mencshelyi as the Deputy Presiding Member. Mr Attila Mencshelyi accepted the nomination.









5. CONFIRMATION OF MINUTES

5.1 COMMITTEE MEETING HELD 13 OCTOBER 2017

RECOMMENDATION

Minute No: CSC.041

Moved: Mrs Sharon Bray Seconded: SSGT Geoff Dickson

That Council accepts the minutes of the Shire of Northam Community Safety Committee meeting held Friday, 13 October 2017 be confirmed as a true and correct record of that meeting.

CARRIED 15/0









6. COMMITTEE REPORTS

6.1 COMMUNITY SAFETY AND CRIME PREVENTION PLAN ACTION UPDATE

| Address: | | | | | | |
|-----------------------------------------------------------|-----------------------------|--|--|--|--|--|
| Owner: | Shire of Northam | | | | | |
| File Reference: | 1.3.12.1 | | | | | |
| Reporting Officer: Community Development Officer | | | | | | |
| Responsible Officer: Executive Manager Community Services | | | | | | |
| Voting Requirement | Simple or Absolute Majority | | | | | |

BRIEF

To update the Committee on the Community Safety and Crime Prevention Plan actions.

ATTACHMENTS

Attachment 1: AODMP Meeting Notes

BACKGROUND / DETAILS

The Shire of Northam Community Safety and Crime Prevention (CSCP) Plan 2016-2020 is a four year strategic outlook for the Shire of Northam that aims to map the issues of primary concern to the community and document the strategies and partnerships to deal with these issues.

Together with key partners, the Shire of Northam is committed to ensuring continual improvements to community safety with a particular emphasis on minimising the occurrence and opportunity for antisocial and criminal activity.

The CSCP Plan 2016-2020 has brought all of the current data together to help the Committee to understand 'What is the Northam story'. This will help the Committee to reconcile where the facts and the perceptions differ.

CONSIDERATIONS

Strategic Community / Corporate Business Plan

Objective: Create an environment that provides for a caring and healthy community.

- Strategy: Provide community services to uphold public safety standards.
- Action: Review and implement the Shire of Northam Community Safety and Crime Prevention Plan

Financial / Resource Implications

N/A







Legislative Compliance N/A

Policy Implications N/A

Stakeholder Engagement / Consultation N/A

Risk Implications

N/A

OFFICER'S COMMENT

The Shire of Northam's Community Development Officer will provide an update on recent activities.

Criminal or Offending Behaviour

- Crime Statistics SSGT Geoff Dickson to provide update
- Lock and Light Program SSGT Geoff Dickson to provide update Wundowie and Bakers Hill communities not responding to the program.
- AODMP Committee Michelle Blackhurst to provide update Syringe Disposal Units Items to be discussed with AODMP Committee

Criminal or Offending Behaviour Current Focus:

• Keeping Kids in School program – Brooke Evans to provide update

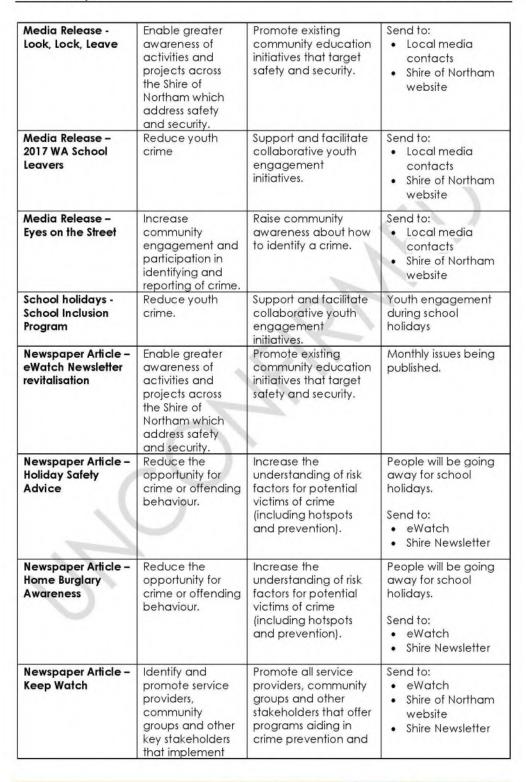
Community Awareness

| Action | Objective | Strategy | Comment |
|-----------------------------------------------------------------|------------------------------------------------------------------------------------------------------------------------------------------------------------------------------------|-----------------------------------------------------------------------------------------------------------------------------------------------------------------------------------------------|------------------------------------------------------------------------------------------------------|
| Media Release – Keeping Kids in School | Reduce the opportunity for crime or offending behaviour | Raise community awareness about the relationship between crime prevention and the physical design of their property | Send to: Local media contacts Shire of Northam website |
| Media Release – Keep Watch to Prevent Toddler Drowning | Identify and promote service providers, community groups and other key stakeholders that implement community safety and crime prevention initiatives | Promote all service providers, community groups and other stakeholders that offer programs aiding in crime prevention and deliver their service in the Shire of Northam. | Send to: • Local media contacts • Shire of Northam website |















| | community safety and crime prevention initiatives | deliver their service in the Shire of Northam. | |
|---------------------------------------------------------------------------------------------------------|-----------------------------------------------------------------------------------------------------------------------------------------|----------------------------------------------------------------------------------------------------------------------------------------|----------------------------------------------------------------------------------------------------------|
| Newspaper Article – Drop 5 to Save Lives | Enable greater awareness of activities and projects across the Shire of Northam which address safety and security. | Promote existing community education initiatives that target safety and security. | Using one of the #avonlocalsfrivingch ange photo messages each month |
| Newspaper Article – Parcel Theft | Increase community engagement and participation in identifying and reporting crime. | Raise community awareness about how to identify a crime. | Promoted in the newspaper, through the Shire's eNewsletter and the Shire's Facebook page. |
| Newspaper Article – Keeping Kids in School | Reduce the opportunity for crime or offending behaviour | Raise community awareness about the relationship between crime prevention and the physical design of their property | Promoted in the newspaper, through the Shire's eNewsletter and the Shire's Facebook page. |
| Newsletter Article & Social media campaign using Roadwise Photo Message – School is Back | Enable greater awareness of activities and projects across the Shire of Northam which address safety and security. | Promote existing community education initiatives that target safety and security. | School holidays finished and kids are back at school. |
| Promote Emergency Services Message – Are You Bushfire Ready? | Enable greater awareness of activities and projects across the Shire of Northam which address safety and security. | Promote existing community education initiatives that target safety and security. | Promoted through Social Media, Shire website and newsletters. |
| Use of #safernorthamshire | To link all the initiatives and create awareness of the efforts of the Community Safety Shire | Enable greater awareness of activi- ties and projects across the Shire of Northam which address safety and security. | Greater awareness and promotion of our Committee brand. |

Community Awareness Current Focus:

- Committee involvement in sharing community safety posts.
- Use of #safernorthamshire
- Community Safety Corner on Social Media First week of the each month, promoting same messages through eWatch, Newsletters and Facebook. Investigating the opportunity to





Shire of Northam Heritage, Commerce and Diretyle

have this information published in a regular spot of the Avon Valley Advocate.

- eWatch revitalisation
 - Northam Police (November & December issues)
 - Wundowie Police (November, December & January issues)
- Water safety (Keep Watch campaign)

Building Partnerships

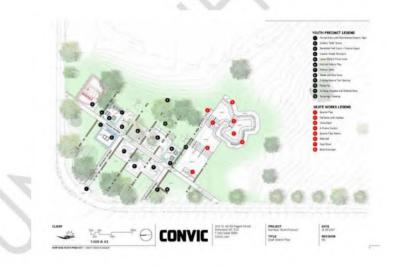
• Night Hoops Program – Michelle Blackhurst to provide update

Building Partnerships Current Focus:

- Neighbourhood Watch Groups Brooke Evans to provide update.
- Shire Collaboration project (Northam, Toodyay & York) Michelle Blackhurst to provide update
- Community Grants Brooke Evans to provide update.
 Committee members to identify and encourage groups to think about new community safety projects.

Community Design

• Youth Precinct – Michelle Blackhurst to provide update



 CCTV Project update – SSGT Geoff Dickson and Michelle Blackhurst to provide update.









Community Design Current Focus:

- Traffic calming devices Wundowie. The Shire is working with SGT James Cresswell and preliminary designs are currently being developed.
- An application has been submitted for funding for the Wundowie CCTV network. Pending response.
- CCTV Project update alignment with the state CCTV Strategy. Also Mapping CCTV requirements for Northam and Wundowie, and looking at funding opportunities.
- Bernard Park in Northam Locking toilets at night, turning off Wifi after 7pm and installing signage "Drinking in a public place is an offence ..."

DISCUSSION

POLICE STATISTICS

SSGT Geoff Dickson provided an update on crime statistics within the Northam area:

- Three main crime types (burglary; property damage; and stealing)
- Currently tracking under the median
- 2017 statistics sit remarkably lower than the past four years
- 141 less burgularies to the same time last year
- Property damage (breaking into cars) tracking the median recently. 22% drop to the same time last year
- Also a 22% drop in reported stealing crimes over the last year.

SGT Jamie Cresswell provided an update on the crime statistics within the Wundowie and Bakers Hill areas:

• 20% drop in reported burglary, property damage and stealing crimes over the last year.









• Wundowie Police have been able to organise covert cameras through WA Police. WA Police place the camera and send through data to Wundowie Police. Have received footage of hooning.

SC Laura Allen stated that there had been escalated retail theft with the opening of the new Shopping Centre in Northam. Many of the larger retail chains don't report the theft. SSGT Geoff Dickson advised that he had met with a shop owner within the new complex to encourage shop owners to be more proactive with preventing the opportunity for crime and to ring and report theft immediately.

Ms Michelle Blackhurst advised that WA Police provide a free service to businesses that includes a visit to the shopfront to provide information and possible changes to reduce the opportunity for theft. The Shire of Northam will work with the Chamber of Commerce to make this service available to local businesses. SSGT Geoff Dickson advised that local police are more than happy to meet with new shop owners to design out crime.

CCTV EXPO

The CCTV expo has been postponed from the date in March. The expo will provide businesses and individuals the opportunity to discuss their needs with providers. SSGT Geoff Dickson advised that a similar event had been held two years ago and was very successful.

LOCK AND LIGHT PROGRAM

SSGT Geoff Dickson advised that they were revitalising the program. They are in the process of assessing 18 homes. The process of the program is being improved based on previous feedback to make the process more efficient. It has being challenging to target the right people for the program.

SGT Jamie Cresswell advised that despite advertising the program through Facebook, eWatch, mailouts and flyers there has not been much interest in Lock and Light within the Wundowie and Bakers Hill area. Ms Michelle Blackhurst advised that the Shire of Northam would liaise with the progress associations to promote the program.

Ms Michelle Blackhurst advised that she had completed a number of the assessments and was surprised to discover that many families were not taking steps as simple as photographing and marking their belongings.

ALCOHOL AND OTHER DRUGS MANAGEMENT PLAN

Ms Michelle Blackhurst advised that she would act as the link between these two committees. The notes from the previous meeting had been passed around earlier.







There is currently an issue with syringe disposal units being broken into for needles to be re-used. The Shire of Northam has recently replaced 10 units that will prevent these break-ins. The disposal units that have been removed can be re-used.

There have been reports of syringes and other sharp objects found in playgrounds within the past weeks. The Depot sift the sand as often as they can, however the Shire will advise residents of these incidents and the importance of being vigilant and reporting.

Mr Greg Bentley queried whether the toilets were being locked at night. Mr Ross Rayson advised that at present they were not.

Mr Jim Hauraki queried the possibility to replace the sand with soft fall. Mr Ross Rayson advised that the soft fall is easily damaged, highly flammable and very expensive.

Cr Michael Ryan queried whether these areas of concern are within the range of the CCTV cameras. SSGT Geoff Dickson advised that they are, however it is a very timely exercise to review the footage and this is something that the police do not do.

KEEPING KIDS IN SCHOOL

Ms Michelle Blackhurst advised that the Keeping Kids in School program would give local businesses the right to refuse service to school aged children during school hours to reduce truancy.

Ms Brooke Evans advised that herself and Ms Michelle Blackhurst had visited a number of local businesses and are working with the Chamber of Commerce to provide information and posters to implement the Keeping Kids in School Program. Ms Sharon Bray advised that she has also passed the relevant information along to the schools within the Shire.

SSGT Geoff Dickson advised that local police and the Department of Education had been working together on the GETTING KIDS TO SCHOOL PROGRAM. Ms Sharon Bray advised that during the first couple of weeks of school, local police had knocked on doors to get kids to school. She advised that this initiative has had a huge impact and the Keeping Kids in School program would be a part of keeping these kids in the classroom.

NIGHT HOOPS

Ms Jane Atterby advised that Tournament 2 had been held in Term 4. This tournament did not have as high attendance as the first tournament, as a result next year tournaments will be held in Term 2 and 3 (outside of basketball season).







Ms Jane Atterby advised the program was a huge success with no juvenile crime reported during the time of the program. She is currently working with the Shire of Northam to secure funding to continue the program.

Mr Ross Rayson added that this was a great collaborative initiative and that all committee members were encouraged to volunteer to assist with the smooth running of the program.

NEIGHBOURHOOD WATCH

Ms Brooke Evans advised that the Shire of Northam has continued working with the admins of several Neighbourhood Watch Groups from across the Shire to provide information on current initiatives and determine areas of concern. The admin group is working towards establishing a Neighbourhood Watch Group for the entire Shire of Northam.

COLLABORATIVE AVON COMMUNITY SAFETY APPROACH

Ms Michelle Blackhurst advised that this committee has being used as a best practice example. She will be working alongside the Shire of Toodyay and the Shire of York to provide a coordinated approach to community safety and crime prevention across the Avon Valley.

COMMUNITY GRANTS

Ms Brooke Evans advised that the community grants program was now open. Committee members are welcome to approach groups to encourage appropriate applications be submitted with a community safety focus.

YOUTH PRECINCT

Ms Michelle Blackhurst advised that the construction works for the Northam Youth Precinct would shortly be going out for tender.

The Shire of Northam are applying for funding from Lotterywest to assist with the Precinct being completed at one time rather than through several stages. Lotterywest are very keen to become involved in the project.

Mr Ross Rayson advised that the Precinct should be completed by September/October 2018.

CCTV PROJECT

Ms Michelle Blackhurst advised that all new equipment was in place, they are currently fine tuning the system.

The Shire of Northam will become a donor site for the State CCTV Strategy, meaning the system will be accessible to Police from other locations. The State CCTV Strategy will have limited use to our network and will have no impact on our use.





| Community | Safety Committee Meeting Minutes | |
|-------------|----------------------------------|--|
| 16 February | 2018 | |



SSGT Geoff Dickson advised that MainRoads have installed a cluster at the Road Train assembly area. This is a high crime area.

Ms Michelle Blackhurst advised that an application for funding for a full overhaul of the Wundowie CCTV system was submitted late last year and is currently pending response.

Mr Denis Beresford queried whether our network is capable of taking on additional private cameras. Ms Michelle Blackhurst and SSGT Dickson advised that there is potential to add private cameras, however the storage capacity is a current issue. It is required to hold 30 days of consecutive footage.

The cameras are working well and the battery capacity has been improved. The committee are welcome to come and see the viewing platform.

BERNARD PARK

Mr Ross Rayson advised that in order for the toilets to be locked at night a locking mechanism will need to be purchased. This will need to be added to Council's budget.

The Shire of Northam is in the process of adding signage (drinking in a public place) to the Park.

Mr Ross Rayson advised that the issue with turning off the wifi is then it isn't accessible to the visitors in town. Mr Greg Bentley queried whether the wifi was actually attracting crime activity in the Park. SSGT Geoff Dickson advised that people are using the facilities in Bernard Park to live and this is increasing the alcohol and drug use in the area.

The Shire will secure the power at the sound shell so it is no longer available to the public.







ATTACHMENT 1

Good morning all,

Happy Tuesday!

Thank you to those who were able to make it to the final Northam AODMP meeting of 2017, I understand it is a busy time of year and your presence was very much appreciated. With small numbers around the table we were still able to strategically plan the next steps for the AODMP. Minutes were not recorded for this meeting as I felt only an email update necessary.

Northam AODMP 2018

Community Perception Survey

The results from the community perception survey that was run earlier in 2017 have been received from the MHC, please find attached a summary of these results.

To assist our AODMP priorities as we work through the redevelopment process, we will be rolling out the community perception survey again early 2018. This second roll out phase will utilise the survey monkey link developed by the Mental Health Commission, and will include additional question on mental health in the community.

Once finalised by the MHC and the link has been received this will be distributed to the group (please note: a link will be provided on the Shire of Northam webpage, with preface content that is required to be read before commencing the survey. For all social media, please direct to the Shire of Northam webpage in addition to discussing with myself or Elauise Hawkins).

Stakeholder survey

A survey will be developed and sent to all stakeholders that are on the email distribution list for the Northam AODMP, this survey will be used to gauge agency commitment, satisfaction and updated contact list for appropriate amendments that are required to be made to the Terms of Reference.

Once developed this will be sent to the group prior to the redevelopment workshops in February 2018.

Redevelopment workshops (no meeting 16/02)

Please note: the meeting previously scheduled for Friday 16th of Feb has been <u>cancelled</u> (I will send out a cancellation following this email).

1









As the Northam Shire AODMP has reached the end of its two year span, as a group it is imperative to review the priorities focused on and strategies that are put in place. The two 3-hour redevelopment workshops have been scheduled for February and March 2018, the dates for these are Friday 23rd February and Friday 16th March (both 9am -12pm).

In preparation for these workshops, please bring to the table any updated statistics or information that could support the direction of the plan priorities moving forward.

Local agency input is vital during these workshops to ensure each agency is provided with an opportunity to contribute to the plan, whilst reinforcing that our priority areas and strategies are achievable at a local level. It would be very much appreciated if each agency organised for a representative to attend these workshops.

Other Business

Updated NSP training available (flyer attached)

A new NSP training package had been developed by the Sexual Health and Blood-borne Virus Program (SHBBVP), in collaboration with the Mental Health Commission (MHC).

This new package is hosted on the MHC online learning portal, which can be accessed at the following link: <u>http://aodelearning.mhc.wa.gov.au/</u>

The course is self-directed, taking approximately 3 hours - you can log out and back into the package at any time to complete remaining modules. Participants who complete the training will receive an accredited certificate of completion (through the Australian College of Nursing) is available to print off after completion of the entire package, including the final assessment and post evaluation submission.

Shire of Northam Community Grant open in Feb

The Shire of Northam Community Grants round will open in February 2018, available to non-profit community based organisation, sporting groups and school to assist with the implementation of project. For more information: https://www.northam.wa.gov.au/funding-opportunities.aspx

Alcohol Advertising Review Board

There was discussion of concern regarding the private electronic bill board on Great Eastern Highway in the Shire of Northam, and the advertising of alcohol products. As a reminder, I have attached the presentation that Elouise Hawkins delivered to the Northam AODMP group earlier this year.

The Alcohol Advertising Review Board accepts complaints about alcohol ads from the Australian community. It's very simple all you need is a picture or link to the ad and briefly explain why it concerns you, and either:

- email: complaints@alcoholadreview.com.au
- o visit https://www.alcoholadreview.com.au/make-a-complaint/ and fill in the online form
- o phone (08) 9266 7117.

I would like to also take this opportunity to sincerely thank you all for your contributions to the Northam AODMP in 2017. I wish you all a very safe and relaxing festive season and hope you all manage to have a well-deserved break! I look forward to working with you all in 2018.

2







6.2 COMMUNITY SAFETY AND CRIME PREVENTION ACTION PLAN REVIEW

| Address: | |
|-----------------------------|--------------------------------------|
| Owner: | Shire of Northam |
| File Reference: | 1.3.12.1 |
| Reporting Officer: | Community Development Officer |
| Responsible Officer: | Executive Manager Community Services |
| Voting Requirement | Simple or Absolute Majority |

BRIEF

To seek Committee recommendation for the adoption of the updated 2017-2021 Community Safety and Crime Prevention Plan.

ATTACHMENTS

Attachment 1: Community Safety and Crime Prevention Plan - Action Plan

BACKGROUND / DETAILS

The current Community Safety and Crime Prevention Plan is nearing completion. Committee members have been provided the opportunity to provide input initially via email. The Committee is now asked to review and finalise the changes and recommend the adoption of the 2017-2021 Community Safety and Crime Prevention Plan.

CONSIDERATIONS

Strategic Community / Corporate Business Plan

- Objective: Create an environment that provides for a caring and healthy community.
- Strategy: Provide community services to uphold public safety standards.
- Action: Review and implement the Shire of Northam Community Safety and Crime Prevention Plan

Financial / Resource Implications

Legislative Compliance N/A

Policy Implications

Stakeholder Engagement / Consultation

Page | 20





N/A

Risk Implications

N/A

OFFICER'S COMMENT

As most of the previous strategies have been completed, Officers are seeking Committee input into developing new strategies and additional actions to complete outstanding strategies.

Committee has provided feedback via email. Feedback has been included in the Community Safety and Crime Action Plan. **Please refer to the Action Plan supplied at the meeting.**

DISCUSSION

Ms Michelle Blackhurst advised that updates had been made to the plan based on the feedback provided via email. The copy distributed at the meeting was the latest copy.

RECOMMENDATION

Minute No: CSC.042

Moved: Mr Attila Mencshelyi Seconded: Mr Ross Rayson

That Council accepts the updates made to the Community Safety and Crime Prevention Action Plan.

CARRIED 15/0









ATTACHMENT 1





Shire of Northam Community Safety and Crime Prevention Plan 2017-2021







Acknowledgements

The Shire of Northam acknowledges the considerable input into the Community Safety and Crime Prevention Plan 2017-2021 by the Northam Community Safety Committee.

We acknowledge and thank the Northam Police, Northam Roadwise Committee, Department of Health (Health Promotion), Local Drug Action Group, Northam Chamber of Commerce, Department of Education, Department Sport and Recreation, Housing Authority, Northam PCYC, Department of Child Protection and Family Support, Department of Main Roads and the Shire of Northam community.

Background

The Shire of Northam Community Safety and Crime Prevention (CSCP) Plan 2016-2020 is a four year strategic outlook for the Shire of Northam that aims to map the issues of primary concern to the community and document the strategies and partnerships to deal with these issues.

A partnership approach is viewed by the Shire of Northam as particularly important to deal effectively with the variety of factors that influence Community Safety. The Shire recognises that partnership based strategies are the key to improving Community Safety outcomes.

The Shire of Northam CSCP Plan 2016-2020 considers the perception of crime as well as the actual crime. A safe community is one where community members are able to pursue the fullest life possible without fear or hindrance from crime and disorder, making their feelings of safety as important as their actual level of safety.



Together with key partners, the Shire of Northam is committed to ensuring continual improvements to community safety with a particular emphasis on minimising the occurrence and opportunity for antisocial and criminal activity. By improving the community safety and crime prevention of the area, the Shire of Northam seeks to achieve our vision for Northam to be a vibrant growing community that is safe, caring and inclusive.

The Shire's Role in Community Safety

The Shire of Northam is responsible to address the quality of life issues that impact on residents

The Shire provides direct service delivery that influences both perceived and actual Community Safety concerns. In particular the Shire delivers Community Safety service outcomes through its Consolidated Local Laws (2005) and through its designated role in a range of State legislation including service delivery related to:

- Cat Act (2011)
- Dog Act (1976) Emergency Management Act (2005)
- Bush Fires Act (1954)
- Litter Act (1979)
- Control of Vehicles (Off-Road Areas) Act (1978)
- Health Act (1911)
- Food Act (2008)
- Environmental Protection Act (1986)
- Tobacco Products Control Act (2006) Liquor Control Act (1988)
- Biosecurity and Agriculture Management Act (2007)

Local government has an important role to play in emergency management for the local community. Although the Shire of Northam is not a provider of emergency services, the Shire's role is to support emergency services and the community both during and after emergencies. Bushfires during the summer season and storm damage during winter are the most common emergency management issues for the Shire.

Ranger Services are an important component of local government operations, particularly in relation to community safety. Rangers respond to community complaints and concerns relating to dogs, animals and parking issues. The Rangers provide a presence









on the street and assist with the prevention and outbreak of bush fires

Environmental Health Services are another important component of local government operations and can have an impact on community safety. Environmental Health Services are responsible for approving and licensing a wide variety of operations within the Shire including Kennels, Caravan Parks, Food Premises, Hairdressers, Lodging Houses, Public Events, Public Buildings, Skin Penetration Premises (such as Beau-Tattooists, Nail Salons and Acupuncturists), Stall Holders and Traders, Temporary Food Stalls and Wastewater Disposal Systems.

Environmental Health Services also support community safety, dealing with the inspect of premises following an application or complaint, water testing, accommodation, food safety, pest and disease control. The Northam Public Health and Wellbeing Plan is currently under development and will ensure these services continue to be implemented to improve the health and safety of the community.

The Shire of Northam is in the position to facilitate partnerships between government, non-government, business, community groups and individual residents. It acknowledges the important role of facilitating Community Safety outcomes between stakeholders across the Shire.

Process of Developing the Plan

As part of the State Community Safety and Crime Prevention Strategy (2004), a joint initiative between the State Government and the Town / Shire of Northam was formed to develop a Community Safety and Crime Prevention Plan for 2007-2010.

Community residents were engaged by the Shire of Northam late 2010 to provide feedback about community safety and crime prevention and this was using a survey and key stakeholders were engaged through a workshop to identify the key community safety and crime prevention issues and strategies for the Shire of Northam for the next four years.

The key issues identified were:

- Antisocial Behaviour; including illegal drug and alcohol use.
- Break-ins; both house and business.

Wilful Damage; including vandalism and graffiti.

The key issues identified formed the primary objectives for the Shire of Northam CSCP Plan 2011-2015.

The Shire of Northam CSCP Plan 2011-2015 was reviewed in February 2015 and as a number of strategies still required action, recommendations were made for the development of the CSCP Plan 2016-2020.

Building the Shire of Northam Picture

The process of building a picture of the Shire of Northam to understand the crime and safety issues has involved the analysis of crime data supplied by the WA Police, desktop research, feedback from local community members and input from key stakeholders.

Documents which inform the CSCP 2017-2021:

- CSCP 2016-2020
- Community Perception Survey Report Community CPS Focus Group Meeting Report The Shire of Northam CSCP Plan 2011-2015
- Wheatbelt Youth Strategy 2012-2017
- WALGA WAPol Crime Statistics by LGA

Crime Data

.

The Shire of Northam receives crime data on a monthly basis and this is broken down into crime category, specifying the area of the Shire that each crime has occurred. This data is graphed to help the Shire of Northam to understand what the issues are and where they are occurring.









<u>Community Perception Survey</u> The Shire of Northam engaged a consultant to undertake a Community Perception Survey (CPS) in February 2015 to gauge the opinions of the community about issues that they perceive to be effecting them. The results of the CPS indicated that there is a growing concern that the Shire of Northam is an unsafe place, driven by concerns with drug use, criminal activity and undesirable behaviour increasing in the area. Crime, particularly break-ins and theft are a concern and some residents do not feel safe in their homes.

CPS Focus Group Meetings

In response to community concerns with safety in the CPS, the Shire of Northam commissioned a series of focus groups to help define the problem and create an action plan for the Council's consideration. While many people love living in the Shire of Northam for the country lifestyle and sense of community, it has a reputation for high levels of youth crime, unemployment, substance abuse and road fatalities. The root cause is attributed to poor parenting in a small proportion of dysfunctional families, with youth lacking boundaries and a sense of belonging

The community members participating in the focus group discussions identified key issues for the Shire to action:

Reputation Management

- Improve the overall safety experiences for residents.
- Develop a PR campaign to improve the Shire's reputation.

Leadership and Advocacy

- Communicate the Shire's plan for addressing safety concerns.
- Foster strong partnerships with key stakeholders to attract required funding, infrastructure and services.
- Strengthen relationships with local service providers and coordinate a joint program to set and achieve shared goals.

Improved Infrastructure

- Upgrade and extend the CCTV program.
- Partner with Main Roads for better road design and maintenance, including more responsive effective repairs, safer edges and and

shoulders, and improved opportunities for overtaking.

- Implement the Bakers Hill Concept Plan to improve safety on Great Eastern Highway, with safer speed limits and improved parking. Improve local roads and footpaths.
- Conduct a lighting audit and upgrades.
- Extend mobile phone coverage in rural areas.

Desktop Research

The Shire conducted a desktop research initiative which considered international, federal, state and other local government's trends and best practice in Community Safety. The findings from this research were then translated into relevance and importance in the context of demography and suburb characteristics within the Shire of Northam.

The process of updating the CSCP Plan 2016-2020 has included analysis of crime data supplied by the WA Police, desktop research, feedback from local community members and input from key stakeholders to enable the identification of implementation strategies and partnerships, including shared responsibilities.









Key Stakeholders

Central to the implementation and evaluation of the Community Safety and Crime Prevention Action Plan is the establishment of partnerships with community stakeholders to encourage shared responsibility and ownership of the plan.

The Shire of Northam Community Safety Committee (hereto referred to as the Committee) is a formally appointed committee of Council and their objective is to enhance community safety and reduce criminal and anti-social behaviour through a collaboration of key interests and agencies.

The Committee consists of representatives from government, non-government, police and community agencies at the local level who share a collective commitment and expertise in relation to community safety and perceptions of safety.

The Committee includes representatives from:

- Shire of Northam
- Northam and Wundowie Police Northam Roadwise Committee
- Department of Health (Health Promotion)
- Local Drug Action Group
- Northam Chamber of Commerce
- Department of Education
- Department Sport and Recreation
- Housing Authority
- Youth services
- Community members

The Committee ex-officio members include representatives from: Shire of Northam

- Department of Child Protection and Family Support
- Department of Main Roads
- Department Fire and Emergency Services

A strong focus has been placed on developing and maintaining strong partnerships with key stakeholders and the community to effectively address the priority issues.

Focus Areas

The focus areas for the CSCP Plan 2016-2020 have been informed by recent community consultation, discussions with key stakeholders and research on crime and safety. A comprehensive range of issues were identified during the research and community engagement process with varying degrees of emphasis across different areas of the Shire.

The crime statistics together with Police intelligence indicate that the two most prominent priorities for the Shire of Northam are currently:

- 1 Youth Crime - youth engagement and diversionary programs. Target Hardening - educating community mem-
- 2 bers about how to improve personal security.

The following four focus areas have been identified to improve community safety throughout the Shire of Northam:

Criminal or Offending Behaviour

The Shire aims to work with key stakeholders and community members to increase community partici-pation in identifying and reporting of crime. Strong community links can result in detecting and reducing levels of crime, as suspicious activity is more likely to be reported to police

By increasing the understanding of risk factors for potential victims of crime, community members will increase safety measures making it more difficult for criminals to offend.

Objectives:

- Reduce the opportunity for crime or offending 1.1 behaviour.
- 1.2 Increase community engagement and participation in identifying and reporting of crime
- 1.3 Maintain the Northam Shire Alcohol and Other **Drugs Management Plan**
- Reduce Youth Crime. 1.4

Community Awareness

The Shire aims to increase community awareness and understanding of how to prevent crime and improve community safety. Through awareness programs the community will better understand the local environment and its associated risks, helping them to make informed decisions. This will also contribute to a better quality of life by reducing unjustified fears held by the community.









Objectives:

- 2.1 Improve the community perception of crime in the Shire of Northam.
- 2.2 Enable greater awareness of activities and projects across the Shire of Northam which address safety and security.

Building Partnerships and Participation Working with key stakeholders and community groups to plan and implement community safety and crime prevention initiatives is a priority. Responsive programs such as alcohol and drug education for young people, diversionary programs for young offenders, and early intervention education initiatives have been developed by experts in these field areas.

Objectives:

- Support and facilitate the Shire of Northam 3.1 Community Safety Committee.
- and promote service 3.2 Identify providers. community groups and other key stakeholders that implement community safety and crime prevention initiatives.
- Identify partnering Local Government Authori 3.3 ties and implement collaborative sub0regional community safety and crime prevention initiatives.

Community Design

'Designing Out Crime' focuses on the planning and design of places, spaces and buildings and can assist in reducing crime through improvements to the physical environment.

Built and environmental factors such as lighting, surveillance, open spaces with clear sight lines and the ability to seek refuge are well documented as key elements that influence peoples' perceptions of community safety in public spaces.

Designing Out Crime can be factored into future community facility developments or upgrades and can improve existing community facilities that are often exposed to criminal or offending behaviours.

Objective:

Adopt and implement 'Crime Prevention 4.1 Through Environmental Design' (CPTED26) principles.



Where to From Here

The Northam Community Safety Committee will have primary responsibility for the monitoring and review of the plan. The desired outcomes of the Plan will be delivered in partnership with key stakeholders. A summary of the Plans achievements each year will be presented to Council and published on the Shire of Northam website.

It is to be noted that the Action Plan is a 'living document' and as such additional strategies (in line with the focus areas) may be added, and further stake-holders can be seconded to assist with the implementation of these strategies.

Required funding will be sought from the Office of Crime Prevention and other relevant funding bodies to assist with implementing strategies. The progress of this plan will be evaluated on a bi-monthly basis to effectively monitor the progress and impact of these actions.

Further Information

The Shire of Northam Community Safety and Crime Prevention Plan 2017-2021 is available to download on our website www.northam.wa.gov.au.

For further information regarding the Shire of Northam Community Safety and Crime Prevention Plan 2017-2021 please contact the Shire of Northam Community Development Officer on telephone 9622 6100 or email records@northam.wa.gov.au.







SHIRE OF NORTHAM COMMUNITY SAFETY AND CRIME PREVENTION PLAN

AIM: To improve the safety of the community and reduce crime in the Shire of Northam.

| Focus | CRIMINAL OR OFFENDING BEHAVIOUR | COMMUNITY AWARENESS | BUILDING PARTNERSHIPS & PARTICIPATION | |
|-------|---------------------------------------|------------------------|---------------------------------------------|--|
|-------|---------------------------------------|------------------------|---------------------------------------------|--|

Community Issues

| Alcohol and Other Drugs | х | x | x | |
|-------------------------|---|---|---|---|
| Anti-social Behaviour | x | x | x | x |
| Assault | х | x | x | x |
| Burglary - Business | х | х | x | x |
| Burglary - Residential | x | x | x | x |
| Domestic Violence | x | х | x | |
| Driving Behaviours | х | х | x | x |
| Graffiti | x | х | x | x |
| Theft | х | x | x | x |
| Wilful Damage | x | x | x | x |

| Objectives | 1.1 Reduce the opportunity for crime or offending behav- iour. | 2.1 Improve the community percep- tion of crime in the Shire of Northam. | 3.1 Support and facilitate the Shire of Northam Community Safety Committee. | 4.1 Adopt and imple- ment 'Crime Preven- tion Through Environ- mental Design princi- pals. |
|------------|---------------------------------------------------------------------------------------------------------------------------------------------------------------------------------------------------------------------------------|-------------------------------------------------------------------------------------------------------------------------------------------|-----------------------------------------------------------------------------------------------------------------------------------------------------------------------------------------------------------------------------------------------------------------------------------------------------------------------------------------|--------------------------------------------------------------------------------------------------------|
| | 1.2 Increase community engagement and participation in identifying and reporting of crime. 1.3 Maintain the Northam Shire Alcohol and Other Drugs Management Plan 1.4 Reduce youth crime. | 2.2 Enable greater awareness of activi- ties and projects across the Shire of Northam which address safety and security | 3.2 Identify and promote service providers, community groups and other key stakeholders that implement community safety and crime prevention initiatives. 3.3 Identify partnering Local Government Authorities and implement collaborative sub-regional community safety and crime prevention initiatives. | |

ACTION PLAN







ACTION PLAN - FOCUS AREA ONE

Criminal or Offending Behaviour

Objective 1.1 Reduce the opportunity for crime or offending behaviour.

| Strategies | Actions | Comment |
|---------------------------------------------------------------------------------------------------------------------------------|--------------------------------------------------------------------------------------------------------------------------------------------------------------------------------------------------------------------------------------------------------------------------------------------------------------------------------------------------------------------------------------------------------------------------------------------------------------------------------------------------------------|-------------------------------------------------------------------------------------------------------------------------------------------------------------------------------------------------------------------------------------------------------------------------------------------------------------------------------------------------------------------------------------------------------------------------------------------------------|
| Increase the understanding of risk factors for potential victims of crime (including hotspots and prevention). | Promote and support eWatch - public circulation of crime facts and figures. Market at least one crime prevention tip per month as per title CSCP Communications Plan. | Ongoing Marketing activities scheduled for release and presented at each bi-monthly CSC meeting. |
| Raise community awareness about the relationship between orime provention and the physi- cal design of their property. | Educate and encourage community members to improve security measures in residential buildings through the provision of checklists and information. Investigate and implement look, lock, leave vehicle safety signage program. Promote the Burgiar beware program. Provide the community with 'Do it Yoursel' security audits'. Market at least one 'designing out crime' to por month as per the CSCP Communications Plan. | See Communications Plan 'Do it Yourself' security audits' have been provided on the Shire of Northam website and have been marketed as per the Communications Plan. At least one 'designing out crime' tip is being promoted per month as per the CSCP Communications Plan. |
| Support the Northam Chamber of Commerce to engage with local business to reduce the opportunity for crime. | Encourage shop owners to ask for identification when suspicous shoppers request to use Pay Wave. Distribute to the Chamber information brochures targeting shop owners to reduce crime. Facilitate business education on appropriate CCTV. Contribute crime prevention tips to the Chambers of Commence monthly newsletter. Heighton awareness about how to design out crime with appro- priate shop layout. | Business CCTV education session is being planned. This will involve a parthership between the Folice, CCTV egupment providers, the Northam Chamber of Commerce and the Shire of Northam. It will be hosted at the North- am Recreation Centre and be delivered as an Expo. Date to be determined. Information brochures targeting shop owners to reduce orime being devel- oped and these will be released in March. |
| Deliver the Lock and Light program | Promote the Lock and Light Program to potential community members. Seek additional funding to continue the Lock and Light program. | Currently there are 18 people being processed through this program. There has not been any take-up from Wundowie, Bakers Hill, Clackline, Grass Valley, Spencers Brook |







ACTION PLAN - FOCUS AREA ONE Criminal or Offending Behaviour

Objective 1.2 Increase community engagement and participation in identifying and reporting of crime.

| Strategies | Actions | Comment |
|------------------------------------------------------------------------------------------|-------------------------------------------------------------------------------------------------------------------------------------------------------------------------------------------------------------------------------------------------------------------------------------------------------------------------|----------------------------------------------------------------------------------------------------------------------------------------------------------------------------------------------------------------------------------------------------------------------------------------------------------------------------------------------------------------------|
| Develop a list of crime reporting and recording avenues. Promote to the community. | Promote the WA Police crime reporting methods. Market the launch of and promote the State CCTV Register - residential and business CCTV register for Police to access. Promote the Dob in a Dealer program. Market the Crime Stoppers brand. | This will be launched in June 2018. Blue Iris will become null and void at this time. Dob in a Dealer posters have been de- livered to businesses in the Shire of Northam and posters are being dis- played in shop windows. Crime stoppers is currently being mar- keted on the variable message boards and via social media. |
| Raise community awareness about how to identify a crime. | Introduce/reinvigorate a natural surveillance improvement pro- gram - Eyes on the Street. Promote and support eWatch. | We have created a Neighbourhood watch social media site that feeds infor- mation to all of the existing smaller groups. Eyes on the street is being marketed through the collaborative Shire project (Northam, York and Toodyay). eWatch is being pushed out monthly by the local Police with the support of the Shire and the Committee. |

Objective 1.3 Maintain the Northam Shire Alcohol and Other Drugs Management Plan

| Strategies | Actions | Comment |
|------------------------------------------------------------------------------------------|------------------------------------------------------------------------------------------------------------------------------------------|-------------------------------------------------------------------------------------------------------------------------------------------------------------------------------------------------------|
| Support the delivery of the Northam Shire Alcohol and Other Drugs Management Plan. | Support and attend AODMP meetings. Include AODMP initiatives on the CSCP Marketing and Communications Plan. | Bi-monthly and ongoing. Michelle is the link between the two Committees. Should the CSC require a drug or alcohol related issue to be addressed, this needs to be raised at our meetings. |







ACTION PLAN - FOCUS AREA ONE

Criminal or Offending Behaviour

Objective 1.4 Reduce youth crime.

| Strategies | Actions | Comment |
|--------------------------------------------------------------------------------------------------------------------|--------------------------------------------------------------------------------------------------------------------------------------------------------------------------------------------------------------------------|-----------------------------------------------------------------------------------------------------------------------------------------------------------------------------------------|
| Investigate youth focused night support/security program to service young people in the Shire of Northam. | Research and report on existing youth focused night support/ security programs. | Night Hoops was delivered successfully. Currently seeking additional funding to continue this program. |
| Shire of Northam. | Investigate youth drop-in opportunities and after hours support services that exist in the Shire of Northam and develop a 'map and gap' report to understand the requirements. | |
| | Support Northam PCYC and/or Avon Youth to extend/develop drop-in services. | |
| | Investigate street chaplaincy service. | |
| | Seek funding to implement youth focused support/security programs. | |
| Support and facilitate collabora- tive youth engagement initia- tives. | Work with stakeholders to plan collaborative youth engagement initiatives. | Collaborative meetings are being held between key youth activity providers to map and gap youth opportunities. This |
| | Provide information about services and activities for youth within the community. | will be presented to the Committee at the next meeting. School Inclusion Activities are now being |
| | Forward plan and support the provision of school holiday ac- tivities for youth. | planned further than one holiday in advance. Annual planning meetings are taking place regularly and funding is being sourced to provide these activities |
| | Implement youth engagement activities at the Northam Youth Precinct to activate the space. | Keeping Kids in schools program has been rolled out for the 2018 school year |
| | Implement youth engagement activities at the Wundowie Skate Park to activate the space. | Businesses, schools and the community have been updated. PCYC has implemented a Youth Week activity for this year. |
| | Drive the Keeping Kids in Schools program. | using for this your. |
| | Create annual Youth Week activities and apply for funding to implement them. | |
| | Development of a Shire of Northam youth leadership network to provide ideas for new initiatives, feedback on current initiatives and share information amongst young people. | |
| | Development and distribution of a local Leavers Pack. | |
| | Forward planning in collabora- tion with Committee and Inclu- sion group of annual school hol- iday programs. | |
| Create a Shire of Northam Youth Plan | Development of a Shire of Northam Youth Plan in collabo- ration with key youth stakehold- ers. | Collaborative meetings are being held between key youth activity providers to map and gap youth opportunities. This will be presented to the Committee at the next meeting. |







ACTION PLAN - FOCUS AREA TWO

Community Awareness

| Objective 2.1 | Improve the commun | nity perception of crime in the Shire of | of Northam. |
|---------------|--------------------|------------------------------------------|-------------|
| St | rategies | Actions | Co |

| Strategies | Actions | Comment |
|----------------------------------------------------------------------------------------------------|--------------------------------------------------------------------------------------------------------------------------------------------------------------------------------------|--------------------------------------------------------------------------------------------------------------------------------------------------------|
| Implement the actions of the Shire of Northam CSCP Market- ing and Communications Plan. | Promote community safety and crime prevention information on the Shire website and social media sites. | Ongoing |
| | Contribute articles to eWatch monthly. | |
| | Implement monthly messaging on the variable digital messag- ing sign. | |
| | Include articles in the Shire of Northam monthly newsletter to be published in the Avon Advo- cate. | |
| | Schedule monthly social media posts following each CSC meet- ing. | |
| Reduce untidy surroundings such as litter, abandoned vehi- cles, graffiti and damaged build- | Promote Trolley Tracker pro- gram to report abandoned shopping trollies. | Funding has been secured to imple- ment an Adopt a Spot program. This will commence in March 2018. |
| ings. | Promote litter reporting proce- dures through placement of signage in highly littered areas of the Shire of Northam. | Meetings have been held with Keep Australia Beautiful and we will be participating in some of their projects. Details are yet to be arranged. |
| | Promote Designing Out Crime Principals. | |
| | Encourage community owner- ship of places (e.g. adopt a spot programs) | |
| | Anti-litter social media market- ing | |
| | Participation in Keep Australia Beautiful campaigns. | |
| | School engagement and educa- tion in anti-litter. | |
| | Clean up Your Yard marketing | |
| | Promotion of support agencies that can help with improving living standards. | |
| Increase community confidence in the police. | Promotion of Police social media sites. | |
| | Promotion of Police initiatives. | |
| Promote the positive | Promotion of positive local stories to counteract the heavily promoted negative stories. Include these in the Marketing and Communications Plan. | |







ACTION PLAN - FOCUS AREA TWO Community Awareness

Objective 2.2 Enable greater awareness of activities and projects across the Shire of Northam which address safety and security.

| Strategies | Actions | Comment |
|-----------------------------------------------------------------------------------------|----------------------------------------------------------------------------------------------------------------------------------------------------------------------------------------------------------------|---------|
| Promote existing community education initiatives that target safety and security. | Implement relevant State Gov- ernment programs - Burglar Be- ware, Neighbourhood Watch, Eyes on the Street, Goodbye Graffiti. Promote the AFP ThinkUKnow cyber awareness safety program. | |







ACTION PLAN - FOCUS AREA THREE

Building Partnerships and Participation

Objective 3.1 Support and facilitate the Shire of Northam Community Safety Committee.

| Strategies | Actions | Comment |
|-----------------------------------|-----------------------------------------------------------------------------------------------------|--------------------|
| tive from the Northam Police sta- | Monitor progress on Community Safety and Crime Prevention Plan. Host bi-monthly meetings. | Ongoing Ongoing |

Objective 3.2 Identify and promote service providers, community groups and other key stakeholders that implement community safety and crime prevention initiatives.

| Strategies | Actions | Comment | |
|-----------------------------------------------------------------------------------------------------------------------------------------------------------------------------------------|-----------------------------------------------------------------------------------------------------------------------------------------------------------------------------------------------------------------------------------------------------------------------------------------------|---------|--|
| Promote all service providers, community groups and other stakeholders that offer programs adding in crime prevention and deliver their service in the Shire of Northam. | Develop a current list of service providers and their programs and undertake a map and gap exercise to identify where gaps and/or double ups in service exist. Encourage existing service pro- viders to step into the gap. | | |
| Establish working groups to initi- ate new collaborative activities to target relevant issues. | Seek internal and/or external funding assistance to assist in enabling the implementation of new community safety and crime prevention initiatives. Encourage community owner- ship of places and community responses to local problems. | | |









ACTION PLAN - FOCUS AREA FOUR

Community Design

Objective 4.1 Adopt and implement 'Crime Prevention Through Environmental Design' (CPTED26) principles.

| Strategies | Actions | Comment |
|---------------------------------------------------------------------------------------------|----------------------------------------------------------------------------------------------------------------------------------------------------------|-------------------------------------------------------------------------------------------------------------------------------------|
| Create and implement a Design- ing Out Crime Plan to be com- pleted by December 2016. | Undertake a lighting audit and install lighting in areas poorly lit and in known hotspots. | |
| | Conduct a Designing Out Crime Shire of Northam study to review current public places. | |
| | Embed the principles of Designing Out Crime as a working practice in the planning and building responses of the Council. | |
| | Seek funding opportunities to improve the design of the community. | |
| | | |
| Upgrade the community CCTV system. | Apply for funding to upgrade the CCTV system in Wundowie and Northam. | Grant application submitted for large CCTV upgrade in Wundowie, and to add to Northam. Awaiting response. |
| | Install security cameras in known 'hot spots' | Known hotspots have been mapped and applications are reflecting this. |
| | Apply for funding to purchase a mobile CCTV covert camera for Police use. | The Shire of Northam has been accept- ed as a pilot donor site on the initial wave of state CCTV connection. This is |
| | Align the Community CCTV with the State CCTV Strategy. | in the initial stages of being initiated. |
| Promote community participation with the State CCTV Register. | Promote the State CCTV Register to the community. | The state register will be launched in June 2018 at which time it is scheduled |
| | Encourage community to register their private and busi- ness CCTV on the State CCTV Register. | to be promoted. |
| Investigate traffic calming options for Wundowie for hooning prevention. | Map problem areas and advocate for appropriate traffic calming devices for each area. | Problem areas have been mapped by the Shire's Engineering Manager and the Wundowie Police. Options are being investigated. |







7. URGENT BUSINESS APPROVED BY PERSON PRESIDING OR BY DECISION

No urgent business was introduced.

8. DATE OF NEXT MEETING

Friday, 13th April 2018 at 2:00pm To be held at McIver House – meeting at the Northam Police Station prior to see the CCTV viewing platform

9. DECLARATION OF CLOSURE

The meeting was declared closed at 3:21 pm.

"I certify that the Minutes of the Community Safety Committee meeting held on 13th October 2017 have been confirmed as a true and correct record."

_ Chairperson

Date







11.4 LOCAL EMERGENCY MANAGEMENT COMMITTEE MEETING HELD ON 15TH MARCH 2018

Receipt of Minutes:

RECOMMENDATION / COUNCIL DECISION

Minute No: C.3299

Moved: Cr Antonio

That Council receive the minutes from the Local Emergency Management Committee meeting held Thursday, 15th March 2018.

CARRIED 9/0

Adoption of Recommendations:

RECOMMENDATION / COUNCIL DECISION

Minute No: C.3300

Moved: Cr Antonio

That Council:

- 1. Request the Chief Executive Officer to hold a Treatment Management Workshop for the risk 'Bushfire' on 21st June 2018 prior to the Local Emergency Management Committee Meeting (LEMC);
- 2. Request the Chief Executive Officer to contact all LEMC members to obtain feedback for an additional risk to assess at the Treatment Management Workshop scheduled on 21st June 2018;
- 3. Request the Chief Executive Officer to contact all Local Emergency Management Committee members to confirm the current representative and contact details.

CARRIED 9/0

Clarification was sought in relation to the further risks for the Treatment Management Workshop as it was understood that this was discussed/determined at a LEMC meeting in September 2017. The Shire President advised that they are required to undertake the assessment for five risks with three already being competed. The next required risk is bushfire however feedback is to be sought for an additional one or two risks. In relation to when the matter was previously discussed, it was advised that there was not quorum achieved at this meeting and there for no decisions made.



Attachment 1



Shire of Northam Heritage, Commerce and Lifestyle

Shire of Northam

Minutes

Local Emergency Management Committee

15 March 2018





| Local Emergency Management | Committee | Meeting M | Minutes |
|----------------------------|-----------|-----------|---------|
| 15 March 2018 | | | |



DISCLAIMER

This agenda has yet to be dealt with by the Council. The Recommendations shown at the foot of each item have yet to be considered by the Council and are not to be interpreted as being the position of the Council. The minutes of the meeting held to discuss this agenda should be read to ascertain the decision of the Council.

In certain circumstances members of the public are not entitled to inspect material, which in the opinion of the Chief Executive Officer is confidential, and relates to a meeting or a part of a meeting that is likely to be closed to members of the public.

No responsibility whatsoever is implied or accepted by the Shire of Northam for any act, omission, statement or intimation occurring during Council or Committee meetings.

The Shire of Northam disclaims any liability for any loss whatsoever and howsoever caused arising out of reliance by any person or legal entity on any such act, omission or statement of intimation occurring during Council or Committee meetings.

Any person or legal entity who acts or fails to act in reliance upon any statement, act or omission made in a Council or Committee meeting does so at that person's or legal entity's own risk.

In particular and without derogating in any way from the broad disclaimer above, in any discussion regarding any planning application or application for a licence, any statement or intimation of approval made by any member or Officer of the Shire of Northam during the course of any meeting is not intended to be and is not taken as notice of approval from the Shire of Northam.

The Shire of Northam advises that anyone who has any application lodged with the Shire of Northam must obtain and should only rely on <u>WRITTEN CONFIRMATION</u> of the outcome of the application and any conditions attaching to the decision made by the Shire of Northam in respect of the application.

The Shire of Northam advises that any plans or documents contained within this agenda may be subject to copyright law provisions (Copyright Act 1968, as amended) and that the express permission of the copyright owner(s) should be sought prior to their reproduction. It should be noted that copyright owners are entitled to take legal action against any persons who infringe their copyright. A reproduction of material that is protected by copyright may represent a copyright infringement.







Contents

| 1. | DEC | LARATION OF OPENING | 4 |
|----|------|--------------------------------------------------------------------------------|----|
| 2. | ATTE | NDANCE | 4 |
| | 2.1 | APOLOGIES | 4 |
| 3. | DISC | CLOSURE OF INTERESTS | 4 |
| 4. | CON | NFIRMATION OF MINUTES | 5 |
| | 4.1 | COMMITTEE MEETING HELD 14 TH DECEMBER 2017 | 5 |
| 5. | CON | MMITTEE REPORTS | 5 |
| | 5.1 | Agency Reports and ISG Activations | 5 |
| | 5.2 | Updates / Items for Discussion from Members | 7 |
| | | 5.2.1 Local Emergency Management Arrangements (LEMA) | 7 |
| | | 5.2.2 Risk Workshop discussion, Yvette Grigg – Office of Emergen Management | |
| | 5.3 | Correspondence | |
| 6. | GEN | IERAL BUSINESS | 32 |
| | 6.1 | Attendance at Committee Meetings | 32 |
| 7. | SCH | EDULED MEETINGS | 35 |
| 8. | DEC | LARATION OF CLOSURE | 35 |







1. DECLARATION OF OPENING

The Presiding Member, Cr C R Antonio declared the meeting open at 3:01pm.

2. ATTENDANCE

Voting Members:

Shire of Northam President Shire of Northam Local Recovery Coordinator Executive Manager Development Services Acting Community Emergency Services Manager (Executive Officer) Department of Fire and Emergency Service WA Police (Local Emergency Coordinator) Department of Communities Northam Regional Hospital

Non-voting Members:

Office of Emergency Management Department of Communities – Housing Main Roads WA Wheatbelt Department of Fire and Emergency Service Chris Antonio

Chadd Hunt

Brendon Rutter Sven Andersen Geoff Dickson at 3:03pm Jo Spadaccini Jennifer Lee

Yvette Grigg Graeme Brandis Rod Gillis at 3:11pm Tyron McMahon

Shire of Northam

Executive Assistant – CEO

Alysha Maxwell

2.1 APOLOGIES

Voting Members: WA Police (Local Emergency Coordinator)

Non-Voting Members:

Australian Defence Force Red Cross

Guest: Shire of Beverley

3. DISCLOSURE OF INTERESTS

Nil.

Jamie Cresswell

Clay Elder Erin Fuery

John Hansen







4. CONFIRMATION OF MINUTES

4.1 COMMITTEE MEETING HELD 14TH DECEMBER 2017

RECOMMENDATION / COMMITTEE DECISION

Minute No: LEMC.38

Moved: Chadd Hunt Seconded: Jennifer Lee

That the minutes of the Local Emergency Management Committee meeting held 14th December 2017 be confirmed as a true and correct record of that meeting.

CARRIED 6/0

Mr Geoff Dickson entered the meeting at 3:03pm.

5. COMMITTEE REPORTS

5.1 Agency Reports and ISG Activations

For the committee to receive reports from agencies and discuss any issues on any emergencies that occurred since the previous meeting held on 15th June 2017.

Agencies listed may include: Shire of Northam Bush Fire Brigades, Northam SES, Northam Police, Wundowie Police, DFES, and Northam Hospital.

Updates provided at the meeting include:

<u>Chadd Hunt, Executive Manager Development Services - Shire of Northam</u> The Executive Manager Development Services advised that Council's Community Emergency Services Manager, Mr Daniel Hendriksen is currently acting in a position at the Department of Fire and Emergency Services. During this time Mr Brendon Rutter will be undertaking this role on an acting basis until 27th September 2018.

Jennifer Lee, Northam Regional Hospital

An update was provided in relation to the current redevelopment work at the hospital and some issues associated with this. This includes operational matters due to working around the contractors and emergency alarms being set off.









Currently the project is slightly behind schedule however the theatre is due for finalising in July and the emergency department approximately July/August.

Graeme Brandis, Department of Communities - Housing

It was advised that the name has changed. In addition, they are looking at merging five offices into one which is proposed to be a two year program. This is currently being undertaken in the Kimberley and they are currently looking at options in relation to this.

It was advised that they have had no further house fires in the Shire.

Sven Anderson, Department of Fire and Emergency Services (DFES)

An update was provided in relation to the restructure occurring shortly. It was advised that it has been a quiet season, with no ISG activations. It was confirmed that this will not impact the next season (i.e. due to an increased fuel load). In relation to operations, it was advised that a lot can occur sooner rather than later due to the weather permitting however advised that there were some minor issues in relation to some burns done through a permit.

Mr Rod Gillis entered the meeting at 3:11pm.

Tyron McMahon, Department of Fire and Emergency Services (DFES)

An update was provided in relation to the Risk Management Program underway which involves the development of a Bushfire Risk Management Plan. The development of this plan involves assessing areas and including recommendations in relation to mitigation works.

In terms of moving forward, it was advised that the Rural Fire Service is currently unsure where they will sit in the structure after 30 June 2018 as they are currently contract funded.

Jo Spadaccini, Department of Communities

It was advised that they are currently unsure of their name/where they sit within the Department of Communities. An update was provided in relation to the Local Welfare Plan which is currently out for comment with CEO's. They are currently looking at establishing a bigger pool of staff which will be beneficial in an emergency.

It was advised that there have been some storms east of the Shire however there is nothing to report for the Shire of Northam.

Yvette Grigg, Office of Emergency Management

It was advised that they have now resumed into Department of Fire and Emergency Services.









It was noted that an update would be provided at item 5.2.2 in relation to the risk workshops recently held.

5.2 Updates / Items for Discussion from Members

5.2.1 Local Emergency Management Arrangements (LEMA)

The LEMA Directory has now been updated for 2018. The Acting Community Emergency Services Manager advised that the electronic version of the LEMA will be circulated however if anyone would like a hardcopy, a request should be made to the Acting Community Emergency Services Manager.

5.2.2 Risk Workshop discussion, Yvette Grigg – Office of Emergency Management

Yvette Grigg provided a brief run down on the risk workshops. The presentation has been included as Attachment 1.

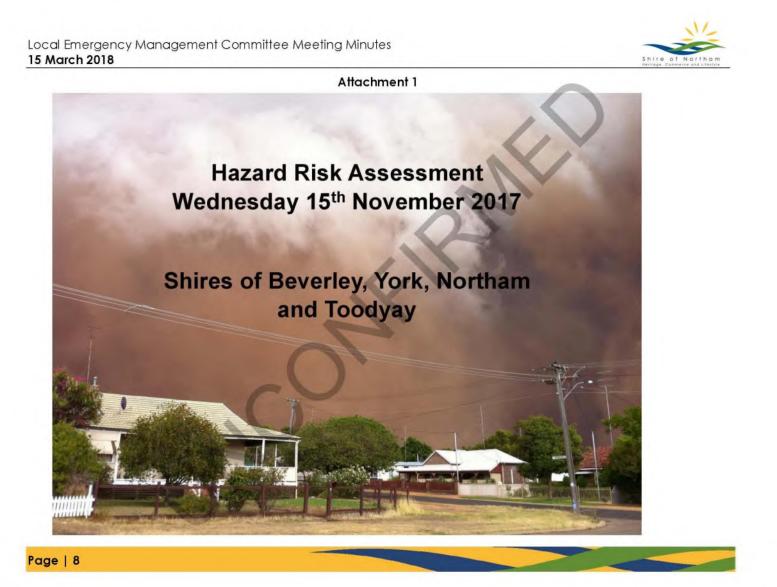
Mr Rutter departed the Council Chambers at 3:17pm and returned at 3:19pm.

It was advised that the group needs to determine one or two more scenarios in addition to bushfire and undertake the assessment. Ms Grigg advised that this should be undertaken within the next 8 months and prior to the next bushfire season.

| MOTION | |
|------------------------|----------------------------------------------------------------------------------------------------------------------------------------------------------------------------------------------------------------------------------------------------------------------------------------------------------------------------------------------------------------------------------|
| Minute No | : LEMC.39 |
| | Jennifer Lee |
| Seconded | : Sven Andersen |
| That Coun | cil: |
| Worl Eme 2. Requ | uest the Chief Executive Officer to hold a Treatment Management kshop for the risk 'Bushfire' on 21st June 2018 prior to the Local ergency Management Committee Meeting (LEMC); and uest the Chief Executive Officer to contact all LEMC members to ain feedback for an additional risk to assess at the Treatment magement Workshop scheduled on 21st June 2018. |
| | CARRIED 7/0 |













Steps During the Workshop

A scenario was presented for each of three hazards

For each Risk Statement:

Step 3



• Assess the <u>Likelihood</u> of that Consequence

Assess <u>Confidence</u> of the decisions

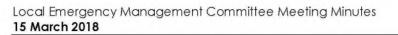
Plot on to appropriate matrix (automatic)

Group Decision, Majority rule









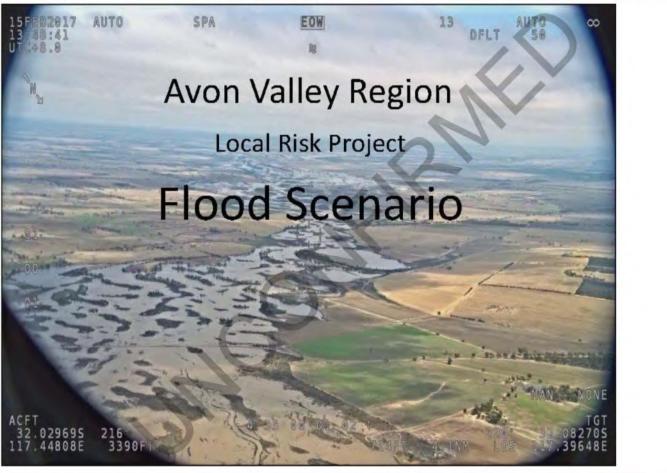


Core Objectives The assessment will consider the possible impacts on: Social Setting: People: Impacts on the whole Impacts on the physical community, its daily health of individuals functioning and social aspects such as culture Economy: and community resilience Impacts to the economy, the governing bodies and industry sectors Public Administration: Impacts on the Impacts of the ecosystem of the area, emergency on the including flora and fauna governing body's ability to govern Page | 10















Flood Scenario Setting the Scene

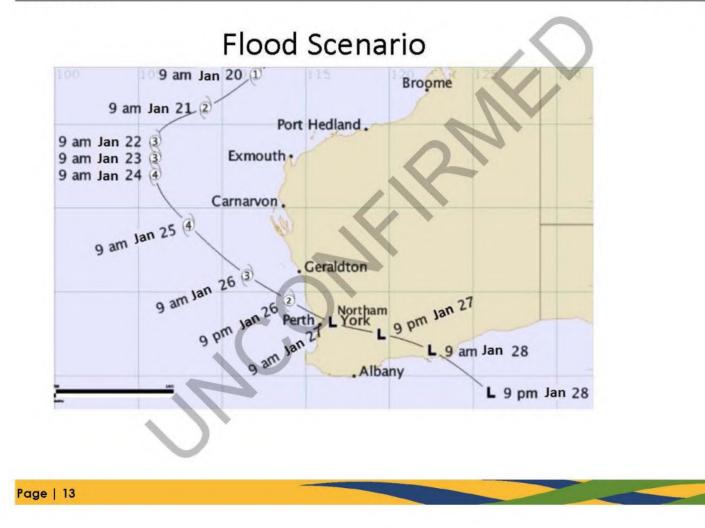
- A tropical low is expected to move across the region in the next few days
- Multiple low pressure systems have moved through the Avon region in the month of January, producing very heavy rainfall. In excess of 600mm has fallen within the last month.
- It has been described as a one in 200 year event.
- The Avon Catchment and Yenyening Lakes are already at capacity due to above average rainfall in the past 2 years.
- The Avon River is predicted to reach the contour lines in Beverly of 196m, York 176m, Northam of 152m, Toodyay 133m.





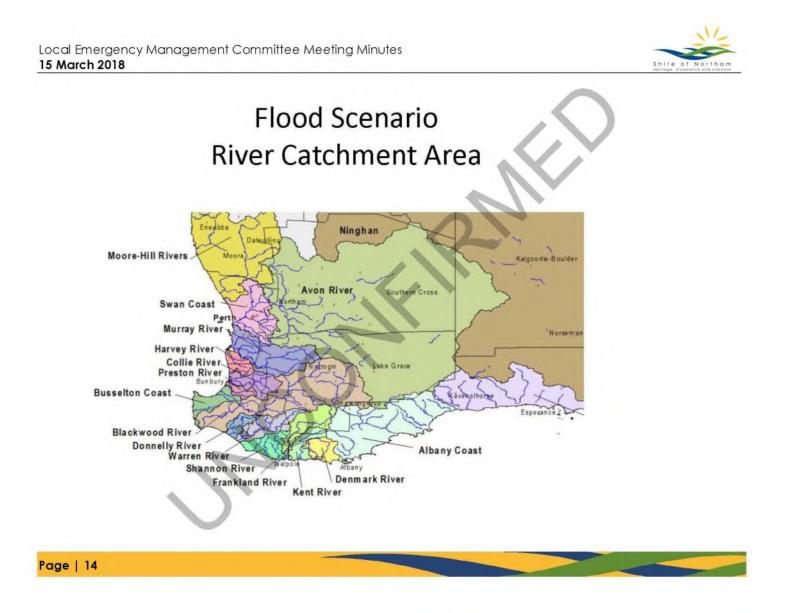


















Impacts & Vulnerabilities

- Main Arterial roads closures and damages
- Local Road damage
- Major Agricultural Farmland damage
- Secondary roads and tracks impassable
- Building structural damage / collapse
- Infrastructure damage / collapse
- · Rail System Flooding embankment slippage
- Potential disruptions power/water/phone
- Livestock loss
- Residents Isolated
- Other localities impacted = stretched resources
- · Sewerage issues and overflow
- Impact to Commerce
- Disruption to Goods and services





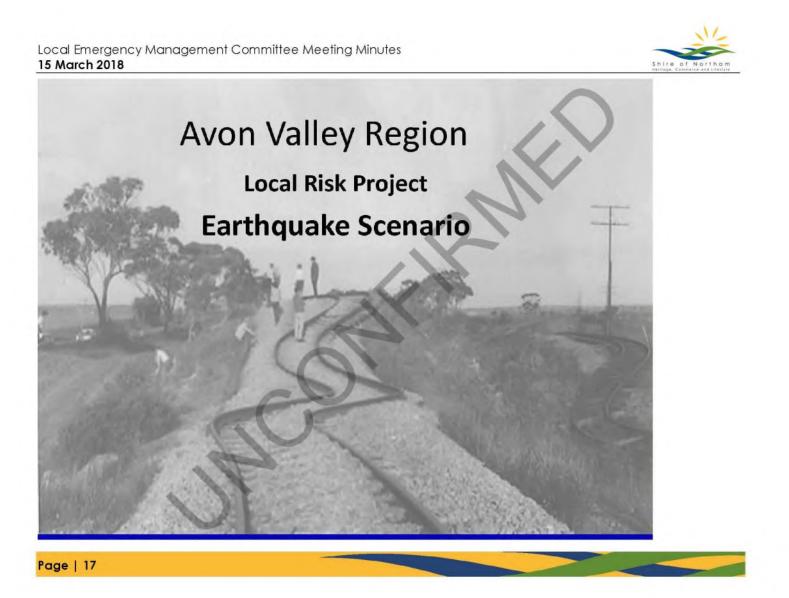















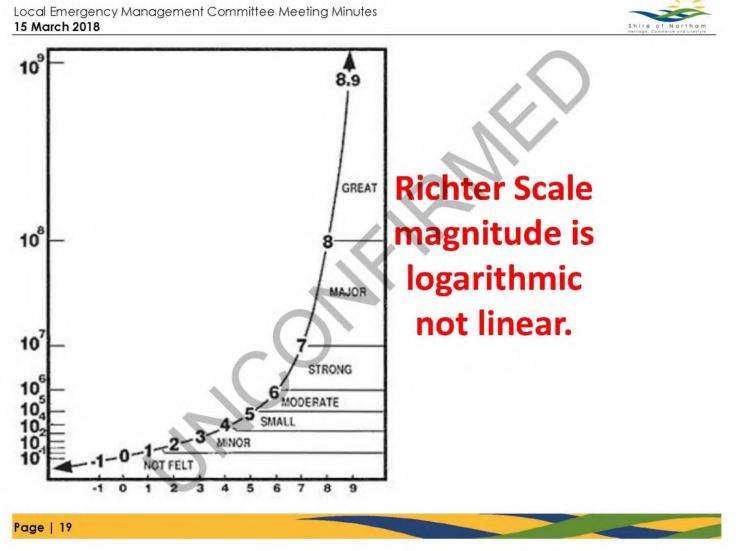
















| MMI | Example event | Expected impact |
|------|-----------------------------------|------------------------------------------------------------------------------------------------------------------------------------------------------------------|
| V | Kalgoorlie CBD, 20 April, 2010 | Cracking of vulnerable masonry (e.g. parapet & chimneys) with minor falls. Minor cracking t masonry houses. |
| VI | Boulder CBD, 20 April, 2010 | Collapse of vulnerable masonry and severe cracking to other masonry structures. |
| VII | Newcastle, 27 December, 1989 | Severe damage to URM buildings, some damage to housing, damage to low ductility framed buildings, particularly irregular buildings with some collapses. |
| VIII | Christchurch, Feb 22, 2011 | Severe to complete damage to URM buildings, severe damage to low ductility buildings. |
| IX | Meckering, 14 October, 1968 | Destruction of URM and low ductility framed buildings, damage to all other types. |









Earthquake Scenario

- At 12:09 PM on Thursday 13th of June 2018
- A magnitude 7.0 earthquake occurs in the heart of your town.
- · Epicentre depth is 5km.
- Based on the Modified Mercalli Index (MMI)
 Scale expected impacts are rated at 6 -9 MMI

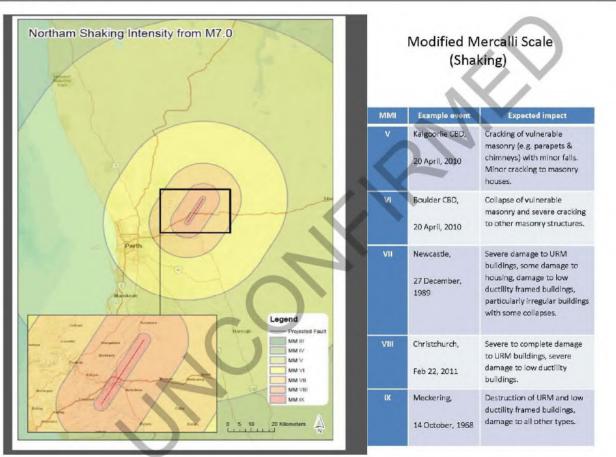


Ordinary Council Meeting Minutes 21 March 2018



Local Emergency Management Committee Meeting Minutes
15 March 2018









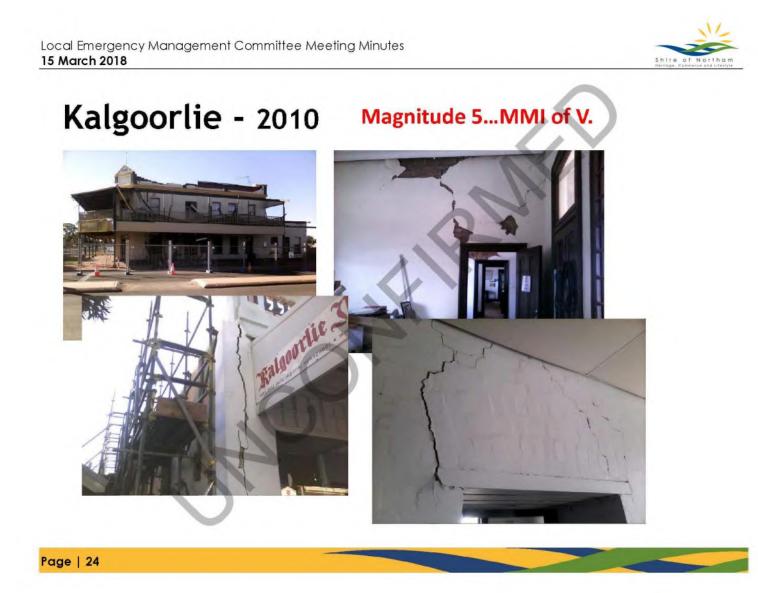




Expected Damage

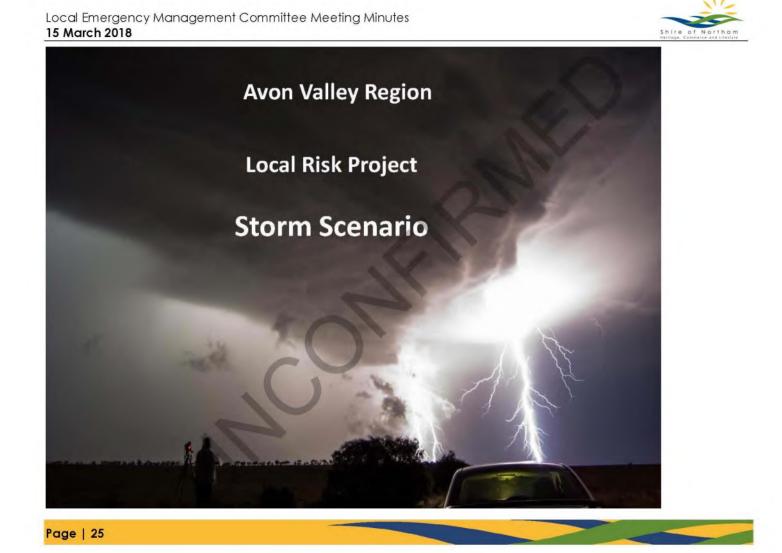
- Extensive building damage in your town, and surrounding Wheatbelt towns. In outer areas, unbraced parapets and architectural ornaments may fall, walls crack and weak chimneys break at roof line.
- Some fatalities and injuries occur,
- Infrastructure damage bridges, roads, rail, community facilities, the fault trace cut major roads creating vertical steps of over 1m. Bridge on Great Eastern Hwy (12 km w Northam) has significant damage (75 days repair)
- Essential Services loss and interruptions sewerage, power, water. Fault crosses Goldfields Water supply pipeline and rail lines east.

















STORM

Storms can occur at any time of year; but tend to follow two distinct patterns;

- 1. A warm season storm generally October to April
- 2. A cool season storm generally May to September













Severe Weather Warning

for Destructive Winds and Heavy Rainfall

for people in the Central West, Lower West, Central Wheatbelt, and Great Southern forecast districts.

Issued at 1200 hours WST on Thursday 17 November 2017

For people in parts of WA southwest of a line from Lancelin to Wyalkatchem and Merredin. This includes people in or near the following towns; Bindoon, Yanchep, Toodyay, Northam, York, Beverley, Quairading, Brookton and Corrigin.

Weather Situation

A slow-moving thunderstorm band is expected to produce **HEAVY RAINFALL** that may cause **FLASH FLOODING.** Dangerous gusts are possible on the leading edge of the front. **HEAVY RAINFALL** is expected to commence about the on the west coast at 1pm on Thursday, on the leading edge of the front and extend south eastwards, reaching York and Beverley by about 2pm

During the evening, rain will ease from the west.

DANGEROUS GUSTS in excess of 150 kilometres per hour could cause SIGNIFICANT DAMAGE OR DESTRUCTION TO HOMES AND PROPERTY IN LOCALISED AREAS.

Page | 28





Impacts & Vulnerabilities

- Transport routes impacted
- Potential disruptions power/water/phone
- Lack of machinery mobilisation to repair rail lines and roads
- Lack of resources to undertake repairs
- Re-supply issues
- Structural Damage and resident displacement
- Localised Flooding
- Damage to Public Facilities and Services







Where to from here?

- LEMC to choose at least another 2 or 3 hazards to assess. (Bushfire plus ????)
- Analyse data for all risks assessed (spreadsheet tool makes this easy!)
- Undertake treatment strategy workshop
- Monitor and review risk profile and treatment actions at LEMC on an ongoing basis.
- OEM will assist and support the process throughout.

















5.2.3 Committee to set date for Bushfire Risk workshop for 2018, Northam

5.3 Correspondence

IN:

1. Nil.

OUT:

1. Minutes from the Local Emergency Management Committee meeting held on 14th December 2017.

6. GENERAL BUSINESS

6.1 Attendance at Committee Meetings

Ms Grigg raised that the attendance at the committee meetings is low in comparison with other districts.

It was raised that a table could be included within the agendas and minutes showing the attendance to clearly demonstrate who had attended meetings. (Note: This has been prepared since the meeting and included within these minutes. Names from organisations will be updated once confirmed and this will be included in future agendas/minutes)

In addition, it was raised that the contact details require updating as many names were noted as no longer being at the agency/organisation.

| MOTION |
|-------------------------------------------------------------------------------------------------------------------------------------------------------------------------------|
| Minute No: LEMC.40 |
| Moved: Geoff Dickson Seconded: Jo Spadaccini |
| That Council request the Chief Executive Officer to contact all Local Emergency Management Committee members to confirm the current representative and contact details. |
| CARRIED 7/0 |









| Summary of Meeting Attendance | | | | | |
|--------------------------------------------------------------------------------------------|-----------------|------------|------------|-----------------|------------|
| Position / Agency | Name | 15/03/2018 | 21/06/2018 | 20/09/2018 | 06/12/2018 |
| Voting Members: | | | | | |
| Shire of Northam President | Chris Antonio | | | | |
| Shire of Northam Local Recovery Coordinator / Executive Manager Development Services | Chadd Hunt | | \sim | | |
| Community Emergency Services Manager (Executive Officer) | Brendon Rutter | 2 | 5 | | |
| Department of Fire and Emergency | Sven Andersen | | | | |
| Service | Colin Brown | | | 1 | |
| WA Police (Local Emergency Coordinator) - Northam | Geoff Dickson | 1 | | | |
| WA Police (Local Emergency Coordinator) - Wundowie | Jamie Cresswell | | | | |
| Department of Communities | Jo Spadaccini | | | | |
| Northam Regional Hospital | Jennifer Lee | | | | |
| | | | | | |
| Non-voting Members: | | | | · · · · · · · · | |
| Office of Emergency Management / SEMC Secretariat | Yvette Grigg | | | | |
| Office of Bushfire Risk Management (DFES) | Tyron McMahon | | | | |
| Northann Airport | Matt Bignell | | | | |
| Northam Airport | Errol Croft | | | | |
| Australian Defence Force | Clay Elder | | | | |
| Arc Infrastructure | Clinton Lobb | | | | |
| Northam Bushfire Brigades (CBFCO) | Mathew Macqueen | | | | |







| Summary of Meeting Attendance | | | | | |
|-------------------------------------|-------------------|----------------|------------|------------|------------|
| Position / Agency | Name | 15/03/2018 | 21/06/2018 | 20/09/2018 | 06/12/2018 |
| Department of Agriculture & Food WA | Josh Smith | | | | |
| Department of Education | Laura Russ | | | | |
| Dept. Parks and Wildlife | Graeme Keals | | V | | |
| Disability Services Commission | Ben Deverell | | NV. | | |
| Department of Communities - Housing | Atilla Mencshelyi | Graeme Brandis | | | |
| Aged Care (Juniper) | Glenda Kirkman | | 0 | | |
| Public Health Nurse | Anne Foyer | | | | |
| Main Roads WA Wheatbelt | Gren Putland | Rod Gillis | | | |
| Fire & Rescue Northam | Greg Montgomery | | | | |
| Fire & Rescue Wundowie | Tyron McMahon | | | | |
| Australian Border Force | Troy Sokoloff | | | | |
| Red Cross | Erin Fuery | | | | |
| Salvation Army | Ben Day | | | | |
| Immigration Detention Centre | Shaun Horseman | | | | |
| Silver Chain | Claire Wall | | | | |
| St John Ambulance | Kalie Ashenden | | | | |
| Water Corporation | Larry Baily | | | | |
| Western Power | Charlie Baxter | | | | |
| Northam State Emergency Service | Sarge Bottacin | | | | |







7. SCHEDULED MEETINGS

Meeting schedule 2018:

| 15th March | LEMC & LRCC |
|------------|-------------|
|------------|-------------|

- 21st June LEMC & LRCC
- 20th September LEMC & LRCC
- 6th December LEMC & LRCC

8. DECLARATION OF CLOSURE

There being no further business the Chairman, Cr C R Antonio declared the meeting closed at 3:46pm.

| "I certify that the on 15 th March 20 | Minutes of the Local 018 have been confirmed and the second se | Emergency Managemen med as a true and correct | t Meeting h t record." |
|-----------------------------------------------------|--------------------------------------------------------------------------------------------------------------------------------------------------------------------------------------------------------------------------------------------------------------------------------------------------------------------------------------------------------------------------------------------------------------------------------------------------------------------------------------------------------------------------------------------------------------------------------------------------------------------------------------------------------------------------------------------------------------------------------------------------------------------------------------------------------------------------------------------------------------------------------------------------------------------------------------------------------------------------------------------------------------------------------------------------------------------------------------------------------------------------------------------------------------------------------------------------------------------------------------------------------------------------------------------------------------------------------------------------------------------------------------------------------------------------------------------------------------------------------------------------------------------------------------------------------------------------------------------------------------------------------------------------------------------------------------------------------------------------------------------------------------------------------------------------------------------------------------------------------------------------------------------------------------------------------------------------------------------------------------------------------------------------------------------------------------------------------------------------------------------------------|--------------------------------------------------|---------------------------|
| | | Chairman | |
| | | | |
| | | Date | |
| S | SO. | | |
| _ | | | |
| Page 35 | | | |
| Page 35 | | | |



12. OFFICER REPORTS

12.1 CEO'S OFFICE

12.1.1 Policy G1.8 - Elected Member and Staff Interactions and Requests for Information

| Address: | N/A |
|----------------------|-------------------------|
| Owner: | N/A |
| File Reference: | |
| Reporting Officer: | Jason Whiteaker |
| | Chief Executive Officer |
| Responsible Officer: | Jason Whiteaker |
| | Chief Executive Officer |
| Voting Requirement | Simple Majority |

BRIEF

For Council to consider adopting policy G1.8 - Elected Member and Staff Interactions and Requests for Information which has been developed to provide direction to the elected members of the Shire of Northam in relation to the process for seeking information, records and staff.

ATTACHMENTS

Attachment 1: Policy G1.8 - Elected Member and Staff Interactions and Requests for Information

BACKGROUND / DETAILS

In 2015, the Shire of Northam participated in the Local Government Better Practice Review (BPR) Program which was an initiative undertaken by the Department of Local Government and Communities, now known as the Department of Local Government, Sport and Cultural Industries (the Department) to recognise and promote good practice in Western Australian country local governments.

The BPR Program is part of the State Government's Country Local Government Fund (CLGF) Capacity Building Program and involved a review team to work closely with local governments to review key areas of that local government's activities and operations.

Through the review, it was noted as an area for further development as there is no guidance in place to provide direction to elected members in respect to



requests for information and staff and an action was therefore identified on the Annual Delivery Plan to document these processes.

CONSIDERATIONS

Strategic Community / Corporate Business Plan

Theme Area 6:Governance & Leadership.Outcome 6.4:The elected members of the Shire of Northam provide
accountable, strong and effective community leadership.

Financial / Resource Implications

Requests for information are to be made at the Administration Centre during normal business hours. The policy does not pose any additional financial or resource implications outside the current functions of the Shire.

If a request for information complies with the intent of the policy and the prevailing legislation, however it places an unreasonable demand on staff time and resources so as to render the research reasonably disruptive to the administration, the Chief Executive Officer may, in accordance with Section 5.95(1)(b) of the Local Government Act 1995 refuse to comply with the request.

If an application is submitted under the Freedom of Information Act 1992, the appropriate fees and charges will be applied through this process.

Legislative Compliance

- Local Government Act 1995, Sections 2.7, 5.92, 5.93 and 5.94;
- Local Government (Rules of Conduct) Regulations 2007, Regulation 10; and
- Freedom of Information Act 1992.

Policy Implications

Policy G 1.3 Code of Conduct – Elected Members & Committee Members.

Stakeholder Engagement / Consultation

Nil.

Risk Implications

It is considered high risk should elected members not be provided with necessary information to fulfil their duties. This policy is considered to minimise risk in respect to necessary and appropriate information being provided to elected members.

OFFICER'S COMMENT

While relationships between members and staff are briefly referred to in both of the Shire's Codes of Conduct, protocols are not formally documented in





regards to communications between staff and elected members, and requests for information from elected members. Relationships between elected members and Shire staff were considered as cordial and respectful and informal processes on requests for information from elected members are being followed. However, it would be prudent for the Shire to revise its Codes of Conduct and/or develop policies to further document its practices around elected member and staff interactions and the appropriate communication channels to manage requests for information.

RECOMMENDATION / COUNCIL DECISION

Minute No: C.3301

Moved: Cr Pollard Seconded: Cr Della

That Council adopt Policy G1.8 - Elected Member and Staff Interactions and Requests for Information.

CARRIED 6/3

Debate was held around the motion:

Arguments for the motion:

- Cr Pollard Advised the policy is recommended as a best practice, it does not contravene the Act or Subsidiary Legislation.
- Cr Della Concurred with Cr Pollard's arguments, the Council should be looking forward and believes this is an appropriate step to achieving best practice.

Arguments against the motion:

 Cr Proud – Expressed a view that when things go wrong in Local Government is it generally the Elected Council that is blamed and responsible, therefore Councillors should be able to ask difficult questions at difficult times. It was not believed to best practice if Councillors are denied to opportunity to ask questions.

The Chief Executive Officer clarified that the intent of the policy is not to deny rights/access or provide the Chief Executive Officer with any additional powers. The policy provides the process and guidance to Councillors and outlines how they can address any concerns they have with decisions made by the Chief Executive Officer as it relates to the provision of information and access to staff (i.e. bring the matter to Council). The proposed policy was an outcome of the better practice review recommendations.



Right of reply:

 Cr Pollard – Reiterated the points made in his argument for the motion and advised that the policy provides guidance to Councillors and how they can appeal the Chief Executive Officers decision, it is not about restricting access to, or providing the Chief Executive Officer with additional powers.



Attachment 1



Shire of Northam Planning Policy Manual (Section I) Policy G1.8 Elected Member and Staff Interactions and Requests for Information

GOVERNANCE

G1.8 Elected Member and Staff Interactions and Requests for Information

| Responsible Department | CEO Office |
|-------------------------|-------------------------------------------------------------------------------------------------------------------------------------------------------------------------------------|
| Resolution Number | TBC |
| Resolution Date | 21/02/2018 |
| Next Scheduled Review | 2020 |
| Related Shire Documents | Policy G 1.3 Code of Conduct – Elected Members & Committee Members; Corporate Business Plan Strategic Community Plan |
| Related Legislation | Local Government Act 1995, Sections 2.7, 5.92, 5.93 and 5.94; Local Government (Rules of Conduct) Regulations 2007, Regulation 10; and Freedom of Information Act 1992. |

OBJECTIVE

To provide guidance to elected members of the Shire of Northam in relation to the process for seeking information from records and staff.

SCOPE

Elected members have access to certain documents over and above the rights of the general public which are provided for in Section 5.94 of the Local Government Act 1995.

Specific additional rights to access of information by council or committee members are provided in Section 5.92 of the Local Government Act 1995 and granted in order to enable an elected member and/or committee member to discharge adequately the functions of their elected office.

The Local Government Act 1995 stipulates that a member may only seek such information from Shire records and files in the pursuit of Shire business. Elected members / committee members are not to use information for their own or another person's purpose, benefit or detriment, unconnected with Shire activities.

The policy also provides guidelines on meeting with Council staff.





Shire of Northam Planning Policy Manual (Section I) Policy G1.8 Elected Member and Staff Interactions and Requests for Information

Definitions

| Elected Member: | means a serving elected member of Council of the Shire of |
|-------------------|-----------------------------------------------------------|
| | Northam. |
| Committee Member: | means a member of the public appointed by the local |
| | government to an endorsed committee of Council |
| Local Government: | means the local government known as the Shire of Northam |
| Staff: | Staff means an employee of the Shire of Northam. |
| | |

POLICY

Policy Statement

The Chief Executive Officer will ensure that elected members are provided with access to documents, information and staff, which in the Chief Executive Officers view are required to enable elected Member's / Committee Members to fulfil their functions and/or duties.

Elected members must have the approval of the Chief Executive Officer, or relevant Executive Manager, to meet with staff in relation to Council business.

In the event an elected member / committee member forms a view that they require access to additional documents, information or staff not already specifically provided, the following guidelines are to be adhered to;

- Elected members wishing to obtain information on a Council matter or wishing to arrange a meeting with Shire Officer/s, relating to the business of the Shire, must seek the approval of the Chief Executive Officer.
- Where research may be required to satisfy the elected member's enquiry, it is
 preferable that the elected member give appropriate advance notice of their
 requirements. Elected members with such a request should put their request in
 writing and forward it to the Chief Executive Officer or the appropriate Executive
 Manager.
- The Chief Executive Officer or Executive Manager is to ascertain from the elected members seeking access to such information the precise nature of the request, the information being sought, and the reason why that information is requested. If the request establishes motivation outside the general guidelines of assisting the elected members in the proper discharge of their responsibilities, the Chief Executive Officer may refuse such a request, in accordance with division 7 of the Local Government Act 1995 and part 7 of the Local government (Administration) Regulations 1996.
- If the request for information complies with the intent of this policy and the prevailing legislation, however it places an unreasonable demand on staff time and resources so as to render the research reasonably disruptive to the administration, the Chief Executive Officer may, in accordance with Section 5.95(1)(b) of the Local Government Act 1995 refuse to comply with the request.
- Following any such refusal by the Chief Executive Officer to provide information, if the elected member still wishes to pursue access to the information, the elected member is entitled to:
 - Lodge an application under the Freedom of Information Act 1992: and/or





Shire of Northam Planning Policy Manual (Section I) Policy G1.8 Elected Member and Staff Interactions and Requests for Information

- Present a Notice of Motion to a meeting of Ordinary Council, requesting that Council consider directing the Chief Executive Officer to provide the specifically requested information. The Council will then make a determination as to whether to approve access to the specifically identified information based on;
 - An explanation provided by the Chief Executive Officer for not providing the requested information, and;
 - The appropriate provisions of the Local Government Act 1995 and Local Government (Administration) Regulations 1996.

Financial/Budget Implications

The examination of any such information requested is to be at the Shire Administration Centre, located at 395 Fitzgerald Street, Northam during reasonable times, such as normal office hours, and is to be free of charge, unless obtained under provisions of the Freedom of Information Act 1992.

The original form/source of the information cannot be removed for examination, however photocopies may be taken subject to the payment of appropriate fees and charges as set by Council.

Conformity with Strategic Community / Corporate Business Plan

Theme Area 6: Governance & Leadership.

Outcome 6.4:

The elected members of the Shire of Northam provide accountable, strong and effective community leadership.



12.2 ENGINEERING SERVICES

Cr J E G Williams declared an "Impartiality" interest in item 12.2.1 - Perth Adelaide National Highway (Orange Route) - Network Assessment Comment and Endorsement as in its current proposed form the Orange Route will bring heavy vehicle traffic considerably closer to her home and business premises.

12.2.1 Perth Adelaide National Highway (Orange Route) - Network Assessment Comment and Endorsement

| Address: | N/A |
|----------------------|----------------------------------------|
| Owner: | Main Roads Western Australia |
| File Reference: | 6.3.2.7 |
| Reporting Officer: | Paul Kher |
| | Engineering Technical Officer |
| Responsible Officer: | Clinton Kleynhans |
| | Executive Manager Engineering Services |
| Voting Requirement | Simple Majority |

BRIEF

The Orange Route is the proposed major freight route that will connect Midland and Northam which when completed will form part of the Perth-Adelaide National Highway (PANH). (Attachment 1)

Following on from the presentation made by Main Roads at Council Meeting held on 11th October 2017, Main Roads are now seeking comments and support from Council for the proposed project.

ATTACHMENTS

Attachment 1 – PANH – Eastern Section (Wundowie to Clackline).

BACKGROUND / DETAILS

Numerous studies and planning have been completed over the years for the proposed Orange Route, which is summarised in the following timeline:

- **1970** Investigations commence to determine the most desirable route for the Mundaring to Northam section of the proposed Perth to Adelaide National Highway (PANH)
- **1973** The Eastern Corridor endorsed as one of Perth's four development corridors by the State Government and Planning Review of Mundaring to Northam section of PANH commences



- **1985** Eastern Corridor Major Road Study (ECMRS) commissioned by State Planning Commission, Main Roads Department, Shire of Mundaring and Shire of Swan.
- **1988** Western Australian State and Local Governments adopt the ECMRS recommendations relating to GEH and the Orange Route
- **1994** Perth to Wooroloo section of the Orange Route gazetted in the MRS
- **1995** PANH Strategy Study; Midland to Clackline; Final Report completed recommending that Orange Route is preferred over GEH.
- **2007** *Perth-Adelaide Corridor Strategy* List of short-term and long-term priorities for the corridor. Orange Route proposal should be reconsidered.
- **2015** Main Roads initiated Network Assessment for PANH which has reviewed standards, connectivity and included preparation of Concept Design. It should be noted that the indicative location of the proposed PANH has been included in both the 2005 and 2011 Local Planning Strategies for the Shire of Northam. There is nothing however contained within the Local Planning Scheme or maps.

The findings of this most recent assessment can be found as Attachment 1 of this report.

The proposed Orange Route would replace the section of Great Eastern Highway, between Midland and Clackline as the primary freight route and regional highway to the East, which currently carries in the order of 8000 vpd with high proportion of heavy vehicles (around 20%).

Section 2 of the project falls within the Shire of Northam boundaries between Wundowie and Clackline as seen on Attachment 1. The Assessment Report for Section 1 of the project (Roe Hwy to Wundowie – Metropolitan Regional Scheme) can be made available on request.

The objectives of the project are:

- To extend the RAV 7(36.5 m Double road Train Vehicles) network into metro area. Currently these vehicles need to break down at Northam due to the Grade on Great Eastern Highway, Green Mount.
- Create more efficient route with less conflicts. Improve freight efficiency by removing heavy vehicles from GEH which has numerous at grade intersections and access points. These impacts travel speed and increased number of conflict points increases the risk of crashes. The Horizontal and Vertical geometry of proposed route will also improve efficiency, in comparison to GEH, with resultant reductions in travel time.
- Provide a connection of Orange Route to Roe Highway and beyond to North link and the future upgrade of Reid Highway. This will provide a Metro wide RAV 7 network allowing these vehicles access in and out of the Metro area which connects to other major RAV 7 networks.



- Improve road safety by removal of heavy vehicles through the residential areas of Mundaring, Sawyers Valley and Bakers Hill town sites. The Orange route will have significantly improved geometry and will be designed in accordance with safe system principles. GEH has over twice the average of serious crashes, for a number of different crash types, compared to other parts of the national highway network in WA.
- Deliver a high standard entry to greater Perth area at Western end of the National Highway, connecting both sides of Australia.

CONSIDERATIONS

Strategic Community / Corporate Business Plan

Theme Area 5: Infrastructure & Service Delivery
Outcome 5.3 To have safe, well-maintained community infrastructure and services to a standard expected of a Regional Centre.
Maintain an efficient and safe regional road network.

Financial / Resource Implications

Nil.

Legislative Compliance

Policy Implications

Nil.

Stakeholder Engagement / Consultation

Extensive correspondence and negotiation has been undertake by Main Roads since the initial conception in early 1970. Main Roads has also presented to Council to current proposal for the Orange Route on 11th October 2017.

Risk Implications

Nil.

OFFICER'S COMMENT

In following summary outlines how Shire of Northam Local roads will be affected by the proposed Orange Route:

1. Werribe Road South/PANH- current proposed design identifies a full movement T intersection (Refer to Section-3.1.1, Page 8 for locality Map)

The assessment considers it appropriate to relocate the full movement "T" intersection further west (Refer to Section-6.3.1, Page 31 for locality Map)





2. Chedaring Road/Doy Rd/PANH- Current proposed design provides a 'Staggered T' arrangement. (Refer to Section 3.1.2 page 9 for locality Map).

The assessment supports this configuration (Refer to Section 6.3.2 page 32 for locality Map).

3. McMullen Road/ PANH- Current proposed design provides a full movement 'T' intersection (Refer to Section 3.1.3 page 10 for locality Map)

The assessment considers no direct "T" connection is necessary at this intersection (Refer to Section 6.3.3 page 33 for locality Map)

4. Hawke Avenue/PANH Underpass- Current proposed design provides an underpass with a link road from Hawke Avenue to PAH, (Refer to Section 3.1.4 page 11 for locality map)

The assessment suggests a Left in/ Left out configuration on both North and south sides with grade separation. (Refer to Section 6.3.4 page 34 for locality map)

5. Sims Rd/PANH- Current planning proposes the extension of Sims Road to PANH (Refer to Section 3.1.5 page12 for locality map)

Assessment supports this configuration as proposed (Refer to Section 6.3.5 page 35 for locality Map).

 GREAT Eastern Highway/PANH "T" intersection- Current proposed design provide connection to PANH at this location possibly a full movement 'T' intersection (Refer to section 3.1.6 page 13 for locality Map)

Assessment does not support this configuration and suggests the removal of the "T" section given there are two other grade separated intersections in close proximity at Hawke Avenue (West) and East at Jordi Rd which provide very minimal time benefits.

7. Carlin, Koojedda and Jordi Roads/ PANH (Bakers Hill Town site)- Current proposed design provides for this connection which realigns local roads as per locality map(Refer to Section 3.1.7 page14 for locality map)

Assessment supports this configuration with an additional link road to which will then serve both east bound and west bound, Left in / Left



out movements which more safe connection. (Refer to Section 6.3.7 page 37 for locality Map).

8. GEH/Chitty Road/PANH "T" intersections- Current proposed design provides full movement 'T' intersection at Chitty Road and GEH. (Refer to Section 3.1.8 page 15 for locality Map)

Assessment supports the connectivity with Chitty Road however identifies accessibility from Great Eastern Highway as unnecessary. (Refer to Section 6.3.8 page 38 for locality Map).

9. Augustini Rd/Refractory Rd/PANH "T" Intersections- Current proposed design is to closure of Augustini Rd and connecting from Refractory Rd (Refer to Section 3.1.9 page 16 for locality Map)

The assessment supports the proposed configuration (Refer to Section 6.3.9 page 39 for locality Map).

10.GEH/Spencer Brook Rd/PANH Intersection- Current proposed planning is to reconnect GEH into spencer Brook Road and Spencer Brook road is only access point to PANH with full movement 'T' intersection (Refer to Section 3.1.10 page 17 for locality Map)

Assessment supports this configuration and realign entry from spencer brook road and additional access from North of PANH (Refer to Section 6.3.10 page 40 for locality Map).

Great Eastern Highway, Clackline to Northam- Previous planning of PANH was concluded at Clackline where alignment connects into GEH. Therefore it is considered appropriate to review existing infrastructure and intersections connectivity between Clackline and Northam on GEH.

After reviewing adjoining land use there are more than 20 public or private access roads have been identified and majority of them provide access to private properties and need to rationalised to minimise the direct access on upgraded GEH.

Below are the list of existing intersections that configured:

- 1. Clackline to old Coach Rd- No Change in this section (Refer to section 3.2.1 page 18 for locality map)
- 2. Old Coach Rd to Berry Hill Bridge- No Change in this section (Refer to section 3.2.1 page 18 for locality map)
- **3. Berry Hill Bridge to Aphylla Rd** Proposed Burlong Realignment start at Aphylla Rd (Refer section 3.2.3 page 19 for locality map)



- **4. Aphylla Rd to Fox road** Proposed realignment continue on North side of GEH for approx. 650m and then crosses to south continue to the east of Fox rd. (Refer section 3.2.4 page 20 for locality map)
- 5. Fox Rd to Mitchell Avenue- Proposed realignment crosses back to North side just east of fox Rd and terminate after kilometre to east. Mitchell Avenue is eastern End of this network assessment. (Refer section 3.2.5 page 21 for locality map).

Great Eastern Highway, **Clackline to Northam**- Proposed realignment consideration given to GEH section from Clackline to Northam to make consistent in standards and capacity with the adjoining Orange Route.(Refer Section 6.4 page 41)

In mid-1980's identified an amended alignment for this section of GEH. The proposed planning of 3.3km Burlong Realignment from Aphylla Rd to the East to improve two Sub Standard Horizontal (500m and 519m) curves need to separate by short tangent and shift in curves would require to improve geometry and design standards.

Current proposed planning considering appropriate to investigate the design outcomes of upgrading the existing alignment to a divided dual carriage way within existing road reserve before committing to the Burlong Realignment.

Following is the summary details of existing realignment network configuration and proposed access provided:

- 1. Old Coach Rd-SLk79.59 (LHS and RHS, Travelling east bound)- Current assessment support this configuration appropriate and maintain access of Old Coach Rd to GEH with full movement "T " intersection and can be close the Eadine Rd to North (Refer to Section 6.4.1 page 43).
- 2. Smith Rd SLK 82.30 (LHS) Proposed assessment support this configuration and connecting smith road to GEH from south and will provide access Rd on North side and South side. (Refer to Section 6.4.2 page 43,44).
- **3. Eadine Road-SLK 83.28(RHS)** Proposed assessment support this configuration and keep the Existing property access road to east (Refer to section 6.4.3 page 44,45).
- Dempster Road SLK 84.47(LHS)- Proposed assessment support this configuration and access Rd to the west will rationalise. But demand will be very limited due to good Sight line. (Refer to section 6.4.4 page 45).
- Aphylla Rd SLK 84.85 (RHS) Proposed assessment support this configuration and may provide access Rd to west. But demand will be very limited due to good Sight line. (Refer to section 6.4.4 page 45,46).



- 6. Trimmer Rd- SLK 86.49 (RHS)- Proposed assessment support this configuration and justified full movement at this location can be justified (Refer to section 6.4.6 page 46).
- 7. Fox Rd- SLK 86.97 (RHS)- Proposed assessment support to restrict access to left in/ left out or making cul-de-sac at GEH and rationalise the access via trimmer road where Full Movement is justified due to limited sightline .(Refer to section 6.4.7 page 47).

RECOMMENDATION

That Council:

- 1. Support the findings and proposed amendments as identified in the PANH "Orange Route" Network Assessment Report, Section 2- Wundowie to Northam. Those Being:
 - a) Werribe Road South/PANH Intersection The assessment considers it appropriate to relocate the full movement "T" intersection further west (Refer to Part - 6.3.1, Page 31 of the report)
 - b) Chedaring Road/Doy Rd/PANH-The assessment supports this configuration (Refer to Section 6.3.2 page 32 for locality Map).
 - c) McMullen Road/ PANH The assessment considers no direct "T" connection is necessary at this intersection (Refer to Section 6.3.3 page 33 for locality Map)
 - d) Hawke Avenue/PANH Underpass

The assessment suggests a Left in/ Left out configuration on both North and south sides with grade separation. (Refer to Section 6.3.4 page 34 for locality map)

e) Sims Rd/PANH

Assessment supports this configuration as proposed (Refer to Section 6.3.5 page 35 for locality Map).

- f) Great Eastern Highway/PANH "T" intersection Assessment does not support this configuration and suggests the removal of the "T" section given there are two other grade separated intersections in close proximity at Hawke Avenue (West) and East at Jordi Rd which provide very minimal time benefits.
- g) Carlin, Koojedda and Jordi Roads/ PANH (Bakers Hill Town site)



Assessment supports this configuration with an additional link road to which will then serve both east bound and west bound, Left in / Left out movements which is more safe connection. (Refer to Section 6.3.7 page 37 for locality Map).

h) Great Eastern Highway/Chitty Road/PANH "T" intersections

Assessment supports the connectivity with Chitty Road however identifies accessibility from Great Eastern Highway as unnecessary. (Refer to Section 6.3.8 page 38 for locality Map).

- Augustini Rd/Refractory Rd/PANH "T" Intersections The assessment supports the proposed configuration (Refer to Section 6.3.9 page 39 for locality Map).
- j) Great Eastern Highway /Spencer Brook Rd/PANH Intersection Assessment supports this configuration and realign entry from spencer brook road and additional access from North of PANH (Refer to Section 6.3.10 page 40 for locality Map).
- 2. Support the findings and proposed Burlong Realignment as identified in the PANH "Orange Route" Network Assessment Report, Section 2-Wundowie to Northam. Those Being:

<u>General:</u>

- a) 4 lane rural highway standard east of Toodyay Road, with limited full movement at grade intersections.
- b) Upgrading of Great Eastern Highway to dual carriageway standard from west of Clackline to Northam.
- c) Old Coach Rd-SLk79.59 (LHS and RHS, Travelling east bound) Proposed assessment supports this configuration appropriate and maintain access of Old Coach Rd to GEH with full movement "T" intersection and can be close the Eadine Rd to North (Refer to Section 6.4.1 page 43)
- d) Smith Rd SLK 82.30 (LHS)
 Proposed assessment support this configuration and connecting smith road to GEH from south and will provide access Rd on North side and South side. (Refer to Section 6.4.2 page 43,44)

e) Eadine Road-SLK 83.28(RHS)



Proposed assessment supports this configuration and keep the Existing property access road to east (Refer to section 6.4.3 page 44,45)

- f) Dempster Road SLK 84.47(LHS) Proposed assessment supports this configuration and access Rd to the west will rationalise. But demand will be very limited due to good Sight line. (Refer to section 6.4.4 page 45)
- g) Aphylla Rd SLK 84.85 (RHS) Proposed assessment supports this configuration and may provide access Rd to west. But demand will be very limited due to good Sight line. (Refer to section 6.4.4 page 45,46)
- h) Trimmer Rd- SLK 86.49 (RHS)
 Proposed assessment supports this configuration and full movement at this location can be justified (Refer to section 6.4.6 page 46)
- i) Fox Rd- SLK 86.97 (RHS) Proposed assessment supports to restrict access to left in/ left out or making cul-de-sac at GEH and rationalise the access via Trimmer Road where full movement is justified due to limited sightline .(Refer to section 6.4.7 page 47)

The Executive Manager Engineering Services advised that there were some amendments to the recommendation which included adding Trimmer and Fox Road which were in the report however missed from the recommendation and also including the addition of a 4 lane rural highway standard east of Toodyay Road and the upgrading of Great Eastern Highway to dual carriageway standard from west of Clackline to Northam.

Clarification was sought in relation to the gap from Clackline to Northam which does not form part of the Orange Route and it is unclear if it would be RAV 7. In addition queries were raised regarding the safety of this portion of road if it were to be approved as RAV 7 as there are a number of intersection currently considered unsafe. The Executive Manager Engineering Services advised that the portion from Northam to Mundaring is currently not suitable for RAV 7, currently it is proposed by Main Roads to have the Orange Route terminate in Clackline and the portion between Clackline and Northam being upgraded to dual carriage way and then assessed whether it is suitable to be a RAV 7 route.



Clarification was also sought in relation to the access point in Clackline and whether vehicles were required to travel all the way to Dempster Street to access. The Executive Manager Engineering Services advised that this is not the case and this can be accessed through the Spencer/Eadine underpass.

The Chief Executive Officer advised that if there were concerns with the Orange Route terminating at Clackline and the existing Great Eastern Highway intersection between Clackline and Northam, Council should include those concerns in its submission.

Clarification was sought in relation to whether there is Crown Land available in order for the Orange Route to continue to Northam. The Chief Executive Officer advised that this is not a concern of Council, Main Roads at this stage are simply requesting feedback on the design intent.

Cr Pollard moved the following motion:

AMENDMENT TO MOTION

Minute No: C.3302

Moved: Cr Pollard Seconded: Cr Williams

That an addition item be included under section 2 of the recommendation to following effect:

j) Not support the termination of the Orange Route at Clackline, preferring the route to be extended through to Toodyay Road, citing concerns around existing Great Eastern Highway intersections.

CARRIED 7/2

Debate was held around the motion:

Arguments for the motion:

- Cr Pollard There are a number of unsafe intersection between Clackline and Northam which are not believed to be suitable for RAV 7 vehicles and there have been a considerable number of accidents along this portion of road.
- Cr Williams Concurred with Cr Pollard's arguments.

Arguments against the motion:

 Cr Ryan – If it is condiered too hard by the Government, it won't ever be completed. There are issues as it currently exists and believes that making it dual carriage way would make this portion



of road safer. It was believed that the upgrades proposed are sufficient.

Right of reply:

• Cr Pollard – Raised that it is not believed that the dual carriage way would make it safer along this portion of road as you would then be required to cross additional lanes. Also raised that it is a line of sight issues due to the bends and topography of the area.

SUBSTANTIVE MOTION / COUNCIL DECISION

Minute No: C.3303

Moved: Cr Little Seconded: Cr Ryan

That Council:

- 1. Support the findings and proposed amendments as identified in the PANH "Orange Route" Network Assessment Report, Section 2- Wundowie to Northam. Those Being:
 - a) Werribe Road South/PANH Intersection The assessment considers it appropriate to relocate the full movement "T" intersection further west (Refer to Part - 6.3.1, Page 31 of the report)
 - b) Chedaring Road/Doy Rd/PANH-The assessment supports this configuration (Refer to Section 6.3.2 page 32 for locality Map).
 - c) McMullen Road/ PANH The assessment considers no direct "T" connection is necessary at this intersection (Refer to Section 6.3.3 page 33 for locality Map)
 - d) Hawke Avenue/PANH Underpass
 The assessment suggests a Left in/ Left out configuration on both
 North and south sides with grade separation. (Refer to Section 6.3.4 page 34 for locality map)
 - e) Sims Rd/PANH Assessment supports this configuration as proposed (Refer to Section 6.3.5 page 35 for locality Map).
 - f) Great Eastern Highway/PANH "T" intersection



Assessment does not support this configuration and suggests the removal of the "T" section given there are two other grade separated intersections in close proximity at Hawke Avenue (West) and East at Jordi Rd which provide very minimal time benefits.

- g) Carlin, Koojedda and Jordi Roads/ PANH (Bakers Hill Town site) Assessment supports this configuration with an additional link road to which will then serve both east bound and west bound, Left in / Left out movements which is more safe connection. (Refer to Section 6.3.7 page 37 for locality Map).
- h) Great Eastern Highway/Chitty Road/PANH "T" intersections

Assessment supports the connectivity with Chitty Road however identifies accessibility from Great Eastern Highway as unnecessary. (Refer to Section 6.3.8 page 38 for locality Map).

- Augustini Rd/Refractory Rd/PANH "T" Intersections The assessment supports the proposed configuration (Refer to Section 6.3.9 page 39 for locality Map).
- j) Great Eastern Highway /Spencer Brook Rd/PANH Intersection Assessment supports this configuration and realign entry from spencer brook road and additional access from North of PANH (Refer to Section 6.3.10 page 40 for locality Map).
- 2. Support the findings and proposed Burlong Realignment as identified in the PANH "Orange Route" Network Assessment Report, Section 2-Wundowie to Northam. Those Being:

<u>General:</u>

- a) 4 lane rural highway standard east of Toodyay Road, with limited full movement at grade intersections.
- b) Upgrading of Great Eastern Highway to dual carriageway standard from west of Clackline to Northam.
- c) Old Coach Rd-SLk79.59 (LHS and RHS, Travelling east bound) Proposed assessment supports this configuration appropriate and maintain access of Old Coach Rd to GEH with full movement "T " intersection and can be close the Eadine Rd to North (Refer to Section 6.4.1 page 43)
- d) Smith Rd SLK 82.30 (LHS)



Proposed assessment support this configuration and connecting smith road to GEH from south and will provide access Rd on North side and South side. (Refer to Section 6.4.2 page 43,44)

- e) Eadine Road-SLK 83.28(RHS) Proposed assessment supports this configuration and keep the Existing property access road to east (Refer to section 6.4.3 page 44,45)
- f) Dempster Road SLK 84.47(LHS) Proposed assessment supports this configuration and access Rd to the west will rationalise. But demand will be very limited due to good Sight line. (Refer to section 6.4.4 page 45)
- g) Aphylla Rd SLK 84.85 (RHS) Proposed assessment supports this configuration and may provide access Rd to west. But demand will be very limited due to good Sight line. (Refer to section 6.4.4 page 45,46)
- h) Trimmer Rd- SLK 86.49 (RHS)
 Proposed assessment supports this configuration and full movement at this location can be justified (Refer to section 6.4.6 page 46)
- i) Fox Rd- SLK 86.97 (RHS) Proposed assessment supports to restrict access to left in/ left out or making cul-de-sac at GEH and rationalise the access via Trimmer Road where full movement is justified due to limited sightline .(Refer to section 6.4.7 page 47)
- j) Not support the termination of the Orange Route at Clackline, preferring the route to be extended through to Toodyay Road, citing concerns around existing Great Eastern Highway intersections.

CARRIED 9/0



Clinton

Attachment 1



Enquiries: Paul Fourie on 9323 4417 Our Ref: 10/6817 Your Ref: NA

21 November 2017

Mr Jason Whiteaker Chief Executive Officer Shire of Northam PO Box 613 Northam WA 6401

17340

Dear Mr Whiteaker

Perth Adelaide National Highway – Network Assessment Report – Section 2

I refer to the briefing that Lindsay Broadhurst and Paul Fourie of Main Roads provided at the Shire of Northam Council Meeting on 11 October regarding the network assessment that Main Roads recently undertook for the Perth-Adelaide National Highway (Orange Route).

The network assessment was divided into two sections, Section 1 covering the extent of the Orange Route within the Metropolitan Region Scheme (MRS) area and Section 2 covering the extent east of the MRS boundary to Northam. The purpose of the network assessment was to review the previous planning undertaken for the Orange Route and recommend any changes that would be required to better service planned development and achieve required design standards.

The network assessment concludes that the Orange Route should be planned to freeway standard to just east of Gidgegannup and four-lane rural highway standard through to Clackline where it joins Great Eastern Highway. The network assessment reviewed the location and configuration of interchanges and side road connections.

The network assessment reports for Section 1 and Section 2 are attached. We hereby request formal comment on and endorsement of the proposed modifications to the planning for the Orange Route contained in the Section 2 report.

If you require any further information or clarification regarding the planning work that has been undertaken please contact Paul Fourie on 9323 4417, in our East Perth office.

Yours sincerely

Lindsay Broadhurst Director Network Planning and Development

Encl: Perth-Adelaide National Highway Network Assessment Reports – Section 1 and Section 2

Main Roads Western Australia Don Aitken Centre, Waterloo Crescent, East Perth WA 6004 PO Box 6202, East Perth WA 6892 mainroads.wa.gov.au enquiries@mainroads.wa.gov.au 138 138

Ordinary Council Meeting Minutes 21 March 2018





PANH - Eastern Section (Wundowie to Clackline)





Perth - Adelaide National Highway 'Orange Route'

Network Assessment Report (Draft)

Section 2 – Wundowie (MRS Boundary) to Northam



HP Records Manager No. 10/6817

Date Published 08 Aug 2017





Table of Contents

| 1. | Backg | round | |
|--------|----------|-----------------------------------------------------------------|--------|
| 2. | Planni | ng context | 4 |
| 2.* | 1. Lan | d use and development context | 5 |
| 2.2 | 2. Stra | ategic plans and policy | 5 |
| 2.3 | 3. Net | work Considerations | 6 |
| 3. | Existin | ng and planned road network | 6 |
| 3.* | 1. Cur | rent Planned Road Network – Wundowie to Clackline | 8 |
| | 3.1.1. | Werribee Road (south) / PANH | 8 |
| : | 3.1.2. | Chedaring Road / Doy Road / PANH | 9 |
| | 3.1.3. | McMullen Road / PANH | |
| ; | 3.1.4. | Hawke Avenue / PANH Underpass | |
| : | 3.1.5. | Sims Road / PANH | |
| ; | 3.1.6. | Great Eastern Highway / PANH 'T' Intersection | |
| ; | 3.1.7. | Carlin, Koojedda and Jordi Roads / PANH (Bakers Hill town-site) | |
| : | 3.1.8. | GEH / Chitty Road / PANH 'T' Intersections | |
| ; | 3.1.9. | Augustini Road / Refractory Road / PANH 'T' Intersections | |
| ; | 3.1.10. | GEH / Spencers Brook Road / PANH Intersection | |
| 3.2 | 2. Gre | at Eastern Highway, Clackline to Northam | |
| ; | 3.2.1. | Clackline to Old Coach Road | |
| : | | | |
| ; | 3.2.3. | Berry Hill Bridge to Aphylla Road | |
| : | 3.2.4. | Aphylla Road to Fox Road | |
| : | 3.2.5. | Fox Road to Mitchell Avenue | |
| 3.3 | B. Pub | lic transport networks | |
| 3.4 | | d freight network | |
| 3.5 | 5. Acti | ve transport networks | |
| 4. (| Consti | aints / Environmental Impacts | 23 |
| 5. | Transp | oort demand | |
| 5.1 | . Cur | rent demand | |
| 5.2 | . Tra | nsport modelling | |
| 5.3 | . Futi | ire demand | |
| 6. 1 | Road r | network assessment | |
| 6.1 | | ressing Key Objectives | |
| 6.2 | | sultation | |
| 6.3 | | nate network | |
| 6.3.1. | | Werribee Road (south) / PANH | |
| 6 | 3.3.2. | Chedaring Road / Doy Rd / PANH | |
| 6 | 5.3.3. | McMullen Road / PANH | |
| 6 | 5.3.4. | Hawke Avenue / PANH Underpass | |
| HP Re | cords Ma | nager No. 10/6817 | Page 1 |



| 6.3. | 5. Sims Road / PANH | |
|-------|------------------------------------------------------------------------|----|
| 6.3. | 6. Great Eastern Highway / PANH 'T' Intersection | |
| 6.3. | 7. Carlin, Koojedda and Jordi Roads / PANH (Bakers Hill town-site) | |
| 6.3. | | |
| 6.3. | 9. Augustini Road / Refractory Road / PANH 'T' Intersections | |
| 6.3. | 10. GEH / Spencers Brook Road / PANH Intersection | 40 |
| 6.4. | Great Eastern Highway, Clackline to Northam | 41 |
| 6.4. | 1. Old Coach Rd - SLK79.59 (Left and Right side, travelling Eastbound) | 43 |
| 6.4. | | |
| 6.4. | 3. Eadine Road - SLK 83.28 (right side) | 44 |
| 6.4. | | |
| 6.4. | 5. Aphylla Road – SLK84.85 (right side) | 45 |
| 6.4. | 6. Trimmer Road – SLK86.49 (right side) | |
| 6.4. | 7. Fox Road – SLK86.97 (right side) | 47 |
| 6.4. | 8. Properties with direct GEH access | 47 |
| 6.5. | Active Transport | 47 |
| 7. Re | commendation | |
| 7.1. | Development horizon description and outline | |
| 7.2. | Consultation | |
| 7.3. | Discussion | |
| 7.4. | Recommendation | |
| 7.5. | Outstanding Issues | 51 |
| 8. Ap | pendices | |
| 8.1. | Appendix 1 – Draft Environmental and Heritage Desktop Assessment | |
| 8.2. | Appendix 2 – Constraints Maps | |
| | | |

Page | 224



1. Background

The Orange Route is the proposed major freight route between Perth and Northam, and, when completed, will be a part of the Perth-Adelaide National Highway (PANH), replacing Great Eastern Highway (GEH) between Midland and Clackline. It will also replace Toodyay Road, between Roe Highway and Gidgegannup, with sections of the existing Toodyay Road being converted to service/access road functions.

Network Planning & Development Section have been requested to conduct a Network Assessment incorporating a strategic review of previous planning as an input to a future planning review of the current concept.

The objectives of this project are:

- To extend the RAV 7 (36.5 m Double Road Train vehicles) network into the Metro area. Currently these vehicles need to break down at Northam due to the grade on Great Eastern Highway (GEH), Greenmount.
- Create a more efficient route with fewer conflicts. Improve freight efficiency by removing heavy vehicles from GEH which has numerous at grade intersections and access points. These impact travel speed and the increased number of conflict points increases the risk of crashes. The horizontal and vertical geometry of the proposed route will also improve efficiency, in comparison to GEH, with resultant travel time benefits.
- Provide a connection of the Orange Route to Roe Highway, and beyond to NorthLink and the future upgrade of Reid Highway. This will provide a Metro wide RAV 7 network allowing these vehicles access in and out of the Metro area which connects to other major RAV 7 networks. A description of the RAV vehicle types is provided in the following table.

| × | × 📀 | × 4> | × | × | ר | * 4 | × Ø | я 🚸 | × 🚸 |
|-----------|-----------|-----------|-----------|-----------|-----------|-----------|-----------|-----------|-----------|
| RAV |
| Network 1 | Network 2 | Network 3 | Network 4 | Network 5 | Network 6 | Network 7 | Network 8 | Network 9 | Network10 |
| Max | Max | Mex | Max |
| Length |
| s20m | \$27 5m | \$27 Sm | \$27 5m | \$36 5m | s36 5m | \$36 5m | >36 5m | \$53 5m | <53 5m |
| Max Mass | Max Mass | Max Mass | Max Mass | Mex Mass | Max Mass |

| RAV | Network - | Vehicle | Type | Table |
|------|-------------|---------|-------|-------|
| IVIV | INCLANDIN - | Vernole | I VDC | labic |

- Improve road safety by removal of heavy vehicles through the residential areas of Mundaring, Sawyer's Valley and Baker's Hill town sites. The Orange Route will have significantly improved geometry and will be designed in accordance with Safe System principles offering significant safety improvements over the existing GEH. GEH has over twice the average rate of serious crashes, for a number of different crash types, compared to other parts of the national highway network in WA.
- Deliver a high standard entry to the greater Perth area at the western end of the National Highway, connecting both sides of Australia.

This assessment looks at the section from Wundowie (at the MRS Boundary) to Northam. The following assumptions have also been adopted to guide the assessment:

HP Records Manager No. 10/6817

Page | 225

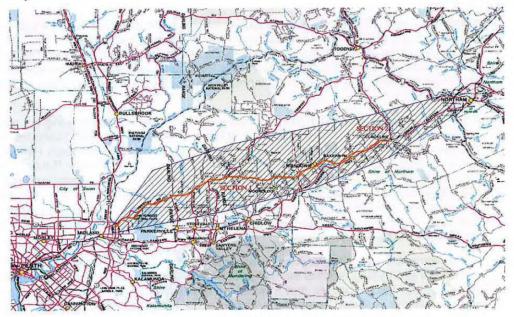


- Scope The adopted alignment from previous planning studies will be assumed unless a fatal flaw is identified or better solution is worth further investigation. Intersection type and location may be adjusted to accommodate current planning and demands.
- Function The route will provide a Safe and Efficient RAV 7 Freight Route.
- Form Divided dual carriageway to a rural highway standard with rationalised and limited access from adjoining roads
- Connectivity At grade connections and consideration of safety improvements where possible
- Land use assumptions Input from Local Government Authorities will be considered
- Constraints / Environmental Impacts Environmental Desktop Study has been completed. While the Kep Track, O'Connor Pipeline and Koojedda Swamp have been identified as issues requiring consideration, no significant constraints with regards to infrastructure, social, environmental or engineering identified at this stage.

2. Planning context

The planning inputs to the study were sourced from previous planning studies and details provided by key stakeholders, including the Shire of Northam and MRWA's Wheatbelt Region.

The overall route and area considered from a planning context are identified in the following Locality Plan.



Locality Plan

HP Records Manager No. 10/6817

Page | 226



2.1. Land use and development context

The regional section of this corridor covered by this stage of the assessment is unlikely to experience any residential development that would impact on the operation of the network. It is understood that a number of bauxite deposits in the region are currently being considered for extraction and that freight movement associated with these operations may impact on the corridor. While these impacts may prove to be significant, the scope and timing of these operations were not available at the time of this assessment and not considered in the development of the recommendations.

2.2. Strategic plans and policy

Numerous planning studies have been completed on the proposed Perth to Adelaide National Highway, dating back to pre-1990. The planning for the route started in 1985, although some work on the Eastern Corridor of Perth had been done as far back as 1969. General alignment selection was finalised in 1988.

The primary plans reviewed as part of this assessment were the:

- Perth Adelaide National Highway Proposed Route Middle Swan to Great Eastern Highway – Summary Report (section 6) – MRWA (1991)
- Perth-Adelaide National Highway Constraints on Highway Reservation MRS Boundary to GEH near Clackline – GHD (1999)
- Perth Adelaide National Highway Alignment Definition Study Planning Report MRS Boundary to GEH near Clackline – GHD (2000)
- Orange Route Environmental and Heritage Desktop Study MRWA 2015

Other specific long-term transport planning strategies relating to the corridor have been considered:

- Public Transport Currently the route has no known public transport services between Gidgegannup and Clackline. Limited road and rail services exist between East Perth and Northam on the Prospector train service, stopping at Midland and Toodyay, running twice per day (most days) return. The Perth to Geraldton N3 bus service along GEH, via Midland, The Lakes and Northam, also operates twice per week in both directions.
- Freight Transport Toodyay Road is currently a major freight route servicing the north eastern agricultural and mining districts. It is currently restricted to RAV 4 vehicles, but ties directly into the RAV 7 networks on Roe Highway and Great Northern Highway. Great Eastern Highway (GEH) is currently defined as a Primary Freight Route in the Governments Perth and Peel Transport Plan (*Transport @ 3.5 Million*) and carries the majority of east / west freight traffic. It is also currently restricted to a RAV 4 status. The proposed Orange Route is planned to connect into the existing GEH alignment at Clackline. The existing section of GEH east of Clackline is also proposed to be designated a RAV 7 route.
- Active transport, including bicycles and pedestrians There is limited demand for pedestrian and cycling facilities along the route, and while a sealed shoulder would be provided, it is not anticipated that it would be regularly used. Utilisation of the local road network is expected to be the preferred route for cyclists in this area. MRWA Cycling Policy and Guidelines recommends the provision of sealed shoulders for rural areas.

HP Records Manager No. 10/6817





 Environmental assessment – While some significant environmental constraints have been identified in the Environmental Desktop Study, at this stage, it is anticipated that these can be accommodated and the necessary approvals obtained.

2.3. Network Considerations

- In line with previous planning concepts, there is an expectation that the Orange Route will include a bypass of Bakers Hill. This network assessment has also adopted this position.
- While current planning for the Orange Route has an eastern boundary around the Clackline township, it has been considered appropriate to investigate minor upgrades of GEH as far east as Northam.

3. Existing and planned road network

The proposed alignment of the Orange Route from the planned interchange east of Gidgegannup to its connection into the existing GEH alignment at Clackline is within a new corridor which primarily accommodates rural land use. Sections of the road run parallel with existing local access roads, including Werribee Road and Coates Road, and the majority of intersecting roads are also designated local access roads. From Clackline to Northam the planned PANH route will follow the existing GEH alignment.

The following plan highlights the location of the planned connecting roads, between Wundowie and Clackline, which were reviewed as part of this assessment, and how they fit into the overall network. The connection numbers relate to the sub-section numbers in Section 3.1 - Current Planned Road Network.

HP Records Manager No. 10/6817

Page | 228



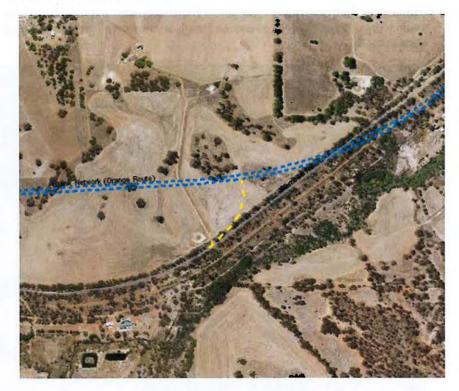




3.1. Current Planned Road Network - Wundowie to Clackline

3.1.1. Werribee Road (south) / PANH

Werribee Rd is a local access road that parallels the proposed Orange Route between Wooroloo and Wundowie. It carries in the order of 350 vehicles per day (vpd) and crosses the proposed PANH a number of times. The site below is between Wooroloo and just west of Chedaring Road. The current planning proposes a full movement 'T' intersection.



Werribee Road / PANH 'T' Intersection




3.1.2. Chedaring Road / Doy Road / PANH

Chedaring Road (south) intersects the proposed PANH just south of its intersection with Werribee Road. It is currently an unsealed road that connects to GEH 3km to the south, and only carries in the order of 50 vpd. It also connects into McNamara Road to the north-west of Werribee Road which is also unsealed providing access for a small number of rural properties.

Doy Road is 300 metres north-east of Chedaring Road and is also a local access road, only carrying in the order of 60 vpd. The road is sealed and connects through to Burma Road 1.9km to the north, servicing a small number of rural residential properties.

Current planning provides a 'Staggered T' arrangement, with full movement, for Chedaring and Doy Roads. Werribee Road, on the northside, is retained as a service road.



Chedaring Road / Doy Road / PANH Staggered 'T' Intersection

HP Records Manager No. 10/6817





3.1.3. McMullen Road / PANH

Werribee Road again crosses (to the south side) the proposed PANH alignment, 500 metres west of McMullen Road and is retained as a service road until it intersects with Hawke Avenue 1.7km further east. McMullen Road is a sealed local access road providing direct access to the Wundowie townsite approximately 1km to the north. No recent traffic counts are available for this road, but it is anticipated that it carries a small amount of daily traffic.

Currently planning proposes a full movement 'T' intersection at this location with a service road connection on the north side to connect to Werribee Road to the west.



McMullen Road / PANH 'T' Intersection

HP Records Manager No. 10/6817

Page | 232



3.1.4. Hawke Avenue / PANH Underpass

Hawke Avenue is the main access road to Wundowie (population 1280 – 2011 Census Data), 1km to the north. It carries in the order of 1,000 vpd and connects to GEH 2km to the south, servicing a rural residential precinct.

Current planning proposes an underpass of PANH at Hawke Avenue, with a link road (extension of Hyde Drive) on the south side connecting into a full movement 'T' intersection to the west. The link road would also connect to Werribee Road to the west.



Hawke Avenue / PANH Underpass and 'T' Intersection

HP Records Manager No. 10/6817

Page | 233



3.1.5. Sims Road / PANH

Coates Road parallels the proposed PANH alignment on the northside, east of Wundowie. Sims Road is an unsealed local access road servicing a rural district to the north. No recent traffic counts are available for this road, but it is anticipated that it carries a small volume of daily traffic, with very little through traffic. Sims Road intersects Coates Road appoximately 80m north of the proposed PANH alignment.

Current planning proposes the extension of Sims Road to PANH with a full movement 'T' intersection. Coates Road would be retained as a service road on the north side, to service properties to both the east and west.



Sims Road / PANH 'T' Intersection

HP Records Manager No. 10/6817





3.1.6. Great Eastern Highway / PANH 'T' Intersection

GEH east of Coates Road currently carries in the order of 6,000 vpd, with a high proportion of heavy vehicles (approx. 17%). The proposed connection to PANH at this location (west of Bakers Hill) is for a full movement 'T' intersection from a realigned GEH. A new link road will connect the realignment to GEH to the east.



GEH / PANH Intersection

HP Records Manager No. 10/6817

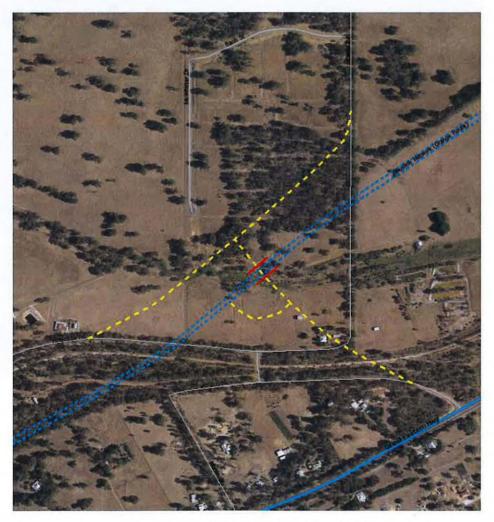




3.1.7. Carlin, Koojedda and Jordi Roads / PANH (Bakers Hill town-site)

Koojedda Road parallels the proposed PANH for 2km east of Bakers Hill and connects into Carlin Road and Jordi Road, which then intersects with GEH just east of the Bakers Hill townsite. Koojedda Road carries in the order of 200 vpd and services rural and rural residential properties to the north-east. Carlin Road is a local access road that services another rural residential precint 2km to the north. Jordi Road connects these areas to GEH. GEH currently carries in the order of 6,100 vpd through the Bakers Hill townsite.

The current planning for this connection to PANH realigns Koojedda Road and Carlin Road to the north of the proposed alignment. Jordi Road is also realigned with an underpass of PANH and 'T' intersection with Carlin/Koojedda Roads. A full movement 'T' intersection is proposed west of the underpass, from the south side of PANH.



Carlin Road / Koojedda Road / PANH Interchange

HP Records Manager No. 10/6817





3.1.8. GEH / Chitty Road / PANH 'T' Intersections

Chitty Road is a local distributor, carrying only 200 vpd, that services a rural district to the north. It connects into Salt Valley Road some 11km to the north, which extends further to intersect with Toodyay Road. Chitty Road currently connects into GEH 2km east of Bakers Hill. GEH carries in the order of 6,000 vpd at this location.

Current planning provides a full movement 'T' intersection at Chitty Road/PANH (north side) and GEH connecting with another full movement 'T' intersection 500m to the west. A connection to GEH to the east is also provided.



GEH / Chitty Road / PANH 'T' Intersections

HP Records Manager No. 10/6817

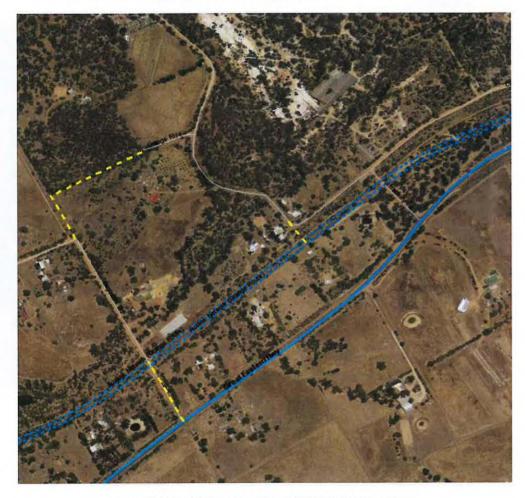
Page | 237



3.1.9. Augustini Road / Refractory Road / PANH 'T' Intersections

Augustini Road is a local access road, currently unsealed, carrying in the order of 50 vpd, that provides access to a small number rural residential properties to the north of GEH. Refractory Road is a local access road, connecting into Chitty Road 3.6km to the northwest. It services rural properties and crown leases with some minor mining activities. It currently carries under 100 vpd.

Current planning proposes the closure of Augustini Road north of the proposed PANH alignment and connection to Refractory Road via Grange Rise. A consolidated full movement 'T' intersection, on the northern side of PANH, is proposed 400m east of Augustini Road. A southern access is also proposed from GEH at the existing Augustini Road alignment.



Augustini Road / Refractory Road / PANH 'T' Intersections

HP Records Manager No. 10/6817





3.1.10. GEH / Spencers Brook Road / PANH Intersection

PANH is proposed to connect into the recently realigned/upgraded section of GEH that bypasses the Clackline townsite. This section of GEH is a high standard single carriageway carrying in the order of 5,000 vpd. Spencers Brook Road connects into GEH at the east end of Clackline as a full movement 'T' intersection, as does Kimberley Road in the centre of town. Spencers Brook Road is a Regional Distributor that provides direct access to the township of York, 40km to the south east.

Current planning reconnects GEH into Lockyer Road, Clackline's main street, and extends on a new alignment into Spencers Brook Road. Spencers Brook Road then becomes the only local access to PANH, within this vicinity, with a full movement 'T' intersection.



GEH / Spencers Brook Road / PANH Intersection





3.2. Great Eastern Highway, Clackline to Northam

Previous planning for the Orange Route concluded at Clackline, where the alignment connected into the existing GEH corridor. While future planning for this section of GEH to Northam does not form part of this Orange Route network assessment, it is considered appropriate to review the existing infrastructure and network connectivity and further consider its ultimate configuration.

GEH, from Spencer Brook Road, Clackline (SLK77.06) to Mitchell Avenue, Northam (SLK89.14), being the start of the Northam Bypass, is primarily a single carriageway rural highway with limited overtaking lanes (2 eastbound and 2 westbound) provided on inclines. This 12km section of GEH carries in the order of 7,000 vpd with a high proportion (20%) of heavy vehicles. It is anticipated that the majority of non-freight trips would have a Northam origin / destination, with approximately 3500 vpd currently using Mitchell Avenue.

The adjoining land use along this corridor is primarily rural / agriculture with minor road connections and a high number of direct property access. A 3km amended alignment was developed in the mid 1980's, the Burlong Realignment, generally following the existing GEH alignment, with some associated land acquisition undertaken.

20 public or private access roads have been identified along this section of Great Eastern Highway. The majority provide access to private properties and should be rationalised to minimise the number of direct accesses onto an upgraded highway.

The existing network is configured as follows:

3.2.1. Clackline to Old Coach Road

Just east of Clackline (SLK77.21), Eadine Road passes underneath GEH, connecting Spencers Brook Road and the Toodyay – Clackline Road. A 4.8m clearance is signed at this underpass. A 2.3km eastbound passing lane commences at SLK78.50 on GEH. Eadine Road continues east, running parallel with GEH, providing access for rural properties, and connects with GEH on the north side at Old Coach Road (SLK79.50). Old Coach Road is an unsealed 'No Through Rd' to the south, providing access to a small number of rural properties. The Kep Track also follows this section of Eadine Road.



HP Records Manager No. 10/6817





3.2.2. Old Coach Road to Berry Hill Bridge

This section of GEH has numerous direct property accesses and an off-road parking area on both sides. A 1.5km overtaking lane is provide for westbound traffic. Eadine Road continues parallel with GEH on the north side, intersecting with Smith Road at around SLK82.30. Smith Road does not directly connect to GEH. Eadine Road passes under GEH to the south side at SLK82.50, with a clearance of 4.6m to Berry Hill Bridge. The Kep Track continues along the Eadine Road alignment.



3.2.3. Berry Hill Bridge to Aphylla Road

Eadine Road and Aphylla Road connect to GEH from the south and Dempster Road connects from the north within this section. Dempster and Aphylla Roads provide access for a small number of rural properties, while Eadine Road terminates just to the east of its connection to GEH. A 1.5km eastbound passing lane also starts at around SLK82.80. The proposed Burrong Realignment starts at Aphylla Road (SLK84.60). The Kep Track continues on Eadine Road to its eastern terminus and then continues along the water pipe line on the south side of GEH.

HP Records Manager No. 10/6817







3.2.4. Aphylla Road to Fox Road

The proposed Burlong Realignment continues on the northside of GEH for approximately 650m east of Aphylla Road and then crosses to the south, continuing to the east of Fox Road. Trimmer Road connects from the south and provides direct connection to Spencers Brook Road 4km to the south. Fox Road provides access for a small number of rural properties and to a major water supply tank and the Northam Speedway. A number of properties also have direct access to GEH from the north and south.



HP Records Manager No. 10/6817





3.2.5. Fox Road to Mitchell Avenue

The proposed Burlong Realignment crosses back to the north side just east of Fox Road and terminates a further kilometer to the east. Mitchell Avenue is the major access from GEH to the Northam townsite from the west and carries a high proportion of non-freight traffic movements. GEH widens to a divided carriageway 400m east of Mitchell Avenue. Mitchell Avenue is the eastern end of this network assessment. This section of GEH has a number of direct property accesses, including the Northam Army Base on the south and gun range to the north.



3.3. Public transport networks

Limited road and rail services exist between East Perth and Northam. The Prospector train service, which stops at Midland and Toodyay, runs twice per day (most days) return. The Perth to Geraldton N3 bus service, via Midland, The Lakes and Northam, along GEH, also operates twice per week in both directions.

3.4. Road freight network

Road freight is a primary focus of this Network Assessment. The Orange Route is the proposed primary freight route between Perth and Northam, and, when completed, will be a part of the Perth-Adelaide National Highway (PANH), replacing Great Eastern Highway (GEH) between Midland and Clackline as the Primary Freight Route.

Toodyay Road is currently a major freight route servicing the north eastern agricultural and mining districts. It is currently restricted to RAV 4 vehicles, but ties directly into the RAV 7 networks on Roe Highway, Reid Highway and Great Northern Highway. The Perth and Peel Transport Plan (*Transport @ 3.5 Million*), retains Toodyay Road at its current function until 2031 (2.7 million population horizon), which includes restrictions on laden vehicles coming down the hill. The Plan proposes that the Orange Route be constructed by 2051

HP Records Manager No. 10/6817





(3.5 million population horizon), and its status upgraded to a Primary Freight Route to the Toodyay Road deviation east of Gidgegannup and further east to Northam. It also proposes to upgrade the route to a RAV 7 route.

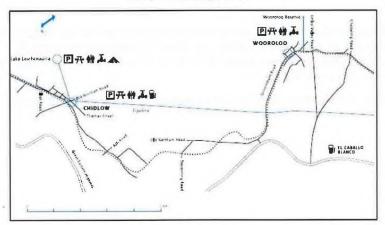
The Orange Route would have a significant impact on the function of GEH, removing the majority of heavy vehicles and reducing demand, particularly north of The Lakes. It is anticipated that amenity will be improved in the Mundaring and Sawyers Valley town-sites and through traffic will be primarily limited to York, and other Great Southern Highway locations. GEH is still expected to perform a freight function, but to a lesser degree.

Freight facilities would be required along the proposed alignment to accommodate the function of the route. This may include increased turning paths, over-taking / climbing lanes in appropriate locations and the provision of service/break-down facilities, subject to justification.

3.5. Active transport networks

No formal facilities exist for cyclists or pedestrians along the existing Toodyay Road alignment or the rural roads around the proposed Orange Route east of Gidgegannup. Some narrow sealed shoulders exist along portions of Toodyay Road, but given the speed and high proportion of heavy vehicles, it is not considered an appropriate cycling environment. No footpaths are provided outside the town centres.

The multi-use Kep Track uses the rail formation between Mundaring in the Perth Hills, to Northam. The track is aligned to the Golden Pipeline Drive Trail, following part of CY O'Connor's pipeline which continues from Mundaring Weir to Kalgoorlie. The Track passes through the communities of Mundaring, Sawyers Valley, Mount Helena, Wundowie, Bakers Hill, and Clackline (see sketch below). The track is utilised by walkers, cyclists and horse riders from the local communities and 'end to end' users. While current planning for the Orange Route impacts on the existing track, it is anticipated that this impact would be limited and the track would remain mostly intact. Impacted sections should be realigned to maintain a continuous facility. Crossings of the PANH should be accommodated by proposed vehicle underpasses or additional culverts. It is understood that the Kep Track management is vested in the National Trust of WA. Maintenance is carried out by the Local Government or DPAW.



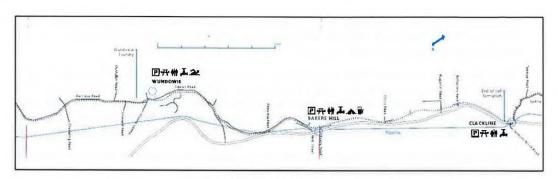
Kep Trail Alignment

Chidlow to Wooroloo

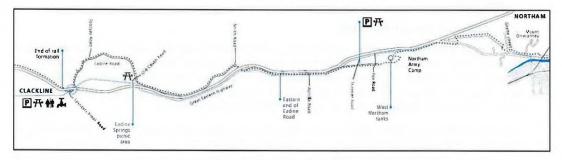
HP Records Manager No. 10/6817







Woololoo to Clackline



Clackline to Northam

The rural section of the proposed Orange Route, west of the Toodyay Road deviation is likely to have very limited demand for cyclists. Existing rural roads and the Historic Rail Reserve Path would accommodate local trips. Sealed shoulders should be provided on the proposed Orange Route to accommodate bicycle use, in accordance with MRWA policy.


4. Constraints / Environmental Impacts

A Draft Environmental Desktop Study has been completed for the majority of the Orange Route, included as Appendix 1. While significant constraints with regards to heritage and environmental exist, it is anticipated that these can be accommodated and approvals would take in the order of 5 years.

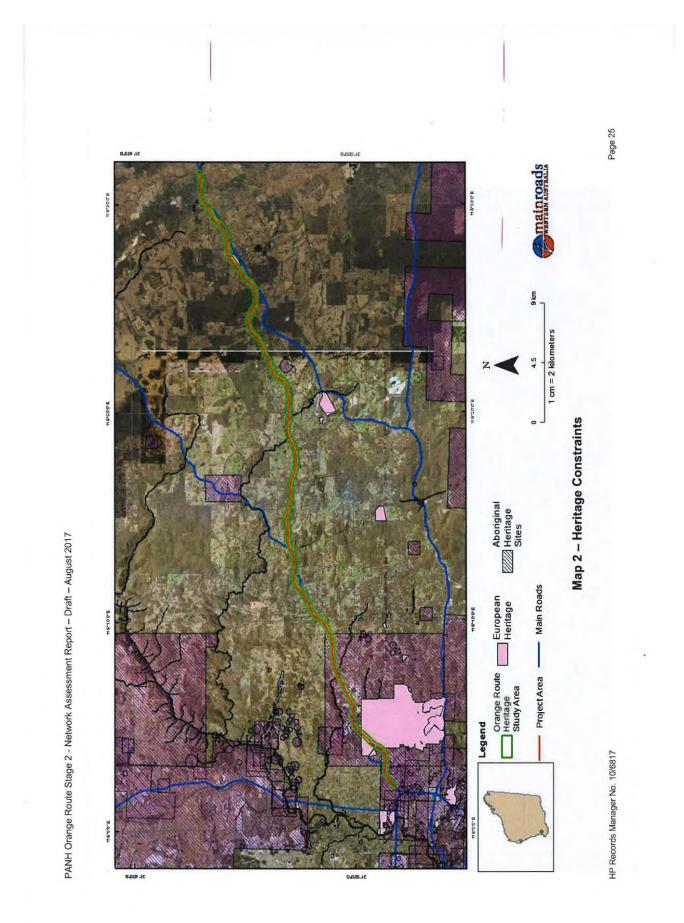
Environment and Heritage constraints are highlighted in the following maps.

HP Records Manager No. 10/6817











No further significant social, infrastructure or engineering constraints have been identified at this stage, as detailed in the spatial maps provided in Appendix 2.

5. Transport demand

While transport modelling for 2031 has been undertaken on the proposed alignment within the MRS using Main Roads' strategic demand model, ROM24, the model does not extend outside the MRS. Future demand projections for this section of the route have been estimated based on existing volumes and future growth of the adjacent network.

5.1. Current demand

The existing Toodyay Road, east of Roe Highway is primarily a 2 lane / 2 way road with localised widening for turning pockets at some intersections and climbing lanes provided on the steeper ascents. It is defined as a primary regional road in the MRS, and as mentioned previously, is a major freight route and a RAV class 4 route.

It currently carries between 6,000 vpd, just west of Gidgegannup, and increases to 20,000 vpd east of Roe Highway. East of Gidgegannup, the volumes reduce significantly to around 3,000 vpd.

The proposed PANH (Orange Route) would replace the GEH, between Midland and Clackline, as the primary freight route and regional highway to the east. GEH east of Sawyers Valley, and the Great Southern Highway to York, currently carries in the order of 8,000 vpd with a high proportion of heavy vehicles (around 20%). It can be assumed that the high proportion of this traffic would be relocated to the proposed Orange Route.

5.2. Transport modelling

As mentioned above, the modelling available to Main Roads does not extend into this area.

The following table highlights existing and projected all day traffic volumes across east/west screen lines (SL), including GEH, Toodyay Road and the proposed PANH, for 2011, 2016 and 2031. Details of the SL locations are provided in the sketch following the table.

HP Records Manager No. 10/6817



| | | Orange | Route | - Scree | nline As | sessme | nt |
|--------|------------|---------|---------|---------|----------|---------|--------------|
| SL No. | Toodyay Rd | | PANH | | GEH | | |
| | Vol (E) | Vol (W) | Vol (E) | Vol (W) | Vol (E) | Vol (W) | Total vpd |
| 2011 | | | | | | | 10 _ 11 _ 11 |
| SL1 | 9100 | 9000 | | | 14600 | 15300 | 48000 |
| SL2 | 7200 | 7300 | T | | 11500 | 11500 | 37500 |
| SL3 | 4000 | 4100 | | | 12800 | 12800 | 33700 |
| SL4 | 1800 | 1800 | | | 4800 | 4800 | 13200 |
| SL5 | 0 | 0 | | | 3300 | 3300 | 6600 |
| Total | | 44300 | | | | 94700 | 139000 |
| 2016 | | | | | | | |
| SL1 | 11100 | 11000 | | | 16600 | 17400 | 56100 |
| SL2 | 9800 | 9700 | | | 13100 | 13000 | 45600 |
| SL3 | 4900 | 4800 | | | 14600 | 14600 | 38900 |
| SL4 | 2000 | 2000 | (| | 5700 | 5600 | 15300 |
| SL5 | 0 | 0 | | | 3900 | 3900 | 7800 |
| Total | | 55300 | | | | 108400 | 163700 |
| 2031 | | | | | | | |
| SL1 | | | 25300 | 25500 | 21300 | 21700 | 93800 |
| SL2 | | | 16400 | 16300 | 16300 | 15800 | 64800 |
| SL3 | 1 | | 15700 | 15600 | 18200 | 18000 | 67500 |
| SL4 | 4500 | 4500 | 11400 | 11400 | 3600 | 3500 | 38900 |
| SL5 | | | 7400 | 7300 | 600 | 600 | 15900 |
| Total | | 9000 | | 152300 | - | 119600 | 280900 |

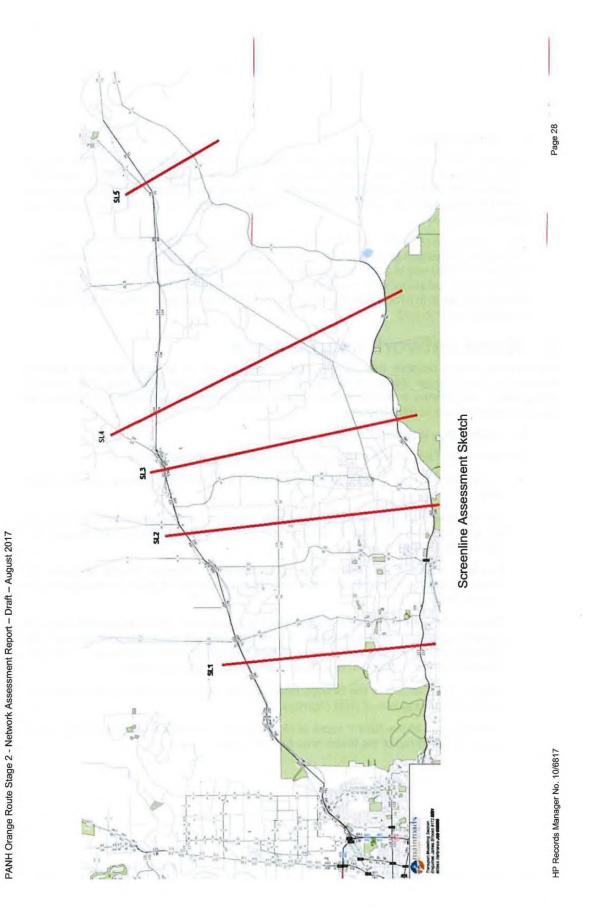
Screen line Assessment Table

The data indicates that the proposed network upgrade associated with the Orange Route would accommodate future demand and significantly redistribute traffic from GEH. While demand on GEH, as far east as Sawyers Valley, would continue to grow to 2031 (in the order of 40% from 2011 and 25% from 2016), the majority of the traffic is likely to be generated from the area and associated with residential development growth. A significant proportion of through traffic and heavy vehicles will be attracted to the PANH.

HP Records Manager No. 10/6817

Page | 249







5.3. Future demand

The 2031 ROM network incorporating the Orange Route is projecting between 60,000 vpd at Roe Highway and in the order of 15,000 vpd at the eastern boundary of the MRS. These volumes could be accommodated within the proposed network configuration; 4-lane divided carriageway with grade separation west of Gidgegannup and 4-lane divided rural highway to the east.

The redistribution of traffic from GEH to the Orange Route is likely to significantly reduce demand on the section of GEH to the east of Sawyers Valley, with the model estimating in the order of 1,600 vpd in 2031, from current volume of around 8,000 vpd. While this represents the redistribution of regional traffic from this corridor, the residential growth in the area will result in similar demand on GEH in 2031 from Sawyers Valley to the west as is currently experienced.

6. Road network assessment

The purpose of this network assessment was to provide an up to date review of existing planning for the Orange Route, in terms of current land use planning and road network configuration, and provide a recommended network configuration to guide project definition as input to a review of the current concept.

6.1. Addressing Key Objectives

The objectives of this project and actions to address them are as follows:

 To extend the RAV 7 (36.5 m Double Road Train vehicles) network into the Metro area.

Construction of a high standard route with improved vertical alignment will allow for the extension of the RAV 7 route to connect into Roe Highway and access the metropolitan RAV 7 network;

 Create a more efficient route with fewer conflicts. Improve freight efficiency by removing heavy vehicles from GEH which has numerous at grade intersections and access points.

Creation of Controlled Access Highway and high standard / grade separated route will improve efficiency and travel times. While GEH will still have a freight function, the efficiency of PANH will result in it being the primary east-west freight route. The Safe Systems approach will also be utilised to maximise safety outcomes;

 Provide a connection of the Orange Route to Roe Highway, and beyond to NorthLink and the future upgrade of Reid Highway.

The extension of the RAV 7 route to Roe Highway will allow for high capacity freight transport in and out of the Metro area from the east.

HP Records Manager No. 10/6817



6.2. Consultation

As part of this network assessment, a meeting was held with MRWA Wheatbelt Region and preliminary discussions held with the Shire of Northam.

It is anticipated that modifications to local connectivity may require further consultation.

6.3. Ultimate network

The ultimate PANH Orange Route network configuration has been identified as a divided dual carriageway (4 lanes), with grade separation to the proposed interchange east of Gidgegannup.

Rural highway standard is considered appropriate for this section, east of the Toodyay Road / PANH deviation to Northam. Based on likely demand, it is unlikely that dual carriageway would be required within the current planning timeframe, but should be considered on safety and consistency grounds.

Intersection locations and types have been reviewed in line with current land use and network planning and recommendations to modify these proposals have been based on improved safety and efficiency. Connectivity to the surrounding communities and local networks has also been reviewed and modified with a view to providing reasonable access and minimising potential conflict.

The following sketches provide the recommended connectivity for the ultimate design of the PANH from the MRS boundary to Clackline.

HP Records Manager No. 10/6817



6.3.1. Werribee Road (south) / PANH

While current planning proposes a full movement 'T' intersection in this location, it is considered appropriate to relocate it further west on safety grounds due to potential sightline limitations at the current location. Full movement appears justified since the distance to other connecting roads on PANH is 3.5km to Bailup Road to the west and 1.5km to Chedaring Road to the east.




Werribee Road / PANH 'T' Intersection

HP Records Manager No. 10/6817



6.3.2. Chedaring Road / Doy Rd / PANH

Current planning provides a 'Staggered T' arrangement, with full movement, for Chedaring and Doy Roads. Werribee Road, on the northside, is retained as a service road. This configuration is supported based on connectivity to GEH to the south and limited alternatives for access for rural residential properties in this precinct,



Chedaring Road / Doy Road / PANH Staggered 'T' Intersection






6.3.3. McMullen Road / PANH

Current planning proposes a full movement 'T' intersection at this location with a service road connection on the north side to connect to the existing Werribee Road to the west.

Given the provision of a full movement intersection at Doy Road, 1.6km to the west, and grade separation at Hawke Avenue, 1.2km to the east, a connection at this location is not concidered necessary. Werribee Road extention on the north side to McMullen Road (approximately 500m) will allow for connection to PANH at Doy Road.



McMullen Road / PANH 'T' Intersection

HP Records Manager No. 10/6817

Page | 255

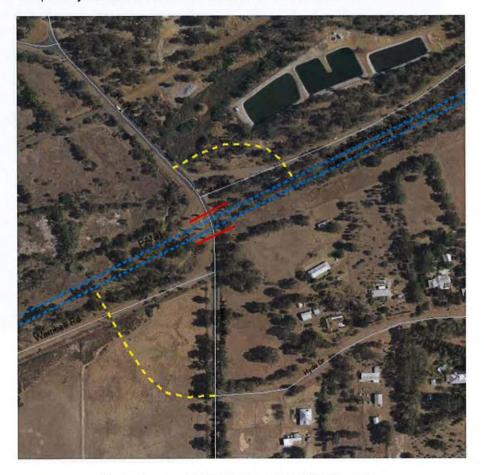


6.3.4. Hawke Avenue / PANH Underpass

Current planning proposes an underpass of PANH at Hawke Avenue, with a link road (extension of Hyde Drive) on the south side connecting into a full movement 'T' intersection to the west. The link road would also connect to Werribee Road to the west.

Given that this location is the primary access to Wundowie and carries over 1,000 vpd, it is considered appropriate on safety grounds to utilise the proposed grade separation and provide a Left In / Left Out configuration on both the north and south sides.

To connect Werribee Road to the extension of Hyde Road will require substantial earthworks. It is recommended that Vineyard Road (to the south) be considered as the primary connection from Hawke Road to Werribee Road.



Hawke Avenue / PANH Underpass and 'T' Intersection

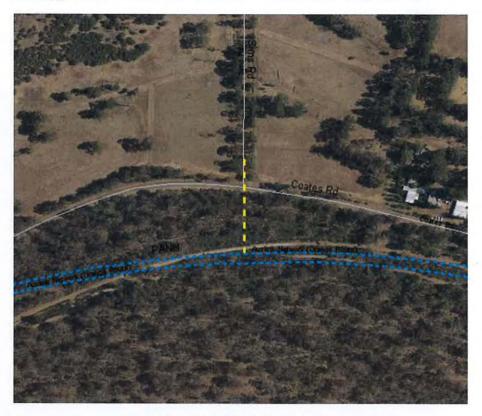
HP Records Manager No. 10/6817





6.3.5. Sims Road / PANH

Current planning proposes the extension of Sims Road to PANH with a full movement 'T' intersection. Coates Road would be retained as a service road on the north side, to service properties to both the east and west. Given the limited demand and availability of Coates Road to access PANH westbound, via Hawke Avenue, it is considered appropriate to limit this connection to a Left In / Left Out configuration on safety grounds.



Simms Road / PANH 'T' Intersection

HP Records Manager No. 10/6817

Page | 257



6.3.6. Great Eastern Highway / PANH 'T' Intersection

The proposed connection to PANH at this location is for a full movement 'T' intersection from a realigned GEH, with a new link road to connect the realignment to GEH to the east.

This connection does not appear justified given grade separated full movement connections are provided east and west of this location. Hawke Road is located 4.5km west, south of the township of Wundowie, and Jordi Road, east of Bakers Hill, is 2.2km to the east. The proposed at-grade full movement T intersection at this location would provide very little travel time benefit, and the existing GEH can easily accommodate this demand without impacting on surrounding landuses. The presence of the intersection on the outside of a large radius curve is also considered undesirable.



GEH / PANH Intersection (West of Bakers Hill)

HP Records Manager No. 10/6817





6.3.7. Carlin, Koojedda and Jordi Roads / PANH (Bakers Hill town-site)

The current planning for this connection to PANH realigns Koojedda Road and Carlin Road to the north of the proposed alignment. Jordi Road is also realigned with an underpass of PANH and 'T' intersection with Carlin/Koojedda Roads. A full movement 'T' intersection is proposed west of the underpass, from the south side of PANH.

Given the demand for this connection will be significant, as it represents the main access to Bakers Hill, it is considered appropriate to provide a Left In / Left Out configuration for both east and westbound movements. This utilises the grade separation and results in a much safer system.

The Kep Track would be severed by PANH on this alignment. Given the historical and functional importance of this facility, it is considered appropriate to maintain a high level of connectivity for the future. At-grade crossing of minor roads are considered appropriate at this location, although grade separation of PANH would be derisable. An additional culvert is considered justified to maintain the current Kep Track alignment.



Carlin Road / Koojedda Road / PANH Interchange

HP Records Manager No. 10/6817





6.3.8. GEH / Chitty Road / PANH 'T' Intersections

Current planning provides a full movement 'T' intersection at Chitty Road/PANH (north side) and GEH connecting with another full movement 'T' intersection 500m to the west. A connection to GEH to the east is also proposed.

While the full movement connection at Chitty Road appears justified, given the distance required to travel to access PANH westbound, the connection from GEH appears unnessessary. GEH can accommodate this demand in both east and west directions with suitable connections proposed and limited increase in travel time.



GEH / Chitty Road / PANH 'T' Intersections

HP Records Manager No. 10/6817

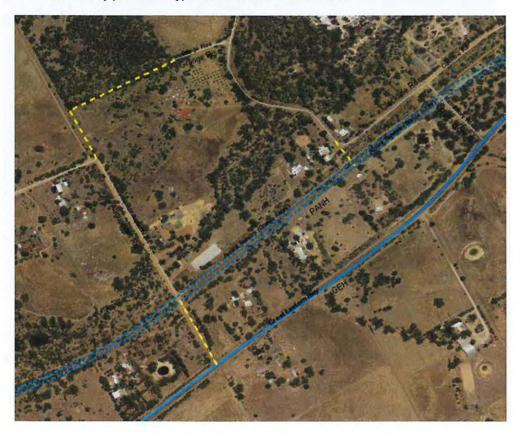




6.3.9. Augustini Road / Refractory Road / PANH 'T' Intersections

Current planning proposes the closure of Augustini Road north of the proposed PANH alignment and connection to Refractory Road via Grange Rise. A consolidated full movement 'T' intersection as the northern access to PANH is proposed 400m east of Augustini Road. A southern access is also proposed from GEH at the existing Augustini Road alignment.

This full movement 'Staggered T' configuration is supported given the limited access for westbound traffic from the north and as the southern access from GEH will effectively provide a bypass of the Clackline townsite.



Augustini Road / Refractory Road / PANH 'T' Intersections

HP Records Manager No. 10/6817



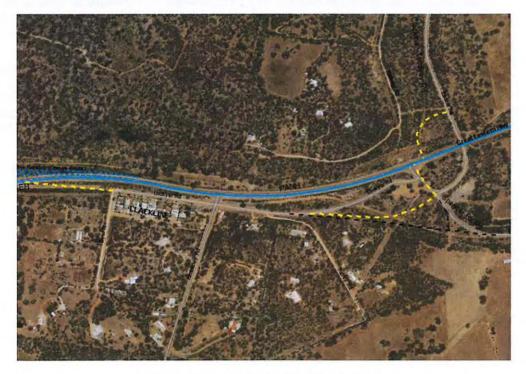


6.3.10. GEH / Spencers Brook Road / PANH Intersection

Current planning reconnects GEH into Lockyer Road, Clackline's main street, and extends on a new alignment into Spencers Brook Road. Spencers Brook Road then becomes the only local access to PANH with a full movement 'T' intersection.

The connection of GEH to Lockyer Road is supported as it would provide direct access to the town for properties to the west. The existing Lockyer Road connection to Spencers Brook Road is not preferred given its proximity to the intersection with GEH. Realignment of this connection to Spencers Brook Road should be further investigated, abeit potentially cost prohibitive if a replacement bridge is required.

Direct access from PANH to Spencer Brook Road would be desirable, as this would be the primary movement. A Left In / Left Out configuration at PANH is also recommended, with an additional access from the north provided utilising the Eadine Road underpass. This could be justified on safety grounds.



GEH / Spencers Brook Road / PANH Intersection

HP Records Manager No. 10/6817





6.4. Great Eastern Highway, Clackline to Northam

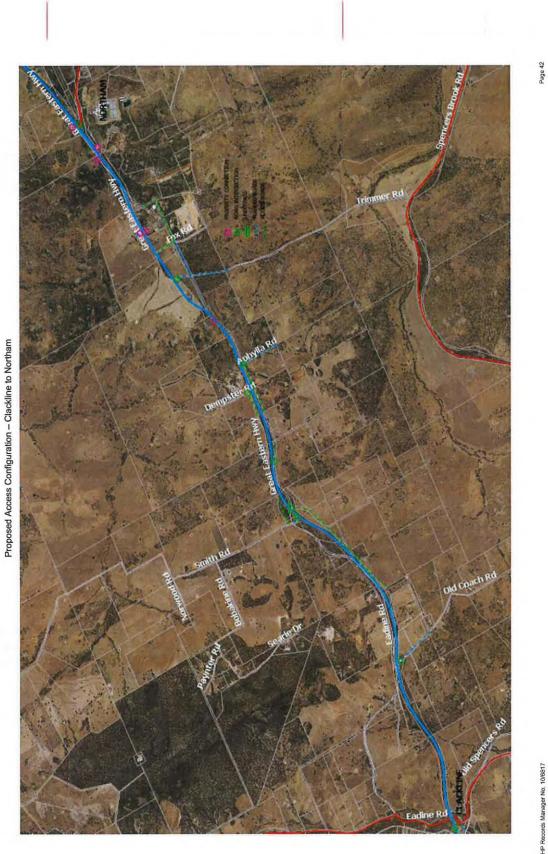
Given the importance of the PANH as a national strategic freight route and the demand created by the township of Northam, as a regional centre, it is considered appropriate for the standard and capacity of this section of GEH to be consistent with the adjoining section of the Orange Route to Clackline. The majority of non-freight traffic on this section have an origin / destination in Northam, and exit / enter GEH at Mitchell Avenue, which would be the logical location to terminate this proposed upgrade.

Planning during the mid-1980's identified an amended alignment for a section of GEH in this area. The 3.3km Burlong Realignment, from Aphylla Road to the east is proposed to improve geometry and safety. Two sub-standard horizontal curves (radii of 500m and 519m) are separated by a short tangent (79m) and a shift in the curves would be required to achieve design standards. In the event that a cross-section with a central concrete barrier is selected, widening of the median would be required for tight horizontal curves. While closely following the existing carriageway, land acquisition to accommodate improvements and additional lanes has occurred.

While these alignment improvements may be warranted, it is considered appropriate to investigate the design outcomes of upgrading the existing alignment to a divided dual carriageway within the existing road reserve before committing to the Burlong Realignment.

Twenty public or private access roads have been identified along this section of Great Eastern Highway. The majority provide access to private properties and can be rationalised to minimise the number of direct accesses onto an upgraded highway. Some rationalisation of local access roads can also be achieved. The following sketch provides a proposed network configuration plan that minimises direct property access and local road access without significantly impacting overall access to GEH.





HP Records Manager No. 10/6817



Details of the existing network configuration and the proposed access are provided below.

6.4.1. Old Coach Rd - SLK79.59 (Left and Right side, travelling Eastbound)

Old Coach Road, left side (L) is a sealed road that connects directly into Eadine Road. Eadine Road parallels GEH on the north side from Clackline to approximately SLK82.53, where it underpasses GEH and continues on the south side to Lot 5297 at approximately SLK83.50. Old Coach Road (R) is unsealed and provides access to rural properties for approx. 2km to the south.



GEH / Old Coach Road - Looking north

At SLK80.24 (L) there is a 130m Truck Parking Bay and between SLK80.30 and SLK80.78 (R) there is a 480m Rest Area.

It is considered appropriate to maintain access from Old Coach Road (to the south) with a full movement T intersection on GEH. Access to Eadine Road to the north could be closed at this location.

6.4.2. Smith Road - SLK 82.30 (Left side)

Eadine Road runs parallel GEH on the north side, intersecting with Smith Road at around SLK82.30. Smith Road does not directly connect to GEH. Eadine Road passes under GEH to the south side at SLK82.50, with a clearance of 4.6m to Berry Hill Bridge. Eadine Road then connects to GEH from the south at SLK83.28.

HP Records Manager No. 10/6817

Page 43





Eadine Road / Smith Road - Looking north



Eadine Road / Smith Road - Looking south towards GEH

It seems appropriate to utilise the existing underpass at this location to create a Left In/Left Out configuration, utilising the existing connection from the south and connecting Smith Road to GEH from the north. Access roads would be required on the north and south sides to provide adequate property access.

6.4.3. Eadine Road - SLK 83.28 (right side)

As discussed in section 6.4.2, utiling the existing underpass and connecting Smith Road would allow for this connection to be limited to left in / left out, improving safety at this location, while not impacting on access to the network and adjacent

HP Records Manager No. 10/6817





properties. An existing property access road would also need to be maintained to the east.



GEH / Eadine Road- Looking west

6.4.4. Dempster Road – SLK84.47 (left side)

Dempster Road connects from the north at this location. It provides access for a small number of rural properties. Full movement at this location will be required given limited alternatives. An access road to the west would rationalise some existing informal property connections. Sightlines appear suitable at this location and demand would be very limited.



GEH / Dempster Road- Looking west

6.4.5. Aphylla Road – SLK84.85 (right side)

Aphylla Road connects from the south and provides access for a small number of rural properties on a low standard unsealed road. Full movement at this location will

HP Records Manager No. 10/6817





be required given limited alternatives for access to these properties. An access road to the west would rationalise some existing informal property connections. Sightlines appear suitable at this location and demand would be very limited.



GEH / Aphylla Road- Looking west

6.4.6. Trimmer Road - SLK86.49 (right side)

Trimmer Road is the only north-south road with a regional function between Clackline and Northam. It is a sealed road connecting from Spencer Brook Road in the south and provides access for a number of large rural properties. Full movement at this location would be justified on this basis. An opportunity also exists to rationalise access to a number of properties further to the east, by connecting through to Fox Road along an existing road easement for 800m.



GEH / Trimmer Road- Looking east

HP Records Manager No. 10/6817





6.4.7. Fox Road – SLK86.97 (right side)

Fox Road is a sealed local road providing access to a small number of rural residential properties, the Northam Speedway and a major Water Corporation tank storage facility. The intersection is positioned just west of a slight crest, resulting in limited sightlines. It would be possible to restrict this to left in / left out or cul-de-sac the road at GEH and rationalise access via Trimmer Road, where full movement would be justified based on its regional connection.

Access to the water storage facility is via an existing road reserve, which could also be used by a number of residential properties with direct GEH frontage.



GEH / Fox Road- Looking east

6.4.8. Properties with direct GEH access

An additional 5 properties may require direct access onto GEH due to the extent of land acquisition required to provide alternate access at a proposed connection. These include:

- o Lot 6175 (north side), 750m east of Aphylla Road;
- Lot 6322 (north) and Lot 6349 (south) 350m east of Fox Road
- Northam Army Camp (north) and Firing Range (south) 480m west of Mitchell Avenue

This could be further rationalised once consultation on the proposed GEH upgrade commenced and individual property access requirements are fully understood.

6.5. Active Transport

As discussed in section 3, there is limited demand for cycling facilities along the proposed Orange Route alignment, other than the climb up Red Hill to Gidgegannup, which is utilised by training cyclists. It is expected that this use would increase if improved (safer)

HP Records Manager No. 10/6817

Page 47



facilities were provided. There are no planning strategies in place for cycling in this area. MRWA Cycling Policy and Guidelines requires the provision of a 'shared path' on one side of an Urban Controlled Access Highway and provision for a future path on both sides. Sealed shoulders are required for rural areas. In the case of the Orange Route, this demarcation would appear appropriate east of Gidgegannup.

This rural section of the proposed Orange Route, east of the Toodyay Road deviation, is likely to have very limited demand for cyclists. Existing rural roads, the Kep Track and the Historic Rail Reserve Path would accommodate most trips. Sealed shoulders should be provided on the proposed Orange Route to accommodate bicycle use, in line with current MRWA policy.

7. Recommendation

7.1. Development horizon description and outline

This assessment has considered the ultimate design of the proposed corridor for a 2031 forecast period.

7.2. Consultation

Extensive public and key stakeholder consultation was undertaken as part of the previous planning studies and there appears to be an expectation that this project will be progressed in time.

As part of this network assessment dialogue was held with Main Roads Regional Office in Northam and with the Shire of Northam. Support, in-principle, for the overall project and recommendations presented in this report would appear to be the likely response from these stakeholders.

7.3. Discussion

The Orange Route is the proposed major freight route between Perth and Northam, and, when completed, will be a part of the Perth-Adelaide National Highway (PANH), replacing Great Eastern Highway (GEH) between Midland and Clackline.

Network Planning & Development Section has been requested to conduct a Network Assessment incorporating a strategic review of previous planning as an input to a review of the current concept.

The objectives of this project are:

- To extend the RAV 7 (36.5 m Double Road Train vehicles) network into the Metro area. Currently these vehicles need to break down at Northam due to the grade on Great Eastern Highway (GEH), Greenmount.
- Create more efficient route with less conflicts. Improve freight efficiency by removing heavy vehicles from GEH which has numerous at grade intersections and access points. These impact travel speed and the increased number of conflict points increases the risk of crashes. The horizontal and vertical geometry of the proposed route will also improve efficiency, in comparison to GEH, with resultant reductions in travel time.

HP Records Manager No. 10/6817





- Provide a connection of the Orange Route to Roe Highway and beyond to NorthLink and the future upgrade of Reid Highway. This will provide a Metro wide RAV 7 network allowing these vehicles access in and out of the metro area which connects to other major RAV 7 networks.
- Improve road safety by removal of heavy vehicles through the residential areas
 of Mundaring, Sawyers Valley and Bakers Hill town sites. The Orange Route
 will have significantly improved geometry and will be designed in accordance
 with Safe System principles. This will offer significant safety improvements over
 the existing GEH. GEH has over twice the average of serious crashes, for a
 number of different crash types, compared to other parts of the national highway
 network in WA.
- Deliver a high standard entry to the greater Perth area at the western end of the National Highway, connecting both sides of Australia.

The following assumptions have also been adopted to guide the assessment:

- Scope The adopted alignment from previous planning studies was adopted as no fatal flaws were identified. Intersection type and location may be adjusted to accommodate current planning and demands.
- Function The route will provide a Safe and Efficient RAV 7 Freight Route.
- Form Dual divided carriageway Roe Highway to east of Gidgegannup (Toodyay Road intersection) as Control of Access (freeway standard) and then as a rural highway east of Toodyay Road.
- Connectivity Grade separation Roe Highway to east of Gidgegannup (Toodyay Road intersection), then at grade intersections, with priority control and control of access. Take advantage of grade separation where possible to limit right turns across priority through movements.
- Land use assumptions 2031 Metropolitan Land Use Forecast (MLUFs) projections with consideration of 3.5 Million Planning Framework (2051). Input from Local Government Authorities will also be considered.
- Constraints / Environmental Impacts Environmental Desktop Study has been completed. No significant constraints with regards to infrastructure, social, environmental or engineering identified at this stage.

7.4. Recommendation

Based on the findings of this assessment, the following major amendments to the current planning for the PANH (Orange Route) – Stage 2 Wundowie to Northam are recommended:

General:

- 4 lane rural highway standard east of Toodyay Road, with limited full movement at grade intersections;
- Upgrade of Great Eastern Highway west of Clackline to dual carriageway standard to Northam;

HP Records Manager No. 10/6817

Page 49



Intersections:

- Werribee Road / PANH Connectivity (full movement) as proposed in current planning. Location to be moved further west to improve sightlines;
- Chedaring / Doy / PANH Connectivity (full movement staggered T) as proposed in current planning;
- McMullen Road / PANH Remove the proposed connection to PANH and provide access to Doy Road intersection via service road on north side, connection into existing Werribee Road;
- Hawke Avenue / PANH– Underpass supported at this location. Connection on south side, from Hyde Drive to be restricted to Left In/ Left Out. Additional Left In/Left Out link on north side to be provided with connection to Coates Road to the east;
- Sims Road / PANH Connectivity (full movement) as proposed in current planning;
- GEH / PANH Proposed connection not considered necessary given proximity to intersections in the east and west;
- Carlin Road / Koojedda Road / Jordi Road / PANH General configuration and location supported. Recommend southern connection be Left In / Left Out and new Left In / Left Out connection from north off realigned Carlin Road be provided;
- GEH / Chitty Road / PANH– Full movement connection from Chitty Road on north side supported. Connection to GEH on south side not considered necessary given alternate options to access PANH to the east and west;
- Augustini Road / Refractory Road / PANH Adopt the current planning for at grade, full movement 'Staggered T' intersections;
- GEH / Spencers Brook Road / PANH (GEH) Support the connection from GEH into Lockyer Road. Investigate realigning Lockyer Road connection to Spencers Brook Road. Limit Spencers Brook Road connection to PANH to Left In / Left Out and provide new Left In / Left Out connection on north side from Clackline-Toodyay Road;
- Eadine Road access to GEH at Old Coach Road could be removed and full movement allowed to service Old Coach Road;
- Left in / Left out configuration be considered for Smith Road and Eadine Road access at Berry Hill Bridge to utilise the grade separation and improve safety;
- Full movement be considered at Dempster Road, Aphylla Road and Trimmer Road with access roads provided to rationalise direct connection to GEH;
- Close or limit movement (left in / left out) at Fox Road, providing connection to Trimmer Road to service surrounding properties;
- Individual property access be further investigated once consultation commences and access requirements / options fully understood.

Active Transport:

There is limited demand for pedestrian and cycling facilities along the route, and
 HP Records Manager No. 10/6817
 Page 50



while a sealed shoulder would be provided, it is not anticipated that it would be regularly used. Utilisation of the local road and trail network is expected to be the preferred route for cyclists in this area.

7.5. Outstanding Issues

- While it is anticipated that significant land acquisition will be necessary to deliver the proposed alignment and local connections no detailed investigation of this requirement was undertaken as part of this assessment;
- Connectivity to existing properties was considered as part of the development of the intersection concepts and access roads identified where appropriate. Consultation with landowners was not undertaken to confirm the suitability of these connections;
- This assessment has been focussed on the ultimate design of the corridor and no consideration to the possible medium term staging of the network has been documented. While it is anticipated that interim designs could be applied at some locations, it is considered essential that the ultimate design of the corridor is planned for to maintain the key objectives of the project into the future;
- Further investigation of design modifications is required by either Route Planning or Network Definition teams.

8. Appendices

- 8.1. Appendix 1 Draft Environmental and Heritage Desktop Assessment
- 8.2. Appendix 2 Constraints Maps



Appendix 1 – Draft Environmental and Heritage Desktop Assessment

HP Records Manager No. 10/6817

Page | 274



Orange Route Environmental and Heritage Desktop Assessment

Introduction

Main Roads is investigating the feasibility of the project 'Orange Route', which proposes to realign Great Eastern Highway (GEH) from Roe Highway to Clackline. The route follows the current realignment of Toodyay Road with two minor modifications: the Red Hill deviation; and Gidgegannup bypass. The eastern end of the route from Wundowie to Clackline, connecting the Orange Route to GEH is outside of the MRS boundary.

Environmental factors (aspects) can be impacted through the implementation of a road project in the short to long term. Consideration of environmental issues during the development of the project provides an opportunity to potentially avoid and minimise significant impacts, whilst ensuring the project is delivered in a timely manner. Environmental aspects should be considered in the development of projects as well as Link Plans, Corridor Strategies, Route Strategies, Investment Planning, Business Cases, Regional Road Network Plans and Ten Year Business Plans.

The presence of environmental and heritage constraints along Orange Route will determine the timeframe and the difficulty to obtain the relevant environmental and heritage approvals. Environmental and heritage impacts may be able to be avoided and minimised during the project design phase; however approvals and offsets will be required where significant residual impacts remain.

Methodology

Environmental aspects protected through State and Commonwealth environmental legislation were reviewed through database and GIS searches to identify factors that had the potential to constrain road works along the Orange Route. The study area for the environmental constraints in the Metro region is confined to a local area of a 5 kilometre (km) radius and a local area of a 10 km radius for the Wheatbelt region. The study area for the heritage constraints is confined to a local area of a 200 metre radius. Mapping was undertaken to visually represent the location of environmental and heritage constraints based on the desktop assessments.

The assessment includes an indicative timeframe to obtain the relevant environmental and heritage approvals for the route. The approval timeframes are indicative only and will depend on the extent of project works, and the environmental aspect impacted.

Environmental Constraints on Orange Route

The environmental constraints are listed below and shown in Figures 1 - 2:

- 9 <u>contaminated sites</u> occur within the project area, which are associated with the Wundowie Foundry Site, Red Hill landfill facility and a fuel station on Toodyay Road and all classified as 'Contaminated - remediation required'
- 2 <u>Environmentally Sensitive Areas</u> (ESAs) intersect the project area adjacent to GEH at 67 SLK and 76 SLK
- 6 natural drainage lines intersect the project area:
 - Wooroloo Brook (north of GEH and adjacent to Rahnie Road)

MAIN ROADS Western Australia Orange Route Assessment

Page 1 of 17





- Jane Brook (western end; Toodyay Road 1.4 SLK)
- Susannah Brook (north of Toodyay Road 11.6 SLK)
- Cookes Brook (east of Toodyay Road)
- o Gidgedannup Brook (Toodyay Road 16.4 SLK)
- o Clackline Brook (eastern end; GEH 77.2 SLK)
- One unnamed Palusplain (Multiple Use <u>Wetland</u>) intersects the western end of the project
- Western end of the project area (metro region) is located in the Perth and Swan <u>Groundwater Areas</u>
- Majority of the project is located in the <u>Swan River System Irrigation Area</u> with the most eastern section located in the Mundaring Weir Surface Water Area
- 2 reserves/conservation areas occur within the project area & one adjacent:
 - John Forest National Park (Class A) in the project area adjacent to Toodyay Road 4 SLK to 9.4 SLK
 - Clackline Nature Reserve (Class C) in the project area adjacent to GEH 76.9 SLK to 75.8 SLK
 - Woondowing Nature Reserve (Class C) is located directly adjacent to the project area and Coates Rd
- Records of 32 conservation significant fauna occur within the study area
- Records of 9 threatened flora occur within the study area with a number of Priority flora:
 - o Records of 5 known priority flora species occur within the project area
 - o Records of 40 known priority flora species occur within the study area
- Records of one <u>Threatened Ecological Community</u> (TEC) and one Priority Ecological Community (TEC) occur in the project area:
 - Shrublands and woodlands of the eastern side of the Swan Coastal Plain (Critically Endangered) located at to Toodyay Road 2 SLK
 - Central Northern Darling Scarp Granite Shrubland Community (Priority 4) located at to Toodyay Road 5.5 SLK
 - 1 record of a TEC buffer and 2 PEC buffers intersect the western end of the project
- Works are close to <u>sensitive receptors</u> such as residential areas in Janebrook and Gidgegannup

Although the majority of Orange Route follows an existing alignment, approximately one quarter of the route deviates from the Toodyay Road. The deviated area is predominantly private property and as such, there is less information available for this area.

Appendix 1 contains detailed information of the above listed summary.

MAIN ROADS Western Australia Orange Route Assessment Page 2 of 17





Heritage Constraints on Orange Route

There are 9 known registered sites of Aboriginal heritage significance and 5 Other Heritage Places occurring within the project area. These sites are mainly located in the Metro Region of Orange Route, which is shown in the heritage constraints map in Figure 3.

There are 4 sites of heritage significance occurring within the project area, which are:

- Clackline Bridge, Clackline (Place No. 10910)
- Hoopers Winery & Surroundings (Place No. 10917)
- Toodyay Convict Station Ruins (Place No. 03548)
- John Forrest National Park (Place No. 08561)

Appendix 2 contains detailed information on the registered heritage sites located within the study and project areas.

Environment Requirements

Based on the desktop assessment of the proposed project alignment, the following environmental assessments and consultation with key stakeholders will be required:

- Air quality
- Black Cockatoo Habitat Assessment
- Fauna
- Flora
- Vegetation
- Noise
- Consultation with Department of Parks and Wildlife (DPaW) Species and Communities Branch regarding the federally listed TECs and other communities identified as occurring within the project and study area.
- Consultation with DPaW and the Conservation Commission regarding impacts to John Forest National Park, Clackline and Woondowing Nature Reserves.
- Dieback assessment of project areas adjoining conservation and reserve areas and areas of vegetation.
- Consultation with DPaW (Wetlands Branch) regarding potential impacts to the wetland intersecting the project.
- Consultation with Department of Water (DoW) regarding potential impacts to the drainage features intersecting the project will be required. Careful design of drainage channels and culverts will be necessary to maintain water flows in the drainage lines intersecting the project area and their tributaries. Particular care will be needed in the design of intercepting systems with road drainage to minimise any pollution of Susannah Brook, which provides important vegetation habitats (Travers Morgan, 1988).
- Consultation with Department of Environment Regulation regarding potential impacts to contaminated sites. Site investigations are likely to be required. Current soil and groundwater investigations are not sufficient to adequately characterise or delineate the nature and extent of the soil, sediment or groundwater contamination within the proposed alignment; or to provide an adequate assessment of the associated human health or environmental risk. Therefore, additional investigations and assessment are required before a comment can be made on the suitability of the proposed alignment.

MAIN ROADS Western Australia Orange Route Assessment

Page 3 of 17



 Offsets are likely to be required for clearing of Black Cockatoo habitat; and for vegetation units with low representation in the local and/or regional area. It is unlikely that offsets would be required for impacting conservation areas as the proposed alignment appears to avoid significant impacts or the alienation of good quality vegetation from core reserve areas.

Heritage Requirements

Aboriginal Heritage Advice from Todd Craig, Principal Heritage Officer (PHO):

The Study Area contains multiple registered Aboriginal sites and lodged other heritage places. If the ultimate Orange Route design impacts these sites, consent under s18 of the *Aboriginal Heritage Act 1972* (AHA) will be required. Application for consent under Section 18 (s18) of the Act will require additional heritage surveys to support the application. However, it is likely that the entire project area will not require surveys or other heritage investigations. Surveys may only be required in areas where sufficient surveys have not previously been conducted or where further consultation is required to gather information on specific sites that will be impacted.

Wheatbelt Region is currently planning a comprehensive heritage survey of Toodyay Road, which overlaps significantly with the Orange Route study area. In these overlapping areas, additional surveys should not be necessary. Further, the Wheatbelt Toodyay Road work is planned to include applications under s18 of the AHA. It is likely that these consents could also be used for the Orange Route project. A more detailed review of the project area should be undertaken in the future to identify those areas where further heritage surveys are required.

The study area falls within the claims of the Whadjuk and Ballardong people. Both of these groups are parties to the South West Settlement. The processes for consultation and engagement of Traditional Owners and the conduct of heritage surveys detailed in the *Aboriginal Heritage Processes under the Noongar Standard Heritage Agreement* guideline (2015) should be followed.

There are several sites within the study area which have restricted locations (Department of Aboriginal Affairs (DAA) 3492 (Green Bullfrog Dreaming), DAA 3721 (Red Hill), DAA 3759 (Jane Brook)). Restricted location sites have deliberately fuzzed boundaries to protect the precise locations of important or sensitive places. As a preliminary step, the DAA should be consulted to determine whether these sites are located within the study area, or whether it is only their fuzzed boundary that is located within the study area.

It is important to note that restricted location sites are highly important and it can be a difficult process to gain s18 consent for these places. If the DAA indicates that the project will impact these sites, the project design should be carefully considered and adjusted to avoid these places if at all practical.

Non-Indigenous Heritage Advice

Consultation with the Stage Heritage Office will be required to determine the potential impacts project activities will have on non-indigenous sites.

MAIN ROADS Western Australia Orange Route Assessment Page 4 of 17





Approvals for Orange Route

Orange Route will require referral to the Department of Environment (DotE) under the *Environment Protection and Biodiversity Conservation Act 1999* (EPBC) Act based on the presence of breeding trees and suitable foraging habitat for Black Cockatoos in the project area, particularly where the route deviates from the existing alignment as a number of eucalypt trees are likely to be cleared. TECs and priority flora may also be impacted by the project, however referral based on threatened flora seems unlikely. However this advice may change following detailed flora and vegetation surveys.

Given that some sections of the Route deviates from the existing road alignment and occurs outside of the MRS boundary, it is likely there will be significant public interest to warrant referral to the EPA under the *Environmental Protection Act 1986* (EP Act). The EPA may deem that the project be assessed under Part V of the EP Act, which can be managed under Clearing Permit provisions. Alternatively the EPA may assess the project under Part IV of the EP Act, with the project being formally assessed.

If any DPaW managed reserves or conservation areas are to be impacted by the project, Orange Route will need to be referred to the Conservation Commission, an independent authority that oversees the administration of Western Australia's national parks, conservation parks, nature reserves, State forests and timber reserves.

Abstraction of groundwater (if required) would be subject to approval of a Licence to Take Groundwater from the DoW.

In regard to heritage approvals, consultation with DAA and the South West Aboriginal Land & Sea Council (SWALSC) will be necessary and a s18 is required if the ultimate Orange Route design impacts registered Aboriginal sites.

The approval pathway for the portion of the route within the MRS boundary may change following completion of the Strategic Assessment of the Perth Peel Region (SAPPR) under the EPBC Act and Section 16e of the EP Act. The SAPPR process is likely to be completed in 2016 and this advice should be reviewed at that time. SAPPR is likely to include an environmental assessment and approval process for infrastructure projects (including roads).

Timeframe for Orange Route

The timeframe to obtain approvals will be dependent on the outcome of the site assessments and on-ground investigations and the approval pathway. In addition, the flora and vegetation survey will need to be undertaken in spring to meet the EPA requirements.

If referral to the Commonwealth is required (highly likely), it may take around 12 to 15 months to obtain approval. Under the State-Commonwealth Assessment Bilateral, assessment of projects requiring approval by the Commonwealth would be assessed by either the EPA (ARI or PER level of assessment) or DER (Clearing permit).

As outlined above, given the environmental sensitivities of the area and the large scale of the project, the Orange Route is likely to require referral to the EPA. Following the receipt of a valid referral, the EPA has 20 days to determine if the proposal requires assessment. This can take longer if the EPA request additional information on the proposal. The EPA may

MAIN ROADS Western Australia Orange Route Assessment Page 5 of 17





assess the project at an Assessment on Referral Information (ARI) level of assessment, which is likely to take 12 months or at the level of a Public Environmental Review (PER), which would take approximately 12-18 months. If the EPA decides not to assess the project, a clearing permit will be required, which would take up to 6 months (CPS 818) or up to 12 months (project specific clearing permit). Given the project is located within the MRS and the Wheatbelt region, a project specific clearing permit that also addresses Commonwealth matters of national environmental significance would be recommended.

The project area falls within the South West Settlement area, which provides Main Roads with greater certainty for planning Aboriginal heritage surveys. Once Main Roads decides to undertake heritage surveys and begin discussions with SWALSC, the surveys should be complete (including final reports) within 22 weeks under normal circumstances (this is about 4 ½ months). Following receipt of the final report, Main Roads can submit a s18, which generally takes 4-6 months from submission for it to be considered and granted.

However, there are a few specific issues that may cause the Aboriginal Cultural Material Committee (ACMC) and Minister to take longer than normal to consider any s18 application for the Orange Route. Firstly, the proposed work area includes several restricted location sites. As these places are inherently important, the ACMC and Minister will likely take more time to consider an application to disturb these places. Secondly, several of the known sites in the area are watercourses with mythological significance. In recent times, s18 applications for mythological river sites have been either delayed or the Minister is taking longer than usual to consider these applications. As such, it may take longer to gain s18 consent for river sites. It is therefore anticipated that it would take up to a year for a s18 application to be granted for the Orange Route.

If the proposed works are within an area where no Aboriginal sites have been identified, there is no need to apply for consent under s18. There may be opportunities to avoid Aboriginal sites at the design stage as the project is further defined.

Conclusion

Significant environmental and heritage constraints occur along the majority of Orange Route. The project will require approval under. State and Commonwealth legislation. The environmental and heritage assessment and approval process is likely to take 3 to 5 years, which involves initial discussions with stakeholders, community consultation, undertaking assessments and surveys, obtaining approvals and acquiring land.

Author

This information was compiled by Sarah Belladonna, Grad. Env Officer, 11 November 2015, with input from Vanessa Clark (SEO) and Todd Craig (PHO). The report was reviewed by Martine Scheltema (ME/Acting).

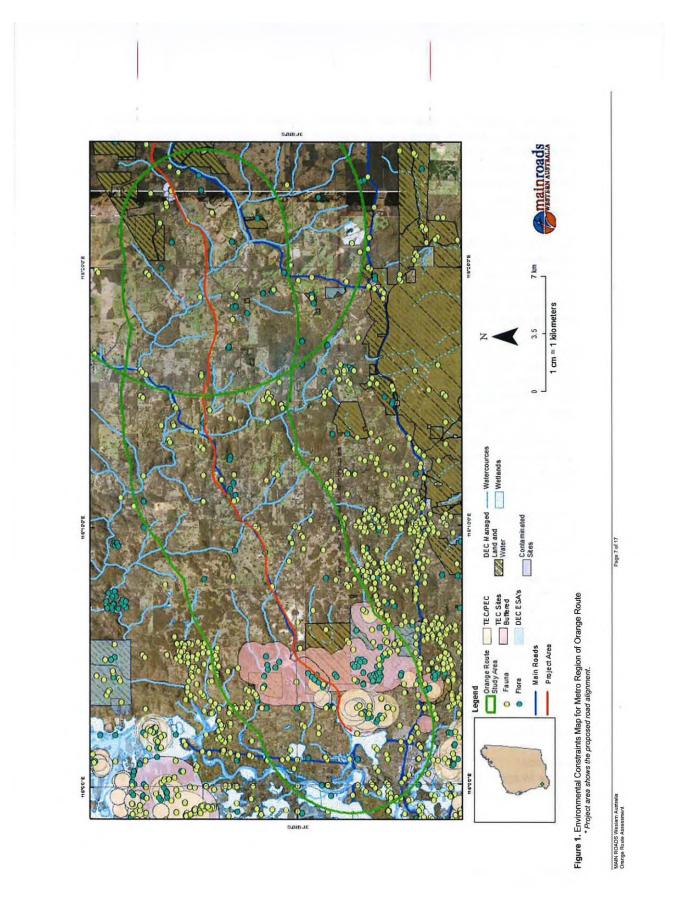
Reference

Travers Morgan (1988), Eastern Corridor Major Roads Study – Final Report incorporating Public Environmental Report, Western Australia.

MAIN ROADS Western Australia Orange Route Assessment Page 6 of 17



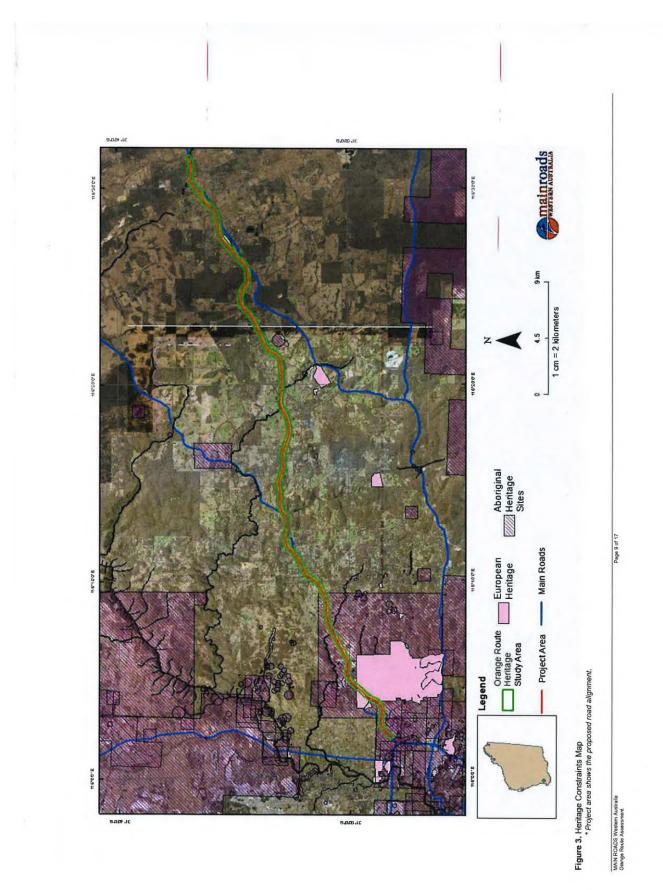














Appendix 1 Environmental Constraints

| Aspect | Evaluation of Project Area |
|------------------------------------|------------------------------------------------------------------------------------------------------------------------------------------------------------------------------------------------------------------------------------------------------------------------------------------------|
| Contamination | A search of ArcGIS shapefiles indicates there are 218 identified contaminated sites within the study area. Of these, there are 4 sites occur in the project or area which are associated with the Wundowie Foundry Site: Lot 28416 on Plan 213728 Wundowie (Contaminated - |
| | remediation required) |
| | Lot 5 On Diagram 72039 Wundowie (Contaminated - remediation required) |
| | Lot 28418 On Plan 213728 Wundowie (Contaminated - remediation required) |
| | Lot 17 On Plan 18042 Wundowie (Contaminated - remediation required) |
| | There are also 4 sites are adjacent or are in close proximity to the project area, which are associated with the Wundowie Foundry Site: |
| | Lot 9004 On Plan 76394, Wundowie (Contaminated - remediation required) |
| | Lot 2 On Plan 14119, Wundowie (Contaminated - remediation required) |
| | Lot 4 On Plan 14119, Wundowie (Remediated for restricted use) |
| | Lot 15 On Plan 18042, Wundowie (Contaminated - remediation required) |
| | A search of DER's Contaminated Sites database also found that the following sites occur within the project area: • Lot 11 On Diagram 69105, Red Hill landfill facility (Contaminated - remediation required) |
| | Lot 2 On Diagram 68630, Red Hill landfill facility (Contaminated - remediation required) |
| | Lot 1 On Diagram 15239, Red Hill landfill facility (Contaminated |
| | remediation required) Lot 12 On Plan 26468, Red Hill landfill facility (Contaminated - remediation required) |
| | Lot 1 On Diagram 41271 Toodyay Road, Strattor (Contaminated - remediation required) |
| Environmentally Sensitive Areas | (See DER's Summary Record for each site attached for further details) There are 34 ESA occurring within the study area. Of these, 2 ESAs intersect the project area and 2 ESAs are within 500m of the project area. |
| Groundwater | The western end of the project area (metro region) is located the Perth and Swan Groundwater Areas. |
| Noise/ Vibration | Works close to sensitive receptors will require consultation with nearby residents particularly in areas where the project deviates from the alignment of the existing road: |
| | Jane Brook |
| | Gidgegannup |
| | Areas outside of the MRS boundary |

MAIN ROADS Western Australia Orange Route Assessment Page 10 of 17



| | Evaluation of Project Area The majority of the project is located within the Swan River System Irrigation |
|-------------------------------------|----------------------------------------------------------------------------------------------------------------------------------------------------------------------------------------------------------------------------------------------------------------------------------------------------------------------------------------------------------------------------------------------------------------------------------------------------------------------------------------|
| Surface Water/Rivers | area with the most eastern section located in the Mundaring Weir Surface Water Area. |
| | Within the study area there are numerous surface water features including the Swan River, which is 2.4km west of the project area. The project area intersects the following drainage lines: |
| | Wooroloo Brook (north of GEH and adjacent to Rahnie Road) |
| | Jane Brook (western end; Toodyay Road 1.4 SLK) |
| | Susannah Brook (north of Toodyay Road 11.6 SLK) |
| | Cookes Brook (east of Toodyay Road) |
| | Gidgedannup Brook (Toodyay Road 16.4 SLK) |
| | Clackline Brook (eastern end; GEH77.2 SLK) |
| Reserves / Conservation areas | River Palusplain, which is located ~2.7km west of the project area. The project area intersects one unnamed Palusplain (Multiple Use Wetland) at the western end of the project area. A search of ArcGIS shapefiles indicates 24 reserves or conservation areas area located within the study area. The project area intersects the following: John Forest National Park (Class A) adjacent to Toodyay Roac 4 SLK to 9.4 SLK |
| | Clackline Nature Reserve (Class C) adjacent to GEH 76.9 SLK to 75.8 SLK |
| | There are directly adjacent to the project area and depending on the works, may potentially be impacted. These areas include: • Woondowing Nature Reserve (Class C) |
| | The following reserves are in close proximity to the project area: |
| | Talbot Road Nature Reserve (Class C) located 800m south |
| | Kwolyinine Nature Reserve (Class A) located 1km south |
| | Unnamed Nature Reserve (Class A) located 1.3km northwest |
| | Needham Nature Reserve (Class C) located 2km south |
| | Keaginine Nature Reserve (Class C) located 2.6km south |
| | Reaginine Nature Reserve (Class C) located 2.0km south |

MAIN ROADS Western Australia Orange Route Assessment

Page | 285

Page 11 of 17



| Aspect | Evaluation of Project Area |
|--------|-----------------------------------------------------------------------------------------------------------------------------------------------------------|
| Fauna | ArcGIS shapefiles identified records of 32 conservation significant fauna |
| | occurring within the study area, including: |
| | Australian Lesser Noddy - Threatened |
| | (recorded 1.8km from the project area) |
| | Woylie, Brush-tailed Bettong - Threatened |
| | (nearest record is 90m from the project area) |
| | Forest Red-tailed Black-Cockatoo - Threatened |
| | (nearest record is 375m from the project area) |
| | Baudin's Cockatoo (long-billed black-cockatoo) |
| | (nearest record is 60m from the project area) |
| | Carnaby's Black Cockatoo - Threatened |
| | (nearest record is 565m from the project area) |
| | Chuditch, Western Quoll - Threatened |
| | (nearest record is 90m from the project area) |
| | Shield-backed Trapdoor Spider – Threatened |
| | (recorded 200m from the project area) |
| | Malleefowl - Threatened |
| | (nearest record is 3.1km from the project area) |
| | Bilby - Threatened |
| | (recorded 360m from the project area) |
| | Numbat - Threatened |
| | (nearest record is 3.8km from the project area) |
| | Black-flanked Rock-wallaby, Black-footed Rock-wallaby |
| | Threatened |
| | (nearest record is 3.5km from the project area) |
| | Brush-tailed Phascogale, Wambenger (SW subsp) - Threatened |
| | (nearest record is 1.1km from the project area) |
| | Southern Brush-tailed Phascogale - Threatened |
| | (nearest record is 1.1km from the project area) |
| | Western Swamp Turtle, tortoise - Threatened |
| | (recorded 3.9km from the project area) |
| | Western Ringtail Possum - Threatened |
| | (nearest record is 4km from the project area) |
| | Quokka – Threatened |
| | (nearest record is 3.9km from the project area) |
| | Bush Stone-curlew - Priority 4 |
| | (nearest record is 870m from the project area) |
| | Western Shrike-tit, Crested Shrike-tit |
| | (recorded 1.8km from the project area) |
| | Western False Pipistrelle - Priority 4 |
| | (recorded 5.1km from the project area) |
| | Water-rat |
| | (nearest record is 370m from the project area) |
| | Western Brush Wallaby - Priority 4 |
| | (nearest record is 1km from the project area) |
| | Graceful Sunmoth - Priority 4 |
| | |
| | • |
| | Gracerdi Summur - Phoney 4 (nearest record is 3.6km from the project area) Quenda, Southern Brown Bandicoot - Priority 5 |

MAIN ROADS Western Australia Orange Route Assessment

Page | 286

Page 12 of 17



| Aspect | Evaluation of Project Area |
|--------|---------------------------------------------------------------------------------------------------------------|
| | Tammar Wallaby (WA subsp) - Priority 5 |
| | (nearest record is 3.7km from the project area) |
| | Common Sandpiper - Protected Under International Agreement |
| | (recorded 4.5km from the project area) |
| | Fork-tailed Swift |
| | (nearest record is 890m from the project area) |
| | Cattle Egret |
| | (recorded 4.9km from the project area) |
| | Eastern Great Egret - Protected Under International Agreement |
| | (nearest record is 1.9km from the project area) |
| | Rainbow Bee-Eater - Protected Under International Agreement |
| | (nearest record is 395m from the project area) |
| | Glossy Ibis - Protected Under International Agreement |
| | (recorded 3.5km from the project area) |
| | Peregrine Falcon - Specially Protected |
| | (nearest record is 1.2km from the project area) |
| | Carpet Python - Specially Protected |
| lora | (nearest record is 200m from the project area) There are records of 9 DRF occurring within the study area: |
| Iora | Acacia aphylla |
| | (nearest record is 330m from the project area) |
| | Anthocercis gracilis |
| | (nearest record is 1.5km from the project area) |
| | Calytrix breviseta subsp. breviseta |
| | (nearest record is 4.3km from the project area) |
| | Diplolaena andrewsii |
| | (nearest record is 1.4km from the project area) |
| | Grevillea flexuosa |
| | (nearest record is 4.5km from the project area) |
| | Lechenaultia laricina |
| | (recorded 8km from the project area) |
| | Thelymitra dedmaniarum |
| | (nearest record is 190m from the project area) |
| | Thomasia glabripetala |
| | (recorded 3.7km from the project area) |
| | Trithuria occidentalis |
| | (nearest record is 3.9km from the project area) |
| | There are records of 5 known priority flora species occurring within the project area: |
| | Stylidium asteroideum (Priority 3) |
| | Anigozanthos humilis subsp. chrysanthus (Priority 4) |
| | Chordifex chaunocoleus (Priority 4) |
| | |
| | Darwinia pimelioides (Priority 4) |
| | Eucalyptus loxophleba x wandoo (Priority 4) |
| | There are records of 40 known priority flora species occurring within the study area: |
| | |

MAIN ROADS Western Australia Orange Route Assessment

Page | 287

Page 13 of 17



| Aspect | Evaluation of Project Area |
|--------|--------------------------------------------------------------------------|
| | (recorded 200m from the project area) |
| | Senecio gilbertii (Priority 1) |
| | (nearest record is 1km from the project area) |
| | Amperea micrantha (Priority 2) |
| | (nearest record is 4.1km from the project area) |
| | Eremophila brevifolia (Priority 2) |
| | (recorded 1.2km from the project area) |
| | Grevillea candolleana (Priority 2) |
| | (nearest record is 200m from the project area) |
| | Juncus meianthus (Priority 2) |
| | (nearest record is 780m from the project area) |
| | Lasiopetalum sp.Northam (F.Hort 1196) (Priority 2) |
| | (nearest record is 1.4km from the project area) |
| | Verticordia citrella (Priority 2) |
| | (nearest record is 600m from the project area) |
| | Acacia campylophylla (Priority 3) |
| | (nearest record is 4.6km from the project area) |
| | Acacia oncinophylla subsp. oncinophylla (Priority 3) |
| | (nearest record is 630m from the project area) |
| | Acacia ridlevana (Priority 3) |
| | (nearest record is 3.3km from the project area) |
| | Adenanthos cygnorum subsp. chamaephyton (Priority 3) |
| | (nearest record is 3.2km from the project area) |
| | Asteridea gracilis (Priority 3) |
| | (recorded 5.7km from the project area) |
| | Cyathochaeta teretifolia (Priority 3) |
| | (nearest record is 640m from the project area) |
| | Halgania corymbosa (Priority 3) |
| | (nearest record is 200m from the project area) |
| | Isopogon drummondii (Priority 3) |
| | (nearest record is 1.4km from the project area) |
| | Meionectes tenuifolia (Priority 3) |
| | (nearest record is 1.1km from the project area) |
| | Pithocarpa corymbulosa (Priority 3) |
| | (nearest record is 220m from the project area) |
| | Stylidium exappendiculatum (Priority 3) |
| | (recorded 10km from the project area) |
| | Stylidium longitubum (Priority 3) |
| | (recorded 4km from the project area) |
| | Stylidium periscelianthum (Priority 3) |
| | (recorded 8.5km from the project area) |
| | Tetratheca pilifera (Priority 3) |
| | (nearest record is 45m from the project area) |
| | Thomasia glutinosa var. glutinosa (Priority 3) |
| | |
| | (nearest record is 4km from the project area) |
| | Thysanotus anceps (Priority 3) |
| | (nearest record is 1.3km from the project area) |
| | Verticordia serrata var. linearis (Priority 3) |

MAIN ROADS Western Australia Orange Route Assessment

Page | 288

Page 14 of 17



| Aspect | Evaluation of Project Area |
|---------------------------|-------------------------------------------------------------------------------------------------------------------------------------------------------------------------------------------------------------------------------------------------------------------------------------------------------------------------------------------------------------------------------------------------------------------------------------------------------------------------------------------------------------------------------------------------------------------------------------------------------------------------------------------------------------------------------------------------------------------------------------------------------------------------------------------------------------------------------------------------------------------------------------------------------------------------------------------------------------------------------------------------------------------------------------------------------------------------------------------------------------------------------------------------------------------------------------------------------------------------------------------------------------------------------------------------------------------------------------------------------------------------------------------------------------------------------------------------------------------------------------------------------------|
| Aspect | Evaluation of Project Area • Asterolasia grandiflora (Priority 4) (nearest record is 300m from the project area) • Banksia arborea (Priority 4) (recorded 1.3km from the project area) • Caladenia integra (Priority 4) (nearest record is 2.1km from the project area) • Cyanicula ixioides subsp. ixioides (Priority 4) (nearest record is 1.6km from the project area) • Daviesia oxylobium (Priority 4) (recorded 1.4km from the project area) • Daviesia oxylobium (Priority 4) (recorded 1.4km from the project area) • Eremaea blackwelliana (Priority 4) (nearest record is 3.1km from the project area) • Grevillea pimeleoides (Priority 4) (nearest record is 3.1km from the project area) • Hibbertia montana (Priority 4) (nearest record is 800m from the project area) • Persoonia sulcata (Priority 4) (recorded 4.7km from the project area) • Senecio leucoglossus (Priority 4) (recorded 4.7km from the project area) • Sowerbaea multicaulis (Priority 4) (recorded 6km from the project area) • Sowerbaea multicaulis (Priority 4) (recorded 200m from the project area) • Stylidium striatum (Priority 4) (recorded 200m from the project area) • Thysanotus glaucus (Priority 4) (recorded 1.2km from the project area) • Thysanotus sisantherus (Priority 4) (recorded 1.2km from the project area) |
| Ecological Communities | (recorded 1.2km from the project area) Verticordia lindleyi subsp. lindleyi (Priority 4) (recorded 640m from the project area) There are records of one TEC and one PEC occurring in the project area, which are: Shrublands and woodlands of the eastern side of the Swan Coastal Plain (Critically Endangered) Central Northern Darling Scarp Granite Shrubland Community (Priority 4) There are records of TECs occurring in the study area, which are: Banksia attenuata and/or Eucalyptus marginata woodlands of the eastern side of the Swan Coastal Plain (Endangered) (nearest record is 600m from the project area) Eucalyptus calophylla - Xanthorrhoea preissii woodlands and shrublands, Swan Coastal Plain (Critically Endangered) (nearest record is 380m from the project area) There is 1 record of a TEC buffer and 2 PEC buffers intersecting the western end of the project area. There are 7 records of TEC buffers and 2 PEC buffers occurring in the study area with the nearest record 240m from the project area. |

MAIN ROADS Western Australia Orange Route Assessment

Page | 289

Page 15 of 17



| Aspect | Evaluation of Project Area |
|-------------------------------------------------------------------|--------------------------------------------------------------------------------------------------------------------------------------------------------------------------------------------------------------------------------------------------------------------------------------------------------------------------------------------------------------------------------------------------------------------------------------------------------------------------------------------------------------------------------------------------------------------------------------------------------------------------------------------------------------|
| Aspect Matters of National Environmental Significance | Evaluation of Project Area A search of the DotE Protected Matters Search Tool identified: • 1 National Heritage Place • Goldfields Water Supply Scheme • 2 Nationally Important Wetlands: • Avon River Valley • Ellen Brook Swamps System • 5 TECs: • Assemblages of plants and invertebrate animals of tumulus (organic mound) springs of the Swan Coastal Plain • Claypans of the Swan Coastal Plain • Corymbia calophylla - Xanthorrhoea preissii woodlands and shrublands of the Swan Coastal Plain • Shrublands and Woodlands of the eastern Swan Coastal Plain |
| | Shrublands and Woodlands on Muchea Limestone of the Swan Coastal Plain 50 listed threatened species, including: Forest Red-tailed Black-Cockatoo Baudin's Black-Cockatoo Carnaby's Black-Cockatoo Woylie Chuditch, Western Quoll Red-tailed Phascogale Shield-backed Trapdoor Spider Western Ringtail Possum 38 flora species |

Appendix 2 Heritage Constraints

| Aspect | Evaluation of Project Area | | | | | | |
|----------------------------------|-------------------------------------------------------------------------------------------------------------------------------------------------------------------------------------------------------------------------------------------------------------------------------------------------------------------------------------------------------------------------------------------------------------------------------------------------------------------------------------------------------------------------------------------------------------------------------------------------------------------------------------------------------------|--|--|--|--|--|--|
| Aspect Aboriginal Heritage | Evaluation of Project Area A search of the Department of Aboriginal Affairs' (DAA's) database identified 9 known registered sites of Aboriginal heritage significance occurring within the project area. These sites are: • Swan River (Site 3536 – Mythological) • Susannah Brook (Whole Extent) (Site 640 – Mythological) • Talbot Road 1 (Site 3424 – Artefacts/Scatter) • Herne Hill Ochre (Site 3433 – Mythological) • Green Bullfrog Dreaming (Site 3492 – Artefacts/Scatter, Mythological, Skeletal Material / Burial) • Jane Brook North (Site 3564 – Artefacts/Scatter) | | | | | | |
| | Jane Brook North (Site 3504 – Artefacts/Scatter) Red Hill (Site 3721 – Mythological Quarry) Jane Brook (Site 3759 – Artefacts/Scatter) | | | | | | |
| | Talbot Road/Toodyay Road (Site 4363 – Artefacts/Scatter) | | | | | | |

MAIN ROADS Western Australia Orange Route Assessment

Page 16 of 17



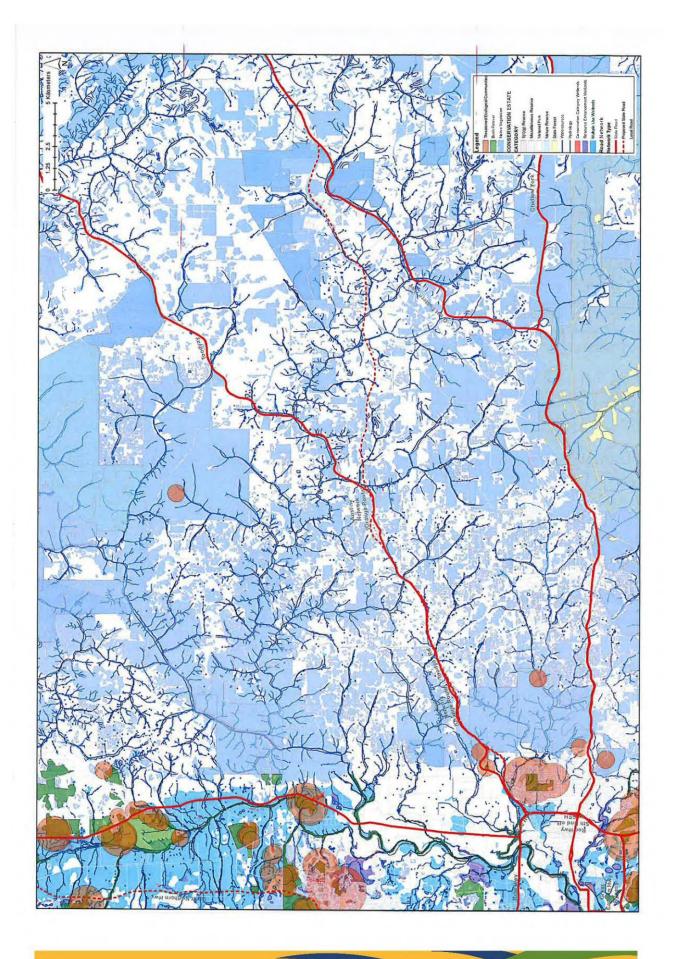


| Aspect | Evaluation of Project Area |
|-------------------------------|--------------------------------------------------------------------------------------------------------------------------------------------------------------------------------------------------------------------------------------------------------------------------------------------------------------------------------------------------------------------------------------------------------------------------------------------------------------------------------------------------------------------------------------------------------------------------|
| | 5 Other Heritage Places occur within the project area: Darling Range (Site 3188– Mythological; Stored Data/ Not a Site) Jane Brook Camp 3 (Site 3649 – Lodged) Abdullah Camp (Site 19600– Lodged) Toodyay Road Scarred Tree 2 (Site 20263 – Modified Tree; Lodged) Clackline Brook (Site 22284– Mythological; Lodged) |
| Heritage (non- indigenous) | A search of ArcGIS shapefiles indicates 4 sites of heritage significance occurring within the project area. These sites are: • Clackline Bridge, Clackline (Place No. 10910) • Hoopers Winery & Surroundings (Place No. 10917) • Toodyay Convict Station Ruins (Place No. 03548) • John Forrest National Park (Place No. 08561) |
| | A search of the State Heritage Office's database indicates several sites of heritage significance occurring adjacent to the project area. The nearest sites are: Chapel Farm (Place No. 14571) Dwelling (Place No. 14387) Red Hill/Susannah Valley Aboriginal Sites (Place No. 25488) Twelve(12) Mile Well (Place No. 14459) Clackline Nature Reserve (1978 & 1993 Boundaries) (Place No. 4233) Catholic Church, Bakers Hill (Place No. 10909) Town of Wundowie (Place No. 23525) |

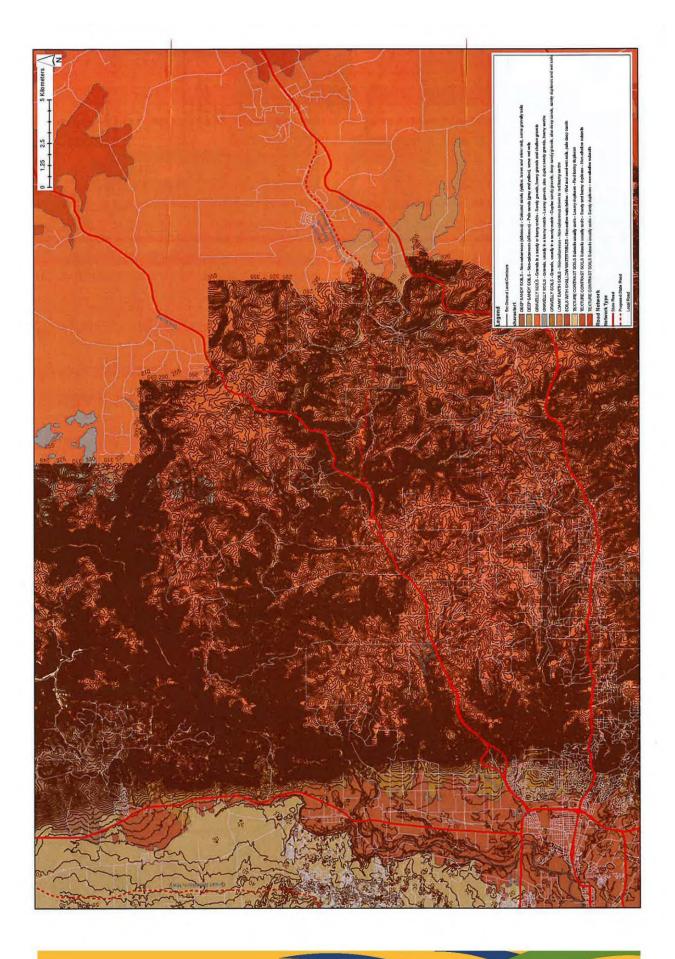
MAIN ROADS Western Australia Orange Route Assessment

Page 17 of 17













PANH Orange Route Stage 2 - Network Assessment Report - Draft - August 2017

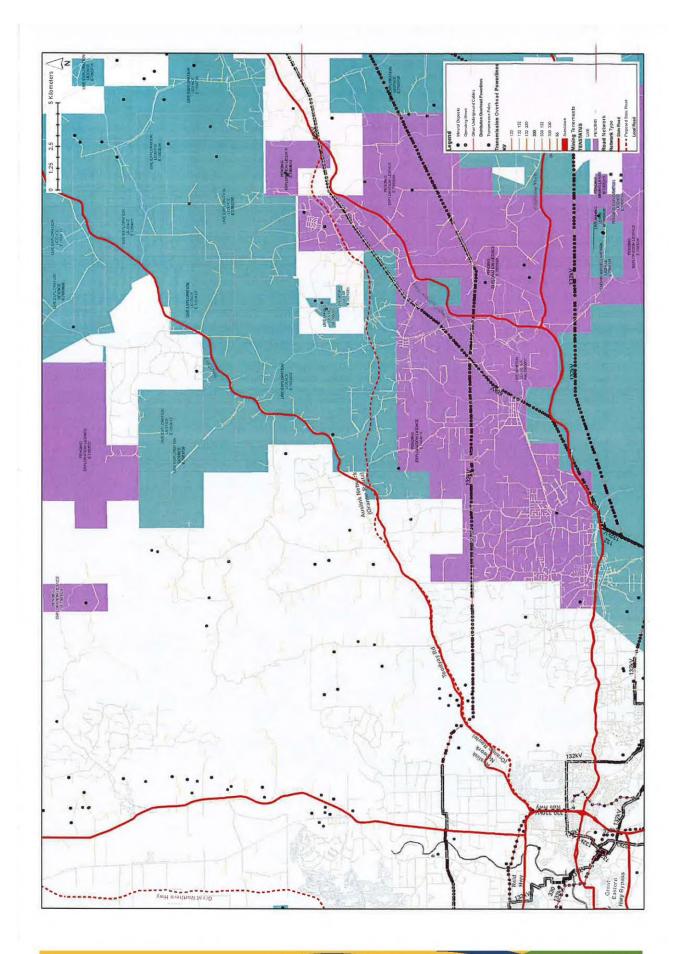
Appendix 2 – Constraints Maps

HP Records Manager No. 10/6817

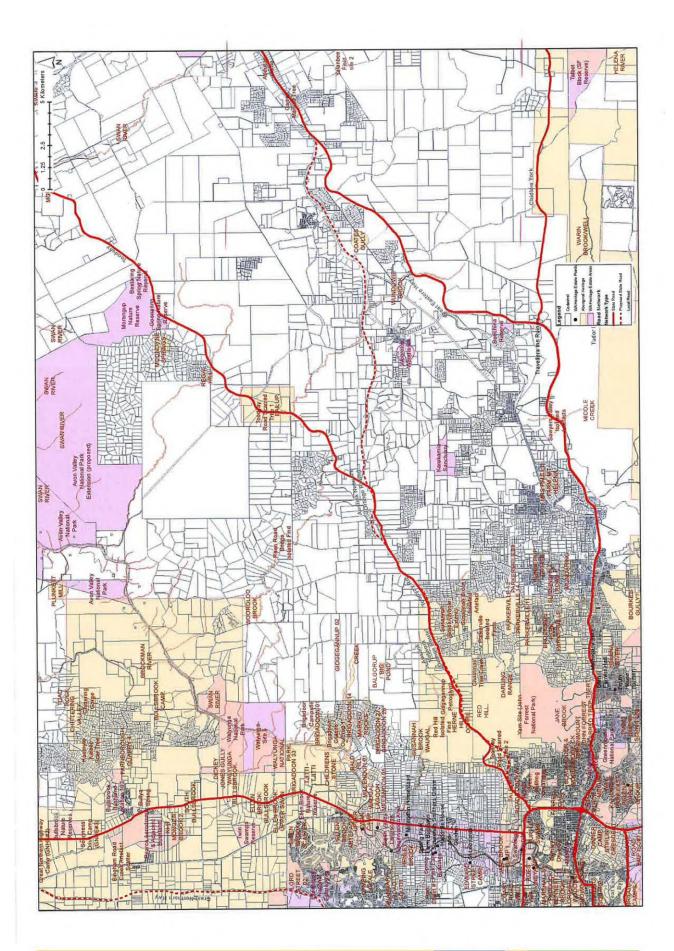
Page | 294

Page 53











12.3 DEVELOPMENT SERVICES

12.3.1 Request for Reconsideration – Proposed Advertising Sign at Lot 801 (3484) Great Eastern Highway, Copley

| Address: | Lot 801 (3484) Great Eastern Highway, Copley |
|----------------------|----------------------------------------------|
| Owner: | Lavar Pty Ltd |
| Applicant | Pinnacle Planning |
| File Reference: | A16415 / P17107 |
| Reporting Officer: | Kobus Nieuwoudt |
| | Manager Planning Services |
| Responsible Officer: | Chadd Hunt |
| | Executive Manager Development Services |
| Voting Requirement | Simple Majority |

BRIEF

Council is asked to entertain a request for reconsideration in respect of a determination (refusal) made under delegated authority from Council for an advertising sign at Lot 801 (3484) Great Eastern Highway, Copley.

The proposed signage is located approximately 80m north-east of the LED advertising sign approved by Council at the Ordinary Council Meeting held on 18 October 2017.

ATTACHMENTS

| Attachment 1: | Location Plan. |
|---------------|----------------------------------------------------------------------------|
| Attachment 2: | Applicant's Justification, Site Plan & Plans of Proposed Advertising Sign. |
| Attachment 3: | Traffic Safety Report by Donald Veal Consultants. |

BACKGROUND / DETAILS

The Applicant's client, an Outdoor Media provider who provides outdoor media solutions in urban, regional and rural locations throughout WA, received development approval from Council for an LED signage proposal in October 2017.

The sign the subject of this proposal is for static signage on the same property, approximately 80m north-east of the previous approval, and facing east.



The proposed advertising sign comprises a single sided static sign panel attached to a brick support structure, with stone cladding. The proposed sign panel is 2.5m high and 8.8m in length with a clearance of 2m above the natural ground level. Overall the structure is proposed to be 4.5m in height and 8.8m in length – therefore identical in size to the newly approved LED sign on the subject site except that the subject proposal is for a static panel.

The Applicant advises that the rationale for the separated sign panel is that his client generally pursues double sided signage proposals, however, due to vegetation on this property, has elected to split the double-sided asset into two single ones.

The Applicant further advises the advertising material will change as required based on the campaigns and display of advertising material.

A copy of the application, supporting traffic safety report and plans are attached.

The proposal was originally refused under delegation from Council by Council's Executive Manager Development Services on 6th February 2018. The Applicant has requested Council reconsider the Officer's determination of 6th February 2018.

CONSIDERATIONS

Strategic Community / Corporate Business Plan

Theme Area 1: Economic Growth.

Outcome 1.1: The Shire of Northam is an attractive investment destination for a variety of economic sectors.

Financial / Resource Implications

There are no financial or budgetary implications for the Shire in relation to the recommendations of this report.

Legislative Compliance

The Shire's Local Planning Scheme No. 6 and associated deemed provisions for local planning schemes made under the Planning and Development (Local Planning Schemes) Regulations 2015 apply to this proposal.

The proposed sign is not a form of exempt development under Clause 61 of the deemed provisions for local planning schemes, and therefore requires the local government's prior development approval.

Policy Implications

The Shire's Local Planning Policy No. 16 – Advertising Signs (LPP16) apply to this proposal.





The proposed sign was assessed as a 'Remote Sign' provisions of LPP16. Staff's assessment shows the proposed sign is inconsistent with Clause 9.4(c) (MRWA has not approved the location of the proposed signage), Clause 9.4(d) (the proposed sign is located less than 500m from another remote sign), and Clause 9.5 (the proposed sign does not comply with Table 1 – Remote Signage on Great Eastern Highway).

It is also considered the proposed sign clashes with objective (c) of LPP16 because it is considered the sign, if approved, will have a detrimental impact on the visual amenity of the area and will result in an over-proliferation of advertising signs on the property and the broader locality.

Stakeholder Engagement / Consultation

The application was referred to MRWA for comments who advised that the installation of the proposed advertising sign is not supported for the following reasons:

- "The accident history within 1km either side of the proposed location SLK 58.67 contains a total of 7 reported accidents including 1 Fatal, 1 Medical, 3 Property Damage only Major and 2 Property Damage Minor. The crash rate for this location calculated as per Appendix C of Main Roads Policy and Application Guidelines for Advertising Signs exceeds the average and critical crash rates for this section of highway; and
- 2. Main Roads has confirmed with the applicant/land owner that they intend to replace the boundary fence along the boundary adjacent to Great Eastern Highway. This will more than likely involve the removal of the trees in the road reserve. The application for the second sign is to have the static sign located 80m north east of an existing sign because of the trees. As the trees are likely to be removed this will result in two signs within 80m of each other and does not meet the spacing requirements of Main Roads Policy."

Risk Implications

There are several risk implications for the Shire in relation to the recommendations of this Report. Council would be exposing itself to some risk should it approve the new sign location given that Main Roads WA does not support the proposed sign location based on safety reasons.

OFFICER'S COMMENT

As outlined under 'Brief' and 'Background / Details' headings of this report, the proposed signage is located approximately 80m north-east of the LED advertising sign approved by Council at the Ordinary Council Meeting held on 18 October 2017.



While MRWA has previously cited its support for the LED advertising sign, its advice for not supporting the installation of the proposed advertising sign in this location, is based on the accident history within 1km on either side of the proposed location.

Staff are of the view that the Shire should have due regard for MRWA's advice by refusing the proposed static advertising sign in this location.

The Reporting Officer's assessment also shows that the proposed sign is inconsistent with several provisions of Council's LPP16. On this basis, and despite the Applicant's request for reconsideration, it is considered the proposed advertising sign therefore, should be refused.

RECOMMENDATION / COUNCIL DECISION

Minute No: C.3304

Moved: Cr Williams Seconded: Cr Mencshelyi

That Council, in respect of the request to reconsider the Application for Development Approval (Application No. P17107) for the proposed static advertising sign at Lot 801 (3484) Great Eastern Highway, Copley, advise the Applicant that the proposal is refused for the following reasons: -

- 1. The proposed signage is inconsistent with the orderly and proper planning of the locality.
- The proposed signage is inconsistent with the following provisions of the local government's Local Planning Policy on Advertising Signage (Local Planning Policy No. 16 – Advertising Signage): -
 - Clause 9.4 (c) (Main Roads WA has not approved the location of the signage);
 - Clause 9.4 (d) (the proposed sign is located less than 500m from another remote sign); and
 - Clause 9.5 (the location of the proposed sign does not comply with Table 1 Remote Signage on Great Eastern Highway).
- 3. The proposed signage is inconsistent with objective (c) of the local government's Local Planning Policy on Advertising Signage (Local Planning Policy No. 16 Advertising Signage) because it is considered the signage will
 - have a detrimental impact on the visual amenity of the area; and
 - result in an over-proliferation of advertisements on the property and the broader locality.
- 4. The proposed signage presents the potential to have an adverse impact on road safety.



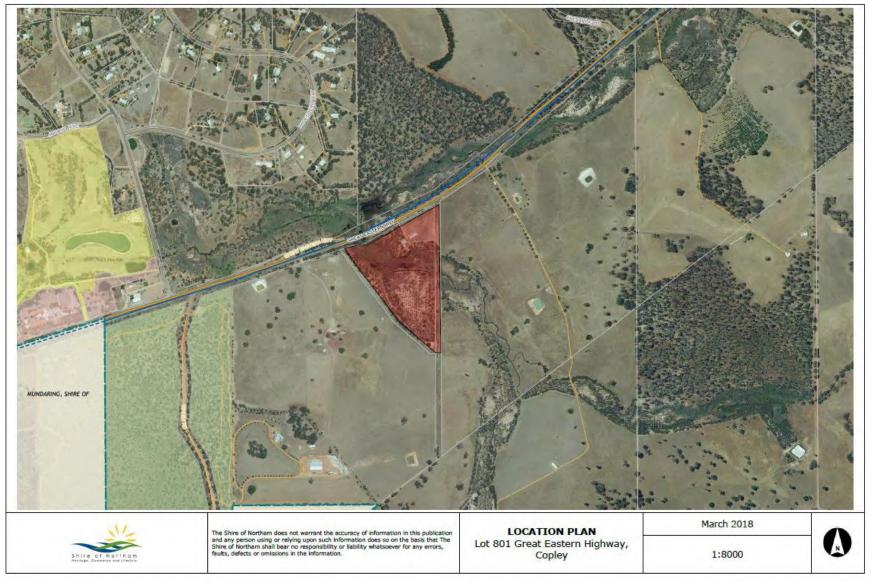
Advice Notes

- Note 1 With respect to 4 above, the Shire has referred the signage proposal to the Northam Branch of Main Roads WA who advised the installation of the proposed advertising sign is not supported for the following reasons:
 - "1. The accident history within 1km either side of the proposed location SLK 58.67 contains a total of 7 reported accidents including 1 Fatal, 1 Medical, 3 Property Damage only Major and 2 Property Damage Minor. The crash rate for this location calculated as per Appendix C of Main Roads Policy and Application Guidelines for Advertising Signs exceeds the average and critical crash rates for this section of highway.
 - 2. Main Roads has confirmed with the applicant/land owner that they intend to replace the boundary fence along the boundary adjacent to Great Eastern Highway. This will more than likely involve the removal of the trees in the road reserve. The application for the second sign is to have the static sign located 80m north east of an existing sign because of the trees. As the trees are likely to be removed this will result in two signs within 80m of each other and does not meet the spacing requirements of Main Roads Policy".
- Note 2 With respect to 2 and 3 above, the Shire has recently approved an LED advertising sign with similar dimensions, located approximately 80m to the west of the proposed advertising sign. The Shire is of the view that a second sign on the property will be visually intrusive and impact negatively on the amenity of the streetscape and rural character of the area.
- Note 3 If an applicant or owner is aggrieved by this determination there is a right of review by the State Administrative Tribunal in accordance with the *Planning and Development Act* 2005 Part 14. An application must be made within 28 days of the determination.

CARRIED 9/0



Attachment 1





Attachment 2

10 November 2017

Chief Executive Officer Shire of Northam Administration Centre PO Box 613 NORTHAM WA 6401



Attention: Planning Services

Dear Sir/Madam

Development Application – Proposed Static Signage Lot 801 (No. 3484) Great Eastern Highway, Copley

Pinnacle Planning acts on behalf of Paramount Australia, who work in conjunction with the owners of the above site. t

We hereby lodge a Development Application for the erection of an Advertising Sign on Lot 801 (No. 3484) Great Eastern Highway, Copley (subject site).

To enable the Application to progress, please find attached the following:

- > A completed and signed Shire of Northam Application for Development Approval Form;
- > A completed and signed Shire of Northam Development Application Checklist;
- A letter of authorisation from the owners of the land granting Pinnacle Planning to act on their behalf;
- A copy of the Certificate of Title;
- > Copies of the plans and elevations for the proposal; and
- > A copy of the Traffic Safety Report.

BACKGROUND CONTEXT

Our Client is an Outdoor Media provider who provides outdoor media solutions in urban, regional and rural locations throughout Western Australia. During October 2017, our Client received planning approval for a similar LED signage proposal on the subject site, facing west. The subject proposal is for static signage on the other side of the tree line, approximately 80 metres north-east of the previous approval, and facing east. For all intents and purposes, the subject proposal together with the previous approval act as one double-sided sign, separated only to allow the retention of the trees along the perimeter of the lot.

THE PROPOSAL

The proposed development comprises one (1) advertising sign, visible from Great Eastern Highway. The sign comprises of a single sided static sign panel attached to a brick support structure, with stone cladding. The sign panel is 2.5 in height and 8.8 metres in length, and has a clearance of 2 metres above the natural ground level. The entire structure is 4.5 metres in height in 8.8 metres in





length. This is identical to the previous signage approval on the subject site, with the exception that the subject proposal is for a static panel whereas the previous application was for an LED panel.

The rationale for the separated sign panel, is that our client generally pursues double sided signage proposals, however, due to vegetation on this property, has elected to split the double sided asset into two single sided ones, hence the second application.

The advertising material will change as required based on the campaigns, and display of advertising material. We confirm that our Client is prepared to negotiate with the Shire of Northam prior to the content of the sign being changed, to ensure the Shire accepts the proposed content.

TOWN PLANNING FRAMEWORK

Shire of Northam Local Planning Scheme No. 6

Rural Zone Objectives

Under the provisions of the Shire of Northam Local Planning Scheme No. 6 (LPS 6), the subject site is zoned "Rural". The objectives of the Rural zone can be summarised as preserving rural land for agricultural and other compatible uses, preserving the landscape and rural character, controlling fragmentation, and protecting land from degradation and loss of biodiversity.

Firstly, we note that the proposed structure is negligible in size in comparison to the lot, and is an incidental use on an unused portion of the site. It will therefore not impede on the current or future rural uses of the lot or the desired uses of the zone.

We further note that the subject site is not located within an area of pristine rural amenity, due to the presence of highway commercial uses including a service station, roadhouse and resort nearby, all with significant existing signage. The surrounding stretch of road therefore represents a break for the traditional rural amenity. Notwithstanding this, the structure has been designed with attractive stone cladding designed to complement rural character.

Furthermore, the proposal of two separate signs as opposed to one double-sided sign has been undertaken in order to ensure the retention of trees along the perimeter of the site. Had a doublesided sign been proposed in the previous Application, as is permitted by the Shire's signage policy, discussed further below, a significant amount of mature vegetation would have had to be removed. This proposal therefore protects the land from degradation and loss of biodiversity as per the Rural zone objectives.

During the approval process of the previous signage proposal, the Shire recognised that the surrounding area does represent a break from traditional rural character, and that the proposal is an incidental use which will not be of detriment to the Rural zoning. Given its highly similar nature to the subject proposal, we would expect consistent decision making to result in the subject proposal being approved.

<u>Setbacks</u>





Table 2 of LPS 6 sets out a 25-metre street setback requirement for Rural-zoned lots. In line with the previously approved signage, the proposed structure has a 1-metre street setback, and therefore does represent a variation to LPS 6.

As per the previous approval, the proposed setback is designed to achieve an 8-12 metre setback from the road which, based on previous discussion with MRWA on other projects, allows signage to be easily visible and not too distracting to motorists. MRWA have confirmed during other projects that a 25-metre setback would not results in an appropriately safe outcome, and it is for this reason that we seek to vary the setback requirement under LPS 6.

Again, as the previous proposal was approved with a 1-metre setback, we would expect the City to support the current proposal in the interest of consistent decision making.

Shire of Northam Local Planning Policy 16 - Advertising Signs

LPP 16 provides a range of development standards and requirements applicable to each zone, to signs generally, and to specific signage formats, within the Shire's municipality.

Remote Sign Requirements

Following a review of the Policy, we have found that the proposed is best defined as a Remote Sign. There are a range of development standards for Remote Signs, discussed below.

Clause 9.2 states that Remote signs fronting Great Eastern Highway may be considered given they're located in accordance with Table 1, which sets out a number of permissible locations for Remote signage. As discussed above, the proposal is not located in any of the outlined locations, due to the location of a previous Application by our Client being deemed unsafe by MRWA, despite full compliance with LPP 16.

We would reiterate that we have received confirmation that despite this Application not meeting the locational requirements set out in LPP 16, the proposed location is entirely acceptable to both the Shire and MRWA.

We further confirm that this location is the subject of prior Main Roads support from the earlier item approved by Council this year, and therefore consider it appropriate that a consistent approach is applied to this Application.

As such, although the proposal best meets the definition of a Remote sign, it must be stated that due to its non-compliant location it is not a standard Remote sign and does not strictly meet the definition, which has implications with regard to additional requirements, discussed in the Signage in Rural Zones section below.

Subclause 9.4(a) requires Remote signage to be associated with a tourist related business or business that provides goods or services to the travelling public, approved by the Shire. The static sig panel allows for a range of advertisements, many of which are capable of being related to tourism or local events. There is also potential for our Client to partner with the Shire, to provide advertising which promotes the Shire and its initiatives.







In relation to this particular clause, we note that the content of the sign, whilst static in nature, is envisaged to operate in a consistent fashion as existing static signage of a similar nature on the approach to the Northam townsite.

Subclause 9.4(b) relates to consistency with the character and amenity of the area. As discussed above in relation to the objectives of the Rural zone, the proposal is consistent with the amenity of the area and its rural character and landscape.

The proposal is conceived in a similar manner to the recently approved signage, include similar feature wall treatment, and is therefore considered to have a consistent amenity proposition to recently approved proposals.

With respect to subclause 9.4(c), we confirm that the proposal is located wholly on private property, and as stated has been deemed acceptable by both the Shire and MRWA.

The signage panel is one-sided and oriented to the east, towards passing traffic, in accordance with subclause 9.4(e).

Subclauses 9.4(g) and (h) outline height and width requirements, respectively. With a proposed height of 2.5 metres, the signage panel does meet the maximum height requirement of 4 metres. The sign width of 8.8 metres however, does represent a variation from the required 8-metre maximum.

At 0.8 metres, the variation is relatively minor in comparison to the total dimension of the sign. Furthermore, due to a height of 1.5 metres under the maximum requirement, the total sign area is less than the maximum allowed. A 4 metre by 8 metre sign would result in a signage area of $32m^2$, whereas the proposed sign has an area only two-thirds of this, at $22m^2$. We would therefore consider this minor variation acceptable.

With regard to subclause 9.4(i), we confirm the proposal includes no movable parts, reflective surfaces, flashing lights or other distracting design features.

Given the above, the proposal is clearly compliant with the Remote sign requirements, with the exception of the proposed location, which has full support from both the Shire and MRWA, and a minor and justified width variation.

Signage in Rural Zones

Page | 306

LPP 16 outlines additional requirements for signage in the Rural zone.

Clause 5.1 required signage to not detract from the amenity of the area, or be a hazard to rural activities or road users. As already discussed, the signage is consistent with the surrounding amenity, and being an incidental use will not impact on the other rural uses of the site.

With regard to potential hazard to road users, a traffic safety report has been prepared by Donald Veal Consultants, stating that the location of the sign is acceptable, and that it would pose little to no risk to road users. This report if discussed further in the Road Safety Considerations section below.





With regard to subclauses 5.2(b), (c), and (d), which address sign typology, size and illumination respectively, we note that the proposed sign is consistent to be a remote hoarding sign.

The proposal is not a fully-compliant Remote sign in that it does not meet the approved locations outlined in Table 1. It is however consistent with previous static remote hoarding signs approved by the Shirted in 2016.

Representative of this ambiguity is subclause 5.2(b), which requires signage in the Rural zone to be either a fence sign, wall sign or hoarding sign. Subclause 5.3, however, requires Remote signage in the Rural zone to conform with Table 1. We take this to imply that Remote signage is acceptable in the Rural zone, but must take the form of one of the aforementioned signs.

In addition, subclause 5.2(c) requires signage in the Rural zone to not exceed 4m² in area. However, the maximum allowed dimensions for Remote signage, as discussed, is 32m², whilst the locations for Remote signage outlined as acceptable are largely zoned Rural. It therefore follows that it is within the intent of LPP 16 to allow some Remote signage of a larger scale within the Rural zone. As already stated, the proposed signage area is only two-thirds of the maximum allowed area for Remote Signs. Therefore, although the proposal represents a variation to this clause, we would consider it compatible with the intent of the policy.

With regard to clause 5.3 regarding compliance with Table 1, as stated, both the Shire and MRWA have confirmed the acceptability of the proposed location, irrespective of its non-compliance with Table 1. We would therefore consider the proposal acceptable in relation to this clause.

Given the above, it is evident that the proposal sits somewhat outside of the policy framework, yet is consistent with the intent of LPP 16, given both of the variations, being for location and size, are consistent with an approved sign asset by the Shire within the past few months, and does not seek to undertake further, or more initiative variations to the policy.

We believe therefore this variation is acceptable, and can be favourably considered.

Road Safety Considerations

A traffic safety report has been prepared by Donald Veal Consultants, in order to assess the potential traffic impact of the proposal, based on MRWA guidelines.

We confirm this report is different and separate to the one provided to the Shire in relation to the prior LED sign proposal, and is specific to this proposal.

The proposed sign location is not in proximity to any intersections or traffic signs, and therefore is not within a device restriction area. The section of road also has a well below-average crash rate, and therefore additional crash history scrutiny is not required.

The proposed setback of 1 metre from the lot boundary, and 8 metres from the road is deemed acceptable, and the report also confirms that the proposed sign will not obstruct drivers' sight lines or pose a physical obstruction. The proposed sign meets all physical characteristic requirements for advertising signs.







The report concludes that the proposed sign would pose little if any safety risk to road users, and therefore should be granted approval from a traffic safety perspective.

We would also reiterate that preliminary advice from MRWA has confirmed that a proposed sign location is acceptable based on their safety requirements, and have recommended approval for signage on this site, this year, as part of the earlier approval.

CONCLUSION

In considering the above, we submit the following conclusions:

- The subject proposal is for a static advertising sign that will be built and maintained to a high standard;
- The proposal is incidental to the current and future rural uses on the subject site;
- The location of the signage has been deemed acceptable by both the Shire and MRWA through previous discussions, despite not meeting the requirements of LPP 16;
- The proposal is consistent with the intent of the Shire's advertising policy;
- The proposal is consistent with commonly accepted road safety principles regarding signage; and
- The variations sought in this proposal do not extend beyond those previously afforded by the Shire, and we therefore seek a consistent approach to this application.

In considering the above and attached, we request that the Shire of Northam support the proposal by granting Planning Approval for the subject signage. Should you wish to discuss the above in further detail, please do not hesitate to contact the undersigned.

Yours faithfully,

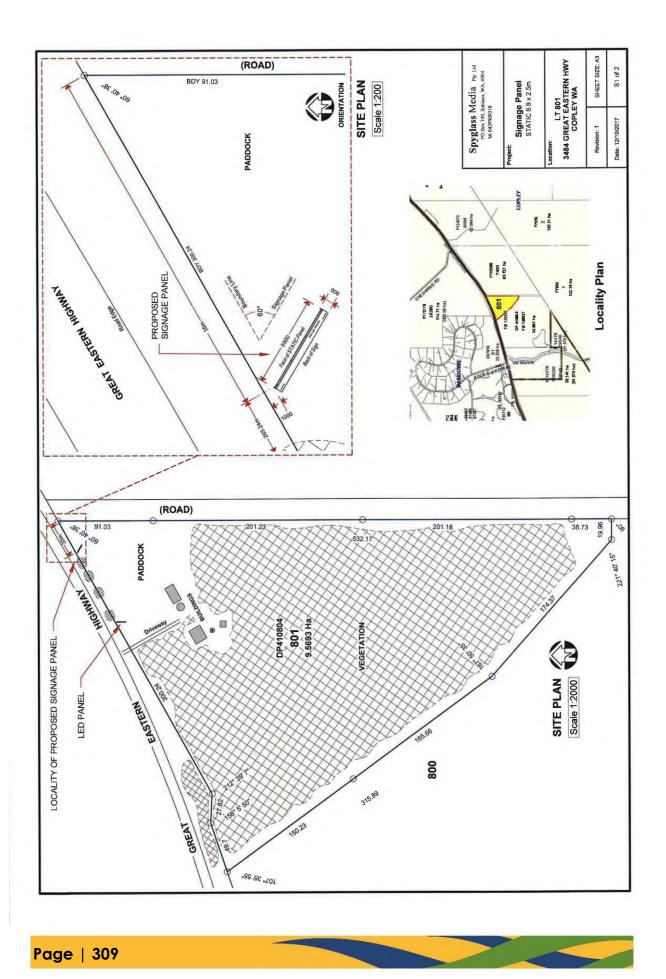
PINNACLE PLANNING

Cal

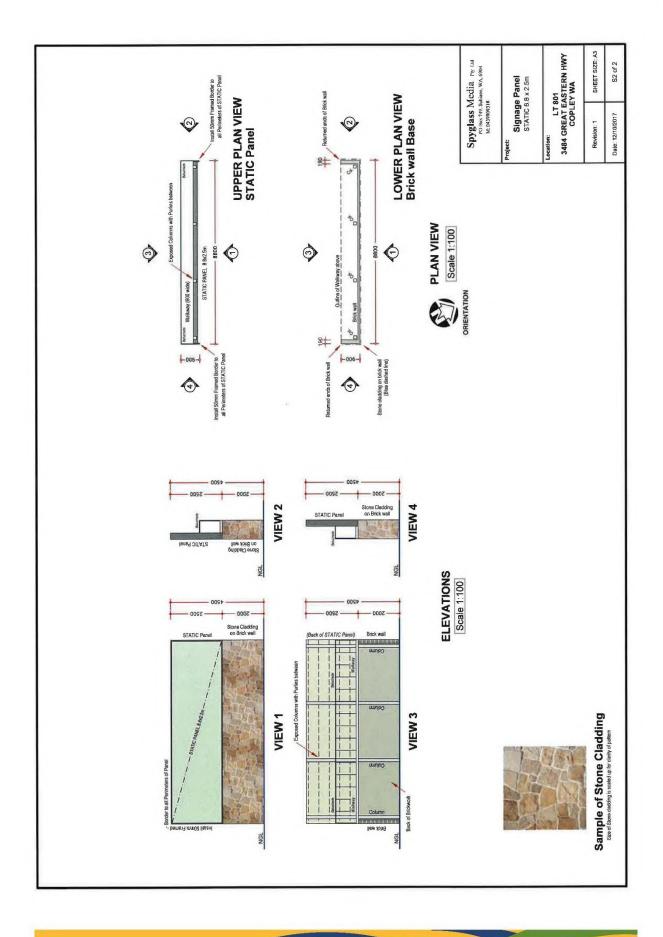
BEN CARTER













Attachment 3



November 2017 Final

3483 Great Eastern Highway, Copley -Static Sign Proposal

Prepared For: Espin Capital

Review Report





T: +61 8 9274 7076

E: Admin@dvcworld.com

6 Burgess St Midland WA 6056 PO Box 5060 Midland WA 6056 www.dvcworld.com







Document Issue Authorisation

| Issue | Rev | Date | Description | Prepared By | Checked By | Approved By |
|-------|-----|-----------|--------------|----------------|---------------|----------------|
| 0 | 0 | 2/11/2017 | Draft Report | BAV | DNV | DNV |
| 1 | 0 | 2/11/2017 | Final Report | BAV | DNV | DNV |
| | | | | | | |

The information contained in this document is solely for the use of the client identified for the purpose for which it has been prepared. It is not to be used by any third party and no responsibility is undertaken to any third party. All photographs remain the copyright of Donald Veal Consultants and are included for illustration only.

Donald Veal Consultants Pty Ltd





TABLE OF CONTENTS

| | | PAGE |
|----|-----------------------------------------------------|------|
| 1. | INTRODUCTION | 2 |
| | 1.1 BACKGROUND | |
| | 1.2 Scope of Assessment | 2 |
| | 1.3 PROPOSED LOCATION AND SIGN SIZE | 2 |
| 2. | SIGN LOCATION WITH RESPECT TO ROAD USER SIGHTLINES | 4 |
| | 2.1 EXISTING VIEW AND PHOTOMONTAGE OF EXPECTED VIEW | 4 |
| | 2.2 Site Visit | 5 |
| | 2.3 FUTURE ROAD UPGRADES | 5 |
| 3. | TRAFFIC VOLUMES, ROAD NETWORK AND CRASH HISTORY | 6 |
| | 3.1 TRAFFIC VOLUMES | 6 |
| | 3.2 ROAD NETWORK | 6 |
| | 3.3 CRASH HISTORY | 6 |
| | 3.4 CASUALTY CRASH HISTORY | 7 |
| | 3.5 CASUALTY CRASH RATE | 8 |
| 4. | MRWA ADVERTISING SIGN ROAD SAFETY ASSESSMENT | 10 |
| | 4.1 GENERAL SAFETY AND EFFICIENCY CRITERIA | 10 |
| | 4.2 DEVICE RESTRICTION AREAS | 10 |
| 5. | SUMMARY AND CONCLUSION | 12 |
| | 5.1 SUMMARY | 12 |
| | 5.2 CONCLUSION | 12 |
| AP | PENDIX A: SIGNAGE DESIGN DRAWINGS | |
| AP | PENDIX B: MRWA CRASH DATA | |

DVC GEH Copley Static Sign Review Final

ii





1. INTRODUCTION

1.1 BACKGROUND

Donald Veal Consultants (DVC) has been engaged by Espin Capital to review and comment upon the traffic safety issues relevant to the proposed placement of a static advertising sign approximately 70m from an approved LED advertising on Great Eastern Highway in Copley. The purpose of the review was to investigate if there are any specific safety concerns associated with the placement of the sign.

1.2 SCOPE OF ASSESSMENT

This report considers the traffic safety and operational efficiency aspects of the proposal in terms of potential impact on drivers travelling on the road network, in particular, westbound drivers on Great Eastern Highway.

1.3 PROPOSED LOCATION AND SIGN SIZE

A static sign is proposed approximately 70m to the east of an approved LED sign. The proposed static sign location is on the south side of Great Eastern Highway approximately 1050m east of the intersection of Great Eastern Highway and Bodeguero Way and 970m east of Wariin Road, as shown in **Figure 1.1**. The new static sign will be facing westbound traffic. The design drawings for the static sign and its location are shown in **Appendix A**.

The sign would measure 2.5m high and 8.8m in length. The bottom of the sign would be 2m off ground level, situated on a stone wall and angled 60° to the road. Main Roads Western Australia's (MRWA) Policy and Application Guidelines for Advertising Signs, dated June 2015, states that:

"Signs displaying any retro-reflective material at a vertical distance less than 4.0 m above the road level shall be rotated approximately five degrees away from the normal to the alignment of the carriageway in order to reduce glare from specular reflection."

Hence, the static sign must not display any retro-reflective material.

Page | 314



CONSULTANTS

D

Client: Espin Capital Project: Static Sign Review – 3483 GEH



Figure 1.1: Proposed Sign Location Source: Google Maps

DVC GEH Copley Static Sign Review Final

3

November 2017





2. SIGN LOCATION WITH RESPECT TO ROAD USER SIGHTLINES

2.1 EXISTING VIEW AND PHOTOMONTAGE OF EXPECTED VIEW

The current westbound view on the section of Great Eastern Highway approaching the proposed sign location is shown in **Photo 2.1**, whilst the photomontage with the sign in place is shown in **Photo 2.2**.

The sign is proposed to face westbound traffic and located on the left-hand side of the carriageway just before a slight right-hand curve in the road measuring a radius of about 900m.



Photo 2.1: Great Eastern Highway westbound Source: Google Maps



Photo 2.2: Great Eastern Highway westbound with sign

DVC GEH Copley Static Sign Review Final

4

November 2017





DONALD VEAL



Client: Espin Capital Project: Static Sign Review - 3483 GEH

2.2 SITE VISIT

As part of the assessment process a site visit was conducted by two Senior Road Safety Auditors on Friday 18th August 2017, namely Donald Veal (SRSA 073) and Steve Yapp (SRSA 161). The auditors repeatedly drove through the site and stopped at the site to view the location on foot. No road safety issues were found regarding the proposed sign location. The sign would only be visible to westbound traffic on approach to the sign.

FUTURE ROAD UPGRADES 2.3

We understand that MRWA is considering upgrades to this section of Great Eastern Highway and design work may begin shortly. Our client has advised that should the upgrade works impact the sign location in any way, the client, at their own expense, would remove and/or relocate the sign and would accept this as a condition of approval.

Page | 317





3. TRAFFIC VOLUMES, ROAD NETWORK AND CRASH HISTORY

3.1 TRAFFIC VOLUMES

Daily traffic volumes were sourced from MRWA online traffic data as shown in **Table 3.1**. The count site east of Linley Valley Road is approximately 2.3 km west of the proposed sign, whilst the count site east of Berry Brow Road is some 11 km to the east of the proposed sign within the Bakers Hill townsite.

| | | Bus | siest Week | day | Mon-Fri | Mon-Sun | |
|--------------------------|--------------------------|-------|--------------------|--------------------|------------------|------------------|------|
| Date | Location | Daily | AM Peak Hour | PM Peak Hour | Daily Average | Daily Average | Vehs |
| 14 & 15 December 2015 | East of Linley Valley Rd | 8,200 | 543 | 813 | 7,422 | N/A | N/A |
| 2012/13 | East of Linley Valley Rd | | | | 6,499 | 6,178 | 16 |
| 16 to 26 July 2016 | East of Berry Brow Rd | 6,690 | 502 | 577 | 6,181 | 5,990 | N/A |
| 2013/14 | East of Berry Brow Rd | | | | 6,361 | 6,222 | 17 |

Table 3.1: Traffic Flows on Great Eastern Highway

Source: MRWA traffic volume data

MRWA also publish a digest of traffic count data giving an average weekday and average daily count calculated from short periods of survey data. At some locations, although none of relevance for this section of Great Eastern Highway, the digest reports information from Network Performance Sites (NPS) which are continuously monitored and therefore can provide annual average daily traffic data (AADT).

The digest reports an average count (Monday to Sunday) of 6,180 in 2012/13 at the site east of Linley Valley Road and 6,220 in 2013/14 east of Berry Brow Road.

Westbound drivers passing through the section of highway would be able to see the proposed static sign on their approach. The sign would not be in the forward field of vision for drivers travelling eastbound.

3.2 ROAD NETWORK

This section of Great Eastern Highway is constructed with one lane in each direction. The highway is orientated east/west and is classified as a *Primary Distributor* under the Main Roads WA (MRWA) Road Hierarchy with a posted speed limit of 110 km/h within the study area.

3.3 CRASH HISTORY

The most recent crash history data available from Main Roads Western Australia (MRWA) is for the five-year period from January 2012 to December 2016. This identified seven crashes within 1km of

DVC GEH Copley Static Sign Review Final

November 2017





the proposed sign location (taken as SLK 58.67). The crash locations are shown in **Figure 3.1**. Two crashes involved right turning vehicles turning in front of through traffic at the intersection of Bodeguero Way, approximately 1km to the west of the proposed sign location and would not have been able to see the proposed sign. These were property damage crashes that occurred in dry conditions during daylight hours.

The remaining five crashes were all single vehicle crashes, with three travelling westbound and two eastbound. Four occurred in wet weather and involved property damage only. Of these, three were at night and the one during daylight was attempting to avoid hitting an animal. Of these four crashes, three were to the east of the proposed sign, however only one would have been able to see it had it been in position. The other four crashes either occurred beyond the sign, travelling away from it or too far from the sign to have seen it even if it had been in place.

The one crash that would have been able to view the sign was a minor property damage only crash swerving to avoid an animal. The crash details are shown in **Appendix B**.

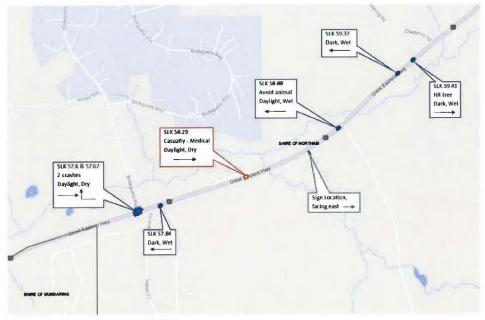


Figure 3.1: Crash Locations 2012-2016 Source: Google Maps

3.4 CASUALTY CRASH HISTORY

Only one casualty crash was reported over this five-year period within 1km of the proposed sign location, in either direction. This crash occurred 460m to the west of the proposed sign location in a location where the driver would be unable to see the proposed static sign. The single vehicle crash occurred at 0930 hours during daylight and in dry conditions on Friday 6th March 2015, resulting in

DVC GEH Copley Static Sign Review Final







medical treatment for one or more of the vehicle's occupants when a station wagon was out of control due to an unstable trailer and left the roadway. The crash appears to be due to the vehicle attempting to tow an unstable load rather than any influence from the surrounding road environment.

3.5 CASUALTY CRASH RATE

Appendix C of the MRWA Roadside Advertising Policy provides details of how to calculate the crash rate for evaluating a specific advertising sign. The crash rate 'R' is calculated as follows:

| D | Σ_t^2 | 0 =1 | C _t | $\times A_t \times 10$ | | | |
|------------|--------------|---------|----------------|------------------------|---|---|-----|
| <i>n</i> = | n | × | L | × | V | × | 365 |

Where

Casualty Crash Rate (expressed in terms of 10⁴ ERU per 10⁸ VKT) R = RUM Group (1 – 20: See Table 2) t C Crash Risk Score for a crash in RUM Group "t" (See Table 2) = = Number of crashes in RUM Group "t" A, = Number of years of crash data (usually 5) nL Length (km) of road section (usually 1km) = v Annual Average Daily Traffic (AADT) for the section 365 = Number of days in one year

In this case we do not have an annual average daily traffic (AADT) volume for the section of road and have therefore selected 6,180 vpd from the 2012/13 Digest reading for Great Eastern Highway east of Linley Valley Road. The calculation has been conducted for a 1km section of road in 100m steps from 1km prior to the sign until 1 km beyond the sign. The high crash risk scores for roads posted with a speed above 80 km/h have been used.

Table 3.2 shows the resulting calculations for the rolling 100m sections from the sign. The highest crash rate for the 1km section of highway west of the sign is 700.

Table 4 and Table 8 in Appendix C of the MRWA Roadside Advertising Policy provide the average and critical crash rates respectively for roads in a rural environment, excluding intersection crashes. For highways with a speed of 110km/h these crash rates are 731.6 and 733.5, respectively.

In all cases the maximum casualty crash rate for a 1km section of Great Eastern Highway in the vicinity of the sign is below either the average or critical crash rates. Therefore, based on these calculations, MRWA define this road section as having a Low Casualty Crash Rate.

In drawing this conclusion we are mindful that the only crash involving an injury, in this case only requiring medical attention and not a hospital visit, was a vehicle that lost control due to an unstable load and not due to any influence from the surrounding environment. In the case of the property damage only crashes, these were either at the intersection almost 1 km from the proposed sign location involving right turn through vehicles or in wet conditions out of sight of the proposed sign location.







Table 3.2: Casualty Crash Rate for 1 km in rolling 100m sections along Great Eastern Highway (2012 - 16)V = 6,180L = 1Days/year = 365n = 5Denominator = 0.11

| RUM | Included RUM | Crash Score | | _ | No. of C | rashes | Per 1km | in 100r | n rolling | section | is (N - S) | | |
|-------|--------------------------------------------------------------------------|----------------------|---------------|----------------|----------------|----------------|----------------|----------------|----------------|----------------|----------------|----------------|---------------|
| Group | Codes | High Speed (>=80) | 1000m - 0m | 900m - 100m | 800m - 200m | 700m - 300m | 600m - 400m | 500m - 500m | 400m - 600m | 300m - 700m | 200m - 800m | 100m - 900m | 0m - 1000m |
| 1 | 10 - 19 | 96 | | | | | | | | | | | |
| 2 | 21, 51 | 319 | | | | | | | | | | | |
| 3 | 22 - 26 | 64 | | | | | | | | | | | |
| 4 | 31 - 33 | 21 | | | | | | | | | | | |
| 5 | 35, 36, 37, 54 | 31 | | | | | | | | | | | |
| 6 | 38, 39 | 67 | | | | | | | | | | | |
| 7 | 27, 34 | 183 | | | | | | | | | | | |
| 8 | 42, 46, 47, 48 | 23 | | | | | | | | | | | |
| 9 | 53, 55, 56 | 88 | | | | | | | | | | | |
| 10 | 43, 44, 61 - 64 | 101 | | | | | | | | | | | |
| 11 | 93 | 73 | | | | | | | | | | | |
| 12 | 1 - 9, 98 | 235 | | - | | | | | | | | | |
| 13 | 65 | 0 | | | | | | | | | | | |
| 14 | 69, 95 | 33 | | | | | | | | | | | |
| 15 | 52, 71, 73, 76, 77 | 79 | 1 | 1 | 1 | 1 | 1 | 1 | 1 | | | | |
| 16 | 72, 74, 94 | 95 | | | | | | | | | | | |
| 17 | 75 | 70 | | | | | | | | | | | |
| 18 | 81, 83 | 101 | | | | | | | | | | | |
| 19 | 82, 84 | 107 | | | | | | | | | | | |
| 20 | 85 | 62 | | | | | | | | | - | | |
| 21 | 20, 30, 40, 45, 49, 50, 60, 66, 67, 70, 80, 90, 91, 92, 94, 96, 97 | Not Included | | | | | | | | | | | |
| | Total | Crashes | 1 | 1 | 1 | 1 | 1 | 1 | 1 | 0 | 0 | 0 | (|
| | Total Cras | sh Score | 79 | 79 | 79 | 79 | 79 | 79 | 79 | 0 | 0 | 0 | (|
| | | R = | 700 | 700 | 700 | 700 | 700 | 700 | 700 | 0 | 0 | 0 | |

DVC GEH Copley Static Sign Review Final

Page | 321





4. MRWA ADVERTISING SIGN ROAD SAFETY ASSESSMENT

4.1 GENERAL SAFETY AND EFFICIENCY CRITERIA

The MRWA Roadside Advertising Policy provides guidelines for determining whether or not particular types and sizes of advertising signs are acceptable in a variety of situations on the road network. The assessments are made for different types of road environment. The assessments are typically made for MRWA administered roads.

General criteria for permitting advertising signs visible from state-controlled roads are intended to ensure that a high level of safety for road users is maintained and traffic efficiency is assured.

In this case the proposed sign does not interfere with the effectiveness of traffic control devices as it is located more than 100m away from existing traffic signs. The proposed sign would not obstruct any driver's sight lines, pose a physical obstruction or combine to do so with other nearby signage. Provided the advertising content is actively monitored by those operating the sign, there should be no risk of imitating traffic control devices or giving instructions to road users.

There is a speed camera orientated towards eastbound drivers located approximately 420m west of the proposed sign. The sign would have no impact in any way on the operation of the speed camera.

The guidelines identify three main areas to be controlled in order to maintain safety and efficiency for road users, namely, lateral and longitudinal placement, physical characteristics and crash history.

Lateral placement of the sign is not a safety issue as the sign is proposed to be located 1m from the boundary of the road reserve, inside the private property and some 8m from the edge of the nearest traffic lane on Great Eastern Highway. The road reserve is flanked by trees to the west of the sign and therefore the sign itself would be unlikely to present any hazard to errant vehicles. Longitudinal placement is not an issue as the sign is placed approximately 970m from the nearest intersection. There is a driveway into the private property on which the sign would be located about 100m to the east of the proposed location of the sign. The sign would have no impact on sight distance for any road users.

The sign complies with the restrictions placed on the physical characteristics of advertising signs.

The third area identified is avoiding sites in high crash rate areas or at intersections with high casualty crash records. In this case, the site ranks as a low crash rate site being lower than the average rate as described in section 3.5.

4.2 DEVICE RESTRICTION AREAS

The MRWA Roadside Advertising Policy provides details of locations where advertising signs are not to be located. In Appendix A of the MRWA document, various diagrams are shown depicting areas where advertising signs are prohibited. The area relevant to a highway layout is shown in **Figure 4.1**.

Page | 322





The diagram shows the restriction areas for locating advertising signs on the highway near a 'T' intersection or existing traffic sign. The critical dimension referred to in the diagram is 'd'. In this case, the speed limit is 110km/h, and d is therefore 210m. The nearest intersection is approximately 970m away and therefore well outside of the restriction area. With respect to traffic signs the relevant dimension in metres is 0.6V where V is the posted speed in km/h, hence 0.6V is 66m albeit Table 3.1 of the policy document sets 6.6V as 60m. In any case, there are no traffic signs within 66m of the proposed sign.

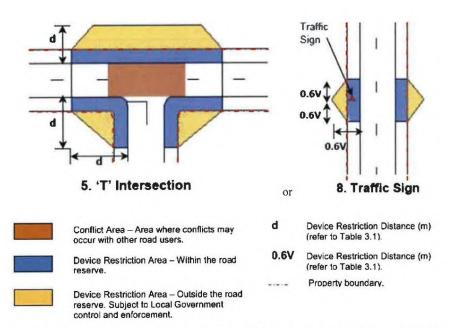


Figure 1 – Restriction areas for advertising devices visible from a state-controlled road <u>other</u> than a Freeway or Freeway standard road.

| Speed Limit (km/h) | Distance 'd' (m) | 0.6V (m) |
|--------------------|------------------|----------|
| 50 or less | 45 | 30 |
| 60 | 65 | 36 |
| 70 | 85 | 44 |
| 80 | 110 | 48 |
| 90 | 140 | 54 |
| 100 | 170 | 60 |
| 110 | 210 | 60 |

Table 3.1 - Distance 'd' for use with Device Restriction Area drawings in Appendix A

Figure 4.1: MRWA Restriction Areas for Advertising Devices Source: MRWA Roadside Advertising Policy July 2015

DVC GEH Copley Static Sign Review Final

November 2017





5. SUMMARY AND CONCLUSION

5.1 SUMMARY

The static advertising sign is proposed to be located along a section of Great Eastern Highway 970m east of the intersection of Great Eastern Highway and Wariin Road in Copley, such that it would be visible to westbound drivers along the highway.

Only one casualty crash has been recorded, in the five years from 2012 to the end of 2016, along a 2km section of Great Eastern Highway, 1km either side of the proposed sign location. The crash occurred in a location where the sign if it was erected would not have been seen.

A rolling 1km crash rate was calculated for this stretch of highway which showed a maximum crash rate of 700 which is defined as a LOW Crash Rate in the MRWA Guidelines, being below the average and critical crash rates of 731.6 and 733.5, respectively. Hence, additional crash history scrutiny is not required, based on section 3.1.3 of the MRWA Roadside Advertising Signs Policy and Application Guidelines, which advises that further restrictions may apply through sections of the road which have crash rates higher than the critical crash rate.

The MRWA Roadside Advertising Policy and Application Guidelines also identify an area within which advertising signs should be prohibited relative to various road configurations. In this case, the proposed sign is well outside the restriction areas being some 970m from the nearest intersection and approximately 650m before and 835m after the nearest traffic sign facing westbound drivers.

5.2 CONCLUSION

The proposed location of the sign is acceptable, based on MRWA criteria as it is at a Low Casualty Crash Rate location, does not affect sight distances and would not form a backdrop to any traffic signs or traffic control devices.

Based on these findings and the site inspection findings by two experienced Senior Road Safety Auditors, the proposed sign would, in our view, pose little if any safety risk to road users and should therefore be granted approval from a traffic safety perspective.

DVC GEH Copley Static Sign Review Final







Client: Espin Capital Project: Static Sign Review – 3483 GEH

APPENDIX A: SIGNAGE DESIGN DRAWINGS

DVC GEH Copley Static Sign Review Final

13

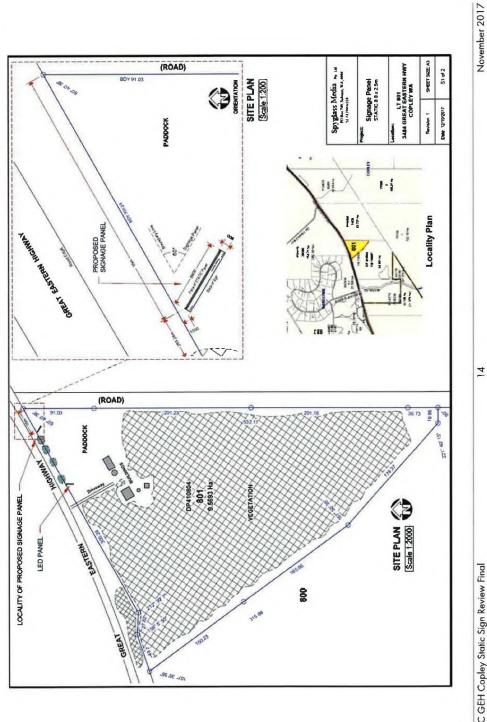
November 2017



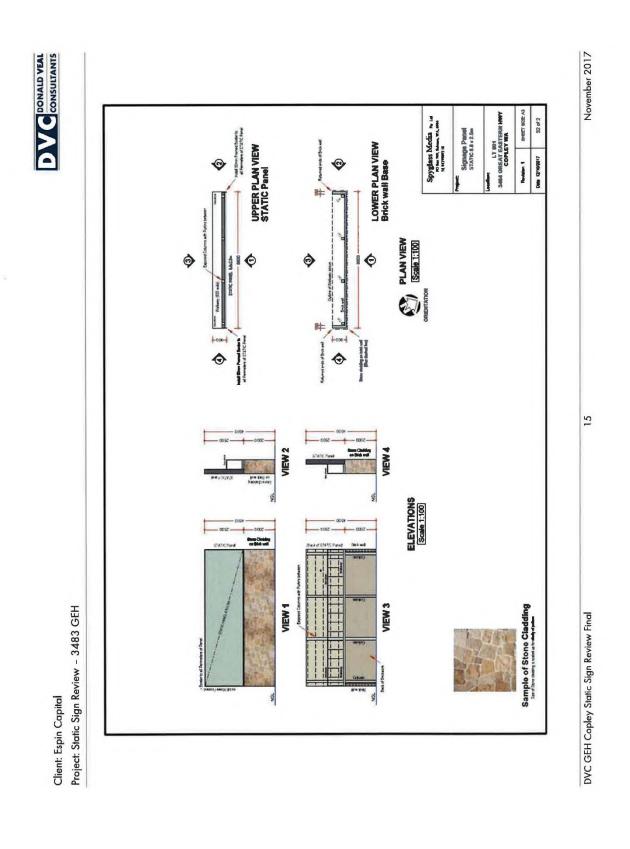




Project: Static Sign Review - 3483 GEH Client: Espin Capital



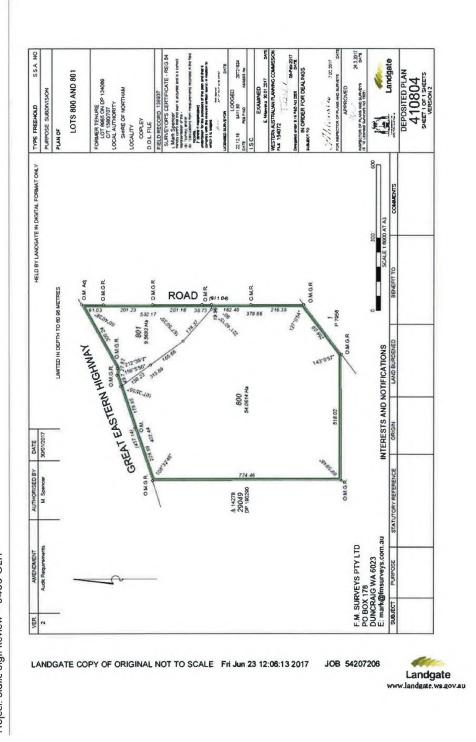
DVC GEH Copley Static Sign Review Final







Client: Espin Capital Project: Static Sign Review - 3483 GEH



November 2017

Shire of Northam Heritage, Commerce and Lifestyle



Client: Espin Capital Project: Static Sign Review – 3483 GEH



APPENDIX B: MRWA CRASH DATA

DVC GEH Copley Static Sign Review Final

17

November 2017



Client: Espin Capital

| GEH | |
|-----------------|--|
| 3483 GEH | |
| Review - | |
| Sign | |
| Project: Static | |
| 4 | |

| Sign CLK | | 686 | | | | | | Detail | ed C | Detailed Crash History | istory | | | | | | | |
|-------------------------------|-------|--------------------------------|--------------------|------|---------------|----------------|-------------------------|--------------------------------------|--------------|------------------------|--------------------------------------------|------------------------------------------------------------------------------|-----------------------------|------------------|-------------|-----------|--------------------------------------------------------------|------------------------------|
| Distanc e from sign (M) | SLK | Date | Day | Time | Severity | Crash No. | Type | Light Cond | Road Cond | Road Alignmen t | Location | RUM | Unit | Unit Type | From Dir | To Dir | Veh/Ped Move | First Object Hit |
| 1000 | 57.60 | 21/05/2013 | Tuesday | 1530 | PD0 Major | 20137 | 20137 Midblock 16421 | Daylight | Dry | Straight | Right Tum Thru | 22:Opposite Dim: Thru - Right | Target | | ш | z | Out Of Control: Sun Glare | Side |
| | | | | | | | | | | | | | Colliding Panel Van | Panel Van | N | ш | Straight Ahead: Not Out Of Control | |
| 930 | 57.67 | 57.67 15/05/2013 | Wednesda 7615 y | 1615 | PDO Major | 20137 12431 | 20137 Midblock 12431 | Daylight | Dry | Straight | Right Tum Thru | 22:Opposte Dim: Thu - Right | Colliding Panel Van | Panel Van | N | ш | Straight Ahead: Not Out Of Control | |
| | | | | | | | | | | | | | Target | Car | ш | z | Turning: To Make Right Turn | Side |
| 760 | 57.84 | 57.84 07/08/2014 Thursday 2000 | Thursday | 2000 | PDO Minor | 20148 33322 | 20148 Midblock 33322 | Dark - Street Lights Not Provided | Wet | Straight | On Right Verge After Leaving Cway | 74:Off Path On Straight: Off Right Cway Obj | Collidin E | Gar | ш | M | Out Of Control: Headlights | Shrub |
| 310 | 58.29 | 58.29 06/03/2015 Friday | Friday | 0560 | Madical | 20150 | Minihlack | Daylight | 'nq | Straight | On Lish Verge After Leaving Cway | On Leit Verge 71:0H Path On After Leaving Straight: Off Leit Cway Cway | Colliding | Station | 3 | Ψ. | Out Of Control: Trailer Unstable | Non Collision |
| -280 | 58.88 | 58.88 20/06/2016 Monday 1330 | Monday | 1330 | PDO Minor | 20161 87946 | Midblock | Daylight | Wet | Curve | On Left Verge After Leaving Cway | 72:Off Path On Straight: Off Left Cway Obj | Collidin B | Car | ш | M | Swerving: To Avoid Animal | Drainage Ditch |
| -770 | 59.37 | 59.37 06/07/2012 Friday | Friday | 2225 | PDO Ma jor | 20121 46034 | Midblock | Dark - Street Lights Not Provided | Wet | Curve | On Cway | 67:On Path: Temp Obj On Cway | Collidin g | Car | ш | w | Straight Non Fl Ahead: Not Object Out Of Control Other | Non Fixed Object Other |
| -830 | 59.43 | 59.43 11/08/2016 Thursday 0436 | Thursday | 0436 | PDO Major | 20162 20113 | Midblock | Dark - Street Lights Not Provided | Wet | Straight | On Right Verge After Leaving Cway | 74:Off Path On Straight: Off Right Cway Obj | Collidin Station B Wagon | Station Wagon | 3 | ш | Out Of Cantrol: Other | Tree |

Note: Casualty crash highlighted in yellow.



November 2017

DVC GEH Capley Static Sign Review Final



Cr T M Little declared a "Financial" interest in item 12.3.2 - Proposed Change of Use to Restaurant – Tenancy 27, Northam Boulevard, 117 Fitzgerald Street, Northam as his daughter owns Subway Northam and he is a Director of that business and needs to declare as she leases space from Perdamen Com Pty Ltd.

Cr J E G Williams declared an "Impartiality" interest in item 12.3.2 - Proposed Change of Use to Restaurant – Tenancy 27, Northam Boulevard, 117 Fitzgerald Street, Northam as 2 of her sons work at Red Dot (part of the same shopping centre) one dependant one not. Impartiality only as the decision will not affect either son financially (as per previous Department of Local Government advice).

Cr Little departed the Council Chambers at 6:25pm.

12.3.2 Proposed Change of Use to Restaurant – Tenancy 27, Northam Boulevard, 117 Fitzgerald Street, Northam

| Address: | Tenancy 27, Northam Boulevard, 117 Fitzgerald St, |
|----------------------|---------------------------------------------------|
| | Northam |
| Owner: | Perdaman Commercial Pty Ltd |
| File Reference: | A13246 / P18011 |
| Reporting Officer: | Jacky Jurmann |
| | Planning Consultant |
| Responsible Officer: | Chadd Hunt |
| | Executive Manager Development Services |
| Voting Requirement | Simple Majority |

BRIEF

It is proposed to change the use of Tenancy 27 in the Northam Boulevard from a retail shop to a restaurant. The subject tenancy is located adjacent to Target with street frontage to Fitzgerald Street.

The proposed restaurant will have a seating capacity of 150 seats and will operate from 7am to 12am daily. It is proposed to utilise the existing Northam Boulevard car parking for the development.

Previous Council resolutions relating to the Northam Boulevard have raised concerns regarding the number of car parking spaces and potential shortfalls, including future requirements for a detailed car parking strategy and analysis in conjunction with the redevelopment of the shopping complex.

The application is being recommended for conditional approval.

ATTACHMENTS





| Attachment 1: | Location Plan. |
|---------------|----------------------------|
| Attachment 2: | Floor Plan / Tenancy Plan. |
| Attachment 3: | Applicant's Submission. |

BACKGROUND / DETAIL

Council approved the modifications to the Northam Boulevarde Shopping Centre at its meeting held on 21 December 2016. As part of that original approval the property now described as Tenancy 27 was included within an expanded Target tenancy for use as a shop. Following approval by Council at its meeting held on 16 August 2017 the revised overall site plan included Tenancy 27 for the purposes of new or modified office (refer to attached site plans). This development application proposes to change the use to a restaurant with a seating capacity of 150. The hours of opening proposed in the application are from 7am to 12am daily.

The Applicant in their submission describes the restaurant as a place to:

- "Enjoy the food and beverage services for breakfast, lunch or dinner on the premises or to take-away;
- The option to choose from a Modern Australian selection of cuisines with an Indian twist;
- Enjoy a local safe and well managed intimate family friendly dining experience; and
- The option to purchase alcohol to enjoy on the licensed premises with a meal while seated at a dining table (subject to approval)."

CONSIDERATIONS

Strategic Community / Corporate Business Plan

Theme Area 1: Economic Growth.

Outcome 1.1: The Shire of Northam is an attractive investment destination for a variety of economic sectors.

Financial / Resource Implications

The Applicant has paid the relevant application fees, and will be responsible for any additional costs associated with the development. Should the Applicant appeal Council's decision there may be financial implications associated with legal fees.

Legislative Compliance





| Section | Criteria | LPP / Scheme | Proposed by | Criteria Met / |
|-----------------------|---------------------------------|-----------------------------------------------------------------------------------------------------|------------------------------------------------------------------------------------------------|--------------------------------------------------------------------------------------------------------------------------------------------------------------------------------------------------------------------------------------------------------------------------------------------------------------------------------|
| | | Provision | Development | Condition Required |
| cl. 3.3.3, LPS6 | Change of use | DA required to change the use from one permitted use to another. | Change of use from retail/shop to restaurant. | Permitted. DA submitted. |
| cl. 4.13, LPS6 | Car Parking | Car parking to be provided in accordance with Table 3. Restaurants: 1 per 4 patrons. | 150 seats are proposed. Applicant submits sufficient parking exists on site. | Retail parking 1 per 20m ² GFA = current required parking is 15spaces. Office parking is based on 1 per 25m2 = current required parking is 12. 38 spaces are required based on the proposed seating numbers, An additional 18 spaces are required for the development. |
| cl. 4.13.5 LPS6 | Shared parking facilities | Parking can be shared where land uses are operating at different times. | Operating hours 7am to 12am. | Majority of complex operates during normal business hours. Potential for sharing after hours. |
| cl. 4.13.7 LPS6 | Cash-in-lieu for car parking | Provision for cash-in-lieu payment for shortfalls in car parking. | Applicant argues that sufficient car parking is available. | Previous Council resolutions may require a parking analysis for the overall development. |
| cl. 4.13.8 LPS6 | Conditions for car parking | Conditions may be imposed. | Applicant argues that sufficient car parking is available. | Subclause (d) enables conditions to be imposed relating to other matters regarding parking. E.g. parking analysis or payment of cash- in-lieu. |
| cl. 4.24 LPS6 | Advertisements | Advertisements, other than exempt in Schedule 5, require development approval. | No details provided. | Advertisements visible from a public place will require separate approval. Condition recommended. |



| Part 5, LPS6 | Special Control Areas – Avon & Mortlock River | Property is within SCA. SCA only applies to residential development. | Internal change of use. | No requirements. |
|-------------------------|-----------------------------------------------------|-------------------------------------------------------------------------------------|--------------------------------------------------------|---------------------------------------------------------------------------------------------------------------------------------------------------------------------|
| cl. 67(a) Regs | Matters for consideration | Consistent with the aims of LPS6 | Change of use from retail to restaurant. | Proposal is generally consistent. |
| cl. 67(g) Regs | Any local planning policy | LPP18 – Heritage Precincts | Internal change of use. | No impacts identified. |
| cl. 67(m) Regs | Matters for consideration | Compatible with its setting | Internal change of use. | Proposal consistent with town centre location. |
| cl. 67(n) Regs | Matters for consideration | Impacts on amenity | Proposed hours of operation from 7am to 12am. | Possible impacts as a result of late closing. Recommend condition for further assessment. |
| cl. 67(s) Regs | Matters for consideration | Adequacy of arrangements for parking, loading, deliveries. | Applicant proposes to use existing parking. | Assessment shows a further 30 spaces required. |
| cl. 67(†) Regs | Matters for consideration | Amount of traffic generated by development. | No details provided. | A 150 seat restaurant has potential to impact on traffic flow on Fitzgerald St and within Northam Boulevarde. Recommend further assessment. |
| cl. 67(u)(v) Regs | Matters for consideration | Access by older persons and persons with a disability. | No details provided. | Disabled access requirements can be conditioned. |
| cl. 67(w) Regs | Matters for consideration | History of site | Change of use from retail to restaurant. | Site is part of Northam Boulevarde. Change of use is consistent with town centre. |
| cl. 67(x) Regs | Matters for consideration | Impact of the development on the community as a whole. | Hours of operation from 7am to 12am. | Possible impacts from late closing times proposed. Further assessment |



| | | | | | required regarding crime prevention. |
|-----------------------|------------------------------|-------------------------------------------|------------|---------------------------------|---------------------------------------------------------------------------------------------------------------|
| cl. 67(zb) Regs | Matters for consideration | Any matters considered relevant. | other d | Existing parking sufficient. | Site is part of the Northam Boulevarde. Impacts on car parking to be considered as a whole. |

Policy Implications

The development as proposed by the Applicant will result in the variation of the provisions of Table 3 of LPS6 that stipulates the number of car parking spaces required for specific land uses. When considering this variation, Council should also consider the provisions of clause 4.13.5 and 4.13.7.

Clause 4.13.5 enables an Applicant to demonstrate that off-street parking facilities are available to be shared with other land uses operating at different times. If demonstrated successfully, then the local government may approve the development with less than the required number of on-site car bays provided the local government is satisfied that no conflict will occur in the operation of land uses for which the joint use of parking facilities is proposed.

The Applicant was requested to provide additional information regarding parking. The following information was received in response:

- Based on our significant hospitality (and parking requirements) industry experience and the significant business experience of the Applicant of operating in busy dining/shopping precincts with limited parking, the busy dining periods will be afterhours when most of the retail stores, department stores and supermarkets will be closed, making plenty of car bays available as reflected in numerous Traffic reports across the state.
- During the lunch period patrons are expected to be those already patronising the shopping centre for their daily or weekly shopping needs and hence would park once and have lunch at the Restaurant while at the centre.
- With the ongoing awareness of not 'Drink driving', a growing number of patrons use Taxis or Uber or walk to licensed premises.
- Patrons will be able to call for a Taxi or Uber free of charge if dining at the Restaurant.
- If driving to a licensed Restaurant, patrons generally appoint a skipper and car pool while dining out.
- Being a food focused venue, Northam will have its first licensed Restaurant and it will be owned and operated by an Award winning chef/team. (Chef Elance Fernando of Copper Chimney Fremantle)



Alternatively, a cash-in-lieu contribution could be required for a shortfall in car parking in accordance with the provisions of Clause 4.13.7.

- 5.13.7 In the Commercial Zone, where a developer can satisfy the local government that the minimum car parking requirements cannot be provided on the site, the local government may accept a cash payment in lieu of the provision of car parking spaces, but subject to the requirements of this clause -
 - (a) A "cash-in lieu" payment shall be not less than the estimated cost to the owner of providing and constructing the parking spaces required by the scheme, plus the value as estimated by the Valuer General, or by a licensed valuer appointed by local government of that area of the applicant's land which would have been occupied by the parking spaces.
 - s(b) Before the local government agrees to accept a cash payment "in lieu" of the provision of parking spaces, the local government must either have already provided public car parking nearby, or must have firm proposals to provide public car parking nearby within a period of not more than 18 months from the time of agreeing to accept the cash payment.
 - (c) Payments made under this clause shall be paid into a special fund to be used to provide public car parks and the local government may use this fund to provide public car parking anywhere in the immediate vicinity.

In approving the modification to the approved floor plans of the redevelopment in August 2017 the actual number of car parking bays required by the area known formally as the arcade has reduced by 23 bays. This was due to the fact that the total overall nett lettable area was reduced and the change in proposed use from retail to office. The original approval issued by Council in December 2016 identified a total shortfall of carparking bays of 30 bays. As per the calculation the total shortfall in carparking for the overall development would be in the order of 25 bays.

The current adopted fee is \$5,000 per space and therefore the calculation for the shortfall for the overall development of 25 spaces, which would equate to \$125,000 if Council resolves that the development should fulfil the entire number of car parking spaces as required in Table 3. This amount could be reduced if sharing of car parking spaces is considered appropriate.

Relevant to Council's decision is the resolution made at the December 2016 Council Meeting with regards to parking at the Northam Boulevarde:

"23. Within 18 months of the proposed works being completed the owners shall, if requested by the Shire of Northam, commission a suitably



qualified engineer to undertake, at the owner's full cost, an assessment of the traffic and parking requirements in respect of the shopping centre and in the case a shortfall of parking bays being identified, the owner will be required to contribute a cash in lieu payment of not more than the equivalent of 30 bays. The Shire of Northam shall make the report available for public inspection for a minimum period of 2 weeks."

The approval of this development with a complete variation to the car parking requirements could have adverse policy implications.

Stakeholder Engagement / Consultation

Additional information was requested from the Applicant during the assessment process to confirm the proposed number of seats, which was used to calculate the required/additional car parking spaces for the proposed development.

Risk Implications

The main identified risk associated with this development, is the establishment of a precedent should Council decide to vary the car parking requirements of LPS6.

Standards risks associated with the conditional approval or refusal of all development applications are legal costs associated with the Applicant's right of appeal to the State Administrative Tribunal.

OFFICER'S COMMENT

The change of use of the subject tenancy from retail to a restaurant is consistent with the aim and objectives of the Commercial zone. The main issues for Council's consideration identified in the assessment of the application are – required car parking and potential amenity impacts from the proposed hours of operation.

Conditional approval of the application is being recommended. Standard advice notes will be imposed regarding environmental health and building approvals.

RECOMMENDATION / COUNCIL DECISION

Minute No: C.3305

Moved: Cr Mencshelyi Seconded: Cr Ryan

That Council resolve to approve the application (No. P18011) for development approval to change the use of Tenancy 27, Northam



Boulevard, 117 Fitzgerald Street, Northam to a restaurant as depicted on the approved plans, subject to the following conditions:

General conditions

- 1. The development hereby permitted must substantially commence within two (2) years from the date of this determination notice.
- 2. The development hereby permitted taking place in accordance with the stamped approved plans.

Conditions to be met prior to occupation

3. Disabled access facilities shall be provided to the restaurant to the satisfaction of the local government prior to commencement of the use.

Conditions requiring ongoing compliance

- 4. A maximum of 150 seats is permitted at any time.
- 5. Advertising signage associated with this development visible from a public place will require separate development approval.
- 6. Within 18 months of the shopping centre redevelopment being completed the owners shall, if requested by the Shire of Northam, commission a suitably qualified engineer to undertake, at the owner's full cost, an assessment of the traffic and parking requirements in respect of the shopping centre and in the case a shortfall of parking bays being identified, the owner will be required to contribute a cash in lieu payment of not more than the equivalent of 30 bays. The Shire of Northam shall make the report available for public inspection for a minimum period of 2 weeks.

Advice Note:

Note 1: Encourage the proponent to consider alfresco dining options.

CARRIED 8/0

Clarification was sought in relation to the advice note and whether this was necessary. The Chief Executive Officer that this has been included to support Council's CBD strategy, it was simply about bringing this potential opportunity to the notice of the proponent.

Debate was held around the motion:

Arguments for the motion:

• Cr Ryan – Raised that Council should be supporting its CBD strategy.

Arguments against the motion:

• Cr Pollard – Raised that there are 150 seats permitted and with a portion of these being located on the verge concerns were raised



in relation to access. Advised that he is happy for the proponent to make an application for alfresco dining in due course.

The Chief Executive Officer clarified that the proponent is still required to make an application through the normal process for alfresco dining. It was queried whether this could be granted under delegated authority. The Chief Executive Officer advised that delegated authority is granted to Officers, however if requested for this matter it would be presented back to Council for consideration.

Right of reply:

• Cr Ryan – Requested Council to support, advised it is an option for the proponent and is only seeking them to consider.

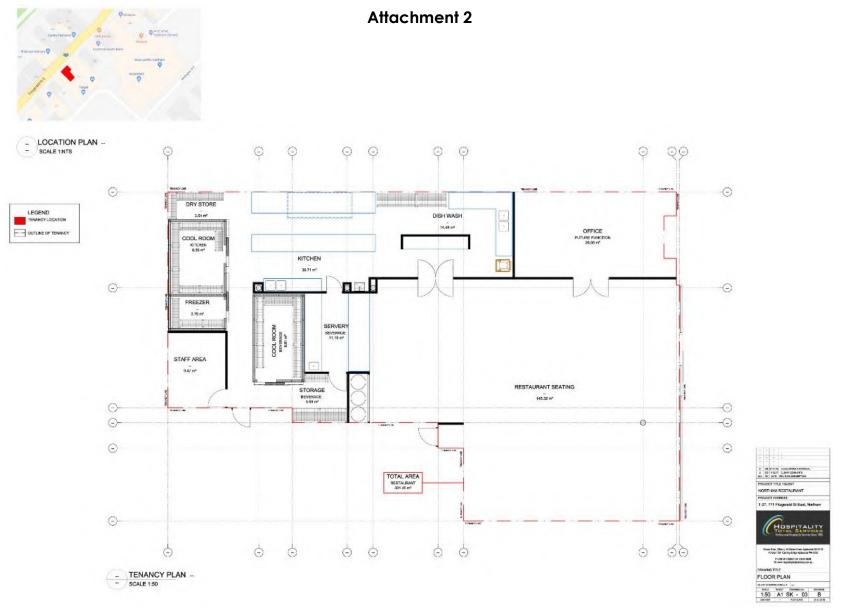
Cr Little returned to the Council Chambers at 6:32pm and the Shire President read aloud the decision of Council.



Attachment 1









Attachment 3

Hospitality Total Services (Aus) Pty Ltd A.B.N. 86 318 879 693 Email: admin@hospitalitytotalservices.com.au

Tel: +618 9316 8699
Fax: +618 9316 9699Foodservice Design &
Management Consultants
since 1992Office 2, Ground Floor, 48 Kishorn Road, Applecross WA 6153
PO Box 1154, Canning Bridge, Applecross WA 6153

Wednesday, 31 January 2018

Statutory Planning Co-ordinator Shire of Northam PO Box 613, Northam WA 6401

Attn: Planning Coordinator

Re: Change of Use DA – "Retail" to "Restaurant" use for Lot 2, Tenancy 27 Northam Boulevard, 171 Fitzgerald Street East, Northam WA 6401

We hereby provide the following submissions on behalf of Madeela Pty Ltd (The Applicant) with respect to the Change of Use Development Approval application for Lot 2, Tenancy 27 Northam Boulevard, 171 Fitzgerald Street East, Northam WA 6401.

We understand that the premise has a current permitted use of 'Retail; however 'Restaurant' is also a permitted use at this location as per previous communication with council. This application is to permit the 'Restaurant' manner of trade and improve and diversify the amenity in the locality, as outlined in this submission.


1. Background:

The Applicant's director, Mr Elance Fernando, is an experienced and respected hospitality business owner and operator in WA. The Applicant requires this Change of Use from "Retail" to "Restaurant" to permit patrons resorting to the premises to:

- Enjoy the food and beverage services for breakfast, lunch or dinner on the premises or to take-away,
- The option to choose from a Modern Australian selection of cuisines with an Indian twist,
- Enjoy a local safe and well managed intimate family friendly dining experience, and
- The option to purchase alcohol to enjoy on the licensed premises with a meal while seated at a dining table (subject to approval).

The Applicant notes that following approval of this change of use application, the Applicant will then apply to the Department of Racing Gaming and Liquor for a Restaurant Liquor Licence.

www.hospitalitytotalservices.com.au





2

Being a responsible and experienced hands on owner operator Mr Fernando will apply the following initiatives to the premises operating as a 'Restaurant':

- The premises to operate from 7am to 12 am daily,
- Tables and Chairs would be set up at all times,
- All patrons consuming alcohol must be seated.
- All staff will be RSA trained with an Approved Manager on premise at all times the premise is trading as a licensed restaurant,
- Persons who appear intoxicated will not be served alcohol and will be asked to leave the licensed premises,
- Juveniles will not be served alcohol at any time and will be monitored by staff.
- A strict Harm Minimisation Plan will be part of the Management Plan for the staff, management and patrons of the venue,
- No takeaway packaged liquor will be permitted,
- Smoking will not be permitted anywhere on the premises, and
- The premise, subject to approval, will not encourage the consumption of alcohol and will focus on the service of quality food at all times.

2. Car Parking:

We have been advised that there is ample onsite parking as part of the Northam Boulevard Shopping Centre.

3. Toilets:

Adjacent common toilets provided by the landlord will be available at all times the restaurant is trading.

4. Social Impact and Impact on the Neighbouring Amenity:

- Given the location of the premise, the manner of trade, and the strong management plan in place; the experienced operator believes that there will be no negative impact on the amenity,
- The change of use application to council will permit the applicant to provide a modern Food and Beverage amenity for local residents and workers in the locality,
- The harm minimisation conditions e.g. Food to be served with alcohol and patrons to be seated, will ensure that the premise operates in the public interest and no negative impact on the community, and
- No takeaway liquor will be permitted.

5. Proposed trading hours

• The premises would operate from 7am to 12am seven days a week as permitted by the Liquor Control Act 1988.

www.hospitalitytotalservices.com.au



6. Harm Minimisation Plan

- Staff will be trained in the Responsible Service of Alcohol and a stringent Harm Minimisation Plan will be in place to assist in the safe and controlled service of alcohol at the licenced premise.
- The Approved Manager of the licensee company will undertake a course in Liquor Licencing as required by the Department of Racing, Gaming and Liquor. An Approved Manager will be on the premise during all hours of trade as a licensed premise, and
- All queries or complaints will be handled by the Approved Manager immediately as outlined in the Harm Minimisation Plan.

7. Documents for Change of Use application:

Please find attached all relevant documents:

- 1. Application for Development Approval
- 2. DA submissions supporting the application
- 3. Layout and Tenancy Plan
- 4. Certificate of Title

8. Summary

Given that all planning requirements are met the responsible, the experienced Applicant requests with respect that this Change of Use application be approved under delegated authority at the earliest.

Should you require further information, please contact our office. We thank you for your time and attention.

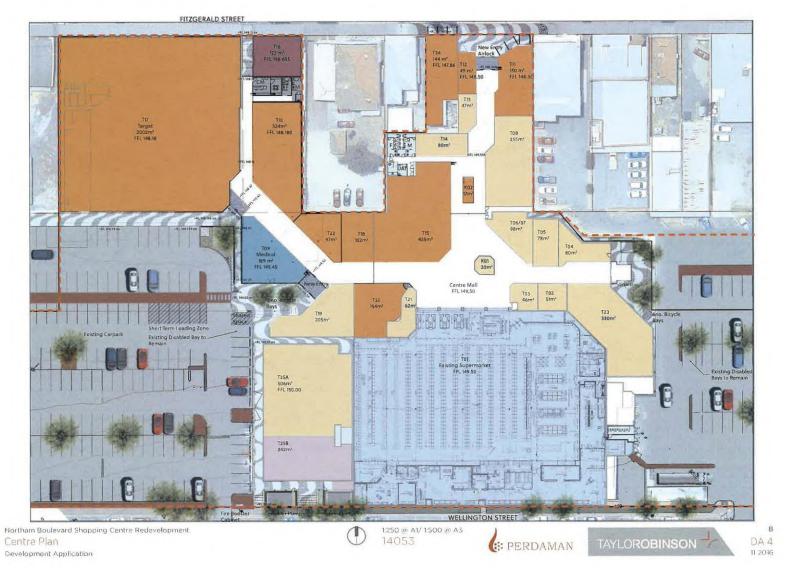
Yours in Hospitality

Abequeira

Mario Sequeira. G.C.CorpMgt, F.C.S.I. Director Hospitality Total Services (Aus) Pty Ltd on behalf of Madeela Pty Ltd

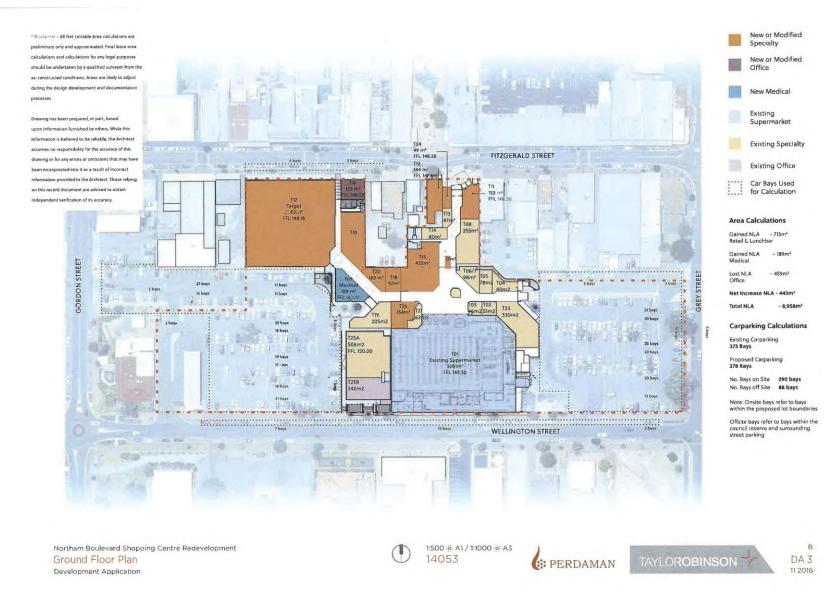


Original Approved Plans



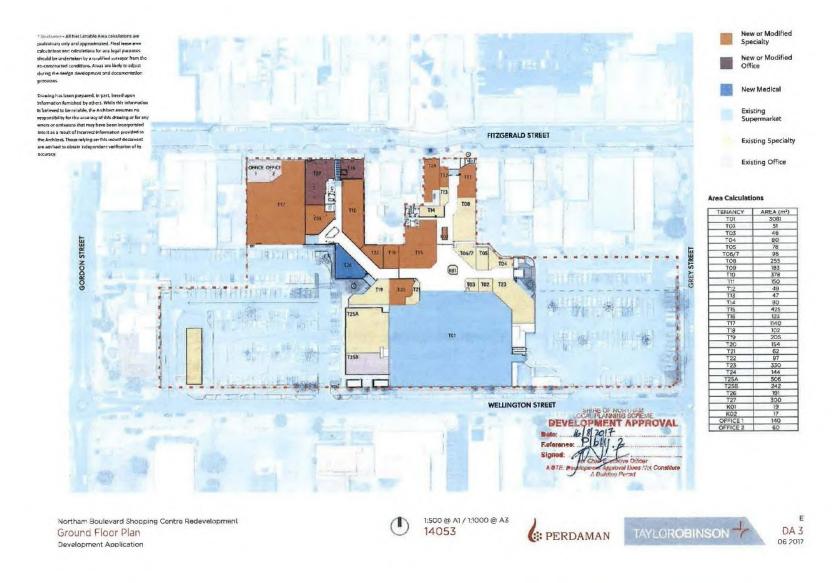




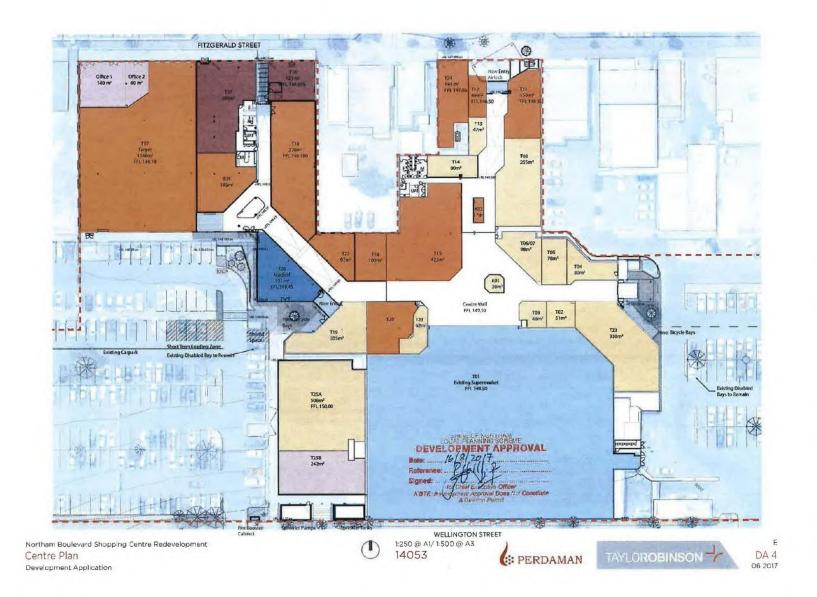




Revised Approved Plans











| 12.3.3 | Proposed Granny | Flat at 78 | Vivian St, | Grass Valley |
|--------|------------------------|------------|------------|--------------|
|--------|------------------------|------------|------------|--------------|

| Address: | Lot 68 (78) Vivian St, Grass Valley |
|----------------------|----------------------------------------|
| Owner: | Mr Neville Evans |
| File Reference: | A1670 / P17116 |
| Reporting Officer: | Jacky Jurmann |
| _ | Planning Consultant |
| Responsible Officer: | Chadd Hunt |
| | Executive Manager Development Services |
| Voting Requirement | Simple Majority |

BRIEF

Council is requested to consider an application for development approval to construct ancillary accommodation ('granny flat') at 78 Vivian Street, Grass Valley.

This application is being referred to Council for consideration due to proposed variations to the provisions of Local Planning Policy No. 13 – Ancillary Accommodation (LPP13) and staff do not have delegation to approve the variations.

An assessment of the application has been carried out taking into consideration the provisions of the Shire's Local Planning Scheme No. 6 (the Scheme), the Residential Design Codes (R-Codes) and LPP13.

ATTACHMENTS

Attachment 1: Location Plan.

Attachment 2: Site Plan, Architectural & Design Plans.

BACKGROUND / DETAILS

The subject property is located in the townsite area of Grass Valley and currently contains a dwelling and outbuilding (refer to Attachment 1 – Location Plan). The lot has an area of 1,820m² and adjoins a drainage reserve.

Under the provisions of the Northam Local Planning Scheme No. 6 the property is zoned Residential R10.

The application proposes to construct an ancillary dwelling with an overall area of 45.36m² on the north-western side of the existing dwelling 2.185 metres from the side and 9 metres from the front boundary, which is compliant with the provisions of the R-Codes.





CONSIDERATIONS

Strategic Community / Corporate Business Plan

<u>Objective P1:</u> Promote a diverse mix of development opportunities throughout the Shire.

<u>Strategy P1.1:</u> Ensure Council land use planning is in place and reflective of established objectives.

<u>Action:</u> Ensure that any proposed development will not have a detrimental impact on the amenity of an existing area.

Financial / Resource Implications

There are no financial or budgetary implications for the Shire in relation to the recommendations of this report.

Legislative Compliance

Shire of Northam Local Planning Scheme No. 6

Ancillary dwellings are a 'P' (permitted) use in the Scheme, which means that the use is permitted by the Scheme providing the use complies with the relevant development standards and the requirements of the Scheme.

The development application was assessed against the provisions of the Scheme and the R-Codes in regards to the 'Residential' zone. The proposed location and design of the ancillary accommodation complies with the provisions of the R-Codes being at least 7.5m from the front boundary, 1.5m from the side boundary and 6m from the rear boundary, and not exceeding 70m² in area.

The proposed ancillary dwelling complies with the relevant development standards and requirements of the Scheme and is therefore a permitted use.

<u>Planning and Development (Local Planning Schemes) Regulations 2015</u> The deemed provisions contained in Schedule 2 of the Regulations form part of the Northam Local Planning Scheme No. 6. In the event of any inconsistencies, the provisions of the Regulations prevail.

Relevant to this application is clause 61, which outlines development that is exempt from requiring approval. Sub-clause (d) provides for ancillary dwellings to be erected without development approval if they are not located on a heritage place or within a heritage precinct if the proposal complies with the R-Codes, which is the case in this circumstance.



Notwithstanding, the provisions of clause 61 (d), the site is identified as partially bushfire prone in the location of the proposed construction and therefore in accordance clause 78D, a bushfire attack level assessment is required to determine the level of risk. Although a Bushfire Report has not been submitted with the application, the property is only affected on the north-western boundary, so it can be assumed that the BAL will be less than 40 and can comply. This requirement triggers the development application. Compliance can be achieved through conditions of approval.

When considering applications for development approval, the local government is to have due regard to any matters considered relevant to the application as set out in Clause 67 of the deemed provisions for local planning schemes. The following matters are relevant to this application:

- "(a) The aims and provisions of this Scheme and any other local planning scheme operating within the Scheme area.
- (m) The compatibility of the development with its setting including the relationship of the development to development on adjoining land or on other land in the locality including, but not limited to, the likely effect of the height, bulk, scale, orientation and appearance of the development.
- (n) The amenity of the locality including the following (i) Environmental impacts of the development; (ii)The character of the locality; (iii) Social impacts of the development.
- (p) Whether adequate provision has been made for the landscaping of the land to which the application relates and whether any trees or other vegetation on the land should be preserved.
- (x) The impact of the development on the community as a whole notwithstanding the impact of the development on particular individuals.
- (zb) Any other planning consideration the local government considers appropriate."

<u>State Planning Policy 3.1 – Residential Design Codes</u>

As indicated earlier in this section, the location of the building complies with the provisions of the R-Codes.

In addition, the proposal complies with section 5.5.1 that specifically applies to ancillary dwellings. The lot is greater than 450m² in area; the area does not exceed 70m²; parking is provided; and all other relevant provisions that apply to single houses have been satisfied.

Local Planning Policy No. 13 – Ancillary Accommodation The proposal is generally consistent with the objectives of LPP13, which are to:



- Provide flexibility in providing accommodation opportunities to residents within the same lot to meet the needs of local residents;
- Minimise the potential for inappropriate residential development in rural areas, which could lead to fragmentation of rural zoned land;
- Minimise the potential for inappropriate residential development in the SCA 1 Avon and Mortlock Rivers Special Control Area; and
- Ensure that ancillary accommodation is provided, constructed and located in such a way as to minimise its impact on the amenity of the locality.

The ancillary dwelling meets the development standards contained in Table 1 of the Policy for the R10 density code. The building will be attached to the existing dwelling; is less than 70m² in area; and contains only one bedroom, living room, laundry and bathroom.

Notwithstanding compliance with the development standards in Table 1, clause 6.4 of the Policy does not permit ancillary accommodation to be constructed on land zoned Residential that is not able to be connected to a reticulated sewerage system. The subject property cannot be connected to a reticulated sewerage system.

With regards to clause 6.1 of the policy, it is a requirement that the appearance of the ancillary accommodation must be complementary in style to the existing dwelling. To this end, the existing dwelling is constructed of a light colored cladding with a metal pitched roof with an attached flat roof. The ancillary accommodation is proposed to be constructed of similar material with a flat roof, similar to the carport.

Under clause 6.1, it is stated that the Shire strongly prefers that all ancillary accommodation be contained under the existing roofline of the main dwelling. Otherwise, the building should be transportable and of a high design standard that is compatible with the surrounding development. The ancillary dwelling will be attached to the existing dwelling, similar to the carport.

Also under clause 6.1 of the policy, it is a requirement that all ancillary accommodation must be located behind the main dwelling or existing outbuilding or be sufficiently screen so as to not be visible from the street, or adjoining properties. The ancillary dwelling will be constructed setback from the alignment of the front verandah, essentially because the existing effluent disposal system had been constructed behind the existing dwelling.

Clause 6.2 of the policy requires a Section 70A notification to be placed on the Certificate of Title restricting the occupation of the ancillary dwelling. However these requirements were removed from the R-Codes recently. Where there is an inconsistency, the R-Codes prevail, and therefore the notification is not required.



Policy Implications

LPP13 applies to this proposal where development approval is required, which is triggered by the bushfire provisions.

The R-Codes do not prohibit the construction of ancillary dwellings on land that is not connected to a reticulated sewerage system, and therefore the LPP is consistent with the R-Codes. The R-Codes prevail in the event of any inconsistencies.

This Policy has been varied many times to accommodate the current needs of the community, which is not considered good or proper planning practice.

Additionally, some of the provisions of the LPP are inconsistent with the provisions of the R-Codes. The R-Codes are a State Planning Policy and therefore prevails over the policy to the extent of the inconsistencies.

A comprehensive review of LPP13 will be carried out to provide a better and clearer regulatory framework for ancillary accommodation in the Shire.

Stakeholder Engagement / Consultation

The development application was referred internally to the Shire's technical departments (Building Services, Engineering Services and Health & Environmental Services). Comments received have been reflected in the Officer's Recommendation.

Risk Implications

There are no risk implications for the Shire in relation to the recommendations of this Report.

OFFICER'S COMMENT

A detailed assessment of the proposed development inspection, has been completed with Officers concluding that the proposed ancillary accommodation, although inconsistent with Local Planning Policy No. 13, meets the provisions of the Northam Local Planning Scheme No. 6, the Residential Design Codes and the Deemed Provisions, and is therefore recommended for approval.



RECOMMENDATION / COUNCIL DECISION

Minute No: C.3306

Moved: Cr Ryan Seconded: Cr Della

That Council approve the development application for the construction of ancillary accommodation at Lot 68 (78) Vivian Street, Northam (Application P17116) in accordance with the provisions of the Shire of Northam Local Planning Scheme No. 6, subject to the following conditions:

GENERAL CONDITIONS

- 1. The development hereby permitted must be substantially commenced within two (2) years from the date of determination.
- 2. The development hereby permitted taking place in accordance with the stamped approved plans.
- 3. The stormwater shall be discharged in a manner so that there is no discharge onto the adjoining properties to the satisfaction of the local government.
- 4. The appearance of the ancillary accommodation shall be maintained to a high standard and have an external appearance that is generally consistent with the main dwelling.

CONDITIONS TO BE MET PRIOR TO COMMENCEMENT OF THE DEVELOPMENT

5. A Bushfire Assessment Report shall be prepared by a suitably qualified person and shall be submitted for approval of the local government prior to the commencement of any works.

CONDITIONS TO BE MET PRIOR TO OCCUPATION OF THE DEVELOPMENT

- 6. Prior to occupation, the development hereby permitted shall be connected to an approved effluent disposal system.
- 7. The recommendations of the Bushfire Assessment Report shall be implemented prior to occupation. Evidence of the implementation shall be submitted to the local government.

CARRIED 9/0

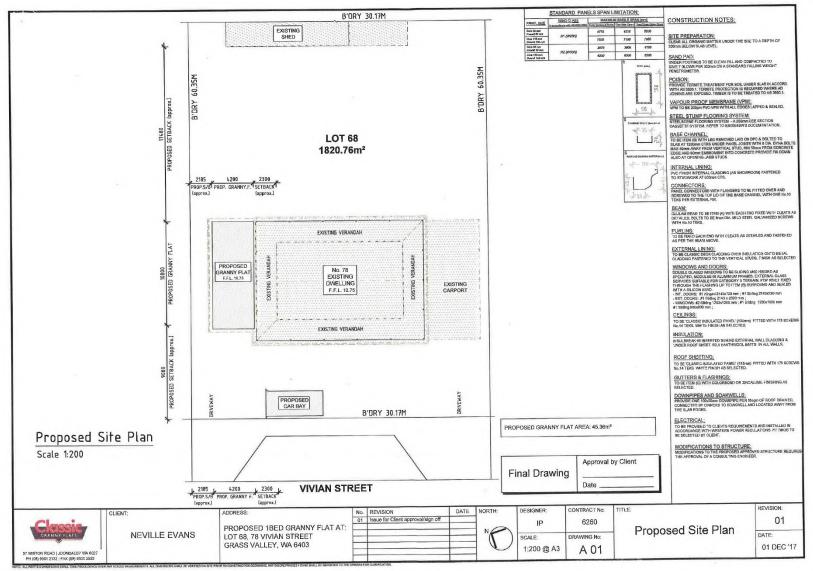


Attachment 1

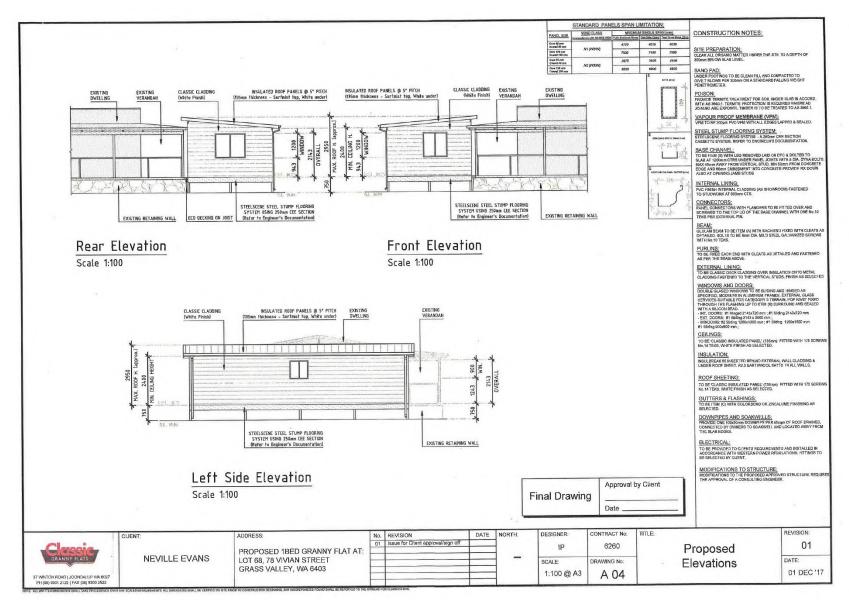






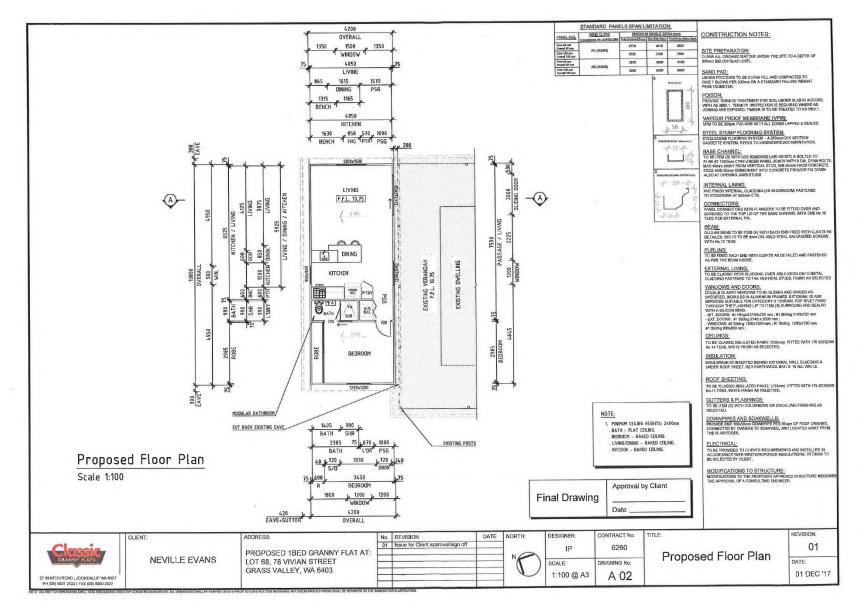






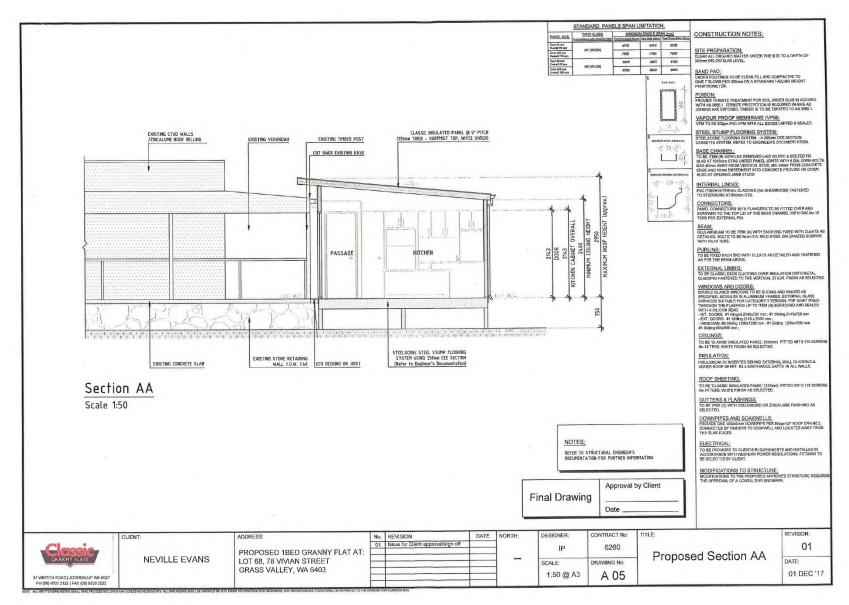




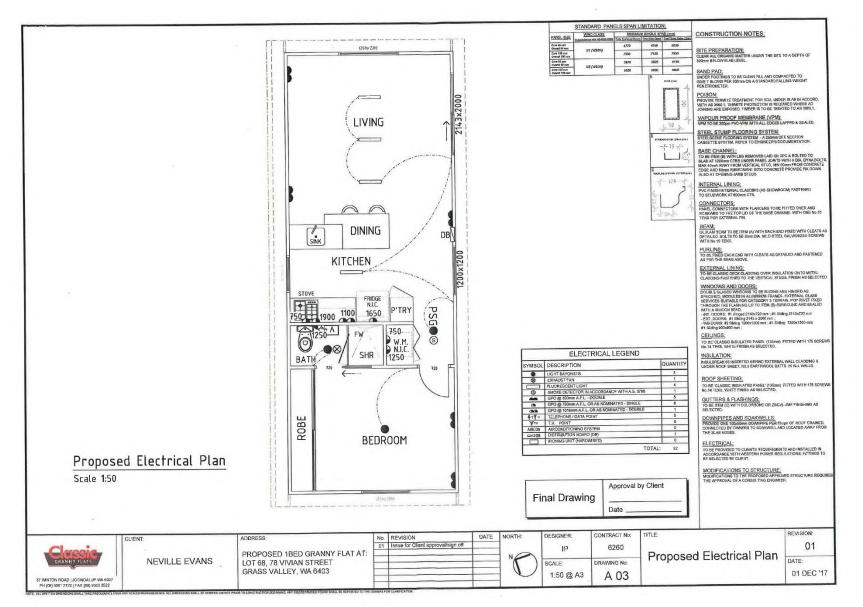














12.3.4 Application for Development Approval for Extensions to a Non-Conforming Use ('Single house') at Lot 87 (53) Hovea Crescent, Wundowie

| Address: | 53 Hovea Crescent, Wundowie |
|----------------------|----------------------------------------|
| Owner: | RSH No.1 Pty Ltd |
| File Reference: | A154/P18018 |
| Reporting Officer: | Benjamin Robins |
| | Planning Officer |
| Responsible Officer: | Chadd Hunt |
| | Executive Manager Development Services |
| Voting Requirement | Simple Majority |

BRIEF

Council is considering an application regarding renovations and extensions to a non-conforming use.

The property is presently zoned 'Commercial' and the applicant has submitted a proposal for the extension of a 'Single house' which was permitted under the prior 'Residential' zoning. Within the 'Residential' zone, a single house is 'P-Permitted'; while within the 'Commercial' zone, a single house is 'X - Not Permitted'. The non-conforming use is existing and forms a continuation of a non-conforming use ('Single house').

ATTACHMENTS

Attachment 1: Location Plan.

Attachment 2: Present Zoning.

Attachment 3: Development Plans.

BACKGROUND / DETAILS

53 (Lot 87) Hovea Crescent is presently zoned 'Commercial'. The property contains an existing single house, to which a Development Application has been submitted seeking approval for renovations and extensions to the single house.

As the property was previously zoned 'Residential' and is presently 'Commercial', it is considered an application for the extension of a nonconforming use. Such an application is made as the use 'Single House' was previously a permitted use in the 'Residential' zone and is not permitted within the present 'Commercial' zoning.





The proposal consists as follows:

- 1. Existing House Renovations
- 2. Proposed Carport 6m x 6m = 36m²~
- 3. Proposed Shed $4m \times 4.5m = 18m^2$ ~
- 4. Proposed Patio $3m \times 3m = 9m^2 \sim$
- 5. Proposed Bedrooms/Bathroom (Addition) 3.75m x 10.63m = 39.8m²

The single house presently features dimensions of 8.2m x 10.63m = 87m²~

CONSIDERATIONS

Strategic Community / Corporate Business Plan

Theme Area 1: Economic Growth.

Outcome 1.1: The Shire of Northam is an attractive investment destination for a variety of economic sectors.

Financial / Resource Implications

N/A.

Legislative Compliance

Under the Shire of Northam Local Planning Scheme No.6, the following provisions are made under Clause 3.8 & 3.9:

CI3.8:

Except as otherwise provided in the Scheme, no provision of the Scheme is to be taken to prevent:

- a) The continued use of any land for the purpose for which it was being lawfully used immediately prior to the Gazettal date;
- b) The carrying out of any development on land for which, immediately prior to the Gazettal date, an approval or approvals, lawfully required to authorise the development to be carried out, were duly obtained and are current; or
- c) Subject to clause 80 of the deemed provisions, the continued display of advertisements which were lawfully erected, placed or displayed prior to the Gazettal date.

Note: "Land" has the same meaning as in the Planning Act and includes houses, buildings and other works and structures.

Cl3.9:

<u>CI3.9.1:</u> A person must not –

a) Alter or extend a non-conforming use;

- b) Erect, alter or extend a building used in conjunction with or in furtherance of a non-conforming use; or
- c) Change the use of land from a non-conforming use to another nonconforming use,



Without first having applied for and obtained development approval under the Scheme.

<u>Cl3.9.2:</u> An application for development approval under this clause is to be advertised in accordance with Clause 64 of the deemed provisions.

<u>Cl3.9.3</u>: Where an application is for a change of use from an existing nonconforming use to another non-conforming use, the local government is not to grant its development approval unless the proposed use is less detrimental to the amenity of the locality than the existing non-conforming use and is, in the opinion of the local government, closer to the intended purpose of the zone.

The proposal is consistent with Clauses 3.91 & 3.9.2 and seeks the relevant approvals from the Shire of Northam.

Policy Implications

The proposal consists of the continuation of a non-conforming use, no precedent is set on the basis of a determination as each proposal is required to be assessed on a case-by-case basis.

Stakeholder Engagement / Consultation

The proposal was advertised as per Local Planning Policy No 20 to adjoining landowners for 14 days between 27/2/2018 to 13/3/2018. No submissions have been received.

Risk Implications

Nil.

OFFICER'S COMMENT

Boronia Avenue remains the commercial core of the Wundowie Townsite, and the zoning on Hovea Crescent was designated 'Commercial' in response to a longer term requirement for additional zoned commercial space.

Lots located on Hovea Crescent for the majority still contain 'Single houses', and therefore the extension to the existing single house is appropriate. While it is a recognised extension to a non-conforming use, the proposed development is not detrimental to the function of lots in the proximity to the proposal as these continue to be 'Residential' in the lands use.

The proposed extensions to the single house retains appropriate setbacks to lot boundaries as per 'Commercial' zone requirements and the applicable provisions of the Residential Design Codes/R-Code Setbacks if the proposal where to be assessed as 'Residential' zoned land (regarding the extensions).

It should be understood that if the proposal were to be assessed against the deemed provisions of the Planning and Development (Local Planning



Scheme) Regulations 2015 that the proposed extensions would be otherwise exempt from development approval.

With respect to the outbuilding proposed on the property, it meets the deemed to comply requirements as assessed under Local Planning Policy 23 – Outbuilding in the Residential & Mixed Use Zones.

Approval is recommended as the proposal is consistent with the provisions of the Shire of Northam Local Planning Scheme No.6 regarding the extensions to non-conforming uses under Clause 3.9.1 & 3.9.2.

RECOMMENDATION / COUNCIL DECISION

Minute No: C.3307

Moved: Cr Little Seconded: Cr Mencshelyi

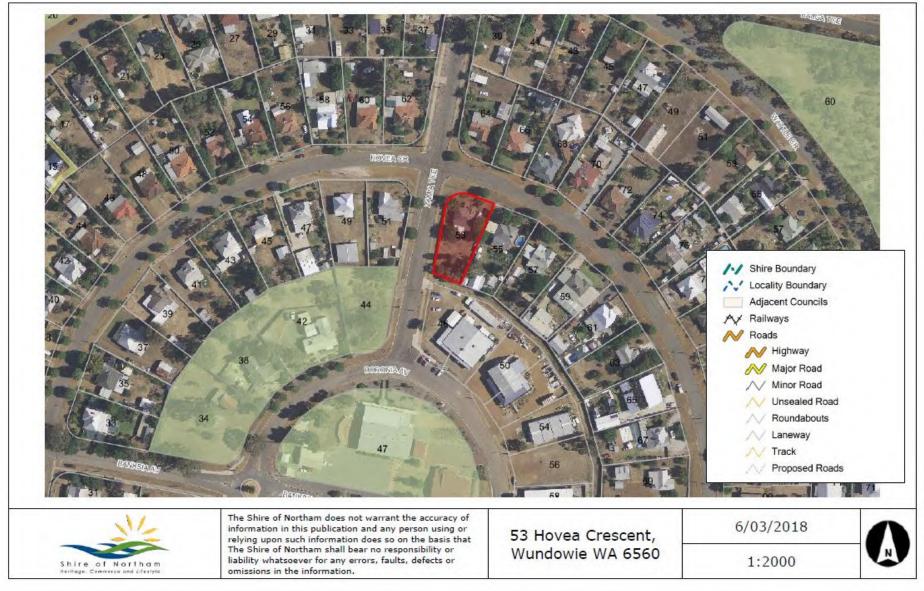
That Council resolves to approve the extensions to the non-conforming use (Single House) at 53 Hovea Crescent, as depicted on the approved plans, subject to the following conditions:

- 1. The development hereby permitted must substantially commence within two (2) years from the date of this determination notice.
- 2. The development hereby permitted taking place in accordance with the approved plans.
- 3. The stormwater shall be discharged in a manner so that there is no discharge onto the adjoining properties to the satisfaction of the local government.
- 4. Use of the outbuilding shall be for domestic purposes only.
- 5. The walls and roof of the outbuilding are not permitted to be clad in zincalume or similar highly reflective materials.

CARRIED 9/0



Attachment 1

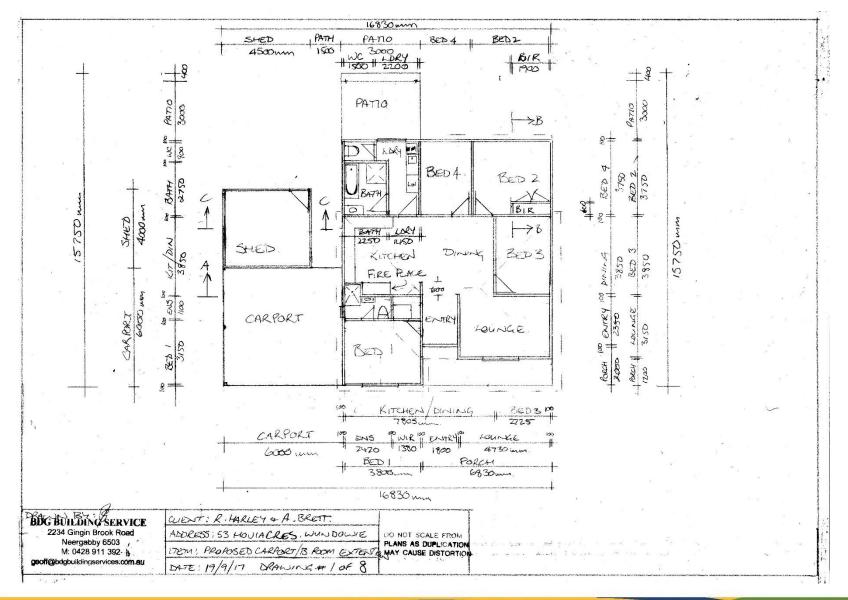




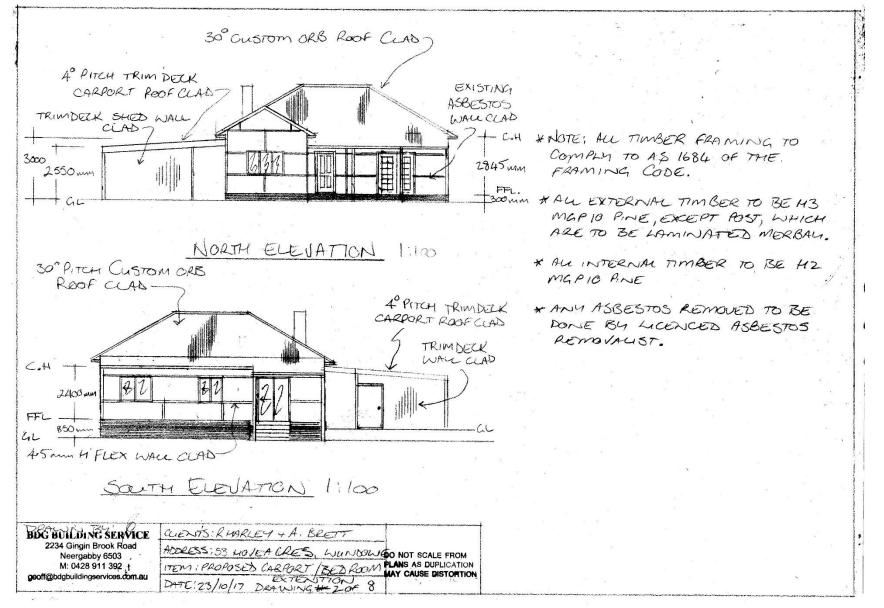
Attachment 2 49 68 5 ##### 70 R20/30 74 49 51 47 53 45 ZAMIA TOF 55 /·/ Shire Boundary 57 A Locality Boundary Adjacent Councils A Railways N Roads 59 N Highway Najor Road / Minor Road 46 / Unsealed Road A Roundabouts ∧ Laneway / Track 50 A Proposed Roads BORONIA AV The Shire of Northam does not warrant the accuracy of 6/03/2018 information in this publication and any person using or 53 Hovea Crescent, relying upon such information does so on the basis that The Shire of Northam shall bear no responsibility or Wundowie WA 6560 1:1000 liability whatsoever for any errors, faults, defects or Shire of Northam omissions in the information. Heritage. Commerce and Lifestyle



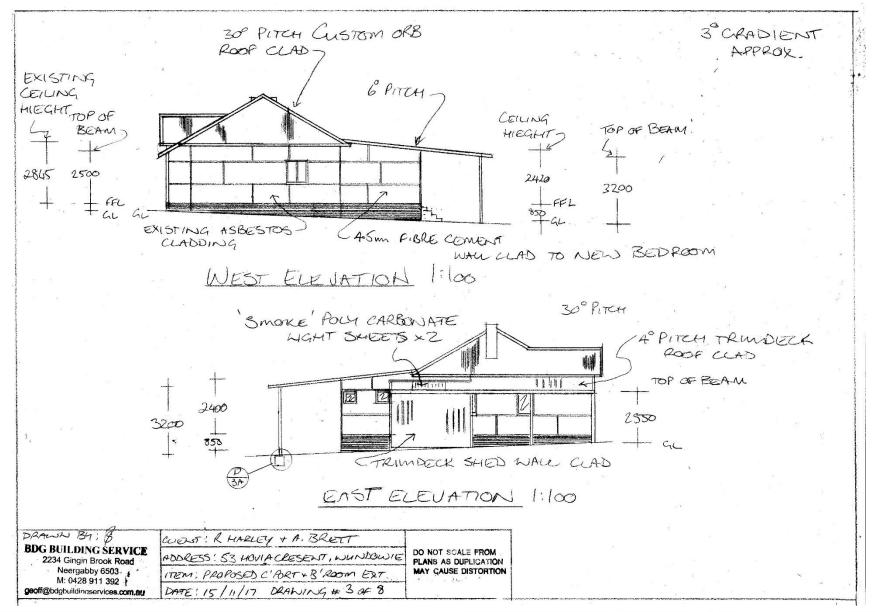
Attachment 3



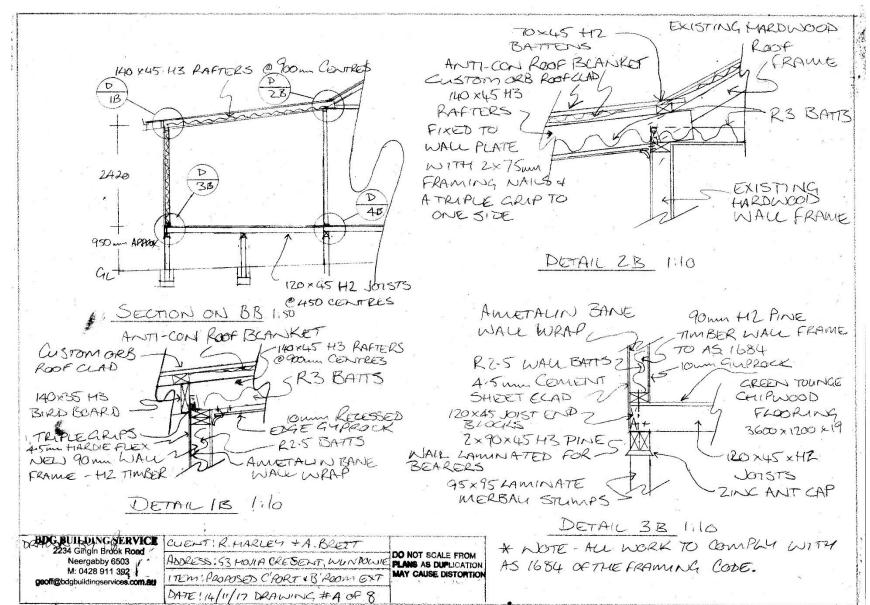




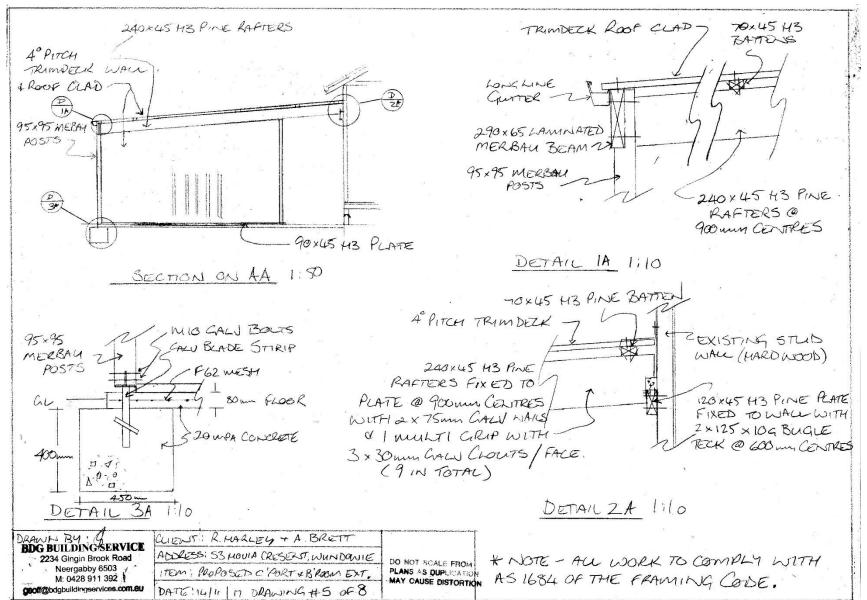




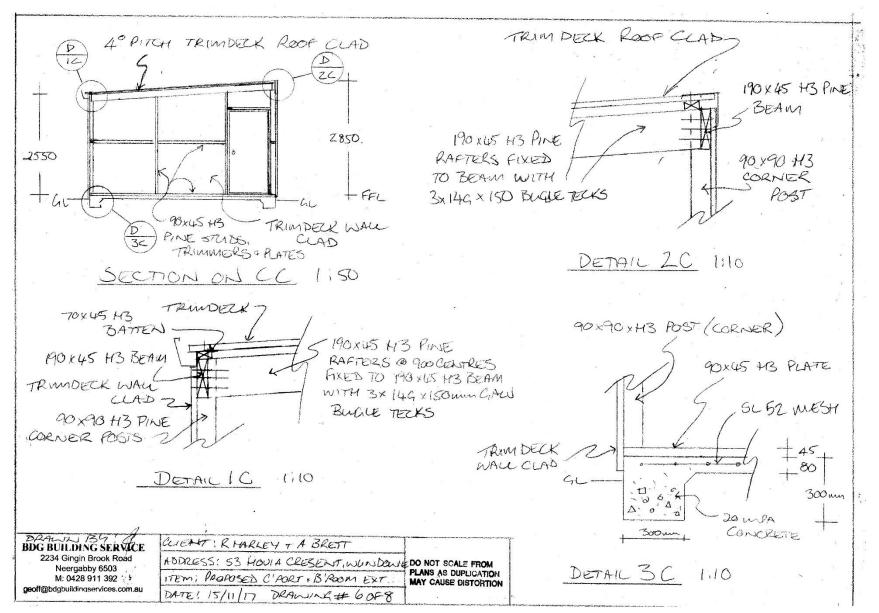




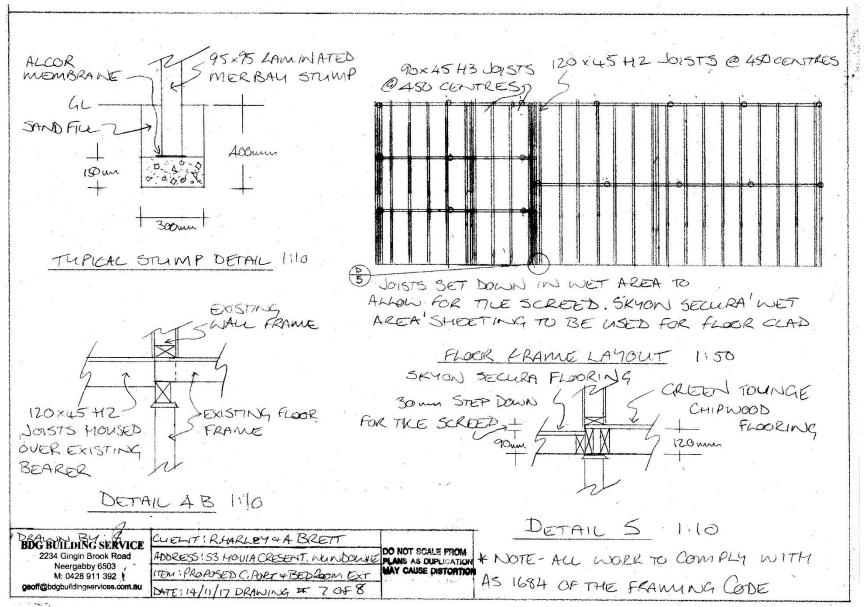




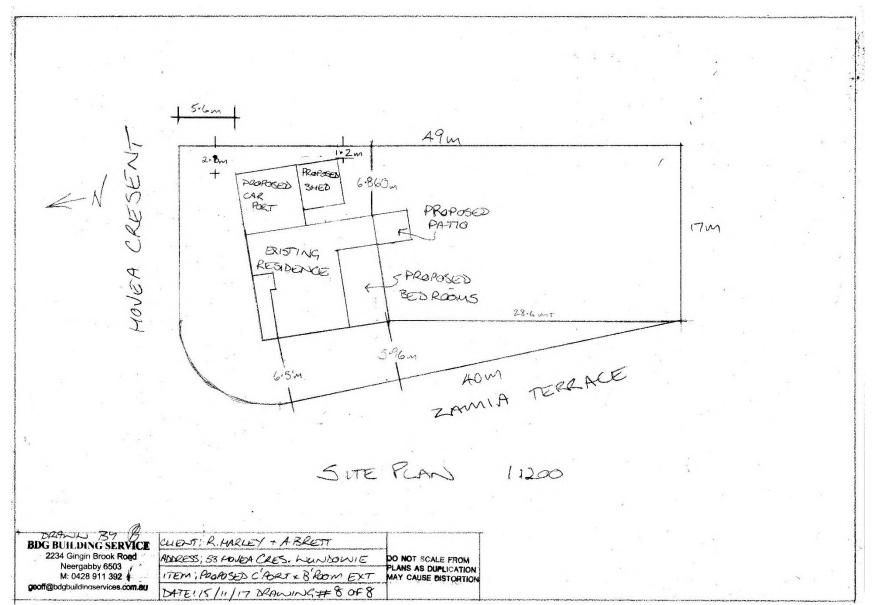














12.4 CORPORATE SERVICES

Cr C L Davidson declared a "Proximity" interest in item 12.4.1 - Accounts & Statements of Accounts – February 2018 as invoice 782 for gate located next to 16 and 19 Brown Road which is currently owned by him and next to his two properties.

Although a proximity interest is declared, Cr Davidson is not required to leave the meeting and can participate under section 5.63 of the Local Government Act 1995 and S21 (b) Local Government (Administration) Regulations.

12.4.1 Accounts & Statements of Accounts – February 2018

| Address: | N/A |
|----------------------|--------------------------------------|
| Owner: | N/A |
| File Reference: | 2.1.3.4 |
| Reporting Officer: | Creditors Officer |
| _ | Kathy Scholz |
| Responsible Officer: | Colin Young |
| | Executive Manager Corporate Services |
| Voting Requirement | Simple Majority |

BRIEF

For Council to receive the accounts for the period from 1st February 2018 to 28th February 2018.

ATTACHMENTS

Attachment 1: Accounts & Statements of Accounts – February 2018.

Attachment 2: Declaration.

BACKGROUND / DETAILS

The reporting of monthly financial information is a requirement under section 6.4 of the Local Government Act 1995, and Regulation 34 of the Local Government (Financial Management) Regulations.

Pursuant to Financial Management Regulation 13, a list of payments made from Municipal and Trust accounts is required to be presented to Council on a periodical basis. These details are included as Attachment 1. In accordance with Financial Management Regulation 12, the Chief Executive Officer has delegated authority to make these payments.



CONSIDERATIONS

Strategic Community / Corporate Business Plan

Theme Area 6: Governance & Leadership.

Outcome 6.3: The Shire of Northam council is a sustainable, responsive, innovative and transparent organisation.

Financial / Resource Implications

Payments of accounts are in accordance with Council's 2017/18 Budget.

Legislative Compliance

Section 6.4 of the Local Government Act Financial Management Regulations 2007 9 Section 6.26(2)(g) of the Local Government Act 1995

Policy Implications

Nil.

Stakeholder Engagement / Consultation N/A.

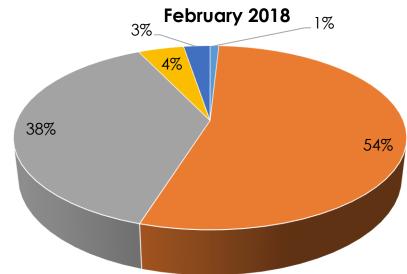
Risk Implications Nil.

OFFICER'S COMMENT

The matter of Council 'supporting local business' has been raised over a long period. To assist in providing a greater understanding of the purchasing patterns of the Shire of Northam, the following graph summarises the payments made locally for the month of February 2018;







- Staff Expenses
- Purchased from Shire of Northam Businesses or Inviduals
- No Organsiation or Business in Shire of Northam that can offer service requied
- Purchase from Businesses or Inviduals outside Shire of Northam
- Contract has gone to Tender

RECOMMENDATION / COUNCIL DECISION

Minute No: C.3308

Moved: Cr Ryan Seconded: Cr Mencshelyi

That Council endorse the payments for the period 1st February 2018 to 28th February 2018, as listed, which have been made in accordance with the delegated authority reference number (M/F/F/Regs LGA 1995 \$5.42).

CARRIED 9/0



Date: 01/03/2018



USER: Kathy Scholz

Attachment 1

| | :10:34AM | | Shire of Northam | | GE: 1 | 01Z |
|-------------------|-------------|--------------------------------------------|----------------------------------------------------------------------------------------------------------------------|--------------|---------------|------------|
| Cheque /EFT No | Date | Name | Invoice Description | Bank Code | INV Amount | Amount |
| 2036 | 15/02/2018 | LEANNE MOODY | BOND RETURNED AFTER FUNCTION BOOKING NUMBER 3305 | 2 | | 100.00 |
| INV T1032 | 15/02/2018 | LEANNE MOODY | BOND RETURNED AFTER FUNCTION BOOKING NUMBER 3305 | 2 | 100.00 | |
| 2037 | 15/02/2018 | SHIRE OF CHITTERING | WITHDRAWL FROM AVON REGIONAL ORGANISATION OF COUNCILS INV 12271 | 2 | -1.0.1 | 16,554.00 |
| INV T957 | 15/02/2018 | SHIRE OF CHITTERING | WITHDRAWL FROM A VON REGIONAL ORGANISATION OF COUNCILS INV 12271 | 2 | 16,554.00 | |
| 2038 | 15/02/2018 | SHIRE OF NORTHAM | COLLECTION OF BSL FEES ON BEHALF OF THE CONSTRUCTION TRAINING FUND FOR THE MONTH OF JANUARY 2018. | 2 | | 156.25 |
| INV T994 | 15/02/2018 | SHIRE OF NORTHAM | PAYMENT FOR COLLECTION OF BCITF FEES ON BEHALF OF THE CONSTRUCTION TRAINING FUND FOR THE MONTH OF JANUARY 2018 | 2 | 41.25 | |
| INV T995 | 15/02/2018 | SHIRE OF NORTHAM | COLLECTION OF BSL FEES ON BEHALF OF THE CONSTRUCTION TRAINING FUND FOR THE MONTH OF JANUARY 2018. | 2 | 115.00 | |
| EFT28889 | 02/02/2018 | BOC LIMITED | CHEMICALS FOR ASSORTED SHIRE PROPERTIES FOR THE PERIOD 29/10/2017 TO 27/11/2017. | 1 | 6.1 | 133.12 |
| INV 4017939 | 328/11/2017 | BOC LIMITED | CHEMICALS FOR ASSORTED SHIRE PROPERTIES FOR THE PERIOD 29/10/2017 TO 27/11/2017. | 1 | 133.12 | |
| EFT28890 | 02/02/2018 | BUBBLES & SUDS LAUNDRETTE | CLEANING OF CURTAINS FOR GRASS VALLEY HALL. | 1 | | 1,500.00 |
| INV INV-032 | 806/01/2018 | BUBBLES & SUDS LAUNDRETTE | CLEANING OF CURTAINS FOR GRASS VALLEY HALL. | 1 | 1,500.00 | |
| EFT28891 | 02/02/2018 | COLIN EVAN WHISSON | 4 X 45 MIN SETS FOR ANOTHER FINE MESS FOR 2018 AUSTRALIA DAY CELEBRATIONS | 1 | | 1,800.00 |
| INV 2018012 | 628/01/2018 | COLIN EVAN WHISSON | 4 X 45 MIN SETS FOR ANOTHER FINE MESS FOR 2018 AUSTRALIA DAY CELEBRATIONS | 1 | 1,800.00 | |
| EFT28892 | 02/02/2018 | DEPARTMENT OF PLANNING LANDS & HERITAGE | PURCHASE OF A13246 FOR PEDERMAN CARPARK FROM LANDGATE. PART LOT 426 | 1 | | 175,000.00 |
| INV PART L | C29/08/2017 | DEPARTMENT OF PLANNING LANDS & HERITAGE | PURCHASE OF A13246 FOR PEDERMAN CARPARK FROM LANDGATE. PART LOT 426 | 1 | 175,000.00 | |





Shire of Northam

USER: Kathy Scholz PAGE: 2

| Cheque /EFT No | Date | Name | Invoice Description | Bank Code | INV Amount | Amount |
|-------------------|-------------|---------------------------------|-------------------------------------------------------------------------------------------------|--------------|---------------|----------|
| EFT28893 | 02/02/2018 | SKYWORKS WA PTY LTD | WORKING AT THE SHIRE OF NORTHAM VIDEO. | 1 | | 2,893.00 |
| INV 0128 | 19/12/2017 | SKYWORKS WA PTY LTD | WORKING AT THE SHIRE OF NORTHAM VIDEO. | 1 | 1,804.00 | |
| INV 0127 | 11/12/2017 | SKYWORKS WA PTY LTD | 2017 CHRISTMAS ON FITZGERALD VIDEO. | 1 | 1,089.00 | |
| EFT28894 | 02/02/2018 | WEATHERWORKS AUSTRALIA | SUPPLY & DELIVERY OF 2 X WINDSOCK 1.2M X 35CM | 1 | | 1,083.50 |
| INV 221217 | 22/12/2017 | WEATHERWORKS AUSTRALIA | MOUTH C/W SS EYELETS. SUPPLY & DELIVERY OF 1 X WINDSOCK 1.2M X 35CM MOUTH C/W SS EYELETS. | 1 | 192.50 | |
| INV 090118 | 09/01/2018 | WEATHERWORKS AUSTRALIA | SUPPLY & DELIVERY OF 2 X WINDSOCK 1.2M X 35CM MOUTH C/W SS EYELETS. | 1 | 891.00 | |
| EFT28895 | 02/02/2018 | ATTILA JOHN MENCSHELYI | COUNCILLOR PAYMENTS FOR JANUARY 2018 | 1 | | 1,905.73 |
| INV JANUAI | R31/01/2018 | ATTILA JOHN MENCSHELYI | COUNCILLOR PAYMENTS FOR JANUARY 2018 | | 1,905.73 | |
| EFT28896 | 02/02/2018 | BROOKLANDS SUPER PTY LTD | COUNCILLOR PAYMENTS FOR JANUARY 2018 | 1 | | 1,500.00 |
| INV JANUAJ | R31/01/2018 | BROOKLANDS SUPER PTY LTD | COUNCILLOR PAYMENTS FOR JANUARY 2018 | | 1,500.00 | |
| EFT28897 | 02/02/2018 | CARL PHILLIP DELLA | COUNCILLOR PAYMENTS FOR JANUARY 2018 | 1 | | 1,905.73 |
| INV JANUAI | R31/01/2018 | CARL PHILLIP DELLA | COUNCILLOR PAYMENTS FOR JANUARY 2018 | | 1,905.73 | |
| EFT28898 | 02/02/2018 | CHRIS DAVIDSON | COUNCILLOR PAYMENTS JANUARY 2018 | 1 | 1.00 | 2,085.55 |
| INV JANUAI | R31/01/2018 | CHRIS DAVIDSON | COUNCILLOR PAYMENTS JANUARY 2018 | | 2,085.55 | |
| EFT28899 | 02/02/2018 | CHRISTOPHER RICHARD ANTONIO | COUNCILLOR PAYMENTS JANUARY 2018 | 1 | | 4,742.96 |
| INV JANUAI | R31/01/2018 | CHRISTOPHER RICHARD ANTONIO | COUNCILLOR PAYMENTS JANUARY 2018 | | 4,742.96 | |
| EFT28900 | 02/02/2018 | JOHN PROUD | COUNCILLOR PAYMENTS JANUARY 2018 | 1 | | 1,905.73 |
| INV JANUAI | R31/01/2018 | JOHN PROUD | COUNCILLOR PAYMENTS JANUARY 2018 | | 1,905.73 | |
| EFT28901 | 02/02/2018 | JULIE ELLEN GREENFIELD WILLIAMS | COUNCILLOR PAYMENTS JANUARY 2018 | 1 | | 1,985.65 |
| INV JANUAJ | R31/01/2018 | JULIE ELLEN GREENFIELD WILLIAMS | COUNCILLOR PAYMENTS JANUARY 2018 | | 1,985.65 | |
| EFT28902 | 02/02/2018 | MICHAEL PATRICK RYAN | COUNCILLOR PAYMENTS FOR JANUARY 2018 | 1 | | 2,843.23 |
| | | | | | | |





USER: Kathy Scholz PAGE: 3

| Cheque /EFT No | Date | Name | Invoice Description | Bank Code | INV Amount | Amount |
|-------------------|--------------|-------------------------|---------------------------------------------------------------------------------------------------------------------------------|--------------|---------------|----------|
| INV JANUAI | R31/01/2018 | MICHAEL PATRICK RYAN | COUNCILLOR PAYMENTS FOR JANUARY 2018 | | 2,843.23 | |
| EFT28903 | 02/02/2018 | ROBERT WAYNE TINETTI | COUNCILLOR PAYMENTS JANUARY 2018 | 1 | | 1,905.73 |
| INV JANUAI | R31/01/2018 | ROBERT WAYNE TINETTI | COUNCILLOR PAYMENTS JANUARY 2018 | | 1,905.73 | |
| EFT28904 | 02/02/2018 | STEVEN BRUCE POLLARD | COUNCILLOR PAYMENTS JANUARY 2018 | 1 | | 1,905.73 |
| INV JANUAI | R31/01/2018 | STEVEN BRUCE POLLARD | COUNCILLOR PAYMENTS JANUARY 2018 | | 1,905.73 | |
| EFT28905 | 02/02/2018 | TERRY MATTHEW LITTLE | COUNCILLOR PAYMENTS JANUARY 2018 | 1 | | 2,012.29 |
| INV JANUAI | R31/01/2018 | TERRY MATTHEW LITTLE | COUNCILLOR PAYMENTS JANUARY 2018 | | 2,012.29 | |
| EFT28906 | 09/02/2018 | A COUNTRY PRACTICE | CAT STERILISATION - VOUCHER | 1 | | 950.00 |
| INV M12945 | 7.29/01/2018 | A COUNTRY PRACTICE | CAT STERILISATION - VOUCHER | 1 | 950.00 | |
| EFT28907 | 09/02/2018 | ALLERDING & ASSOCIATES | LEGAL COST REGARDING LOT 10(425) EADINE ROAD | 1 | | 1,605.76 |
| INV NOR EA | AI28/11/2017 | ALLERDING & ASSOCIATES | CLACKLINE. LEGAL COST REGARDING LOT 10(425) EADINE ROAD CLACKLINE. | 1 | 1,605.76 | |
| EFT28908 | 09/02/2018 | ALLPUMPS & WATERBORING | POOL AERATORS. EXTRA MAINTENANCE REPAIR | 1 | | 9,641.50 |
| INV W853A | 30/01/2018 | ALLPUMPS & WATERBORING | WORKS AND INSTALLATION OF EXTRA SCREENS. POOL AERATORS. EXTRA MAINTENANCE REPAIR WORKS AND INSTALLATION OF EXTRA SCREENS. | 1 | 5,241.50 | |
| INV W853 | 30/01/2018 | ALLPUMPS & WATERBORING | OWN POOL AERATORS. ANNUAL SERVICE OF BOTH | 1 | 4,400.00 | |
| EFT28909 | 09/02/2018 | ANDY'S PLUMBING SERVICE | AERODROME TOILET BLOCK. PATCH HOLES AND JOINS IN SEPTIC TANK LIDS. | 1 | | 4,719.00 |
| INV A17855 | 23/01/2018 | ANDY'S PLUMBING SERVICE | MORBY COTTAGE. REPAIR WATERLEAK UNDER BASIN. CONCRETE AROUND PIPEWORK. | 1 | 693.00 | |
| INV A17873 | 29/01/2018 | ANDY'S PLUMBING SERVICE | CARAVAN DUMP POINT. UNBLOCK DRAIN DUE EMPYING SLOWLY. | 1 | 302.50 | |
| INV A17874 | 29/01/2018 | ANDY'S PLUMBING SERVICE | AERODROME TOILET BLOCK. PATCH HOLES AND JOINS IN SEPTIC TANK LIDS. | 1 | 1,650.00 | |
| INV A17877 | 29/01/2018 | ANDY'S PLUMBING SERVICE | ADMIN BUILDING. REPAR LEAKING FIRE HOSE COPPER PIPE. | 1 | 360.25 | |





USER: Kathy Scholz PAGE: 4

| Cheque /EFT No | Date | Name | Invoice Description | Bank Code | INV Amount | Amount |
|-------------------|--------------|-----------------------------------|--------------------------------------------------------------------------------------------------------------------------------|--------------|---------------|-----------|
| INV A17876 | 29/01/2018 | ANDY'S PLUMBING SERVICE | BERNARD PARK TOILETS. UNBLOCK 3 X MALE TOILETS. | 1 | 367.95 | |
| INV A17875 | 29/01/2018 | ANDY'S PLUMBING SERVICE | BERNARD PARK TOILETS. UNBLOCK PARENTS ROOM TOILETS. | 1 | 720.50 | |
| INV A17879 | 30/01/2018 | ANDY'S PLUMBING SERVICE | APEX PARK TOILETS. REPLACE VANDALISED PLUMBING PIPES. | 1 | 624.80 | |
| EFT28910 | 09/02/2018 | AUSTRALIAN SERVICES UNION | Payroll deductions | 1 | | 27.45 |
| INV DEDUC | Г06/02/2018 | AUSTRALIAN SERVICES UNION | Payroll deductions | | 27.45 | |
| EFT28911 | 09/02/2018 | AUSTRALIAN TAXATION OFFICE - PAYG | PAYG PAY RUN WEEK END 6/2/2018 & INTERIM PAY | 1 | | 60,382.00 |
| INV PAYG 6 | 206/02/2018 | AUSTRALIAN TAXATION OFFICE - PAYG | 25/01/2018, & INTERIM PAY 31/01/2018. PAYG PAY RUN WEEK END 6/2/2018 & INTERIM PAY 25/01/2018, & INTERIM PAY 31/01/2018. | 1 | 60,382.00 | |
| EFT28912 | 09/02/2018 | AVON VALLEY ARTS SOCIETY (INC) | STOCK PURCHASES FOR VISITORS CENTRE. | 1 | | 26.10 |
| INV 0004865 | 719/01/2018 | AVON VALLEY ARTS SOCIETY (INC) | STOCK PURCHASES FOR VISITORS CENTRE. | 1 | 26.10 | |
| EFT28913 | 09/02/2018 | AVON VALLEY CONTRACTORS | MACHINERY FOR 9.5 HOURS | 1 | | 2,920.50 |
| INV 2133 | 30/01/2018 | AVON VALLEY CONTRACTORS | MACHINERY FOR 9.5 HOURS | 1 | 2,920.50 | |
| EFT28914 | 09/02/2018 | AVON WASTE | DOMESTIC & COMMERCIAL RUBBISH COLLECTION IN THE SHIRE OF NORTHAM FOR THE FORTNIGHT ENDING 19/01/2018. | 1 | | 83,748.86 |
| INV 27756 | 19/01/2018 | AVON WASTE | DOMESTIC & COMMERCIAL RUBBISH COLLECTION IN THE SHIRE OF NORTHAM FOR THE FORTNIGHT ENDING 19/01/2018. | 1 | 83,748.86 | |
| EFT28915 | 09/02/2018 | BALLANTYNES JEWELLERS | JEWELERY GIFT FOR CHRISTINE WATERS | 1 | - 0.0C | 527.00 |
| INV 001-340 | \$10/01/2018 | BALLANTYNES JEWELLERS | JEWELERY GIFT FOR CHRISTINE WATERS | 1 | 500.00 | |
| INV 001-3404 | \$10/01/2018 | BALLANTYNES JEWELLERS | ENGRAVING OF SOCIAL SPORTS TROPHIES X2 | 1 | 27.00 | |
| EFT28916 | 09/02/2018 | BEAUREPAIRES | REPLACE TWO REAR TYRES | 1 | | 476.28 |
| INV U524105 | \$29/01/2018 | BEAUREPAIRES | REPLACE TWO REAR TYRES | 1 | 476.28 | |





USER: Kathy Scholz

PAGE: 5

| Cheque /EFT No | Date | Name | Invoice Description | Bank Code | INV Amount | Amount |
|-------------------|-------------|------------------------------------------------------|------------------------------------------------------------------------------------------------------------------------------------------------------------------------------|--------------|---------------|--------|
| EFT28917 | 09/02/2018 | BELINGARNI FABRICATION HOME AND PROPERTY SERVICES | MOW AND WHIPPER SNIP PUBLIC ACCESS WAY FROM MARINGER WAY | 1 | | 550.00 |
| INV 250 | 29/01/2018 | BELINGARNI FABRICATION HOME AND PROPERTY SERVICES | MOW AND WHIPPER SNIP PUBLIC ACCESS WAY FROM MARINGER WAY | 1 | 275.00 | |
| INV 249 | 29/01/2018 | BELINGARNI FABRICATION HOME AND PROPERTY SERVICES | WHIPPER SNIP FRONT AND REAR YARDS AND PRUNE SHRUBS ALONG DRIVEWAY AT 32 HOVEA CRESCENT | 1 | 275.00 | |
| EFT28918 | 09/02/2018 | BOEKEMAN MACHINERY | INKPEN FIRESHED - GENERATOR COOLANT | 1 | | 126.72 |
| INV 228728 | 18/01/2018 | BOEKEMAN MACHINERY | INKPEN FIRESHED - GENERATOR COOLANT | 1 | 126.72 | |
| EFT28919 | 09/02/2018 | BURGESS RAWSON (WA) PTY LTD | WATER & SEWERAGE RATES FOR DUMP POINT ON PEEL TCE FOR THE PERIOD 09/11/2018 TO 28/02/2018 | 1 | | 50.16 |
| INV 486357 | 17/01/2018 | BURGESS RAWSON (WA) PTY LTD | WATER & SEWERAGE RATES FOR DUMP POINT ON PEEL TCE FOR THE PERIOD 09/11/2018 TO 28/02/2018 | 1 | 50.16 | |
| EFT28920 | 09/02/2018 | CDA AIR & SOLAR | MEETING ROOM 2 SHOWING F15 FAULT (AIR SENSOR/DRAIN SWITCH). PLUG NOT ALL WAY IN. GAVE CABLE SOME SLACK TO STOP FROM HAPPENING AGAIN. RESET POWER AND TEST RAN UNIT. | 1 | | 97.50 |
| INV 0000171 | 819/12/2017 | CDA AIR & SOLAR | MEETING ROOM 2 SHOWING F15 FAULT (AIR SENSOR/DRAIN SWITCH). PLUG NOT ALL WAY IN. GAVE CABLE SOME SLACK TO STOP FROM HAPPENING AGAIN. RESET POWER AND TEST RAN UNIT. | 1 | 97.50 | |
| EFT28921 | 09/02/2018 | CELINA CHIVERS | REIMBURSEMENT OF SEASON PASS. | 1 | | 88.00 |
| INV MB1801 | 218/01/2018 | CELINA CHIVERS | REIMBURSEMENT OF SEASON PASS. | 1 | 88.00 | |
| EFT28922 | 09/02/2018 | CHARMAINE DOREEN KING | REFUND OF INCORRECT PAYMENT TO DEBTORS ACCOUNT. | 1 | | 30.00 |
| INV ZM0102 | 201/02/2018 | CHARMAINE DOREEN KING | REFUND OF INCORRECT PAYMENT TO DEBTORS ACCOUNT. | 1 | 30.00 | |
| EFT28923 | 09/02/2018 | CHRISKEVSHAR GROUP | WHIPPERSNIP GRASS AT 375 FITZGERALD STREET NORTHAM | 1 | - 11 | 40.00 |
| INV 30 | 02/01/2018 | CHRISKEVSHAR GROUP | WHIPPERSNIP GRASS AT 375 FITZGERALD STREET NORTHAM | 1 | 40.00 | |
| EFT28924 | 09/02/2018 | CLACKLINE FENCING CONTRACTORS | REPAIR FENCE AT INKPEN WASTE FACILITY | 1 | | 171.00 |





Shir

Shire of Northam

USER: Kathy Scholz PAGE: 6

| Cheque /EFT No | Date | Name | Invoice Description | Bank Code | INV Amount | Amount |
|-------------------|--------------|------------------------------------------------|--------------------------------------------------------------------------------------------------|--------------|---------------|----------|
| INV 1130 | 23/01/2018 | CLACKLINE FENCING CONTRACTORS | REPAIR FENCE AT INKPEN WASTE FACILITY | 1 | 171.00 | |
| EFT28925 | 09/02/2018 | CLARE SUSAN MURRAY | WORKING WITH CHILDREN CHECK REIMBURSEMENT. | 1 | | 84.00 |
| INV E007538 | 3820/12/2017 | CLARE SUSAN MURRAY | WORKING WITH CHILDREN CHECK REIMBURSEMENT. | 1 | 84.00 | |
| EFT28926 | 09/02/2018 | COCA-COLA AMATIL (AUST) PTY LTD | ASSORTED DRINKS FOR NORTHAM SWIMMING POOL. | 1 | | 2,291.25 |
| INV 2166342 | 810/01/2018 | COCA-COLA AMATIL (AUST) PTY LTD | ASSORTED DRINKS FOR NORTHAM SWIMMING POOL. | 1 | 775.20 | |
| INV 2165871 | 903/01/2018 | COCA-COLA AMATIL (AUST) PTY LTD | ASSORTED DRINKS FOR NORTHAM SWIMMING POOL. | 1 | 567.41 | |
| INV 2164518 | 8813/12/2018 | COCA-COLA AMATIL (AUST) PTY LTD | ASSORTED DRINKS FOR NORTHAM SWIMMING POOL. | 1 | 414.26 | |
| INV 2165331 | 121/12/2017 | COCA-COLA AMATIL (AUST) PTY LTD | ASSORTED DRINKS FOR NORTHAM SWIMMING POOL. | 1 | 534.38 | |
| EFT28927 | 09/02/2018 | CORPORATE SECURITY AUSTRALIA PTY | 4 X SECURITY PERSONNEL FROM 1700-2100 FOR 2018 | 1 | | 2,306.15 |
| INV 0000263 | 3729/01/2018 | LTD CORPORATE SECURITY AUSTRALIA PTY LTD | AUSTRALIA DAY CONCERT 4 X SECURITY PERSONNEL FROM 1700-2100 FOR 2018 AUSTRALIA DAY CONCERT | 1 | 2,306.15 | |
| EFT28928 | 09/02/2018 | COUNTRY COMFORTSTYLE NORTHAM | 1500 X 1500 WORKSTATION - GREY COLOUR | 1 | | 781.00 |
| INV 4423 | 24/01/2018 | COUNTRY COMFORTSTYLE NORTHAM | VOYAGER OFFICE CHAIR BLACK, ORBIT DESK WHITE | 1 | 382.00 | |
| INV 4413 | 22/01/2018 | COUNTRY COMFORTSTYLE NORTHAM | 1500 X 1500 WORKSTATION - GREY COLOUR | 1 | 399.00 | |
| EFT28929 | 09/02/2018 | COUNTRY COPIERS NORTHAM | VC COPIER SERVICE | 1 | | 2,055.13 |
| INV S6664 | 08/01/2018 | COUNTRY COPIERS NORTHAM | VC COPIER SERVICE | 1 | 1,158.01 | |
| INV S6619 | 05/12/2017 | COUNTRY COPIERS NORTHAM | COLOUR COPIER SERVICE/METER READING FOR IR-C2230 DEPOT COPIER | 1 | 445.67 | |
| INV 41249 | 31/12/2017 | COUNTRY COPIERS NORTHAM | STATIONERY FOR DEPOT. | 1 | 200.40 | |
| INV 41249 | 31/12/2017 | COUNTRY COPIERS NORTHAM | STATIONERY FOR VISITORS CENTRE | 1 | 80.60 | |
| INV 41249 | 31/12/2017 | COUNTRY COPIERS NORTHAM | A3 BANTEX FILE BLACK | 1 | 16.85 | |
| INV 41319 | 31/01/2018 | COUNTRY COPIERS NORTHAM | STATIONERY FOR DEPOT. | 1 | 132.20 | |
| INV 41319 | 31/01/2018 | COUNTRY COPIERS NORTHAM | 160GSM PAPER - PRINTING FOR AEIC SCHOOL PACKAGES FLYER | 1 | 21.40 | |





| Date: 01/03/2018 Time: 8:10:34AM | | | Shire of Northam | US PA | olz | |
|-------------------------------------|--------------|------------------------------------------------------------|------------------------------------------------------------------------------------------------------------------------------------------------------------------------------------------------|--------------|---------------|----------|
| Cheque /EFT No | Date | Name | Invoice Description | Bank Code | INV Amount | Amount |
| EFT28930 | 09/02/2018 | COUNTRYWIDE MAINTENANCE SERVICES | SUPPLY AND INSTALL 12 SHEETS OF 2400 X 1200 X 9 MARINE PLY TO RENDERED WALL OUTSIDE BRUNO'S PIZZA, ONCE INSTALLED PAINTED READY FOR MURAL TO BE COMPLETED FOR 2017 XMAS ON FITZGERALD | 1 | | 1,925.00 |
| INV 0408 | 15/01/2018 | COUNTRYWIDE MAINTENANCE SERVICES | SUPPLY AND INSTALL 12 SHEETS OF 2400 X 1200 X 9 MARINE PLY TO RENDERED WALL OUTSIDE BRUNO'S PIZZA, ONCE INSTALLED PAINTED READY FOR MURAL TO BE COMPLETED FOR 2017 XMAS ON FITZGERALD | 1 | 1,925.00 | |
| EFT28931 | 09/02/2018 | COUNTRYWIDE POOLS | CHLORINE FOR NORTHAM POOL. | 1 | | 1,460.64 |
| INV 24680 | 11/01/2018 | COUNTRYWIDE POOLS | CHLORINE FOR NORTHAM POOL. | 1 | 1,167.44 | |
| INV 24765 | 29/01/2018 | COUNTRYWIDE POOLS | CHAINSAW REPAIR | 1 | 198.40 | |
| INV 24770 | 29/01/2018 | COUNTRYWIDE POOLS | CHAINSAW REPAIR | 1 | 94.80 | |
| EFT28932 | 09/02/2018 | COURIER AUSTRALIA | FREIGHT CHARGES FOR DEPOT, LIBRARY, DEVELOPMENT SERVICES, ADMIN FOR W/E 15/12/2017. | 1 | | 444.53 |
| INV 0336 | 05/01/2018 | COURIER AUSTRALIA | FREIGHT CHARGES FOR DEVELOPMENT SERVICES. | 1 | 23.98 | |
| INV 0337 | 12/01/2018 | COURIER AUSTRALIA | FREIGHT CHARGES - DEPOT & CESM FOR W/E 12/01/2018. | 1 | 32.55 | |
| INV 0338 | 19/01/2018 | COURIER AUSTRALIA | FREIGHT CHARGE FOR DEVLOPMENT SERVICES & DEPOT W/E 19/01/2018. | 1 | 25.47 | |
| INV 0334 | 15/12/2017 | COURIER AUSTRALIA | FREIGHT CHARGES FOR DEPOT, LIBRARY, DEVELOPMENT SERVICES, ADMIN FOR W/E 15/12/2017. | 1 | 362.53 | |
| EFT28934 | 09/02/2018 | DEBORAH MOODY | NYOONGAR TRANSLATION - AEIC TEXT | 1 | | 400.00 |
| INV 36 | 23/01/2018 | DEBORAH MOODY | NYOONGAR TRANSLATION - AEIC TEXT | 1 | 400.00 | |
| EFT28935 | 09/02/2018 | DEPARTMENT OF BIODIVERSITY CONSERVATION AND ATTRACTIONS | STOCK PURCHASES FOR VISITORS CENTRE | 1 | | 47.70 |
| INV P1-01-0 | 2607/12/2017 | DEPARTMENT OF BIODIVERSITY CONSERVATION AND ATTRACTIONS | STOCK PURCHASES FOR VISITORS CENTRE | 1 | 47.70 | |
| EFT28936 | 09/02/2018 | DEPARTMENT OF WATER AND ENVIRONMENT REGULATION | APPLICATION FEES FOR INKPEN ROAD WASTE MANAGEMENT FACILITY WORKS APPROVAL W6124/2018/1. | 1 | | 2,812.40 |





| Date: 01/03/2018 Time: 8:10:34AM | | Shire of Northam | USER: Kathy Scholz PAGE: 8 | | |
|-------------------------------------|------------------------------------------------------------------------------------|--------------------------------------------------------------------------------------------------------------------------------------|-------------------------------|---------------|----------|
| Cheque /EFT No Date | Name | Invoice Description | Bank Code | INV Amount | Amount |
| INV W6124/2(07/02/2018 | DEPARTMENT OF WATER AND ENVIRONMENT REGULATION | APPLICATION FEES FOR INKPEN ROAD WASTE MANAGEMENT FACILITY WORKS APPROVAL W6124/2018/1. | 1 | 1,958.00 | |
| INV L9114/2007/02/2018 | DEPARTMENT OF WATER AND ENVIRONMENT REGULATION | APPLICATION FEES FOR INKPEN ROAD WASTE MANAGEMENT FACILITY WORKS APPROVAL L9114/2018/1 | 1 | 854.40 | |
| EFT28937 09/02/2018 | DROMEDAIRY AUSTRALIA | STOCK PURCHASES FOR VISITORS CENTRE. | 1 | | 45.00 |
| INV 000047 09/01/2018 | DROMEDAIRY AUSTRALIA | STOCK PURCHASES FOR VISITORS CENTRE. | 1 | 45.00 | |
| EFT28938 09/02/2018 | DUNCAN GROUP INTERNATIONAL - | STOCK PURCHASES FOR VISITORS CENTRE. | 1 | | 90.00 |
| INV 0000276109/01/2018 | CLACKLINE VALLEY OLIVES DUNCAN GROUP INTERNATIONAL - CLACKLINE VALLEY OLIVES | STOCK PURCHASES FOR VISITORS CENTRE. | 1 | 90.00 | |
| EFT28939 09/02/2018 | EASIFLEET | Payroll deductions | 1 | | 2,113.47 |
| INV DEDUCT06/02/2018 | EASIFLEET | Payroll deductions | | 1,238.30 | |
| INV DEDUCT06/02/2018 | EASIFLEET | Payroll deductions | | 875.17 | |
| EFT28940 09/02/2018 | EUPHORIA HEALTH & FITNESS | SILVER SPORT FUNDING. | 1 | | 750.00 |
| INV 28 18/01/2018 | EUPHORIA HEALTH & FITNESS | SILVER SPORT FUNDING. | 1 | 450.00 | |
| INV 33 01/02/2018 | EUPHORIA HEALTH & FITNESS | SENIOR SPORT FUNDING | 1 | 300.00 | |
| EFT28941 09/02/2018 | EVENTS INDUSTRY ASSOCIATION | EIA REGIONAL MEMBERSHIP 2018 | 1 | | 350.00 |
| INV 0004098 21/01/2018 | EVENTS INDUSTRY ASSOCIATION | EIA REGIONAL MEMBERSHIP 2018 | 1 | 350.00 | |
| EFT28942 09/02/2018 | FIRE MITIGATION SERVICES | 48701 JOSE RD - ALMOND AVE 50M LOW FUEL BUFFER | 1 | | 2,170.00 |
| INV 0000023430/01/2018 | FIRE MITIGATION SERVICES | 750M BEHIND HOUSES (AWAIT DER APPROVAL) 48701 JOSE RD - ALMOND AVE 50M LOW FUEL BUFFER 750M BEHIND HOUSES (AWAIT DER APPROVAL) | 1 | 2,170.00 | |
| EFT28943 09/02/2018 | FLAT OUT FREIGHT | BAGS OF COLD MIX DELIVERY | 1 | | 496.00 |
| INV 0000646209/01/2018 | FLAT OUT FREIGHT | BAGS OF COLD MIX DELIVERY | 1 | 496.00 | |
| EFT28944 09/02/2018 | FRESH START RECOVERY PROGRAMME | AUSTRALIA DAY SAUSAGE SIZZLE | 1 | | 3,500.00 |





Shire of Northam

USER: Kathy Scholz PAGE: 9

| Cheque /EFT No | Date | Name | Invoice Description | Bank Code | INV Amount | Amount |
|-------------------|-------------|--------------------------------|------------------------------------------------------------------------------------------------------------------------------|--------------|---------------|----------|
| INV 0029115 | 924/01/2018 | FRESH START RECOVERY PROGRAMME | AUSTRALIA DAY SAUSAGE SIZZLE | 1 | 3,500.00 | |
| EFT28945 | 09/02/2018 | GAI MARTIN | REIMBURSEMENT FOR POLICE CLEARANCE. | 1 | | 52.60 |
| INV 2278502 | 12/12/2017 | GAI MARTIN | REIMBURSEMENT FOR POLICE CLEARANCE. | 1 | 52.60 | |
| EFT28946 | 09/02/2018 | GALAXY ENTERPRISES | STOCK PURCHASES FOR VISITORS CENTRE. | 1 | | 287.65 |
| INV 2115 | 11/01/2018 | GALAXY ENTERPRISES | STOCK PURCHASES FOR VISITORS CENTRE. | 1 | 287.65 | |
| EFT28947 | 09/02/2018 | GLENN STUART BEVERIDGE | CLEAN GUTTERS AT VARIOUS SHIRE BUILDINGS. | 1 | | 8,899.00 |
| INV 52 | 20/12/2017 | GLENN STUART BEVERIDGE | REASSEMBLE FENCE | 1 | 440.00 | |
| INV 53 | 20/12/2017 | GLENN STUART BEVERIDGE | REPAIR AND PUT BACK UP DAMAGED SHADE SAIL AT THE BERNARD PARK PLAYGROUP | 1 | 297.00 | |
| INV 759 | 05/02/2018 | GLENN STUART BEVERIDGE | SOUND SHELL. INSTALL STEEL STRAP AROUND METAL POWER BOX. | 1 | 242.00 | |
| INV 765 | 05/02/2018 | GLENN STUART BEVERIDGE | CLEAN GUTTERS AT VARIOUS SHIRE BUILDINGS. | 1 | 1,683.00 | |
| INV 772 | 05/02/2018 | GLENN STUART BEVERIDGE | RIVERS EDGE CAFE. INVESTIGATE BROKEN WHEEL ON CAKE CABINET. | 1 | 66.00 | |
| INV 761 | 05/02/2018 | GLENN STUART BEVERIDGE | MOUNTING FIRST AID KIT TO WALL AND INSTALLING HOOKS FOR EMERGENCY VESTS ETC | 1 | 187.00 | |
| INV 776 | 05/02/2018 | GLENN STUART BEVERIDGE | FLUFFY DUCKLINGS. SUPPLY AND INSTALL DISABLE SIGN AND ATTACH TO BUILLDING ON RAMP SIDE. GLUE TACTILE MARKER BACK DOWN. | 1 | 264.00 | |
| INV 767 | 05/02/2018 | GLENN STUART BEVERIDGE | TIP BUILDING, REPAIR DOOR AFTER ATTEMPTED BREAK | 1 | 99.00 | |
| INV 764 | 29/01/2018 | GLENN STUART BEVERIDGE | CLEAN GUTTERS AT VARIOUS SHIRE BUILDINGS. | 1 | 1,551.00 | |
| INV 768 | 05/02/2018 | GLENN STUART BEVERIDGE | FLUFFY DUCKLINGS. REPLACE FLYSCREEN TO TOILET WINDOW. DISENGAGE TRILOCK SECURITY DOOR. | 1 | 66.00 | |
| NV 769 | 05/02/2018 | GLENN STUART BEVERIDGE | BAKERS HILL PAVILION. REPLACE FLURO GLOBES AND STARTERS TO LIGHTS NOT WORKING IN TOILETS AND COMMON AREAS. | 1 | 165.00 | |
| INV 760 | 05/02/2018 | GLENN STUART BEVERIDGE | APEX PARK TOILETS. REPLACE MISSING DOOR LOCK AND REFIX DOOR PANEL WHERE COMING AWAY. | 1 | 187.00 | |
| INV 758 | 05/02/2018 | GLENN STUART BEVERIDGE | SOUND SHELL. INSTALL CEMENT SHEET COVER TO MISSING IN GROUND LIGHT. | 1 | 110.00 | |





USER: Kathy Scholz PAGE: 10

| Cheque /EFT No | Date | Name | Invoice Description | Bank Code | INV Amount | Amount |
|-------------------|--------------|---------------------------------|------------------------------------------------------------------------------------------------------------------------------------------------------------------------------------------------------------------------------|--------------|---------------|----------|
| INV 770 | 05/02/2018 | GLENN STUART BEVERIDGE | MAINTENANCE AT KURINGAL VILLAGE | 1 | 682.00 | |
| INV 771 | 05/02/2018 | GLENN STUART BEVERIDGE | OLD ADMIN BUILDING. FEMALE TOILET DOOR LOCK FAULTY, PLEASE REPAIR/REPLACE. | 1 | 143.00 | |
| INV 83 | 06/02/2018 | GLENN STUART BEVERIDGE | BAKERS HILL PAVILION. REPAIR LOCK TO REAR STORE DDOOR AND REPLACE D HANDLE. | 1 | 77.00 | |
| INV 782 | 06/02/2018 | GLENN STUART BEVERIDGE | PLACE 4.8M GATE TO BROWN STREET GRAVEL ROAD. USE EXISTING POST TO SWING GATE OFF. PLACE POST FOR OTHER END TO CHAIN & LOCK GATE AS PER QUOTE #50. | 1 | 1,320.00 | |
| INV 781 | 05/02/2018 | GLENN STUART BEVERIDGE | 4M GATE FOR TRACK BETWEEN BERT HAWKE OVAL AND THE TROTTING TRACK. THIS WILL INCLUDE 2 STRAINER POSTS AND FIXING THE EXISTING FENCE RING LOCK AND WIRELINE 40M IN FROM THE TRACK WHERE THE GATE WILL BE SITUATED. | 1 | 1,320.00 | |
| EFT28948 | 09/02/2018 | GLENWARRA DEVELOPMENT SERVICES | PROVISION OF CONTRACT PLANNING SERVICES DUE TO | 1 | | 330.00 |
| INV 2017/18 | -203/01/2018 | GLENWARRA DE VELOPMENT SERVICES | STAFF SHORTAGES PROVISION OF CONTRACT PLANNING SERVICES DUE TO STAFF SHORTAGES | 1 | 330.00 | |
| EFT28949 | 09/02/2018 | GRAFTON ELECTRICS | ELECTRICAL WORK FOR CHRISTMAS LIGHTS | 1 | | 3,374.81 |
| INV 4609 | 13/11/2017 | GRAFTON ELECTRICS | CHECK AND REPAIR WATERPARK PUMP (INSIDE ON LEFT HAND SIDE) | 1 | 501.60 | |
| INV 4591 | 08/11/2017 | GRAFTON ELECTRICS | UPGRADE TO CIRCUIT BOARD IN PUMP ROOM | 1 | 374.00 | |
| INV 4584 | 07/11/2017 | GRAFTON ELECTRICS | REPAIRS TO TRIPPING POWERPOINT NORTHAM POOL (CLEANING STORAGE CUPBOARD) | 1 | 99.00 | |
| INV 4691 | 08/12/2017 | GRAFTON ELECTRICS | ELECTRICIAN ON SITE FOR CHRISTMAS ON FITZGERALD STREET | 1 | 198.00 | |
| INV 4688 | 08/12/2018 | GRAFTON ELECTRICS | ELECTRICAL WORK FOR CHRISTMAS LIGHTS | 1 | 795.80 | |
| INV 4604 | 13/11/2017 | GRAFTON ELECTRICS | ADMIN BUILDING. ATTEND SITE AND RESTORE POWER TO OFFICE COMPUTERS. | 1 | 143.00 | |
| INV 4717 | 19/12/2017 | GRAFTON ELECTRICS | POLICE STATION. INSTALL NEW DOUBLE GPO BEHIND NEWLY INSTALLED TV FOR CCTV. | 1 | 251.41 | |
| INV 4718 | 19/12/2017 | GRAFTON ELECTRICS | BERNARD PARK TOILETS. REPLACE STAINLESS STEEL HAND DRYER. | 1 | 770.00 | |





| Date: 01/03/2018 Time: 8:10:34AM | | | | USER: Kathy Scholz PAGE: 11 | | |
|-------------------------------------|--------------|---------------------------------------------------|-----------------------------------------------------------------------------------------------------------------------|--------------------------------|---------------|-----------|
| Cheque /EFT No | Date | Name | Invoice Description | Bank Code | INV Amount | Amount |
| INV 4726 | 22/12/2017 | GRAFTON ELECTRICS | KILLARA COTTAGE. CHECK POWER SUPPLY TO TV POINT. MULTIPLE TV'S HAVE STOPPED WORKING. ALSO CHECK SIGNAL BOOSTER. | 1 | 143.00 | |
| INV 4489 | 08/11/2017 | GRAFTON ELECTRICS | TOWN POOL AERATORS. CHECK POWER SUPPLY. | 1 | 99.00 | |
| EFT28950 | 09/02/2018 | IMMACU SWEEP | SWEEPING OF THE TOWN CENTRE FOOTPATHS & SWEEPING & GULLY EDUCTION SERVICES FOR THE PERIOD 04/12/17 TO 09/12/17. | 1 | | 20,146.50 |
| INV 4417 | 03/01/2018 | IMMACU SWEEP | SWEEPING OF THE TOWN CENTRE FOOTPATHS & SWEEPING & GULLY EDUCTION SERVICES FOR THE PERIOD 04/12/17 TO 09/12/17. | 1 | 4,029.30 | |
| NV 4416 | 03/01/2018 | IMMACU SWEEP | SWEEPING OF THE TOWN CENTRE FOOTPATHS & SWEEPING & GULLY EDUCTION SERVICES FOR THE PERIOD 27/11/17 TO 02/12/17. | 1 | 4,029.30 | |
| INV 4418 | 03/01/2018 | IMMACU SWEEP | SWEEPING OF THE TOWN CENTRE FOOTPATHS & SWEEPING & GULLY EDUCTION SERVICES FOR THE PERIOD 11/12/17 TO 16/12/17. | 1 | 4,029.30 | |
| NV 4419 | 03/01/2018 | IMMACU SWEEP | SWEEPING OF THE TOWN CENTRE FOOTPATHS & SWEEPING & GULLY EDUCTION SERVICES FOR THE PERIOD 18/12/17 TO 23/12/17. | 1 | 4,029.30 | |
| INV 4420 | 03/01/2018 | IMMACU SWEEP | SWEEPING OF THE TOWN CENTRE FOOTPATHS & SWEEPING & GULLY EDUCTION SERVICES FOR THE PERIOD 25/12/17 TO 30/12/17. | 1 | 4,029.30 | |
| EFT28951 | 09/02/2018 | IN2 DIRECTIONS PTY LTD T/AS ONE WORLD LEARNING | OSH REP REFRESHER TRAINING FOR BEV JONES AND ANASTASIA WILLIAMS, NICOLE HAMPTON & KIM MURCUTT. | 1 | | 3,300.00 |
| NV SON012 | 2025/01/2018 | IN2 DIRECTIONS PTY LTD T/AS ONE WORLD LEARNING | OSH REP REFRESHER TRAINING FOR BEV JONES AND ANASTASIA WILLIAMS, NICOLE HAMPTON & KIM MURCUTT. | 1 | 1,650.00 | |
| INV SON012 | 2025/01/2018 | IN2 DIRECTIONS PTY LTD T/AS ONE WORLD LEARNING | OSH REP REFRESHER TRAINING - PIERE SMIT | 1 | 550.00 | |
| NV SON012 | 2025/01/2018 | IN2 DIRECTIONS PTY LTD T/AS ONE WORLD LEARNING | OSH REP REFRESHER TRAINING FOR BEV JONES AND ANASTASIA WILLIAMS | 1 | 1,100.00 | |
| EFT28952 | 09/02/2018 | IREDALE PEDERSEN HOOK ARCHITECTS | PROJECT MANAGEMENT - ABORIGINAL AND ENVIRONMENTAL INTERPRETIVE DESIGN | 1 | | 11,836.00 |





Date:01/03/2018USER:Kathy ScholzTime:8:10:34AMPAGE:12

| Cheque /EFT No | Date | Name | Invoice Description | Bank Code | INV Amount | Amount |
|-------------------|--------------|----------------------------------------------------|--------------------------------------------------------------------------|--------------|---------------|----------|
| INV 0000483 | 8217/01/2018 | IREDALE PEDERSEN HOOK ARCHITECTS | PROJECT MANAGEMENT - ABORIGINAL AND ENVIRONMENTAL INTERPRETIVE DESIGN | 1 | 1,650.00 | |
| INV 0000488 | 8317/01/2018 | IREDALE PEDERSEN HOOK ARCHITECTS | PROJECT MANAGEMENT - ABORIGINAL AND ENVIRONMENTAL INTERPRETIVE DESIGN | 1 | 1,375.00 | |
| NV 000048 | 8617/01/2018 | IREDALE PEDERSEN HOOK ARCHITECTS | PROJECT MANAGEMENT - ABORIGINAL AND ENVIRONMENTAL INTERPRETIVE DESIGN | 1 | 7,271.00 | |
| NV 0000483 | 8117/01/2018 | IREDALE PEDERSEN HOOK ARCHITECTS | PROJECT MANAGEMENT - ABORIGINAL AND ENVIRONMENTAL INTERPRETIVE DESIGN | 1 | 1,540.00 | |
| EFT28953 | 09/02/2018 | J & A BUILDING PTY LTD | SUPPLY AND INSTALL AMPLIMESH TO DAMAGED DOOR | 1 | | 3,839.00 |
| NV 000014: | 3805/12/2017 | J & A BUILDING PTY LTD | SUPPLY AND INSTALL AMPLIMESH TO DAMAGED DOOR | 1 | 3,839.00 | |
| EFT28954 | 09/02/2018 | JAIMIE JONES | REFUND OF POLICE CLEARANCE. | 1 | | 52.60 |
| NV 653621 | 6 03/11/2017 | JAIMIE JONES | REFUND OF POLICE CLEARANCE. | 1 | 52.60 | |
| EFT28955 | 09/02/2018 | JANET VOST | CURATORIAL SERVICES FOR NAEIC (NOVEMBER & | 1 | | 5,235.90 |
| NV 0018-1 | 04/01/2018 | JANET VOST | DECEMBER) CURATORIAL SERVICES FOR NAEIC (NOVEMBER & DECEMBER) | 1 | 5,235.90 | |
| EFT28956 | 09/02/2018 | JOAN R THOMAS | STOCK PURCHASES FOR VISITORS CENTRE. | 1 | | 45.00 |
| NV 198846 | 17/12/2017 | JOAN R THOMAS | STOCK PURCHASES FOR VISITORS CENTRE. | 1 | 45.00 | |
| EFT28957 | 09/02/2018 | JUICEBOX | DISCOVERY PHASE - STRATEGY. | 1 | | 4,400.00 |
| NV JBC-10 | 7130/01/2018 | JUICEBOX | DISCOVERY PHASE - STRATEGY. | 1 | 4,400.00 | |
| EFT28958 | 09/02/2018 | LANDGATE | LAND ENQUIRIES | 1 | | 151.80 |
| NV 815848 | 03/01/2018 | LANDGATE | LAND ENQUIRIES | 1 | 151.80 | |
| EFT28959 | 09/02/2018 | LOCAL GOVERNMENT AND RACECOURSE EMPLOYEES UNION | Payroll deductions | 1 | 1.2.3 | 20.50 |
| INV DEDUC | CT06/02/2018 | LOCAL GOVERNMENT AND RACECOURSE EMPLOYEES UNION | Payroll deductions | | 20.50 | |
| EFT28960 | 09/02/2018 | LOCAL GOVERNMENT PROFESSIONALS AUSTRALIA WA | IGNITE PROGRAM 14-16 FEBRUARY 2018 CARMEN SADLEIR | 1 | | 2,540.00 |





 Date:
 01/03/2018
 Shire of Northam
 USER:
 Kathy Scholz

 Time:
 8:10:34AM
 PAGE:
 13

| Cheque /EFT No | Date | Name | Invoice Description | Bank Code | INV Amount | Amount |
|-------------------|--------------|------------------------------------------------|-------------------------------------------------------------------------------------------------------------------------------|--------------|---------------|----------|
| INV 7417 | 08/01/2018 | LOCAL GOVERNMENT PROFESSIONALS AUSTRALIA WA | IGNITE PROGRAM 14-16 FEBRUARY 2018 CARMEN SADLEIR | 1 | 2,540.00 | |
| EFT28961 | 09/02/2018 | MARK PAUL HOFFMAN | REPLACE BROKEN SOCKET FOR CEO ADMIN AND | 1 | | 330.00 |
| INV 6 | 21/12/2017 | MARK PAUL HOFFMAN | SUPPLY NEW PHONE HANDSET FOR RECEPTION. REPLACE BROKEN SOCKET FOR CEO ADMIN AND SUPPLY NEW PHONE HANDSET FOR RECEPTION. | 1 | 330.00 | |
| EFT28962 | 09/02/2018 | MM ELECTRICAL MERCHANDISING | LED DRIVER FOR REINDEER | 1 | | 330.00 |
| INV 148004-0 | 6830/01/2018 | MM ELECTRICAL MERCHANDISING | LED DRIVER FOR REINDEER | 1 | 330.00 | |
| EFT28963 | 09/02/2018 | MORRIS PEST AND WEED CONTROL | TERMITE INSPECTION AND TREATMENT WUNDOWIE DEPOT | 1 | | 500.28 |
| INV 8621 | 19/01/2018 | MORRIS PEST AND WEED CONTROL | REMOVE WASP NEST FROM POOL OFFICE | 1 | 165.00 | |
| INV 8649 | 22/01/2018 | MORRIS PEST AND WEED CONTROL | TERMITE INSPECTION AND TREATMENT WUNDOWIE DEPOT | 1 | 335.28 | |
| EFT28964 | 09/02/2018 | MR NATURALLY CLEAN | NORTHAM TIP BUILDING. AFTER HOURS CALL OUT FOR SECURITY ALARM. | 1 | | 660.00 |
| INV INV-054 | 1806/01/2018 | MR NATURALLY CLEAN | NORTHAM TIP BUILDING. AFTER HOURS CALL OUT FOR SECURITY ALARM. | 1 | 660.00 | |
| EFT28965 | 09/02/2018 | NAVMAN WIRELESS PTY LTD | MONTHLY SUBSCRIPTION SERVICE FEE FLEET TRACKING SYSTEM 15/01/2018 TO 14/02/2018. | 1 | | 1,264.29 |
| INV 9117471 | 705/01/2018 | NAVMAN WIRELESS PTY LTD | MONTHLY SATELLITE SERVICE FEE FLEET TRACKING SYSTEM 05/01/2018 to 04/02/2018. | 1 | 417.67 | |
| INV 9117814 | 315/01/2018 | NAVMAN WIRELESS PTY LTD | MONTHLY SUBSCRIPTION SERVICE FEE FLEET TRACKING SYSTEM 15/01/2018 TO 14/02/2018. | 1 | 846.62 | |
| EFT28966 | 09/02/2018 | NAVTRACK IOT | INSTALLATION OF SATELLITE TRACKING UNIT INTO NEW JOHN DEERE GRADER. | 1 | | 220.00 |
| INV INV-162 | 2319/01/2018 | NAVTRACK IOT | INSTALLATION OF SATELLITE TRACKING UNIT INTO NEW JOHN DEERE GRADER. | 1 | 220.00 | |
| EFT28967 | 09/02/2018 | NORTHAM AUTO ELECTRICS | PUNCTURE REPAIR | 1 | | 49.50 |
| INV Z7374 | 11/12/2017 | NORTHAM AUTO ELECTRICS | PUNCTURE REPAIR | 1 | 49.50 | |
| EFT28968 | 09/02/2018 | NORTHAM CLEANING SERVICE | FIRE BREAK AND FUEL LOAD REDUCTION - 20 YALBAROO ROAD. | 1 | | 1,518.00 |





Date: 01/03/2018

Time: 8:10:34AM

USER: Kathy Scholz PAGE: 14

| Cheque /EFT No | Date | Name | Invoice Description | Bank Code | INV Amount | Amount |
|-------------------|--------------|-----------------------------|------------------------------------------------------------------|--------------|---------------|--------|
| INV INV-004 | 4405/02/2018 | NORTHAM CLEANING SERVICE | FIRE BREAK AND FUEL LOAD REDUCTION - 16 QUEEN STREET, NORTHAM | 1 | 594.00 | |
| INV INV-004 | 4405/02/2018 | NORTHAM CLEANING SERVICE | FIRE BREAK AND FUEL LOAD REDUCTION - 20 YALBAROO ROAD. | 1 | 660.00 | |
| INV INV-004 | 4405/02/2018 | NORTHAM CLEANING SERVICE | FIRE BREAK AND FUEL LOAD REDUCTION 54 INKPEN STREET | 1 | 264.00 | |
| EFT28969 | 09/02/2018 | NORTHAM COURIER SERVICE | FREIGHT CHARGES FROM GOE AUSTRALIA | 1 | | 27.50 |
| INV 1239 | 31/01/2018 | NORTHAM COURIER SERVICE | FREIGHT CHARGES FROM GOE AUSTRALIA | 1 | 27.50 | |
| EFT28970 | 09/02/2018 | NORTHAM FEED & HIRE | DOG & CAT FOOD AND OTHER MISCELLANEOUS ITEMS - JANUARY | 1 | | 22.00 |
| INV 0000108 | 3723/01/2018 | NORTHAM FEED & HIRE | DOG & CAT FOOD AND OTHER MISCELLANEOUS ITEMS - JANUARY | 1 | 22.00 | |
| EFT28971 | 09/02/2018 | NORTHAM HARDWARE | EQUIPMENT FOR SES. | 1 | | 596.25 |
| INV 358408 | 10/01/2018 | NORTHAM HARDWARE | EQUIPMENT FOR SES. | 1 | 596.25 | |
| EFT28972 | 09/02/2018 | NORTHAM MAZDA | SERVICE TO MAZDA SENIOR BUILDING SURVEYOR VEHICLE | 1 | | 765.00 |
| INV 118441 | 22/01/2018 | NORTHAM MAZDA | SERVICE TO MAZDA SENIOR BUILDING SURVEYOR VEHICLE | 1 | 460.00 | |
| INV 118442 | 22/01/2018 | NORTHAM MAZDA | SERVICE MAZDA EXECUTIVE MANAGER COMMUNITY SERVICES VEHICLE | 1 | 305.00 | |
| EFT28973 | 09/02/2018 | NORTHAM MITRE 10 SOLUTIONS | SOLAR LIGHTS FOR MALL | 1 | | 150.58 |
| INV 1025464 | 4602/01/2018 | NORTHAM MITRE 10 SOLUTIONS | ADMIN BUILDING. SUPPLY 200 X 28 OR 32MM ZINC CUP HOOKS. | 1 | 75.53 | |
| INV 1024566 | 5706/12/2017 | NORTHAM MITRE 10 SOLUTIONS | SOLAR LIGHTS FOR MALL | 1 | 75.05 | |
| INV 1024566 | 5406/12/2017 | NORTHAM MITRE 10 SOLUTIONS | SOLAR LIGHTS FOR MALL | 1 | -90.00 | |
| INV 1024559 | 9506/12/2017 | NORTHAM MITRE 10 SOLUTIONS | SOLAR LIGHTS FOR MALL | 1 | 90.00 | |
| EFT28974 | 09/02/2018 | NORTHAM NETBALL ASSOCIATION | KIDSPORT FUNDING. | 1 | | 240.00 |
| INV 0012018 | 8 16/01/2018 | NORTHAM NETBALL ASSOCIATION | KIDSPORT FUNDING. | 1 | 240.00 | |





Shire of Northam

USER: Kathy Scholz PAGE: 15

| Cheque /EFT No | Date | Name | Invoice Description | Bank Code | INV Amount | Amount |
|-------------------|-------------|------------------------------------|-----------------------------------------------------------------------------------------------------------------|--------------|---------------|----------|
| EFT28975 | 09/02/2018 | NORTHAM VETERINARY CENTRE | CAT STERILISATION VOUCHER No.8, SHANDY NORGREN | 1 | | 100.00 |
| INV 63292 | 05/01/2018 | NORTHAM VETERINARY CENTRE | CAT STERILISATION VOUCHER No.8, SHANDY NORGREN | 1 | 100.00 | |
| EFT28976 | 09/02/2018 | OFFICEWORKS SUPERSTORES PTY LTD | LIFETIME STACKING CHAIR BLACK | 1 | | 568.36 |
| INV 3774351 | 309/01/2018 | OFFICEWORKS SUPERSTORES PTY LTD | LIFETIME STACKING CHAIR BLACK | 1 | 539.95 | |
| INV 3774306 | 910/01/2018 | OFFICEWORKS SUPERSTORES PTY LTD | J BURROWS A4 BUSINESS CARD FOLDER BLACK | 1 | 28.41 | |
| EFT28977 | 09/02/2018 | ONSITE RENTAL GROUP | GENERATOR AND LIGHTING TOWERS FOR 2017 | 1 | | 3,586.04 |
| INV 2643868 | 18/12/2017 | ONSITE RENTAL GROUP | CHRISTMAS ON FITZGERALD GENERATOR AND LIGHTING TOWERS FOR 2017 CHRISTMAS ON FITZGERALD | 1 | 3,586.04 | |
| EFT28978 | 09/02/2018 | OXTER SERVICES | WUNDOWIE TOILETS. SUPPLY 1 X DISINFECTANT, 4 X CARTONS OF TOILET PAPER, 1 X BOX GLOVES, 1 X 20L PINEAWAY. | 1 | | 2,254.98 |
| INV 19197 | 30/01/2018 | OXTER SERVICES | BAKERS HILL PAVILLION. CLEANING FOR 02/01/2018 to 12/01/2018. | 1 | 233.20 | |
| INV 19196 | 30/01/2018 | OXTER SERVICES | BAKERS HILL TOILETS. CLEANING FOR 02/01/2018 to 12/01/2018. | 1 | 291.50 | |
| INV 19199 | 30/01/2018 | OXTER SERVICES | KATRINE TOILETS. CLEANING FOR 02/01/2018 to 12/01/2018. | 1 | 233.20 | |
| INV 19198 | 30/01/2018 | OXTER SERVICES | WUNDOWIE TOILETS. MONTHLY CLEANS FOR 02/01/2018 to 12/01/2018. | 1 | 319.00 | |
| INV 19200 | 30/01/2018 | OXTER SERVICES | CEMETERY TOILETS. MONTHLY CLEANING FOR 02/01/2018 to 12/01/2018. | 1 | 233.20 | |
| INV 19155 | 19/01/2018 | OXTER SERVICES | CLACKLINE TOILETS. CLEANING FOR 02/01/2018 TO 12/01/2018. | 1 | 291.50 | |
| INV 19192 | 30/01/2018 | OXTER SERVICES | GARBAGE BAGS FOR DEPOT. | 1 | 316.18 | |
| INV 19139 | 02/02/2018 | OXTER SERVICES | WUNDOWIE TOILETS. SUPPLY 1 X DISINFECTANT, 4 X CARTONS OF TOILET PAPER, 1 X BOX GLOVES, 1 X 20L PINEAWAY. | 1 | 337.20 | |
| EFT28979 | 09/02/2018 | PERFECT COMPUTER SOLUTIONS PTY LTD | UBIQUITI ROUTER & TP LINK MODEM FOR NORTHAM REC CENTRE. | 1 | | 940.00 |
| INV 23216 | 16/01/2018 | PERFECT COMPUTER SOLUTIONS PTY LTD | UBIQUITI ROUTER & TP LINK MODEM FOR NORTHAM REC CENTRE. | 1 | 430.00 | |





Date:01/03/2018Shire of NorthamUSER:Kathy ScholzTime:8:10:34AMPAGE:16

| Cheque /EFT No | Date | Name | Invoice Description | Bank Code | INV Amount | Amount |
|-------------------|--------------|-----------------------------------------------------------------------|----------------------------------------------------------------------------------------------------------------------|--------------|---------------|----------|
| INV 23228 | 25/01/2018 | PERFECT COMPUTER SOLUTIONS PTY LTD | COMPUTER CONSULTANCY FEES FOR 08/01/2018 TO 15/01/2018. | 1 | 170.00 | |
| INV 23263 | 30/01/2018 | PERFECT COMPUTER SOLUTIONS PTY LTD | COMPUTER CONSULTANCY FEES FOR THE PERIOD 24/01/2018 TO 25/01/2018. | 1 | 255.00 | |
| INV 23263 | 30/01/2018 | PERFECT COMPUTER SOLUTIONS PTY LTD | MONTHLY FEE FOR DAILY MONITORING, MANAGEMENT & RESOLUTION OF DISASTER RECOVERY OPTIONS AT SITE - JANUARY 2018. | 1 | 85.00 | |
| EFT28980 | 09/02/2018 | PERTH AMUSEMENT & EVENT HIRE | AUSTRALIA DAY AMUSEMENTS | 1 | | 2,562.00 |
| INV C0162 | 27/01/2018 | PERTH AMUSEMENT & EVENT HIRE | AUSTRALIA DAY AMUSEMENTS | 1 | 2,562.00 | |
| EFT28981 | 09/02/2018 | PFD FOOD SERVICES PTY LTD | TOASTED SANDWICHES (HAM AND CHEESE) FOR NORTHAM SWIMMING POOL. | 1 | 5.54 | 51.90 |
| INV KI31159 | 0724/11/2017 | PFD FOOD SERVICES PTY LTD | TOASTED SANDWICHES (HAM AND CHEESE) FOR NORTHAM SWIMMING POOL. | 1 | 51.90 | |
| EFT28982 | 09/02/2018 | PROMAPP SOLUTIONS LIMITED | PROMAPP PROCESS MANAGER SOFTWARE - MONTHLY SUBSCRIPTION JANUARY 2018. | 1 | | 1,122.00 |
| INV PM4171 | 25/01/2018 | PROMAPP SOLUTIONS LIMITED | PROMAPP PROCESS MANAGER SOFTWARE - MONTHLY SUBSCRIPTION JANUARY 2018. | 1 | 1,122.00 | |
| EFT28983 | 09/02/2018 | QUBE LOGISTICS | 920KG DRUM OF CHLORINE TO BE DELIVERED TO WASTE WATER TREATMENT PLANT (CLARK STREET) | 1 | | 1,706.03 |
| INV 126576 | 17/12/2017 | QUBE LOGISTICS | 920KG DRUM OF CHLORINE TO BE DELIVERED TO WASTE WATER TREATMENT PLANT (CLARK STREET) | 1 | 879.14 | |
| INV 126654 | 21/01/2018 | QUBE LOGISTICS | DELIVERY OF 920KG DRUM OF CHLORINE TO WASTE WATER | 1 | 826.89 | |
| EFT28984 | 09/02/2018 | RACHEL JADE GUNN | REIMBURSMENT FOR PARKING AT CONFERENCE. | 1 | | 60.78 |
| INV SOP-126 | 5920/11/2017 | RACHEL JADE GUNN | REIMBURSMENT FOR PARKING AT CONFERENCE. | 1 | 60.78 | |
| EFT28985 | 09/02/2018 | RED DOT STORES | PHOTO FRAMES FOR AUSTRALIA DAY | 1 | | 51.00 |
| INV 3452555 | 5723/01/2018 | RED DOT STORES | PHOTO FRAMES FOR AUSTRALIA DAY | 1 | 30.00 | |
| INV 3451104 | 722/01/2018 | RED DOT STORES | STORAGE BOXES FOR LOCAL HISTORY MATERIALS | 1 | 21.00 | |
| EFT28986 | 09/02/2018 | REGIONAL PHYSIOTHERAPY & SPORTS INJURY CLINIC & IN BALANCE FITNESS | SENIOR SPORT FUNDING. | 1 | | 300.00 |





Shire of Northam

USER: Kathy Scholz PAGE: 17

| Cheque /EFT No | Date | Name | Invoice Description | Bank Code | INV Amount | Amount |
|-------------------|-------------|-----------------------------------------------------------------------|------------------------------------------------------------------------------------------------------------|--------------|---------------|----------|
| INV 0015356 | 17/01/2018 | REGIONAL PHYSIOTHERAPY & SPORTS INJURY CLINIC & IN BALANCE FITNESS | SENIOR SPORT FUNDING. | 1 | 150.00 | |
| INV 0015847 | 31/01/2018 | REGIONAL PHYSIOTHERAPY & SPORTS INJURY CLINIC & IN BALANCE FITNESS | SENIOR SPORT FUNDING FOR JANET GRAHAM | 1 | 1.50.00 | |
| EFT28987 | 09/02/2018 | ROYAL LIFE SAVING SOCIETY WA | POOL LIFEGUARD REQUAL - MILTON BROOKS | 1 | | 140.00 |
| INV 85737 | 16/01/2018 | ROYAL LIFE SAVING SOCIETY WA | POOL LIFEGUARD REQUAL - MILTON BROOKS | 1 | 140.00 | |
| EFT28988 | 09/02/2018 | RUBEK AUTOMATIC DOORS | OLD ADMIN BUILDING. SUPPLY AND DELIVER 1 X AUTO DOOR SENSOR. | 1 | | 418.00 |
| INV 0002159 | 903/01/2018 | RUBEK AUTOMATIC DOORS | OLD ADMIN BUILDING. SUPPLY AND DELIVER 1 X AUTO DOOR SENSOR. | 1 | 418.00 | |
| EFT28989 | 09/02/2018 | RURAL PRESS REGIONAL MEDIA (WA) PTY LTD | ADVERT IN THE AVON VALLEY ADVOCATE 22/11/2017 FOR PROHIBITED BURNING PERIOD | 1 | | 773.31 |
| INV 5279385 | 06/12/2017 | RURAL PRESS REGIONAL MEDIA (WA) PTY LTD | 3 X 1/4 ADVERT INSERTIONS INTO THE NOV 22ND & 29TH AND DEC 6TH EDITIONS OF THE AVON VALLEY ADVOCATE. | 1 | 249.40 | |
| INV 5288176 | 06/12/2017 | RURAL PRESS REGIONAL MEDIA (WA) PTY LTD | ADVERT IN THE AVON VALLEY ADVOCATE 22/11/2017 FOR PROHIBITED BURNING PERIOD | 1 | 291.06 | |
| INV 5300185 | 20/12/2017 | RURAL PRESS REGIONAL MEDIA (WA) PTY LTD | ADVERT IN THE AVON VALLEY ADVOCATE 20/12/2017 | 1 | 232.85 | |
| EFT28990 | 09/02/2018 | SPECIALE SMASH REPAIRS | REPAIRS TO PN1312 FUSO CANTER | 1 | | 740.85 |
| INV 17221/1 | 01/02/2018 | SPECIALE SMASH REPAIRS | REPAIRS TO PN1312 FUSO CANTER | 1 | 740.85 | |
| EFT28991 | 09/02/2018 | STATE LAW PUBLISHER | SHIRE OF NORTHAM PLANNING SCHEME NO. 6 - AMENDMENT NO. 6 (GAZETTAL NOTICE) | 1 | | 1,609.08 |
| INV 160909 | 15/01/2018 | STATE LAW PUBLISHER | SHIRE OF NORTHAM PLANNING SCHEME NO. 6 - AMENDMENT NO. 10 (GAZETTAL NOTICE) | 1 | 320.28 | |
| INV 160908 | 15/01/2018 | STATE LAW PUBLISHER | SHIRE OF NORTHAM PLANNING SCHEME NO. 6 - AMENDMENT NO. 6 (GAZETTAL NOTICE) | 1 | 1,288.80 | |
| EFT28992 | 09/02/2018 | STEWART & HEATON CLOTHING CO.PTY LTD | UNIFORMS FOR BRENDON RUTTER | 1 | | 912.45 |
| INV SIN-282 | 302/01/2018 | STEWART & HEATON CLOTHING CO.PTY LTD | CESM UNIFORM FOR BRENDON RUTTER. | 1 | 450.46 | |





Date:01/03/2018USER:Kathy ScholzTime:8:10:34AMPAGE:18

| Cheque /EFT No | Date | Name | Invoice Description | Bank Code | INV Amount | Amount |
|-------------------|--------------|------------------------------------------|-----------------------------------------------------------------------------------------------------------------------------------------------------------------------------------------|--------------|---------------|-----------|
| INV SIN-282 | 711/01/2018 | STEWART & HEATON CLOTHING CO.PTY LTD | UNIFORMS FOR BRENDON RUTTER | 1 | 461.99 | |
| EFT28993 | 09/02/2018 | SWAN EVENT HIRE | 43 X 3X3 MTR MARQUEES WITH SIDES, AND LIGTS, INCLUDING FESTOON LIGHTS. I X STAGE AND STAGE COVER AND ASSOAICATED HARDWARE FOR 2017 CHRISTMAS ON FITZGERALDS | 1 | | 9,746.64 |
| INV 11922 | 04/01/2018 | SWAN EVENT HIRE | ADDITIONAL ITEMS NEEDED FOR MARQUEES- AVON RIVER FESTIVAL 2017 | 1 | 192.60 | |
| INV 11679 | 08/12/2017 | SWAN EVENT HIRE | 43 X 3X3 MTR MARQUEES WITH SIDES, AND LIGTS, INCLUDING FESTOON LIGHTS. 1 X STAGE AND STAGE COVER AND ASSOAICATED HARDWARE FOR 2017 CHRISTMAS ON FITZGERALDS | 1 | 9,554.04 | |
| EFT28994 | 09/02/2018 | THE WATERSHED | FITTINGS FOR BERT HAWKE OVAL | 1 | | 313.68 |
| INV 1016184 | 230/01/2018 | THE WATERSHED | FITTINGS FOR BERT HAWKE OVAL | 1 | 313.68 | |
| EFT28995 | 09/02/2018 | THE WEST AUSTRALIAN | SHORT BUT SWEET 2017 ADVERTISING - SUMMER HOLIDAY GUIDE. | 1 | | 1,650.00 |
| INV 1002256 | 5330/11/2017 | THE WEST AUSTRALIAN | SHORT BUT SWEET 2017 ADVERTISING - SUMMER HOLIDAY GUIDE. | 1 | 1,650.00 | |
| EFT28996 | 09/02/2018 | THE WORKWEAR GROUP | UNIFORM FOR BEV BULL. | 1 | - 11. | 502.35 |
| INV 1018020 | 0217/01/2018 | THE WORKWEAR GROUP | UNIFORM FOR ALISON ROWLAND. | 1 | 50.15 | |
| INV 1018493 | 3718/01/2018 | THE WORKWEAR GROUP | UNIFORM FOR BEV BULL. | 1 | 244.80 | |
| INV 1019085 | 5022/01/2018 | THE WORKWEAR GROUP | UNIFORMS FOR MARIE UNGVARY | 1 | 207.40 | |
| EFT28997 | 09/02/2018 | THYLACINE DESIGN & PROJECT MANAGEMENT | FEES FOR AEIC DOCUMENTATION STAGE 3 CLAIM #2 FOR REMAINING TENDERS | 1 | | 35,860.00 |
| INV 2010296 | 5124/01/2018 | THYLACINE DESIGN & PROJECT MANAGEMENT | FEES FOR AEIC DOCUMENTATION STAGE 3 CLAIM #2 FOR REMAINING TENDERS | 1 | 35,860.00 | |
| EFT28998 | 09/02/2018 | TOWN PLANNING URBAN DESIGN AND HERITAGE | PREPARATION OF THE NORTHAM CBD DEVELOPMENT AND CONNECTIVITY STRATEGY TASK 7 (PHASE 8) MODIFICATIONS TO DRAFT & PROJECT GENERAL - TASK 8 (PHASE 9) FINALISE & PRESENT STRATEGY. | 1 | | 1,262.25 |





| | 1/03/2018 3:10:34AM | | Shire of Northam | | R: Kathy Scholz E: 19 | |
|-------------------|------------------------|-----------------------------------------------------|-----------------------------------------------------------------------------------------------------------------------------------------------------------------------------------------|--------------|--------------------------|-----------|
| Cheque /EFT No | Date | Name | Invoice Description | Bank Code | INV Amount | Amount |
| INV 45176 | 31/12/2017 | TOWN PLANNING URBAN DESIGN AND HERITAGE | PREPARATION OF THE NORTHAM CBD DEVELOPMENT AND CONNECTIVITY STRATEGY TASK 7 (PHASE 8) MODIFICATIONS TO DRAFT & PROJECT GENERAL - TASK 8 (PHASE 9) FINALISE & PRESENT STRATEGY. | 1 | 1,262.25 | |
| EFT28999 | 09/02/2018 | WA RANGERS ASSOCIATION INC | RANGER MEMBERSHIP | 1 | | 240.00 |
| INV 56 | 21/01/2018 | WA RANGERS ASSOCIATION INC | RANGER MEMBERSHIP | 1 | 240.00 | |
| EFT29000 | 09/02/2018 | WESTWIDE AUTO ELECTRICS AND AIR CONDITIONING | BAKERS HILL 2.4 - CTEK 24V 14AMP BATTERY CHARGER AND CABLING (CHARGER TO BE FITTED BEHIND COMPUTER WITH 6MM CABLE OVER THE ROOF TO THE TRUCK) | 1 | | 1,660.00 |
| INV 7460 | 22/01/2018 | WESTWIDE AUTO ELECTRICS AND AIR CONDITIONING | GRASS VALLEY 4.4 - REPAIR WIRING TO FRIDGE BYPASS ISOLATOR WITH WATER PROOF COVER CIRCIT BREAKER NEXT TO ISOLATOR. LABEL BREAKER AND PLUG WITH "FRIDGE" | 1 | 463.50 | |
| INV 7461 | 22/01/2018 | WESTWIDE AUTO ELECTRICS AND AIR CONDITIONING | BAKERS HILL 2.4 - CTEK 24V 14AMP BATTERY CHARGER AND CABLING (CHARGER TO BE FITTED BEHIND COMPUTER WITH 6MM CABLE OVER THE ROOF TO THE TRUCK) | 1 | 1,196.50 | |
| EFT29001 | 09/02/2018 | WHEATBELT OFFICE & BUSINESS | PRINTER CARTRIDGES. | 1 | | 1,386.40 |
| INV 22919 | 25/01/2018 | MACHINES WHEATBELT OFFICE & BUSINESS MACHINES | PRINTER CARTRIDGES. | 1 | 1,333.70 | |
| INV 22918 | 24/01/2018 | WHEATBELT OFFICE & BUSINESS MACHINES | NETWORK CABLES FOR LIBRARY. | 1 | 52.70 | |
| EFT29002 | 09/02/2018 | WUNDOWIE AND DISTRICTS MENS SHED INC | INSTALL DRINKING FOUNTAIN AT WUNDOWIE PLAYGROUND | 1 | | 1,250.00 |
| INV 0000010 | 0422/01/2018 | WUNDOWIE AND DISTRICTS MENS SHED INC | INSTALL DRINKING FOUNTAIN AT WUNDOWIE PLAYGROUND | 1 | 1,250.00 | |
| EFT29003 | 15/02/2018 | AUSTRALIAN CIVILS PTY LTD | BERNARD PARK DRAINAGE BASIN IMPROVEMENTS 12 MONTH DEFECT PERIOD END DATE - 21/12/2017 | 2 | | 14,414.81 |
| INV T968 | 15/02/2018 | AUSTRALIAN CIVILS PTY LTD | BERNARD PARK DRAINAGE BASIN IMPROVEMENTS 12 MONTH DEFECT PERIOD END DATE - 21/12/2017 | 2 | 14,414.81 | |





| | 1/03/2018 3:10:34AM | | Shire of Northam | USER PAGE | readily borreate | |
|-------------------|------------------------|-----------------------------------------------------|------------------------------------------------------------------------------------------------------------------------------------------------------------------------|--------------|------------------|-----------|
| Cheque /EFT No | Date | Name | Invoice Description | Bank Code | INV Amount | Amount |
| EFT29004 | 15/02/2018 | BUILDER'S REGISTRATION BOARD OF WA | MONTHLY BSL FEES COLLECTED FOR THE BUILDING | 2 | | 4,320.02 |
| INV T995 | 15/02/2018 | BUILDER'S REGISTRATION BOARD OF WA | COMMISSION FOR THE MONTH OF JANUARY 2018. MONTHLY BSL FEES COLLECTED FOR THE BUILDING COMMISSION FOR THE MONTH OF JANUARY 2018. | 2 | 4,320.02 | |
| EFT29005 | 15/02/2018 | BUILDING AND CONSTRUCTION INDUSTRY TRAINING FUND | MONTHLY BCITF FEES COLLECTED FOR CONSTRUCTION TRAINING FUND FOR THE MONTH OF JANUARY 2018. | 2 | | 1,952.72 |
| INV T994 | 15/02/2018 | BUILDING AND CONSTRUCTION INDUSTRY TRAINING FUND | MONTHLY BCITF FEES COLLECTED FOR CONSTRUCTION TRAINING FUND FOR THE MONTH OF JANUARY 2018. | 2 | 1,952.72 | |
| EFT29006 | 15/02/2018 | J & A BUILDING PTY LTD | RETURN PAYMENT OF BCITF FEE TO J & A BUILDING AS HE PAID ONLINE AS WELL AND PROVIDED A RECEIPT FOR PAYMENT BLD APP NO 18010 - RECEIPT NO 110561 - 23/01/2018. | 2 | | 100.00 |
| INV T994 | 15/02/2018 | J & A BUILDING PTY LTD | RETURN PAYMENT OF BCITF FEE TO J & A BUILDING AS HE PAID ONLINE AS WELL AND PROVIDED A RECEIPT FOR PAYMENT BLD APP NO 18010 - RECEIPT NO 110561 - 23/01/2018. | 2 | 100.00 | |
| EFT29007 | 15/02/2018 | JOEL VINCENT DRAFFIN | REFUND KERB BOND FOR BLDG APP 16166 LOT 309 NO.3 CHIPPING RISE. | 2 | | 1,000.00 |
| INV T916 | 15/02/2018 | JOEL VINCENT DRAFFIN | REFUND KERB BOND FOR BLDG APP 16166 LOT 309 NO.3 CHIPPING RISE. | 2 | 1,000.00 | |
| EFT29008 | 15/02/2018 | LANSKEY CONSTRUCTION PTY LTD | BOND REFUND FOR KERB/FOOTPATH BLDG APPS 16240 & 16241 REC NO 97436. | 2 | | 3,000.00 |
| INV T942 | 15/02/2018 | LANSKEY CONSTRUCTION PTY LTD | BOND REFUND FOR KERB/FOOTPATH BLDG APPS 16240 & 16241 REC NO 97436. | 2 | 1,500.00 | |
| INV T943 | 15/02/2018 | LANSKEY CONSTRUCTION PTY LTD | & 16241 REC NO 97436. BOND REFUND FOR KERB/FOOTPATH BLDG APPS 16240 & 16241 REC NO 97436. | 2 | 1,500.00 | |
| EFT29009 | 15/02/2018 | PLUNKETT HOMES (1930) PTY LTD | BOND REFUND FOR BLDG APP 16254. | 2 | | 1,000.00 |
| INV T946 | 15/02/2018 | PLUNKETT HOMES (1930) PTY LTD | BOND REFUND FOR BLDG APP 16254. | 2 | 1,000.00 | |
| EFT29010 | 16/02/2018 | SPECIALISED TREE SERVICE | PRUNE TOWNSITE STREET TREES AS PER CONTRACT 19 OF 2015 - VARIATION #1 WUNDOWIE. | 1 | | 10,260.00 |





Date: USER: Kathy Scholz 01/03/2018 Shire of Northam PAGE: 21 Time: 8:10:34AM Bank INV Cheque /EFT No Code Amount Date Invoice Description Name Amount INV 2747 11/02/2018 SPECIALISED TREE SERVICE PRUNE TOWNSITE STREET TREES AS PER CONTRACT 19 10,260.00 1 OF 2015 - VARIATION #1 WUNDOWIE. EFT29011 16/02/2018 AG IMPLEMENTS NORTHAM PTY LTD REPLACEMENT HYDRAULIC HOSE 1 121.79 INV 321595 17/01/2018 AG IMPLEMENTS NORTHAM PTY LTD REPLACEMENT HYDRAULIC HOSE 121.79 1 16/02/2018 838.25 EFT29012 ALL-WAYS FOODS STOCK PURCHASES FOR NORTHAM POOL. 1 INV 35149 15/01/2018 ALL-WAYS FOODS STOCK PURCHASES FOR NORTHAM POOL. 485.54 INV 34974 03/01/2018 ALL-WAYS FOODS STOCK PURCHASES FOR NORTHAM POOL. 352.71 1 80.00 EFT29013 16/02/2018 ALLEN TONKIN DIAGNOSE AND REPORT ON FAULT FOR HARVEST BAN 1 HOTLINE 04/02/2018 ALLEN TONKIN DIAGNOSE AND REPORT ON FAULT FOR HARVEST BAN 80.00 INV 1032 1 HOTLINE EFT29014 16/02/2018 AUSTRAL MERCANTILE COLLECTIONS PTY FOR COLLECTION OF RATES OUTSTANDING. 21,755.52 1 LTD INV 80941 29/01/2018 AUSTRAL MERCANTILE COLLECTIONS PTY FOR COLLECTION OF RATES OUTSTANDING. 21,755.52 1 LTD EFT29015 16/02/2018 AUSTRALIA POST POSTAGE FOR KILLARA, LIBRARY & ADMIN - FEBRUARY 1,227.58 1 2018. INV 1007166403/02/2018 AUSTRALIA POST POSTAGE FOR KILLARA, LIBRARY & ADMIN - FEBRUARY 1 1.227.58 2018. MANAGEMENT OF INKPEN ROAD WASTE MANAGEMENT EFT29016 16/02/2018 AVON DEMOLITION & EARTHMOVING 1 1,568.00 FACILITY. 16/01/2018 TO 28/02/2018. 1,568.00 INV 0072 28/01/2018 AVON DEMOLITION & EARTHMOVING MANAGEMENT OF INKPEN ROAD WASTE MANAGEMENT 1 FACILITY. 16/01/2018 TO 28/02/2018. 16/02/2018 DOMESTIC & COMMERCIAL RUBBISH COLLECTION IN 37,585.64 EFT29017 AVON WASTE 1 THE SHIRE OF NORTHAM FOR THE FORTNIGHT ENDING 02/02/2018.

STOLEN.

3 X 240L GREEN WHEELIE BINS TO REPLACE THOSE

1

285.00

INV 0002800612/02/2018

AVON WASTE



| | 1/03/2018 :10:34AM | | Shire of Northam | | ER: Kathy Scho GE: 22 | lz |
|-------------------|-----------------------|---------------------------------|------------------------------------------------------------------------------------------------------------------|--------------|--------------------------|----------|
| Cheque /EFT No | Date | Name | Invoice Description | Bank Code | INV Amount | Amount |
| INV 28005 | 02/02/2018 | AVON WASTE | DOMESTIC & COMMERCIAL RUBBISH COLLECTION IN THE SHIRE OF NORTHAM FOR THE FORTNIGHT ENDING 02/02/2018. | 1 | 37,300.64 | |
| EFT29018 | 16/02/2018 | CDA AIR & SOLAR | ADMIN BUILDING. REPLACE PUMP TO A/C IN SERVER | 1 | | 583.40 |
| INV 0000203 | 931/01/2018 | CDA AIR & SOLAR | ROOM. MEMORIAL HALL. CHECK REPAIR A/C | 1 | 110.00 | |
| INV 0000212 | 907/02/2018 | CDA AIR & SOLAR | ADMIN BUILDING. REPLACE PUMP TO A/C IN SERVER | 1 | 363.40 | |
| INV 0000212 | 807/02/2018 | CDA AIR & SOLAR | ROOM. NORTHAM DEPOT. REPAIR AIRCONDITIONER, BLOWING HOT AIR ONLY. | 1 | 110.00 | |
| EFT29019 | 16/02/2018 | CENTRAL REGIONAL TAFE | MICROSOFT TRAINING FOR ANASTASIA WILLIAMS | 1 | | 646.56 |
| INV 10003278 | 8 16/01/2018 | CENTRAL REGIONAL TAFE | CONNIE JAUNCEY & MILTON BROOKS. MICROSOFT TRAINING FOR ANASTASIA WILLIAMS CONNIE JAUNCEY & MILTON BROOKS. | 1 | 646.56 | |
| EFT29020 | 16/02/2018 | COCA-COLA AMATIL (AUST) PTY LTD | STOCK PURCHASES FOR NORTHAM POOL. | 1 | | 1,145.54 |
| INV 2167409 | 424/01/2018 | COCA-COLA AMATIL (AUST) PTY LTD | STOCK PURCHASES FOR NORTHAM POOL | 1 | 148.51 | |
| INV 2167409 | 424/01/2018 | COCA-COLA AMATIL (AUST) PTY LTD | STOCK PURCHASES FOR NORTHAM POOL. | 1 | 997.03 | |
| EFT29021 | 16/02/2018 | COUNTRYWIDE POOLS | CHEMICALS FOR NORTHAM POOL. | 1 | | 601.42 |
| NV 24619 | 04/01/2018 | COUNTRYWIDE POOLS | POOL CHEMICALS FOR NORTHAM POOL. | 1 | 100.50 | |
| NV 24627 | 08/01/2018 | COUNTRYWIDE POOLS | POOL CHEMICALS NORTHAM BIN. | 1 | 38.53 | |
| NV 24649 | 09/01/2018 | COUNTRYWIDE POOLS | CHEMICALS FOR NORTHAM POOL | 1 | 38.53 | |
| NV 24659 | 10/01/2018 | COUNTRYWIDE POOLS | CHEMICALS FOR NORTHAM POOL. | 1 | 38.53 | |
| INV 24768 | 29/01/2018 | COUNTRYWIDE POOLS | CHEMICALS FOR NORTHAM POOL. | 1 | 385.33 | |
| EFT29022 | 16/02/2018 | DANIELS HEALTH SERVICES PTY LTD | BERNARD PARK PUBLIC TOILETS - SERVICING OF | 1 | | 344.52 |
| INV 1611562 | 30/11/2017 | DANIELS HEALTH SERVICES PTY LTD | SHARPS SAFES FOR NOVEMBER 2018. BERNARD PARK PUBLIC TOILETS - SERVICING OF SHARPS SAFES FOR NOVEMBER 2018. | 1 | 344.52 | |





| Date: 01/03/2018 Time: 8:10:34AM | | | Shire of Northam | USER: Kathy Scholz PAGE: 23 | | |
|-------------------------------------|--------------|------------------------------------------------|----------------------------------------------------------------------------------------------------------------|--------------------------------|---------------|------------|
| Cheque /EFT No | Date | Name | Invoice Description | Bank Code | INV Amount | Amount |
| EFT29023 | 16/02/2018 | DEBBIE HUGHES - PERTH FACE PAINTING COMPANY | FACE PAINTING, TEMPORARY TATTOOS AND BUBBLE-OLOGY FOR 2018 AUSTRALAI DAY IN BERNARD PARK FROM 1600-2030 | 1 | | 1,089.00 |
| INV 2588 | 24/01/2018 | DEBBIE HUGHES - PERTH FACE PAINTING COMPANY | FACE PAINTING, TEMPORARY TATTOOS AND BUBBLE-OLOGY FOR 2018 AUSTRALAI DAY IN BERNARD PARK FROM 1600-2030 | 1 | 1,089.00 | |
| EFT29024 | 16/02/2018 | DEPENDABLE LAUNDRY SOLUTIONS | FREIGHT COST FOR DELIVERY OF 2X DETERGENT DRAWER (under warranty) FOR MAYTAG WASHING MACHINES IN COTTAGE | 1 | | 27.50 |
| INV 2018063 | 306/02/2018 | DEPENDABLE LAUNDRY SOLUTIONS | FREIGHT COST FOR DELIVERY OF 2X DETERGENT DRAWER (under warranty) FOR MAYTAG WASHING MACHINES IN COTTAGE | 1 | 27.50 | |
| EFT29025 | 16/02/2018 | FIRE AND SAFETY WA | MAGNUM STEALTHFORCE BOOT, SIZE 10 & HALF - | 1 | | 174.58 |
| INV 30867 | 12/01/2018 | FIRE AND SAFETY WA | BRENDON RUTTER MAGNUM STEALTHFORCE BOOT, SIZE 10 & HALF - BRENDON RUTTER | 1 | 174.58 | |
| EFT29026 | 16/02/2018 | FIRM CONSTRUCTION PTY LTD | BUILDING CONSTRUCTION ABORIGINAL AND | 1 | | 283,808.04 |
| INV 0000136 | 6030/01/2018 | FIRM CONSTRUCTION PTY LTD | ENVIRONMENTAL INTERPRETIVE CENTRE BUILDING CONSTRUCTION ABORIGINAL AND ENVIRONMENTAL INTERPRETIVE CENTRE | 1 | 283,808.04 | |
| EFT29027 | 16/02/2018 | FRONTLINE FIRE & RESCUE EQUIPMENT | CLACKLINE 2.4 - OIL FILLER CAP TO SUIT DIESEL PUMP | 1 | | 22.00 |
| INV 59202 | 11/01/2018 | FRONTLINE FIRE & RESCUE EQUIPMENT | CLACKLINE 2.4 - OIL FILLER CAP TO SUIT DIESEL PUMP | 1 | 22.00 | |
| EFT29028 | 16/02/2018 | FULTON HOGAN INDUSTRIES PTY LTD | COLD MIX | 1 | | 2,816.00 |
| INV 1132630 | 0112/01/2018 | FULTON HOGAN INDUSTRIES PTY LTD | COLD MIX | 1 | 2,816.00 | |
| EFT29029 | 16/02/2018 | GETTING TECHNICAL | AUDIO VISUAL FOR 2018 AUSTRALIA DAY CONCERT | 1 | | 7,726.40 |
| INV 34 | 29/01/2018 | GETTING TECHNICAL | AUDIO VISUAL FOR 2017 CHRISTMAS ON FITZGERALD | 1 | 3,128.40 | |
| INV 32 | 29/01/2018 | GETTING TECHNICAL | AUDIO VISUAL FOR 2018 AUSTRALIA DAY CONCERT | 1 | 4,598.00 | |
| EFT29030 | 16/02/2018 | GIDGEGANNUP HORSE & PONY CLUB INC | KIDSPORT FUNDING | 1 | - | 150.00 |
| INV KS0161 | 3:08/02/2018 | GIDGEGANNUP HORSE & PONY CLUB INC | KIDSPORT FUNDING | 1 | 150.00 | |





Date: 01/03/2018

Time: 8:10:34AM

USER: Kathy Scholz PAGE: 24

| Cheque /EFT No | Date | Name | Invoice Description | Bank Code | INV Amount | Amount |
|-------------------|--------------|---------------------------------------------------|-------------------------------------------------------------------------------------------------------------------------|--------------|---------------|----------|
| EFT29031 | 16/02/2018 | GLENN STUART BEVERIDGE | 6 X GAS BOTTLE CAGE CONSTRUCT AND INSTALL | 1 | | 2,778.00 |
| INV 778 | 05/02/2018 | GLENN STUART BEVERIDGE | REPAIR PLAYGROUND AND FENCE AT HENRY STREET OVAL | 1 | 385.00 | |
| INV 777 | 05/02/2018 | GLENN STUART BEVERIDGE | REFIT 1 X SHADE SAIL AT BERNARD PARK PLAYGROUP AND 1 X SHADE SAIL AT BERNARD PARK | 1 | 396.00 | |
| INV 775 | 05/02/2018 | GLENN STUART BEVERIDGE | REPLACE TIMBER IN LADIES CHANGEROOMS, REPAIR CONDUIT ON POOL DECK, REMOVE BROKEN PIPE OUTSIDE OF MENS CHANGEROOMS | 1 | 220.00 | |
| INV 762 | 05/02/2018 | GLENN STUART BEVERIDGE | EMERGENCY REPAIR TO LESSER HALL EXTERNAL DOOR LOCK (DOOR THAT FACES BRIDGELEY COMMUNITY CENTRE) | 1 | 99.00 | |
| INV 766 | 05/02/2018 | GLENN STUART BEVERIDGE | BERNARD PARK. PRESSURE CLEAN GAZEBO, WATER PARK SHELTER AND PICNIC SHELTERS. | 1 | 616.00 | |
| INV 779 | 05/02/2018 | GLENN STUART BEVERIDGE | 6 X GAS BOTTLE CAGE CONSTRUCT AND INSTALL | 1 | 974.00 | |
| INV 784 | 06/02/2017 | GLENN STUART BEVERIDGE | WUNDOWIE POOL - REPAIR TO PIPE AT REAR OF TOILET | 1 | 88.00 | |
| EFT29032 | 16/02/2018 | GRAFTON ELECTRICS | REMEDY FAULTS WITH AERATOR IN SWAN ENCLOSURE | 1 | | 1,155.33 |
| INV 4689 | 08/12/2017 | GRAFTON ELECTRICS | REMEDY FAULTS WITH AERATOR IN SWAN ENCLOSURE | 1 | 1,155.33 | |
| EFT29033 | 16/02/2018 | GWY PAINTING SERVICE | CLACKLINE TOILETS. APPLY 2 X COATS OF ANTI GRAFFITI COATING. | 1 | | 6,611.00 |
| INV 1588 | 12/02/2018 | GWY PAINTING SERVICE | APEX PARK TOILET. APPLY 2 X COATS OF ANTI GRAFFITI COATING. | 1 | 1,859.00 | |
| INV 1589 | 12/02/2018 | GWY PAINTING SERVICE | BERNARD PARK TOILETS - 2 X COATS OF ANTI GRAFFITI COATING. | 1 | 2,101.00 | |
| INV 1590 | 12/02/2018 | GWY PAINTING SERVICE | CLACKLINE TOILETS. APPLY 2 X COATS OF ANTI GRAFFITI COATING. | 1 | 2,651.00 | |
| EFT29034 | 16/02/2018 | IN2 DIRECTIONS PTY LTD T/AS ONE WORLD LEARNING | OSH REP TRAINING FOR KIM COLBOURNE AND LOUISA DYER | 1 | | 2,390.00 |
| INV SON012 | 2025/01/2018 | IN2 DIRECTIONS PTY LTD T/AS ONE WORLD LEARNING | OSH REP TRAINING FOR KIM COLBOURNE AND LOUISA DYER | 1 | 2,390.00 | |
| EFT29035 | 16/02/2018 | IREDALE PEDERSEN HOOK ARCHITECTS | PROJECT MANAGEMENT - ABORIGINAL AND ENVIRONMENTAL INTERPRETIVE DESIGN | 1 | | 7,271.00 |
| INV 0000489 | 0601/02/2018 | IREDALE PEDERSEN HOOK ARCHITECTS | PROJECT MANAGEMENT - ABORIGINAL AND ENVIRONMENTAL INTERPRETIVE DESIGN | 1 | 7,271.00 | |





Shire of Northam

| Cheque /EFT No | Date | Name | Invoice Description | Bank Code | INV Amount | Amount |
|-------------------|-------------|-----------------------------------|-------------------------------------------------------------------------------------------------------------------------------------------------------------|--------------|---------------|----------|
| EFT29036 | 16/02/2018 | JOHN YOUNG | CROSSOVER REBATE FOR 2 BUNKER WAY NORTHAM | 1 | | 1,000.00 |
| INV 2BUNKI | E02/02/2018 | JOHN YOUNG | CROSSOVER REBATE FOR 2 BUNKER WAY NORTHAM | 1 | 500.00 | |
| INV 36WOOI | D02/02/2018 | JOHN YOUNG | CROSSOVER REBATE FOR 36 WOOD DRIVE NORTHAM | 1 | 500.00 | |
| EFT29037 | 16/02/2018 | KLEENWEST DISTRIBUTORS | TOILET KLEEN, GLOVES MED, PLASTIC LIDS, TOILET | 1 | | 233.53 |
| INV 0002901 | 417/01/2018 | KLEENWEST DISTRIBUTORS | ROLLS, PAPER TOWELS FOR KILLARA TOILET KLEEN, GLOVES MED, PLASTIC LIDS, TOILET ROLLS, PAPER TOWELS FOR KILLARA | 1 | 233.53 | |
| EFT29038 | 16/02/2018 | MALINOWSKI HOLDINGS PTY LTD | RENT - 174 FITZGERALD STREET, NORTHAM - JULY 2017 | 1 | | 916.66 |
| INV 02596 | 01/02/2018 | MALINOWSKI HOLDINGS PTY LTD | RENT - 174 FITZGERALD STREET, NORTHAM - JULY 2017 | 1 | 916.66 | |
| EFT29039 | 16/02/2018 | MARKETFORCE | MONTHLY COMMUNITY NEWSLETTER - HILLS GAZETTE | 1 | | 1,526.00 |
| INV 18760 | 18/12/2017 | MARKETFORCE | MONTHLY COMMUNITY NEWSLETTER - HILLS GAZETTE | 1 | 1,526.00 | |
| EFT29040 | 16/02/2018 | MOORE STEPHENS (WA) PTY LTD | FINANCIAL REPORTING WORKSHOP ON 18TH MAY 2018 - | 1 | | 1,650.00 |
| INV MAY 18 | 01/02/2018 | MOORE STEPHENS (WA) PTY LTD | ATTENDEE ZOE MACDONALD - ACCOUNTANT. FINANCIAL REPORTING WORKSHOP ON 18TH MAY 2018 - ATTENDEE ZOE MACDONALD - ACCOUNTANT. | 1 | 1,650.00 | |
| EFT29041 | 16/02/2018 | NORTHAM & DISTRICTS GLASS SERVICE | STONE WAS FLICKED UP DURING WHIPPER SNIPPING | 1 | | 1,042.30 |
| INV 0000685 | 04/01/2018 | NORTHAM & DISTRICTS GLASS SERVICE | AND BROKE SIDE WINDOW OF UTE. STONE WAS FLICKED UP DURING WHIPPER SNIPPING AND BROKE SIDE WINDOW OF UTE. | 1 | 434.00 | |
| INV 809 | 02/02/2018 | NORTHAM & DISTRICTS GLASS SERVICE | FIT FRONT GLASS SUPPLIED BY SHIRE OF NORTHAM TO AMMANN STEEL DRUM LOADER LOCATED AT CARTER ROAD (OFF NORTHAM-YORK ROAD) CONTACT SANTO 0447 983 945 | 1 | 302.50 | |
| INV 817 | 06/02/2018 | NORTHAM & DISTRICTS GLASS SERVICE | HUGO THROSSELL MEMORIAL. REPLACE TOUGHENED GLASS COVER TO PLAQUE. | 1 | 305.80 | |
| EFT29042 | 16/02/2018 | NORTHAM HOLDEN | PURCHASE OF NEW HOLDEN CAPTIVA LTZ AWD AUTO 2.2TD WHITE AS PER QUOTE C/W FIRE EXTINGUISHER FIRST AID KIT | 1 | | 7,940.70 |





| Date: 01/03/2018 Time: 8:10:34AM | | | Shire of Northam | USER: Kathy Scholz PAGE: 26 | | |
|-------------------------------------|--------------|----------------------------------------------------------------------------------|-------------------------------------------------------------------------------------------------------------------|--------------------------------|---------------|----------|
| Cheque /EFT No | Date | Name | Invoice Description | Bank Code | INV Amount | Amount |
| INV 2070 | 01/02/2018 | NORTHAM HOLDEN | PURCHASE OF NEW HOLDEN CAPTIVA LTZ AWD AUTO 2.2TD WHITE AS PER QUOTE C/W FIRE EXTINGUISHER FIRST AID KIT | 1 | 7,940.70 | |
| EFT29043 | 16/02/2018 | OMEGA PEST CONTROL PTY LTD T/A | QUARTERLY RODENT BAITING AT ASSORTED SHIRE | 1 | 2.1 | 1,269.71 |
| INV 38613 | 08/11/2017 | STEWARTS PEST CONTROL OMEGA PEST CONTROL PTY LTD T/A STEWARTS PEST CONTROL | PROPERTIES. QUARTERLY RODENT BAITING AT ASSORTED SHIRE PROPERTIES. | 1 | 1,269.71 | |
| EFT29044 | 16/02/2018 | OXTER SERVICES | PLINTH FOR BALLOONING RECORDS PLAQUE | 1 | | 7,609.26 |
| INV 19234 | 06/02/2018 | OXTER SERVICES | PLINTH FOR BALLOONING RECORDS PLAQUE | 1 | 5,115.00 | |
| INV 19165 | 23/01/2018 | OXTER SERVICES | WUNDOWIE DEPOT. SUPPLY 1 X CARTON OF TOILET PAPER. | 1 | 118.26 | |
| INV 19219 | 02/02/2018 | OXTER SERVICES | WUNDOWIE TOILETS. MONTHLY CLEANS FOR 15/01/2018 TO 31/01/2018. | 1 | 510.40 | |
| INV 19220 | 02/02/2018 | OXTER SERVICES | KATRINE TOILETS, CLEANING FOR 15/01/2018 TO 31/01/2018. | 1 | 291.50 | |
| INV 19221 | 02/02/2018 | OXTER SERVICES | CEMETERY TOILETS. MONTHLY CLEANING FOR 15/01/2018 TO 31/01/2018. | 1 | 291.50 | |
| INV 19218 | 02/02/2018 | OXTER SERVICES | BAKERS HILL PAVILLION. CLEANING FOR 15/01/2018 TO 31/01/2018. | 1 | 291.50 | |
| INV 19217 | 02/02/2018 | OXTER SERVICES | BAKERS HILL TOILETS. CLEANING FOR 15/01/2018 TO 31/01/2018. | 1 | 524.70 | |
| INV 19216 | 02/02/2018 | OXTER SERVICES | CLACKLINE TOILETS. CLEANING FOR 15/01/2018 TO 31/01/2018. | 1 | 466.40 | |
| EFT29045 | 16/02/2018 | PAUL ROBINSON | VOICE OF LEGENDS ENTERTAINMENT FOR KILLARA DAY CENTRE CLIENTS | 1 | | 100.00 |
| INV 53 | 08/02/2018 | PAUL ROBINSON | VOICE OF LEGENDS ENTERTAINMENT FOR KILLARA DAY CENTRE CLIENTS | 1 | 100.00 | |
| EFT29046 | 16/02/2018 | PFD FOOD SERVICES PTY LTD | STOCK PURCHASES FOR NORTHAM POOL. | 1 | | 3,985.00 |
| INV KI6714 | 7829/12/2017 | PFD FOOD SERVICES PTY LTD | STOCK PURCHASES FOR NORTHAM SWIMMING POOL. | 1 | 1,022.60 | |
| INV KI7816 | 4810/01/2018 | PFD FOOD SERVICES PTY LTD | CLEANING PRODUCTS FOR NORTHAM POOL. | 1 | 112.35 | |
| INV KI7816 | 4810/01/2018 | PFD FOOD SERVICES PTY LTD | STOCK PURCHASES FOR NORTHAM POOL. | 1 | 137.40 | |





Shire of Northam

| Cheque /EFT No | Date | Name | Invoice Description | Bank Code | INV Amount | Amount |
|-------------------|--------------|-----------------------------------|---------------------------------------------------------------------------------------------------------------|--------------|---------------|----------|
| INV KI88530 | 0519/01/2018 | PFD FOOD SERVICES PTY LTD | STOCK PURCHASES FOR NORTHAM POOL. | 1 | 2,712.65 | |
| EFT29047 | 16/02/2018 | SCHWEPPES PTY LTD | STOCK PURCHASES FOR NORTHAM POOL | 1 | | 533.25 |
| INV 0807493 | 501/12/2017 | SCHWEPPES PTY LTD | STOCK PURCHASES FOR NORTHAM POOL. | 1 | 136.59 | |
| INV 0807435 | 5110/11/2017 | SCHWEPPES PTY LTD | STOCK PURCHASES FOR NORTHAM POOL | 1 | 396.66 | |
| EFT29048 | 16/02/2018 | SPORTSPOWER NORTHAM | CHRISTMAS GIFT VOUCHERS | 1 | | 1,190.00 |
| INV 2476 | 31/01/2018 | SPORTSPOWER NORTHAM | CHRISTMAS GIFT VOUCHERS | 1 | 950.00 | |
| INV 2473 | 31/01/2018 | SPORTSPOWER NORTHAM | ADVERTISING SHOP LOCAL BUY LOCAL PROMOTION | 1 | 240.00 | |
| EFT29049 | 16/02/2018 | ST JOHN AMBULANCE AUSTRALIA | FIRST AID KIT SERVICING FOR NORTHAM POOL. | 1 | | 391.42 |
| INV CYINV | 0030/01/2018 | ST JOHN AMBULANCE AUSTRALIA | SERVICING OF FIRST AID KIT - KILLARA. | 1 | 94.50 | |
| INV CYINVO | 0030/01/2018 | ST JOHN AMBULANCE AUSTRALIA | SERVICING OF FIRST AID KIT - WUNDOWIE POOL. | 1 | 102.96 | |
| INV CYINVO | 0030/01/2018 | ST JOHN AMBULANCE AUSTRALIA | SERVICING OF FIRST AID KIT - REC CENTRE. | 1 | 88.30 | |
| INV CYINVO | 0030/01/2018 | ST JOHN AMBULANCE AUSTRALIA | FIRST AID KIT SERVICING FOR NORTHAM POOL. | 1 | 105.66 | |
| EFT29050 | 16/02/2018 | TALIS CONSULTANTS PTY LTD | FURTHER INFO REQUEST AND REPORTING FOR THE INKPEN WASTE MANAGEMENT FACILITY LICENCE AND WORKS APPROVAL. | 1 | Χ | 2,057.00 |
| INV 16425 | 31/01/2018 | TALIS CONSULTANTS PTY LTD | FURTHER INFO REQUEST AND REPORTING FOR THE INKPEN WASTE MANAGEMENT FACILITY LICENCE AND WORKS APPROVAL. | 1 | 2,057.00 | |
| EFT29051 | 16/02/2018 | THE FLUFFY DUCKLINGS DAY CARE INC | ADDITIONAL ITEMS FOR DAYCARE FACILITY NEW | 1 | | 4,349.68 |
| INV 001 | 09/02/2018 | THE FLUFFY DUCKLINGS DAY CARE INC | BUILDING. ADDITIONAL ITEMS FOR DAYCARE FACILITY NEW BUILDING. | 1 | 4,349.68 | |
| EFT29052 | 16/02/2018 | THE WORKWEAR GROUP | UNIFORM FOR SHANE MOOREHEAD | 1 | | 680.80 |
| INV 1020195 | 625/01/2018 | THE WORKWEAR GROUP | UNIFORM FOR KATHY SCHOLZ | 1 | 334.05 | |
| INV 476540 | 07/02/2018 | THE WORKWEAR GROUP | UNIFORM ARRIVED DAMAGED KATHY SCHOLZ | 1 | -72.25 | |
| INV 1019869 | 424/01/2018 | THE WORKWEAR GROUP | UNIFORM FOR SHANE MOOREHEAD | 1 | 419.00 | |





| | 1/03/2018 3:10:34AM | | Shire of Northam | | ER: Kathy Scho GE: 28 | dz |
|-------------------|------------------------|--------------------------------------------|---------------------------------------------------------------------------------------------------------------------------------------------|--------------|--------------------------|----------|
| Cheque /EFT No | Date | Name | Invoice Description | Bank Code | INV Amount | Amount |
| EFT29053 | 16/02/2018 | TOWN PLANNING URBAN DESIGN AND HERITAGE | PREPARATION OF THE NORTHAM CBD DEVELOPMENT AND CONNECTIVITY STRATEGY TASK 6 (PHASE 7) & TASK 8 (PHASE 9). | 1 | | 8,626.75 |
| INV 45368 | 31/01/2018 | TOWN PLANNING URBAN DESIGN AND HERITAGE | PREPARATION OF THE NORTHAM CBD DEVELOPMENT AND CONNECTIVITY STRATEGY TASK 6 (PHASE 7) & TASK 8 (PHASE 9). | 1 | 8,626.75 | |
| EFT29054 | 16/02/2018 | VALLEY FORD | 140,000KM SERVICE TO FORD RANGER 4X4 UTE PN1503 - N11120 | 1 | | 500.00 |
| NV FOCF65 | 5816/01/2018 | VALLEY FORD | PROJECT DEVELOPMENT MANAGER VEHICLE. 140,000KM SERVICE TO FORD RANGER 4X4 UTE PN1503 - N11120 PROJECT DEVELOPMENT MANAGER VEHICLE. | 1 | 500.00 | |
| EFT29055 | 16/02/2018 | VERMEER (WA & NT) | 4 X BLADES FOR WOODCHIPPER PART NUMBER 156811001, 12 X BOLTS FOR WOODCHIPPER PART NUMBER 508478100 | 1 | | 421.87 |
| NV 103561 | 17/01/2018 | VERMEER (WA & NT) | 4 X BLADES FOR WOODCHIPPER PART NUMBER 156811001, 12 X BOLTS FOR WOODCHIPPER PART NUMBER 508478100 | 1 | 421.87 | |
| EFT29056 | 16/02/2018 | VODAFONE | HARVEST BAN LINE 01/02/2018 TO 28/02/2018. | 1 | | 1,443.86 |
| NV 1119073 | 3506/02/2018 | VODAFONE | HARVEST BAN LINE 01/02/2018 TO 28/02/2018. | 1 | 1,443.86 | |
| EFT29057 | 20/02/2018 | COUNTRYWIDE POOLS | LIQUID CHLORINE FOR BAKERS HILL OVAL & FOOT VALVE FOR WUNDOWIE OVAL. | 1 | | 1,116.40 |
| NV 24777 | 30/01/2018 | COUNTRYWIDE POOLS | LIQUID CHLORINE FOR BAKERS HILL OVAL & FOOT | 1 | 473.03 | |
| NV 24776 | 30/01/2018 | COUNTRYWIDE POOLS | VALVE FOR WUNDOWIE OVAL. SHARPEN & SERVICE HEDGE TRIMMER & UNBLOCK EXHAUST ON STIHL BRUSHCUTTER. | 1 | 120.50 | |
| NV 24773 | 30/01/2018 | COUNTRYWIDE POOLS | 10 X 12" EDGER BLADES FOR ENGINEERING SERVICES. | 1 | 100.00 | |
| NV 24755 | 25/01/2018 | COUNTRYWIDE POOLS | REPAIR HUSQVARNA CHAINSAW. | 1 | 242.17 | |
| NV 24753 | 25/01/2018 | COUNTRYWIDE POOLS | 6 X CHAINSAW 1/8 FILES FOR ENGINEERING SERVICES. | 1 | 23.10 | |
| INV 24880 | 13/02/2018 | COUNTRYWIDE POOLS | 2 X POLE SAW CHAINS & 1 X CHAINSAW CHAIN FOR ENGINEERING SERVICES. | 1 | 157.60 | |





Shire of Northam

| Cheque /EFT No | Date | Name | Invoice Description | Bank Code | INV Amount | Amount |
|-------------------|--------------|-------------------------------------------------------|----------------------------------------------------------------------------------------------------------------------------------------------------|--------------|---------------|----------|
| EFT29058 | 20/02/2018 | HOST AUTO REPAIRS | ANNUAL SERVICE OF TOYOTA LANDCRUISER 1EFJ949 BAKERS HILL LT. | 1 | | 914.65 |
| INV 61390 | 28/09/2017 | HOST AUTO REPAIRS | ANNUAL SERVICE ON TOYOTA LANDCRUISER 1DJA799 CLACKLINE LT. | 1 | 446.25 | |
| INV 61369 | 12/10/2017 | HOST AUTO REPAIRS | ANNUAL SERVICE OF TOYOTA LANDCRUISER 1EFJ949 BAKERS HILL LT. | 1 | 468.40 | |
| EFT29059 | 20/02/2018 | JONES CONTRACTING PTY LTD | 693 TONNE OF GRAVEL DURING THE PERIOD 13/12/17 TO 21/12/17 FOR JENNAPULLIN ROAD ON DOCKET# 18064, 18066, 18071, 18078, 18116, 18086 & 18126. | 1 | | 8,835.42 |
| INV 3818 | 31/12/2017 | JONES CONTRACTING PTY LTD | 22.20 TONNES OF GRAVEL FROM 11/12/2017 DOCKET# 18056. | 1 | 244.20 | |
| INV 3818 | 31/12/2017 | JONES CONTRACTING PTY LTD | 693 TONNE OF GRAVEL DURING THE PERIOD 13/12/17 TO 21/12/17 FOR JENNAPULLIN ROAD ON DOCKET# 18064, 18066, 18071, 18078, 18116, 18086 & 18126. | 1 | 7,623.00 | |
| INV 3818 | 31/12/2017 | JONES CONTRACTING PTY LTD | 88.02 TONNE OF GRAVEL ON 06/12/2017 DOCKET#18496. | 1 | 968.22 | |
| EFT29060 | 20/02/2018 | SKILL HIRE WA PTY LTD | LABOUR HIRE FOR ROBERT WILSON FOR THE PERIOD 15/01/18 TO 20/01/18. | 1 | | 3,909.46 |
| INV AP51478 | 8:23/01/2018 | SKILL HIRE WA PTY LTD | LABOUR HIRE FOR ROBERT WILSON FOR THE PERIOD 15/01/18 TO 20/01/18. | 1 | 2,208.12 | |
| INV AP5154 | 0'01/02/2018 | SKILL HIRE WA PTY LTD | LABOUR HIRE FOR ROBERT WILSON FOR THE PERIOD 22/01/18 TO 27/01/18. | 1 | 1,701.34 | |
| EFT29061 | 21/02/2018 | AUSTRALASIAN PERFORMING RIGHT ASSOCIATION LTD APRA | LICENCE FOR THE PERIOD 01/01/2018 TO 31/12/2018 FOR RETAIL & GENERAL BACKGROUND MUSIC, LIVE ARTIST PERFORMANCES & MUSIC ON HOLD. | 1 | | 473.26 |
| INV 0119090 | 0501/02/2018 | AUSTRALASIAN PERFORMING RIGHT ASSOCIATION LTD APRA | LICENCE FOR THE PERIOD 01/01/2018 TO 31/12/2018 FOR RETAIL & GENERAL BACKGROUND MUSIC, LIVE ARTIST PERFORMANCES & MUSIC ON HOLD. | 1 | 473.26 | |
| EFT29062 | 21/02/2018 | COUNTRY COPIERS NORTHAM | COLOUR COPIER SERVICE/METER READING ADMIN COPIER. | 1 | 7 3 7 | 1,693.45 |
| INV S6724 | 14/02/2018 | COUNTRY COPIERS NORTHAM | COLOUR COPIER SERVICE/METER READING ADMIN COPIER. | 1 | 1,693.45 | |
| EFT29063 | 21/02/2018 | DIRECTIONS WORKFORCE SOLUTIONS | MENTORING FOR AEIC TRAINEE YVONNE RYDER FOR JANUARY 2018. | 1 | | 220.00 |





USER: Kathy Scholz PAGE: 30

| Cheque /EFT No | Date | Name | Invoice Description | Bank Code | INV Amount | Amount |
|-------------------|--------------|--------------------------------|------------------------------------------------------------------------------------------------------------------|--------------|---------------|-----------|
| INV INV-020 | 0212/02/2018 | DIRECTIONS WORKFORCE SOLUTIONS | MENTORING FOR AEIC TRAINEE YVONNE RYDER FOR JANUARY 2018. | 1 | 220.00 | |
| EFT29064 | 21/02/2018 | DUNNING INVESTMENTS PTY LTD | FUEL CHARGES FOR JANURARY 2018. | 1 | | 19,449.65 |
| INV JANUA | R31/01/2018 | DUNNING INVESTMENTS PTY LTD | FUEL CHARGES FOR JANURARY 2018. | | 19,449.65 | |
| EFT29065 | 21/02/2018 | LANDGATE | GROSS RENTAL VALUATIONS CHARGEABLE SCHEDULE NO: G2018/1 DATED 16/12/17 TO 12/01/18. | 1 | 3.52 | 666.52 |
| INV 336760- | 1(23/01/2018 | LANDGATE | GROSS RENTAL VALUATIONS CHARGEABLE SCHEDULE NO: G2018/1 DATED 16/12/17 TO 12/01/18. | 1 | 423.82 | |
| INV 336790- | 1(24/01/2018 | LANDGATE | RURAL UV'S CHARGEABLE SCHEDULE R2018/1 DATED 25/11/17 TO 05/01/18 & SCHEDULE R2018/2 DATED 06/01/18 TO 19/01/18. | 1 | 242.70 | |
| EFT29066 | 21/02/2018 | NORTHAM FEED & HIRE | DOG LEAD FOR RANGER SERVICES. | 1 | | 12.90 |
| INV 0000110 | 0605/02/2018 | NORTHAM FEED & HIRE | DOG LEAD FOR RANGER SERVICES. | 1 | 12.90 | |
| EFT29067 | 21/02/2018 | NORTHAM TOWING SERVICE | REMOVAL OF ABANDONED IN KEP TRACK ACROSS ROAD FROM FOUNDARY PLACE, WUNDOWIE. | 1 | _ | 460.90 |
| INV 206584 | 11/01/2018 | NORTHAM TOWING SERVICE | REMOVE SMASHED UP, GREY COMMODORE SEDAN FROM 10 GREY STREET, NORTHAM | 1 | 88.00 | |
| INV 206610 | 19/01/2018 | NORTHAM TOWING SERVICE | REMOVAL OF ABANDONED IN KEP TRACK ACROSS ROAD FROM FOUNDARY PLACE, WUNDOWIE. | 1 | 196.90 | |
| INV 206644 | 31/01/2018 | NORTHAM TOWING SERVICE | REMOVE ABANDOND VEHICLE | 1 | 88.00 | |
| INV 206681 | 08/02/2018 | NORTHAM TOWING SERVICE | REMOVAL OF ABANDONED VEHICLE FROM LANEWAY CHIDLOW ST NORTHAM TO SHIRE IMPOUND YARD ON 07/02/2018. | 1 | 88.00 | |
| EFT29068 | 21/02/2018 | THE LIONS CLUB OF NORTHAM | ASSORTED STOCK PURCHASE FOR NORTHAM VISITOR CENTRE. | 1 | | 74.00 |
| INV 76 | 12/02/2018 | THE LIONS CLUB OF NORTHAM | ASSORTED STOCK PURCHASE FOR NORTHAM VISITOR CENTRE. | 1 | 74.00 | |
| EFT29069 | 21/02/2018 | WA CONTRACT RANGER SERVICES | CAT IMPOUND & TEMPORARY CARE FOR JANUARY 2018. | 1 | | 1,430.00 |
| INV 01361 | 06/02/2018 | WA CONTRACT RANGER SERVICES | CAT IMPOUND & TEMPORARY CARE FOR JANUARY 2018. | 1 | 1,430.00 | |





Date: USER: Kathy Scholz 01/03/2018 Shire of Northam PAGE: 31 Time: 8:10:34AM INV Cheque /EFT Bank No Code Amount Date Invoice Description Name Amount EFT29070 21/02/2018 ASSOCIATE MEMBERSHIP 2017/18 (6 MONTHS/ HALF 71.50 WESTERN AUSTRALIAN INDIGENOUS 1 TOURISM OPERATORS COUNCIL (WAITOC) YEARLY). INV 0000189105/02/2018 WESTERN AUSTRALIAN INDIGENOUS ASSOCIATE MEMBERSHIP 2017/18 (6 MONTHS/ HALF 1 71.50 TOURISM OPERATORS COUNCIL (WAITOC) YEARLY). EFT29071 21/02/2018 PUMA FUEL FOR JANUARY 2018. 1 2,020.00 WRIGHT EXPRESS AUSTRALIA PTY LTD (PUMA ENERGY) **INV 38** 31/01/2018 WRIGHT EXPRESS AUSTRALIA PTY LTD PUMA FUEL FOR JANUARY 2018. 2,020.00 1 (PUMA ENERGY) 15,881.00 EFT29072 23/02/2018 SPECIALISED TREE SERVICE PRUNE TOWNSITE STREET TREES AS PER CONTRACT 19 1 OF 2015 - VARIATION #1 WUNDOWIE. INV 2762 21/02/2018 SPECIALISED TREE SERVICE REMOVE 3 LARGE MARRI TREES INSIDE FRNCE LINE ON 6,270.00 1 TAMMA ROAD AS PER EMAIL 13/2/2018, PRUNE TOWNSITE STREET TREES AS PER CONTRACT 19 6,840.00 INV 2756 16/02/2018 SPECIALISED TREE SERVICE 1 OF 2015 - VARIATION #1 WUNDOWIE. INV 2757 16/02/2018 SPECIALISED TREE SERVICE TRIM LARGE LILAC TREE OVERHANGING FENCE AS PER 1 530.00 ICS70182 INV 2757 16/02/2018 SPECIALISED TREE SERVICE PRUNING TREES AS PER ICS69468 - 3 DOCTORS DRIVE 360.00 INV 2763 21/02/2018 SPECIALISED TREE SERVICE REMOVE ALEPPO PINE (DEAD) FROM BERNARD PARK. 1 1,881.00 23/02/2018 245.99 EFT29073 AG IMPLEMENTS NORTHAM PTY LTD 3.9MM DIAMOND EDGE WHIPPER SNIPPER CORD 1 233.20 INV 321173 10/01/2018 AG IMPLEMENTS NORTHAM PTY LTD 3.9MM DIAMOND EDGE WHIPPER SNIPPER CORD INV 321516 16/01/2018 AG IMPLEMENTS NORTHAM PTY LTD TOP LINKAGE PIN 12.79 23/02/2018 BERNARD PARK TOILETS. MONTHLY WATERLESS 2,306.70 EFT29074 ANDY'S PLUMBING SERVICE 1 URINAL SERVICING. INV A17900 15/02/2018 266.20 ANDY'S PLUMBING SERVICE NORTHAM DEPOT. REPAIR/REPLACE TAP TO SHOWER. 1 CAN'T BE TURNED OFF INV A17901 15/02/2018 ANDY'S PLUMBING SERVICE BERNARD PARK TOILETS. MONTHLY WATERLESS 429.00 1 URINAL SERVICING. INV A17902 15/02/2018 ANDY'S PLUMBING SERVICE BERNARD PARK TOILETS. MONTHLY WATERLESS 880.00 URINAL SERVICING. KURINGAL VILLAGE UNIT 5. REPAIR/REPLACE TAP TO INV A17903 15/02/2018 ANDY'S PLUMBING SERVICE 1 731.50 WASHING MACHINE.





USER: Kathy Scholz PAGE: 32

| Cheque /EFT No | Date | Name | Invoice Description | Bank Code | INV Amount | Amount |
|-------------------|--------------|-------------------------------------------------------------|-----------------------------------------------------------------------|--------------|---------------|-----------|
| EFT29075 | 23/02/2018 | APPLIED INDUSTRIAL TECHNOLOGIES T/A NORTHAM BEARINGS | 6MM BINDER FOR PLANT TRAILER | 1 | | 95.03 |
| INV 6050457 | 08/01/2018 | APPLIED INDUSTRIAL TECHNOLOGIES T/A NORTHAM BEARINGS | SNAP HOOKS & D SHACKLES FOR AERO MAINTENANCE. | 1 | 12.65 | |
| INV 6053600 | 12/01/2018 | APPLIED INDUSTRIAL TECHNOLOGIES T/A NORTHAM BEARINGS | FITTING FOR FLOOD MITIGATION PUMP | 1 | 35.23 | |
| INV 6057864 | 22/01/2018 | APPLIED INDUSTRIAL TECHNOLOGIES T/A NORTHAM BEARINGS | 6MM BINDER FOR PLANT TRAILER | 1 | 47.15 | |
| EFT29076 | 23/02/2018 | AUSTRALIAN SERVICES UNION | Payroll deductions | 1 | | 27.45 |
| INV DEDUC | T20/02/2018 | AUSTRALIAN SERVICES UNION | Payroll deductions | | 27.45 | |
| EFT29077 | 23/02/2018 | AUSTRALIAN TAXATION OFFICE - PAYG | PAYG PAY RUN WEEK END 20/02/2018 & INTERIM PAY 9/2/2018 & 14/02/2018. | 1 | | 57,260.00 |
| INV PAYG 2 | 0.20/02/2018 | AUSTRALIAN TAXATION OFFICE - PAYG | PAYG PAY RUN WEEK END 20/02/2018 & INTERIM PAY 9/2/2018 & 14/02/2018. | 1 | 57,260.00 | |
| EFT29078 | 23/02/2018 | AUTOPRO NORTHAM | 2 X JUMP STARTERS FOR RANGER SERVICES. | 1 | | 332.17 |
| INV 706498 | 05/01/2018 | AUTOPRO NORTHAM | 2 X JUMP STARTERS FOR RANGER SERVICES. | 1 | 310.64 | |
| INV 707994 | 16/01/2018 | AUTOPRO NORTHAM | BOX OF 24V MARKER LIGHTS | 1 | 6.90 | |
| INV 704935 | 22/12/2017 | AUTOPRO NORTHAM | TRAILER CONNECTOR PLUG | 1 | 14.63 | |
| EFT29079 | 23/02/2018 | AVN NORTHAM PTY LTD T/AS AVON VALLEY NISSAN & MITSUBISHI | VEHICLE SERVICE | 1 | | 1,320.30 |
| INV 304335 | 12/01/2018 | AVN NORTHAM PTY LTD T/AS AVON VALLEY NISSAN & MITSUBISHI | 30,000KM SERVICE FOR PN1613 TO BE CONDUCTED WED 10 JANUARY 2018 | 1 | 292.35 | |
| INV 304923 | 23/01/2018 | AVN NORTHAM PTY LTD T/AS AVON VALLEY NISSAN & MITSUBISHI | VEHICLE SERVICE | 1 | 728.30 | |
| INV 304965 | 24/01/2018 | AVN NORTHAM PTY LTD T/AS AVON VALLEY NISSAN & MITSUBISHI | VEHICLE SERVICE | 1 | 299.65 | |
| EFT29080 | 23/02/2018 | AVON DEMOLITION & EARTHMOVING | MANAGEMENT OF INKPEN ROAD WASTE 30/01/2018 TO 11/02/2018 | 1 | | 1,568.00 |
| INV 0074 | 11/02/2018 | AVON DEMOLITION & EARTHMOVING | MANAGEMENT OF INKPEN ROAD WASTE 30/01/2018 TO 11/02/2018 | 1 | 1,568.00 | |



Shire of Northam

| Cheque /EFT No | Date | Name | Invoice Description | Bank Code | INV Amount | Amount |
|-------------------|--------------|------------------------------------------|-------------------------------------------------------------------------------------------------------------------------------------------------------------------------------------------------------------------------------------------------------------------------|--------------|---------------|----------|
| EFT29081 | 23/02/2018 | AVON HILLS ENVIRONMENTAL | FIREBREAK & FUEL REDUCTION - 238 BENRUA RD. | 1 | | 2,497.00 |
| INV 380 | 15/02/2018 | AVON HILLS ENVIRONMENTAL | FIREBREAK & FUEL REDUCTION - 238 BENRUA RD. | 1 | 880.00 | |
| INV 379 | 15/02/2018 | AVON HILLS ENVIRONMENTAL | FIREBREAK & FUELOAD REDUCTION - 18 KIMBERLEY ROAD, CLACKLINE (A835) | 1 | 187.00 | |
| INV 381 | 15/02/2018 | AVON HILLS ENVIRONMENTAL | FIREBREAK & FUELOAD 42 TAMARILLO COURT | 1 | 550.00 | |
| INV 382 | 15/02/2018 | AVON HILLS ENVIRONMENTAL | FIREBREAK & FUELOAD REDUCTION 14 BROCKMAN STREET. | 1 | 880.00 | |
| EFT29082 | 23/02/2018 | AVON PAPER SHRED | 240ltr BIN PAPER SHRED FOR KILLARA | 1 | | 60.00 |
| INV 778 | 07/02/2018 | AVON PAPER SHRED | 240ltr BIN PAPER SHRED FOR KILLARA | 1 | 60.00 | |
| EFT29083 | 23/02/2018 | AVON VALLEY ARTS SOCIETY (INC) | ANNUAL SPONSORSHIP 2017-2018 | 1 | | 5,000.00 |
| INV 0004865 | 5802/02/2018 | AVON VALLEY ARTS SOCIETY (INC) | ANNUAL SPONSORSHIP 2017-2018 | 1 | 5,000.00 | |
| EFT29084 | 23/02/2018 | AVON VALLEY CONTRACTORS | CARTING OF GREEN WASTE FROM TRIMMER AND WARIIN ROADS TO OLD QUARRY ROAD WASTE | 1 | | 2,750.00 |
| INV 2154 | 19/02/2018 | AVON VALLEY CONTRACTORS | MANAGEMENT FACILITY 10 SEMI LOADS APPROX 20M3 CARTING OF GREEN WASTE FROM TRIMMER AND WARIIN ROADS TO OLD QUARRY ROAD WASTE MANAGEMENT FACILITY 10 SEMI LOADS APPROX 20M3 | 1 | 2,750.00 | |
| EFT29085 | 23/02/2018 | AVON VALLEY GLASS | SUPPLY AND INSTALL WINDSCREEN IN 2016 HINO 300 DUAL WIDE CAB TRUCK AS PER QUOTE DATED 30 JANUARY 2018 | 1 | | 550.00 |
| INV 0000863 | 3012/02/2018 | AVON VALLEY GLASS | SUPPLY AND INSTALL WINDSCREEN IN 2016 HINO 300 DUAL WIDE CAB TRUCK AS PER QUOTE DATED 30 JANUARY 2018 | 1 | 550.00 | |
| EFT29086 | 23/02/2018 | AVON VALLEY PLANT & EQUIPMENT PTY LTD | REMOVE, DISPOSE & REPLACE 1 DRIVEWAY AT 15 MITCHELL AVE NORTHAM - THICKENING EDGE FOR RETAINING ON RH SIDE. FORMED UP FOR RETAINING, RAMP TO FRONT PATH. REPLACE EXISTING BROKEN CONCRETE. CUT 300MM OFF EXISTING PATH UNDER GATE AS PER QUOTE# 1048. | 1 | | 8,105.90 |





| | /03/2018 :10:34AM | | Shire of Northam | USER: Kathy Scholz PAGE: 34 | | | |
|-------------------|----------------------|------------------------------------------|-------------------------------------------------------------------------------------------------------------------------------------------------------------------------------------------------------------------------------------------------------------------------|--------------------------------|---------------|-----------|--|
| Cheque /EFT No | Date | Name | Invoice Description | Bank Code | INV Amount | Amount | |
| INV IV10214 | 23/01/2018 | AVON VALLEY PLANT & EQUIPMENT PTY LTD | REMOVE, DISPOSE & REPLACE 1 DRIVEWAY AT 15 MITCHELL AVE NORTHAM - THICKENING EDGE FOR RETAINING ON RH SIDE. FORMED UP FOR RETAINING, RAMP TO FRONT PATH. REPLACE EXISTING BROKEN CONCRETE. CUT 300MM OFF EXISTING PATH UNDER GATE AS PER QUOTE# 1048. | 1 | 6,524.65 | | |
| INV IV10213 | 23/01/2018 | AVON VALLEY PLANT & EQUIPMENT PTY LTD | CROSSOVER FOR 1 LOBELIA AVENUE | 1 | 1,581.25 | | |
| EFT29087 | 23/02/2018 | AVON WASTE | DOMESTIC & COMMERCIAL RUBBISH COLLECTION IN THE SHIRE OF NORTHAM FOR THE FORTNIGHT ENDING 16/02/2018. | 1 | - <u>1</u> | 84,039.59 | |
| INV 28064 | 16/02/2018 | AVON WASTE | DOMESTIC & COMMERCIAL RUBBISH COLLECTION IN THE SHIRE OF NORTHAM FOR THE FORTNIGHT ENDING 16/02/2018. | 1 | 84,039.59 | | |
| EFT29088 | 23/02/2018 | BEAUREPAIRES | SUPPLY & FIT 4 NEW TYRES ON BOBCAT TRAILER | 1 | | 2,972.52 | |
| INV U524349 | 0407/02/2018 | BEAUREPAIRES | 1TNU484. SUPPLY & FIT 4 NEW TYRES ON BOBCAT TRAILER 1TNU484. | 1 | 1,611.40 | | |
| INV U524349 | 230/01/2018 | BEAUREPAIRES | REPLACE 4 TYRES ON FORD ESCAPE PN1614 - N3333 MANAGER PLANNER VEHICLE. | 1 | 1,283.12 | | |
| INV U524349 | 0223/01/2018 | BEAUREPAIRES | REPAIR NEW GRADER TYRE | 1 | 78.00 | | |
| EFT29089 | 23/02/2018 | BINDI-BINDI PUBLISHING | STOCK PURCHASES FOR VISITORS CENTRE. | 1 | | 90.00 | |
| INV 0001239 | 202/02/2018 | BINDI-BINDI PUBLISHING | STOCK PURCHASES FOR VISITORS CENTRE. | 1 | 90.00 | | |
| EFT29090 | 23/02/2018 | BOEKEMAN MACHINERY | WINDOW FOR CASE SKID - PRODUCT NUMBER JAFTR270VGM424935 | 1 | | 1,096.87 | |
| INV 229232 | 30/01/2018 | BOEKEMAN MACHINERY | SERIAL NUMBER NGM424935 WINDOW FOR CASE SKID - PRODUCT NUMBER JAFTR270VGM424935 SERIAL NUMBER NGM424935 | 1 | 1,096.87 | | |
| EFT29091 | 23/02/2018 | BOYD KICKETT | NORTHAM ABORIGINAL & ENVIRONMENTAL INTERPRETIVE CENTRE ABORIGINAL ELDER MEETING FEES. | 1 | | 100.00 | |





| Date: 01/03/2018 Time: 8:10:34AM | | Shire of Northam | | ER: Kathy Sch GE: 35 | olz |
|-------------------------------------|--------------------------------------------|-------------------------------------------------------------------------------------------------------------------------------------------|--------------|-------------------------|-----------|
| Cheque /EFT No Date | Name | Invoice Description | Bank Code | INV Amount | Amount |
| INV JW08022(08/02/2018 | BOYD KICKETT | NORTHAM ABORIGINAL & ENVIRONMENTAL INTERPRETIVE CENTRE ABORIGINAL ELDER MEETING FEES. | 1 | 100.00 | |
| EFT29092 23/02/2018 | CLAIRE ESSMORE MCGUIRE | NORTHAM ABORIGINAL & ENVIRONMENTAL INTERPRETIVE CENTRE ABORIGINAL ELDER MEETING FEES. | 1 | 5.0 | 100.00 |
| INV JW08022(08/02/2018 | CLAIRE ESSMORE MCGUIRE | NORTHAM ABORIGINAL & ENVIRONMENTAL INTERPRETIVE CENTRE ABORIGINAL ELDER MEETING FEES. | 1 | 100.00 | |
| EFT29093 23/02/2018 | CONVIC PTY LTD | DETAILED ASSESSMENT OF FINAL DESIGN INCLUDING | 1 | | 11,814.00 |
| INV INV-044731/01/2018 | CONVIC PTY LTD | ENGINEERING CERTIFICATIONS OF YOUTH SPACE. DETAILED ASSESSMENT OF FINAL DESIGN INCLUDING ENGINEERING CERTIFICATIONS OF YOUTH SPACE. | 1 | 11,814.00 | |
| EFT29094 23/02/2018 | COUNCIL ON THE AGEING (WA) INCORPORATED | UNSPENT FUNDING FROM SENIORS WEEK CONCERT EVENT - WA SENIORS WEEK 2017 COMMUNITY GRANTS PROGRAM. | 1 | | 60.00 |
| INV RR05022(05/02/2018 | COUNCIL ON THE AGEING (WA) INCORPORATED | UNSPENT FUNDING FROM SENIORS WEEK CONCERT EVENT - WA SENIORS WEEK 2017 COMMUNITY GRANTS PROGRAM. | 1 | 60.00 | |
| EFT29095 23/02/2018 | CTI SECURITY SERVICES PTY LTD | FLUFFY DUCKLINGS PLAYGROUP SECURITY FOR FEBRUARY 2018. | 1 | | 737.49 |
| INV CINS303418/01/2018 | CTI SECURITY SERVICES PTY LTD | FLUFFY DUCKLINGS PLAYGROUP. INSTALL 4G COMMUNICATOR FOR NEW ALARM SYSTEM AS PER OUOTE 20522. 16/01/2018 TO 31/01/2018. | 1 | 32.05 | |
| INV CINS303418/01/2018 | CTI SECURITY SERVICES PTY LTD | FLUFFY DUCKLINGS PLAYGROUP SECURITY FOR FEBRUARY 2018. | 1 | 64.11 | |
| INV CINS303418/01/2018 | CTI SECURITY SERVICES PTY LTD | MORBY COTTAGE. ALARM MONITORING FROM 01/02/2018 TO 28/02/2018. | 1 | 53.00 | |
| INV CINS303418/01/2018 | CTI SECURITY SERVICES PTY LTD | ALARM MONITORING OLD GIRLS SCHOOL. FEBRUARY 2018. | 1 | 53.00 | |
| INV CINS303418/01/2018 | CTI SECURITY SERVICES PTY LTD | ALARM MONITORING SES BUILDING - 01/02/2018 TO | 1 | 29.00 | |
| INV CINS303418/01/2018 | CTI SECURITY SERVICES PTY LTD | 28/02/2018. ALARM MONITORING WUNDOWIE LIBRARY 01/02/2018 TO 28/02/2018. | 1 | 53.00 | |





Date: 01/03/2018

Shire of Northam

Time: 8:10:34AM

| Cheque /EFT No | Date | Name | Invoice Description | Bank Code | INV Amount | Amount |
|-------------------|--------------|----------------------------------------------|----------------------------------------------------------------------------------------------------------------------------------------------------------------|--------------|---------------|----------|
| INV CINS303 | 3-18/01/2018 | CTI SECURITY SERVICES PTY LTD | BERK HAWKE OVAL SPORTS ALARM MONITORING 01/02/2018 TO 28/02/2018. | 1 | 53.00 | |
| INV CINS303 | 3-18/01/2018 | CTI SECURITY SERVICES PTY LTD | VISITORS CENTRE ALARM MONITORING 01/02/2018 TO 28/02/2018. | 1 | 53.00 | |
| INV CINS303 | 3418/01/2018 | CTI SECURITY SERVICES PTY LTD | MEMORIAL HALL RSL. ALARM MONITORING FROM 01/02/2018 TO 28/02/2018 | 1 | 53.00 | |
| INV CINS303 | 3418/01/2018 | CTI SECURITY SERVICES PTY LTD | NORTHAM SWIMMING POOL - ALARM MONITORING 01/02/2018 TO 28/02/2018. | 1 | 53.00 | |
| INV CINS303 | 3418/01/2018 | CTI SECURITY SERVICES PTY LTD | OLD RAILWAY STATION - ALARM MONITORING 01/02/2018 TO 28/02/2018. | 1 | 53.00 | |
| INV CINS303 | 3418/01/2018 | CTI SECURITY SERVICES PTY LTD | NORTHAM LIBRARY 01/02/2018 TO 28/02/2018. | 1 | 53.00 | |
| INV CINS303 | 3418/01/2018 | CTI SECURITY SERVICES PTY LTD | NORTHAM TIP BUILDING. ALARM MONITORING FROM 01/02/2018 TO 28/02/2018 | 1 | 53.00 | |
| INV CINS303 | 3418/01/2018 | CTI SECURITY SERVICES PTY LTD | ALARM MONITORING SES ADMIN - 01/02/2018 TO 28/02/2018. | 1 | 29.00 | |
| INV CINS303 | 3-18/01/2018 | CTI SECURITY SERVICES PTY LTD | ALARM MONITORING FOR NORTHAM REC CENTRE - 01/02/2018 TO 28/02/2018. | 1 | 53.33 | |
| EFT29096 | 23/02/2018 | CTI SECURITY SYSTEMS PTY LTD T/AS SECURUS | OLD GIRLS SCHOOL - CHANGE OUT BATTERY ON SMOKE DETECTOR IN ART ROOM - CHECK ON CONTROL PANREL, NOT SHOWING SCREEN. | 1 | | 1,079.10 |
| INV 108189 | 17/01/2018 | CTI SECURITY SYSTEMS PTY LTD T/AS SECURUS | NORTHAM LIBRARY. INVESTIGATE FAULTY ALARM SENSOR. | 1 | 448.25 | |
| INV 1081888 | 17/01/2018 | CTI SECURITY SYSTEMS PTY LTD T/AS SECURUS | OLD GIRLS SCHOOL - CHANGE OUT BATTERY ON SMOKE DETECTOR IN ART ROOM - CHECK ON CONTROL PANREL, NOT SHOWING SCREEN. | 1 | 630.85 | |
| EFT29097 | 23/02/2018 | DAMIAN'S PLUMBING | KILLARA COTTAGE. REPAIR LEAK THT IS COMING OUT FROM UNDER PATH. MAY REQUIRE PATH CUTTING. | 1 | | 2,509.65 |
| INV 3062 | 11/02/2018 | DAMIAN'S PLUMBING | LIAISE WITH KILLARA MANAGER FOR BEST TIMES ETC. NORTHAM LIBRARY. REPAIR LEAKING CISTERN IN STAFF TOILET, SERVICE OTHER CISTERNS AND TAPS THROUGH OUT. | 1 | 293.15 | |
| INV 3005 | 18/01/2018 | DAMIAN'S PLUMBING | REPLACE COPPER RISER FROM MAIN IRRIGATION LINE | 1 | 345.40 | |
| INV 3043 | 05/02/2018 | DAMIAN'S PLUMBING | REPAIR VANDALISED TAP AT JUBILEE OVAL | 1 | 185.90 | |





Date: USER: Kathy Scholz 01/03/2018 Shire of Northam Time: 8:10:34AM PAGE: 37 INV Cheque /EFT Bank No Code Amount Date Invoice Description Name Amount INV 3084 16/02/2018 DAMIAN'S PLUMBING KILLARA COTTAGE. REPAIR LEAK THT IS COMING OUT 1,685.20 1 FROM UNDER PATH. MAY REQUIRE PATH CUTTING. LIAISE WITH KILLARA MANAGER FOR BEST TIMES ETC. EFT29098 23/02/2018 DANIELS HEALTH SERVICES PTY LTD BERNARD PARK PUBLIC TOILETS - SERVICING OF 1 732.11 SHARPS SAFES JANUARY 2018. 129.20 INV 1626878 31/01/2018 DANIELS HEALTH SERVICES PTY LTD BAKERS HILL PUBLIC TOILETS - SERVICING OF SHARPS SAFES JANUARY 2018. INV 1626879 31/01/2018 DANIELS HEALTH SERVICES PTY LTD BERNARD PARK PUBLIC TOILETS - SERVICING OF 172.26 1 SHARPS SAFES JANUARY 2018. INV 1626880 31/01/2018 DANIELS HEALTH SERVICES PTY LTD APEX PARK PUBLIC TOILETS - SERVICING OF SHARPS 172.26 JANUARY 2018. INV 1626882 31/01/2018 DANIELS HEALTH SERVICES PTY LTD JUBILEE PAVILION TOILETS - SERVICING OF SHARPS 172.26 SAFES JANUARY 2018. INV 1626881 31/01/2018 DANIELS HEALTH SERVICES PTY LTD WUNDOWIE PUBLIC TOILETS - SERVICING OF SHARPS 86.13 1 SAFES JANUARY 2018. EFT29099 23/02/2018 DEBORAH MOODY NORTHAM ABORIGINAL & ENVIRONMENTAL 1 100.00 INTERPRETIVE CENTRE ABORIGINAL ELDER MEETING FEES. INV JW08022008/02/2018 DEBORAH MOODY NORTHAM ABORIGINAL & ENVIRONMENTAL 100.00 INTERPRETIVE CENTRE ABORIGINAL ELDER MEETING FEES. 23/02/2018 DELYS MAY DICK 100.00 EFT29100 NORTHAM ABORIGINAL & ENVIRONMENTAL 1 INTERPRETIVE CENTRE ABORIGINAL ELDER MEETING FEES. INV JW08022(08/02/2018 NORTHAM ABORIGINAL & ENVIRONMENTAL 100.00 DELYS MAY DICK INTERPRETIVE CENTRE ABORIGINAL ELDER MEETING FEES. EFT29101 23/02/2018 DIRECTIONS WORKFORCE SOLUTIONS RECRUITMENT FEES AND 3 MONTHS MENTORING -1 2,560.80 CUSTOMER SERVICE TRAINEE INV INV-020112/02/2018 DIRECTIONS WORKFORCE SOLUTIONS RECRUITMENT FEES AND 3 MONTHS MENTORING -1 2,560.80 CUSTOMER SERVICE TRAINEE EFT29102 23/02/2018 DMC CLEANING CLEANING OF VARIOUS SHIRE BUILDINGS FROM 1 5.096.12 01/01/2018 TO 31/01/2018. INV SON004 25/01/2018 DMC CLEANING CLEANING OF VARIOUS SHIRE BUILDINGS FROM 5,096.12 1 01/01/2018 TO 31/01/2018.





Date: 01/03/2018 Shire of Northam PAGE: 38 Time: 8:10:34AM

USER: Kathy Scholz

| Cheque /EFT No Date | Name | Invoice Description | Bank Code | INV Amount | Amount |
|------------------------|-------------------|--------------------------------------------------------------------------------------------------------------------------------------------------------------------------------------------------------------------------------------------------------------------------------------------------------------------------------------------------------------------------------------|--------------|---------------|----------|
| EFT29103 23/02/201 | 8 E FIRE & SAFETY | TESTING OF EMERGENCY SERVICES EQUIPMENT FOR VARIOUS BUILDINGS. | 1 | - 14.55 | 7,973.90 |
| INV 0021373309/01/201 | 8 E FIRE & SAFETY | TESTING OF EMERGENCY SERVICES EQUIPMENT FOR VARIOUS BUILDINGS. | 1 | 7,379.90 | |
| INV 0021430423/01/201 | 8 E FIRE & SAFETY | ROUTINE MAINTENANCE FOR KILLARA FIRE DETECTION SYSTEM - JANUARY 2018. | 1 | 258.50 | |
| INV 0021430623/01/201 | 8 E FIRE & SAFETY | NORTHAM TOWN HALL ROUTINE MAINTENANCE FIRE DETECTION EQUIPMENT FOR JANUARY 2018. | 1 | 126.50 | |
| INV 0021430723/01/201 | 8 E FIRE & SAFETY | NORTHAM SPORT & RECREATION CENTRE ROUTINE MAINTENANCE FIRE DETECTION CHARGES JANUARY 2018. | 1 | 209.00 | |
| EFT29104 23/02/201 | 8 EASIFLEET | Payroll deductions | 1 | - 1. A. A. | 2,113.47 |
| INV DEDUCT20/02/201 | 8 EASIFLEET | Payroll deductions | | 1,238.30 | |
| INV DEDUCT20/02/201 | 8 EASIFLEET | Payroll deductions | | 875.17 | |
| EFT29105 23/02/201 | 8 ELDERS LIMITED | METSULFURON FOR WEEDING IN THE SHIRE. | 1 | | 19.80 |
| INV C347605 06/02/201 | 8 ELDERS LIMITED | METSULFURON FOR WEEDING IN THE SHIRE. | 1 | 19.80 | |
| EFT29106 23/02/201 | 8 FM SURVEYS | SUPPLY PROVISION OF SURVEYING SERVICES AT CARTER ROAD SLK 6.7 - SLK 7.5 AS PER QUOTE. SERVICES INCLUDE: SURVEY EXISTING ROAD ALIGNMENT. SURVEY THE CROSS OVER TRANSITION. PEG THE SHOULDER ON A 2 METRE OFFSET EVERY 20M. PREPARE A DIGITAL TERRAIN MODEL FOR BITUMEN CROSSFALLS. SURVEY CONTROL WILL BE PLACED. PROVIDE DWG & PDF FILES OF FINAL SURVEY. | 1 | | 1,430.00 |





| | 1/03/2018 3:10:34AM | Shire of Northam USH PAC | | | | Z |
|-------------------|------------------------|-------------------------------|--------------------------------------------------------------------------------------------------------------------------------------------------------------------------------------------------------------------------------------------------------------------------------------------------------------------------------------------------------------------------------------|--------------|---------------|----------|
| Cheque /EFT No | Date | Name | Invoice Description | Bank Code | INV Amount | Amount |
| INV 0002067 | 7618/02/2018 | FM SURVEYS | SUPPLY PROVISION OF SURVEYING SERVICES AT CARTER ROAD SLK 6.7 - SLK 7.5 AS PER QUOTE. SERVICES INCLUDE: SURVEY EXISTING ROAD ALIGNMENT. SURVEY THE CROSS OVER TRANSITION. PEG THE SHOULDER ON A 2 METRE OFFSET EVERY 20M. PREPARE A DIGITAL TERRAIN MODEL FOR BITUMEN CROSSFALLS. SURVEY CONTROL WILL BE PLACED. PROVIDE DWG & PDF FILES OF FINAL SURVEY. | 1 | 1,430.00 | |
| EFT29107 | 23/02/2018 | GDR CIVIL CONTRACTING PTY LTD | SHIFT LOADER FROM TAMMA ROAD TO CARTER ROAD | 1 | | 495.00 |
| INV 1304 | 20/02/2018 | GDR CIVIL CONTRACTING PTY LTD | SHIFT LOADER FROM TAMMA ROAD TO CARTER ROAD | 1 | 495.00 | |
| EFT29108 | 23/02/2018 | GLENN STUART BEVERIDGE | BERT HAWKE PAVILION. PRESSURE WASH EXTERIOR OF BUILDING INCLUDING REMOVE SECURITY SCREENS AND WASH WINDOWS. | 1 | | 5,368.00 |
| INV 787 | 21/02/2018 | GLENN STUART BEVERIDGE | BERNARD PARK TOILETS. REPAIR, REPLACE MISSING LOCK, THEN PAINT ALL DOORS. | 1 | 1,474.00 | |
| INV 773 | 21/02/2018 | GLENN STUART BEVERIDGE | TOWN HALL, REHANG CURTAIN THAT IS HANGING DOWN IN MAIN HALL. | 1 | 330.00 | |
| INV 788 | 21/02/2018 | GLENN STUART BEVERIDGE | AVVA. RETAIN DIRT AND COMPACT AT FRONT OF BUILDING. | 1 | 1,617.00 | |
| INV 786 | 21/02/2018 | GLENN STUART BEVERIDGE | BERT HAWKE PAVILION. PRESSURE WASH EXTERIOR OF BUILDING INCLUDING REMOVE SECURITY SCREENS AND WASH WINDOWS. | 1 | 1,749.00 | |
| INV 790 | 21/02/2018 | GLENN STUART BEVERIDGE | ADMIN BUILDING. CLEAN ALL GUTTERS AND FLUSH DOWN PIPES. | 1 | 198.00 | |
| EFT29109 | 23/02/2018 | GOE AUSTRALIA | 25L OF KENNEL CLEAN FOR DOG POUND. | 1 | | 229.80 |
| INV 0000369 | 9829/01/2018 | GOE AUSTRALIA | 25L OF KENNEL CLEAN FOR DOG POUND. | 1 | 229.80 | |
| EFT29110 | 23/02/2018 | GRAFTON ELECTRICS | REPLACE TIMER, CONTROLLER AND CIRCUT BREAKER | 1 | | 1,164.42 |
| INV 4646 | 24/11/2017 | GRAFTON ELECTRICS | ON TOWN DAM REPLACE TIMER, CONTROLLER AND CIRCUT BREAKER ON TOWN DAM | 1 | 542.37 | |





| | /03/2018 :10:34AM | | Shire of Northam | | ER: Kathy Scho GE: 40 | lz |
|-------------------|----------------------|-------------------------------|------------------------------------------------------------------------------------------------------------------|--------------|--------------------------|----------|
| Cheque /EFT No | Date | Name | Invoice Description | Bank Code | INV Amount | Amount |
| INV 4582 | 06/11/2017 | GRAFTON ELECTRICS | REPLACE SWITCH TO WATER FEATURE AT BERNARD | 1 | 112.20 | |
| INV 4571 | 02/11/2017 | GRAFTON ELECTRICS | PARK. REINSTATE LIGHTING POLE AND DISCONNECT / ISOLATE POLE DIG OUT AND CONCRETE POST AND REPOWER | 1 | 509.85 | |
| EFT29111 | 23/02/2018 | HI CONSTRUCTIONS AUST PTY LTD | NORTHAM TOWN HALL. REPAIRS TO DECORATIVE RENDER AS PER QUOTE 9/02/2017. TO SPECIFICATIONS SUPPLIED BY SON. | 1 | | 9,998.60 |
| INV NTHM-6 | 5 09/02/2018 | HI CONSTRUCTIONS AUST PTY LTD | NORTHAM TOWN HALL. REPAIRS TO DECORATIVE RENDER AS PER QUOTE 9/02/2017. TO SPECIFICATIONS SUPPLIED BY SON. | 1 | 9,998.60 | |
| EFT29112 | 23/02/2018 | HILLS CONCRETE PRODUCTS | HEADWALLS & PIPE FOR JENNAPULLIN ROAD. | 1 | | 5,920.00 |
| INV 8698 | 12/12/2017 | HILLS CONCRETE PRODUCTS | HEADWALLS & PIPE FOR JENNAPULLIN ROAD. | 1 | 5,920.00 | |
| EFT29113 | 23/02/2018 | IXOM OPERATIONS PTY LTD | 920KG DRUM OF CHLORINE FOR NORTHAM WASTE | 1 | 1.000 | 3,415.40 |
| INV 5918928 | 12/01/2018 | IXOM OPERATIONS PTY LTD | WATER TREATMENT PLANT. 920KG DRUM OF CHLORINE FOR NORTHAM WASTE WATER TREATMENT PLANT. | 1 | 2,960.10 | |
| INV 5926977 | 31/01/2018 | IXOM OPERATIONS PTY LTD | CHLORINE SERVICE FEE FOR THE PERIOD 01/01/2018 TO 31/01/2018. | 1 | 455.30 | |
| EFT29114 | 23/02/2018 | JANET KICKETT | NORTHAM ABORIGINAL & ENVIRONMENTAL INTERPRETIVE CENTRE ABORIGINAL ELDER MEETING FEES. | 1 | | 100.00 |
| INV JW08022 | 2(08/02/2018 | JANET KICKETT | NORTHAM ABORIGINAL & ENVIRONMENTAL INTERPRETIVE CENTRE ABORIGINAL ELDER MEETING FEES. | 1 | 100.00 | |
| EFT29115 | 23/02/2018 | JR & A HERSEY PTY LTD | PPE EQUIPMENT FOR DEPOT. | 1 | 1.17 | 773.19 |
| INV 40695 | 19/01/2018 | JR & A HERSEY PTY LTD | PPE EQUIPMENT FOR DEPOT. | 1 | 773.19 | |
| EFT29116 | 23/02/2018 | KATHY DAVIS | NORTHAM ABORIGINAL & ENVIRONMENTAL INTERPRETIVE CENTRE ABORIGINAL ELDER MEETING FEES. | 1 | | 100.00 |





| | 1/03/2018 ::10:34AM | | Shire of Northam | | ER: Kathy Schol GE: 41 | Z |
|-------------------|------------------------|-----------------------------------------------------------------------|------------------------------------------------------------------------------------------------------------------------------------------|--------------|---------------------------|--------|
| Cheque /EFT No | Date | Name | Invoice Description | Bank Code | INV Amount | Amount |
| INV JW0802 | 2(08/02/2018 | KATHY DAVIS | NORTHAM ABORIGINAL & ENVIRONMENTAL INTERPRETIVE CENTRE ABORIGINAL ELDER MEETING FEES. | 1 | 100.00 | |
| EFT29117 | 23/02/2018 | KIM COLBOURNE | PURCHASE OF WHEELCHAIR FOR MOBILITY LIMITED | 1 | - 0. 0 | 541.00 |
| INV 3847 | 21/02/2018 | KIM COLBOURNE | PATRONS PURCHASE OF WHEELCHAIR FOR MOBILITY LIMITED PATRONS | 1 | 541.00 | |
| EFT29118 | 23/02/2018 | LANDGATE | LAND TITLE SEARCHES FOR DEBT COLLECTION - | 1 | | 177.10 |
| INV 823855 | 02/02/2018 | LANDGATE | JANUARY LAND TITLE SEARCHES FOR DEBT COLLECTION - JANUARY | 1 | 177.10 | |
| EFT29119 | 23/02/2018 | LANDMARK | 3 X 20L BAYC BASTA SL200 AGENCY FOR WEEDING IN | 1 | | 926.64 |
| INV 9002376 | 5130/01/2018 | LANDMARK | THE SHIRE. 3 X 20L BAYC BASTA SL200 AGENCY FOR WEEDING IN THE SHIRE. | 1 | 926.64 | |
| EFT29120 | 23/02/2018 | LFA FIRST RESPONSE | 7 X BOXES OF NITRILE BLUES SIZE L & 7 X BOXES OF | 1 | | 178.86 |
| INV 0001526 | 5505/02/2018 | LFA FIRST RESPONSE | NITRILE BLUE SIZE XL AS PER QUOTE #15228 7 X BOXES OF NITRILE BLUES SIZE L & 7 X BOXES OF NITRILE BLUE SIZE XL AS PER QUOTE #15228 | 1 | 178.86 | |
| EFT29121 | 23/02/2018 | LLOYDS EARTHMOVING | GIFT CARD - PHIL WHITE | 1 | | 100.00 |
| INV INV-036 | 5422/12/2018 | LLOYDS EARTHMOVING | GIFT CARD - PHIL WHITE | 1 | 100.00 | |
| EFT29122 | 23/02/2018 | LOCAL GOVERNMENT AND RACECOURSE | Payroll deductions | 1 | | 20.50 |
| INV DEDUC | T20/02/2018 | EMPLOYEES UNION LOCAL GOVERNMENT AND RACECOURSE EMPLOYEES UNION | Payroll deductions | | 20.50 | |
| EFT29123 | 23/02/2018 | MARIA NICKELS | NORTHAM ABORIGINAL & ENVIRONMENTAL INTERPRETIVE CENTRE ABORIGINAL ELDER MEETING FEES. | 1 | | 100.00 |
| INV JW0802 | 2(08/02/2018 | MARIA NICKELS | FEES. NORTHAM ABORIGINAL & ENVIRONMENTAL INTERPRETIVE CENTRE ABORIGINAL ELDER MEETING FEES. | 1 | 100.00 | |



Shire of Northam

| Cheque /EFT No | Date | Name | Invoice Description | Bank Code | INV Amount | Amount |
|-------------------|------------|-------------|------------------------------------------------------------------------------------------------------------------------|--------------|---------------|----------|
| EFT29124 | 23/02/2018 | MARKETFORCE | PUBLIC NOTICE IN THE WEST AUSTRALIAN ON 20/01/2018 FOR DOG AND EXTRACTIVE INDUSTRY LOCAL LAW | 1 | | 7,902.85 |
| INV 19333 | 24/01/2018 | MARKETFORCE | PUBLIC NOTICE IN THE AVON VALLEY ADVOCATE ON 17/01/2018 FOR PARKING AND PARKING FACILITIES AMENDMENT LOCAL LAW | 1 | 262.44 | |
| INV 19332 | 24/01/2018 | MARKETFORCE | PUBLIC NOTICE IN THE AVON VALLEY ADVOCATE ON 17/01/2018 FOR STANDING ORDERS REPEAL LOCAL LAW. | 1 | 302.92 | |
| INV 19342 | 24/01/2018 | MARKETFORCE | PUBLIC NOTICE IN THE WEST AUSTRALIAN 10/01/2018 FOR PROPOSAL TO DISPOSE OF PROPERTY - HANGAR 31, NORTHAM AIRPORT | 1 | 428.93 | |
| INV 19331 | 24/01/2018 | MARKETFORCE | PUBLIC NOTICE IN THE WEST AUSTRALIAN 17/01/2018 FOR PROPOSAL TO DISPOSE OF PROPERTY - HANGAR 31, NORTHAM AIRPORT | 1 | 221.96 | |
| INV 19334 | 24/01/2018 | MARKETFORCE | PUBLIC NOTICE IN THE WEST AUSTRALIAN 19/01/2018 FOR SALE OF LOT 39 DEMPSTER STREET, NORTHAM | 1 | 464.84 | |
| INV 19344 | 24/01/2018 | MARKETFORCE | PUBLIC NOTICE IN THE WEST AUSTRALIAN ON 20/01/2018 FOR DOG AND EXTRACTIVE INDUSTRY LOCAL LAW | 1 | 1,109.80 | |
| INV 19340 | 24/01/2018 | MARKETFORCE | PUBLIC NOTICE IN THE WEST AUSTRALIAN 10/01/2018 - PARKING AND PARKING FACILITIES LOCAL LAW (PROPOSED AMENDMENT) | 1 | 523.46 | |
| INV 19335 | 24/01/2018 | MARKETFORCE | PUBLIC NOTICE IN THE WEST AUSTRALIAN ON 20/01/2018 FOR DOG AND EXTRACTIVE INDUSTRY LOCAL LAW | 1 | 383.88 | |
| INV 19336 | 24/01/2018 | MARKETFORCE | ADVERT IN THE AVON VALLEY ADVOCATE 24/01/2018, GAZETTE 26/01/2018 AND SEEK FOR KILLARA NURSE X 2 | 1 | 878.00 | |
| INV 19338 | 24/01/2018 | MARKETFORCE | ADVERT IN THE ADVOCATE 10/01/2018 AND GAZETTE 10/01/2018 FOR THE BILYA KOORT BOODJA CENTRE COORDINATOR | 1 | 171.94 | |
| INV 19330 | 24/01/2018 | MARKETFORCE | ADVERT IN THE ADVOCATE 10/01/2018 AND GAZETTE 10/01/2018 FOR THE BILYA KOORT BOODJA CENTRE COORDINATOR | 1 | 883.48 | |
| INV 19337 | 24/01/2018 | MARKETFORCE | ADVERT ON SEEK PLANT OPERATOR / MAINTENANCE WORKER | 1 | 171.94 | |
| INV 19329 | 24/01/2018 | MARKETFORCE | ADVERT IN THE AVON VALLEY ADVOCATE 10/01/2018 AND THE HILLS GAZETTE 11/01/2018 | 1 | 972.36 | |





Date: 01/03/2018 Shire of Northam USER: Kathy Scholz PAGE: 43 Time: 8:10:34AM Cheque /EFT Bank INV No Date Invoice Description Code Amount Amount Name INV 19339 24/01/2018 PUBLIC NOTICE IN THE WEST AUSTRALIAN 20/12/2017 530.73 MARKETFORCE 1 INV 19341 24/01/2018 MARKETFORCE PUBLIC NOTICE IN THE WEST AUSTRALIAN 10/01/2018 -596.17 1 STANDING ORDERS LOCAL LAW (REPEAL) 100.00 EFT29125 23/02/2018 MICHELLE WINMAR NORTHAM ABORIGINAL & ENVIRONMENTAL 1 INTERPRETIVE CENTRE ABORIGINAL ELDER MEETING FEES. MICHELLE WINMAD NORTHAM ADODICINAL & ENVIRONMENTAL . 100.00

| INV JW0802208/02/2018 | MICHELLE WINMAR | NORTHAM ABORIGINAL & ENVIRONMENTAL INTERPRETIVE CENTRE ABORIGINAL ELDER MEETING FEES. | 1 | 100.00 | |
|------------------------|----------------------------|-----------------------------------------------------------------------------------------------|---|--------------|----------|
| EFT29126 23/02/2018 | MJB INDUSTRIES | TAMMA ROAD CULVERT EXTENSION | 1 | - Sund- | 7,758.30 |
| INV 0002972523/01/2018 | MJB INDUSTRIES | TAMMA ROAD CULVERT EXTENSION | 1 | 5,197.50 | |
| INV 0002972623/01/2018 | MJB INDUSTRIES | HEADWALL FOR CARTER ROAD NORTHAM | 1 | 2,560.80 | |
| ЕГГ29127 23/02/2018 | NORTHAM BETTA HOME LIVING | PORTABLE URN FOR COUNCIL CHAMBERS - REPLACEMENT DUE TO FAILURE OF EXISTING URN | 1 | | 565.90 |
| INV 2957185512/02/2018 | NORTHAM BETTA HOME LIVING | x 1 COMPUTER MONITOR - OLD QUARRY LANDFILL | 1 | 179.00 | |
| INV 2957070216/11/2016 | NORTHAM BETTA HOME LIVING | 2 X DUSTBAG 5L | 1 | 49.90 | |
| INV 2957187016/02/2018 | NORTHAM BETTA HOME LIVING | PORTABLE URN FOR COUNCIL CHAMBERS - REPLACEMENT DUE TO FAILURE OF EXISTING URN | 1 | 337.00 | |
| EFT29128 23/02/2018 | NORTHAM MAZDA | 30000KM SERVICE TO MAZDA CX-9 PN1601 - N11206 CEO VEHCILE. | 1 | - 2. a. (). | 511.40 |
| INV 118839 19/02/2018 | NORTHAM MAZDA | SECOND ROW FLOOR MATS FOR MAZDA CX-9 PN1601 - N11206. | 1 | 216.40 | |
| INV 118838 19/02/2018 | NORTHAM MAZDA | 30000KM SERVICE TO MAZDA CX-9 PN1601 - N11206 CEO VEHCILE. | 1 | 295.00 | |
| EFT29129 23/02/2018 | NORTHAM MITRE 10 SOLUTIONS | GALCON TIMER BLUE TOOTH & MICRO SPRAY STAKES FOR GARDEN AT PEEL TCE/WELLINGTON ST NORTHAM. | 1 | | 643.17 |
| INV 1025871415/01/2018 | NORTHAM MITRE 10 SOLUTIONS | ADMIN BUILDING. SUPPLY WD40, SILICONE SPRAY AND GRAPHITE POWDER. | 1 | 32.80 | |
| INV 1025757611/01/2018 | NORTHAM MITRE 10 SOLUTIONS | GALCON TIMER BLUE TOOTH & MICRO SPRAY STAKES FOR GARDEN AT PEEL TCE/WELLINGTON ST NORTHAM. | 1 | 183.83 | |
| INV 1025680209/01/2018 | NORTHAM MITRE 10 SOLUTIONS | RUBBER MALLET FOR THE DEPOT. | 1 | 11.95 | |
| | | | | | |





Date: 01/03/2018

Time: 8:10:34AM

USER: Kathy Scholz PAGE: 44

| Cheque /EFT No | Date | Name | Invoice Description | Bank Code | INV Amount | Amount |
|-------------------|---------------|---------------------------------|-----------------------------------------------------------------------------------------------------------------|--------------|---------------|----------|
| INV 102589 | 4916/01/2018 | NORTHAM MITRE 10 SOLUTIONS | PIPE FITTINGS, BARREL UNIONS FOR WATER PLAYGROUND | 1 | 61.75 | |
| INV 102552 | 1904/01/2018 | NORTHAM MITRE 10 SOLUTIONS | STRAPS FOR BRICK PAVING | 1 | 45.66 | |
| INV 102597 | 2618/01/2018 | NORTHAM MITRE 10 SOLUTIONS | LARGE CAT TRAP | 1 | 150.10 | |
| INV 102612 | 7723/01/2018 | NORTHAM MITRE 10 SOLUTIONS | GLOVES & PICK UP STICK | 1 | 19.50 | |
| INV 102610 | 08323/01/2018 | NORTHAM MITRE 10 SOLUTIONS | CLIP SALLE PIPE & LAGGING BLACK FOR EYE WASH STATION | 1 | 42.32 | |
| INV 102575 | 8611/01/2018 | NORTHAM MITRE 10 SOLUTIONS | RETICULATION PARTS | 1 | 22.39 | |
| INV 102597 | 2818/01/2018 | NORTHAM MITRE 10 SOLUTIONS | RETICULATION PARTS FOR APEX PARK | 1 | 54.83 | |
| INV 102609 | 4722/01/2018 | NORTHAM MITRE 10 SOLUTIONS | PADLOCK FOR NEW GRADER TOOLBOX DUSTPAN & BRUSH | 1 | 18.04 | |
| EFT29130 | 23/02/2018 | NORTHAM TOWING SERVICE | REMOVE SILVER HOLDEN VECTRA FROM VERGE AT 11 YALBAROO ROAD, NORTHAM | 1 | | 88.00 |
| INV 206692 | 16/02/2018 | NORTHAM TOWING SERVICE | REMOVE SILVER HOLDEN VECTRA FROM VERGE AT 11 YALBAROO ROAD, NORTHAM | 1 | 88.00 | |
| EFT29131 | 23/02/2018 | OFFICEWORKS SUPERSTORES PTY LTD | BRATECK DUAL LCD MONITOR TABLE STAND WITH ARM AND DESK | 1 | 5.6 | 862.40 |
| INV 379656 | 8824/01/2018 | OFFICEWORKS SUPERSTORES PTY LTD | BANTEX DESK PAD CALENDAR REFILLS 10 PACK | 1 | 55.70 | |
| INV 380548 | 31130/01/2018 | OFFICEWORKS SUPERSTORES PTY LTD | 2018 DESK PLANNER CALENDARS FOR ASSORTED SHIRE STAFF. | 1 | 244.75 | |
| INV 379655 | 2624/01/2018 | OFFICEWORKS SUPERSTORES PTY LTD | BRATECK DUAL LCD MONITOR TABLE STAND WITH ARM AND DESK | 1 | 561.95 | |
| EFT29132 | 23/02/2018 | PAMELA FERRIERE | RATES REFUND FOR OVERPAYMENT ASSESSMENT A11259 68 GOOMALLING ROAD NORTHAM 6401 | 1 | | 4,437.69 |
| INV A11259 | 9 20/02/2018 | PAMELA FERRIERE | RATES REFUND FOR OVERPAYMENT ASSESSMENT A11259 68 GOOMALLING ROAD NORTHAM 6401 | | 4,437.69 | |
| EFT29133 | 23/02/2018 | PERTH ENERGY PTY LTD | ELECTRICITY CHARGES - 182 FITZGERALD STREET NORTHAM, STATEMENT NO: 2142418, ACCOUNT NO 601148. | 1 | | 410.01 |
| INV 214241 | 8 15/02/2018 | PERTH ENERGY PTY LTD | 601148. ELECTRICITY CHARGES - 182 FITZGERALD STREET NORTHAM, STATEMENT NO: 2142418, ACCOUNT NO 601148. | 1 | 410.01 | |



USER: Kathy Scholz PAGE: 45

| Cheque /EFT No | Date | Name | Invoice Description | Bank Code | INV Amount | Amount |
|-------------------|--------------|-----------------------------------------------------------------------|-----------------------------------------------------------------------------------------------------------------------------------------------------------------------------------------------------------------------|--------------|---------------|---------------------------------------|
| EFT29134 | 23/02/2018 | PERTH SAFETY PRODUCTS PTY LTD | SIGNS FOR VARIOUS ROADS. | 1 | | 3,767.50 |
| INV 0000748 | 3714/11/2017 | PERTH SAFETY PRODUCTS PTY LTD | SIGNS FOR VARIOUS ROADS. | 1 | 2,772.00 | |
| INV 0000776 | 5206/02/2018 | PERTH SAFETY PRODUCTS PTY LTD | VARIOUS ROAD SIGNS. | 1 | 995.50 | |
| EFT29135 | 23/02/2018 | PROGRAMME ELECTRICAL MAINTENANCE | WUNDOWIE OVAL. INSTALL DOUBLE WEATHER PROOF | 1 | | 586.30 |
| INV 0000535 | 5029/01/2018 | PROGRAMME ELECTRICAL MAINTENANCE | GPO, INSTALL 50W LED SPOTLIGHT AS PER QUOTE 5346 WUNDOWIE OVAL. INSTALL DOUBLE WEATHER PROOF GPO, INSTALL 50W LED SPOTLIGHT AS PER QUOTE 5346 | 1 | 506.00 | |
| INV 0000536 | 5619/02/2018 | PROGRAMME ELECTRICAL MAINTENANCE | KURINGAL VILLAGE UNIT 7. REPAIR/REPLACE FRONT SMOKE DETECTOR. | 1 | 80.30 | |
| EFT29136 | 23/02/2018 | PUBLIC TRANSPORT AUTHORITY | TICKET SALES JANUARY 2018. | 1 | | 119.55 |
| INV 3101201 | 1831/01/2018 | PUBLIC TRANSPORT AUTHORITY | TICKET SALES JANUARY 2018. | 1 | 119.55 | |
| EFT29137 | 23/02/2018 | RED DOT STORES | CRAFT SUPPLIES FOR NORTHAM LIBRARY PROGRAMMES. | 1 | | 92.00 |
| INV 3389287 | 7618/12/2017 | RED DOT STORES | CRAFT SUPPLIES FOR NORTHAM LIBRARY PROGRAMMES. | 1 | 92.00 | |
| EFT29138 | 23/02/2018 | REGIONAL PHYSIOTHERAPY & SPORTS INJURY CLINIC & IN BALANCE FITNESS | SENIOR SPORT FUNDING FOR TONI MILLER | 1 | | 150.00 |
| INV 0016489 | 0 16/02/2018 | REGIONAL PHYSIOTHERAPY & SPORTS INJURY CLINIC & IN BALANCE FITNESS | SENIOR SPORT FUNDING FOR TONI MILLER | 1 | 150.00 | |
| EFT29139 | 23/02/2018 | RETAIL DECISIONS (COLES) | COLES PURCHASES FOR JANUARY 2018 - NICOLE HAMPTON, MILTON BROOKS, SUSUAN BURLEY, BEV BULL, ALISON ROWLAND, KRISTY ROBINSON, ALYSHA MAXWELL, WENDY SOFOULIS, LEASA OSBORNE, KIM COLBOURNE, VICTORIA JONES. | 1 | | 3,331.39 |
| INV JANUAI | R31/01/2018 | RETAIL DECISIONS (COLES) | COLES PURCHASES FOR JANUARY 2018 - NICOLE HAMPTON, MILTON BROOKS, SUSUAN BURLEY, BEV BULL, ALISON ROWLAND, KRISTY ROBINSON, ALYSHA MAXWELL, WENDY SOFOULIS, LEASA OSBORNE, KIM COLBOURNE, VICTORIA JONES. | 1 | 3,331.39 | · · · · · · · · · · · · · · · · · · · |





| | | | Shire of Northam | | USER: Kathy Scholz PAGE: 46 | | |
|-------------------------|--------------|------------------------------|-------------------------------------------------------------------------------------------------------------------------------------------------------------------------------------------------------------------------------------------------------------------------------------------------------------------------------------------------------------------------------------------------------------------------------------------------------------------------------------|--------------|--------------------------------|-----------|--|
| Cheque /EFT No | Date | Name | Invoice Description | Bank Code | INV Amount | Amount | |
| EFT29140 INV 0000723 | 23/02/2018 | ROAD AND TRAFFIC SERVICES | LINE MARKING AT NORTHAM AIRPORT AS PER QUOTE# 17RM132. CENTRE LINES X 14 (DASHES) THRESHOLD MARKINGS X 2 RUNWAY END MARKINGS X 42M2 ARROWS X 4 HOLD LINE X 30M TAXI LINE MARKING X 150M EDGE LINE X 200M LINE MARKING AT NORTHAM AIRPORT AS PER QUOTE# 17RM132. CENTRE LINES X 14 (DASHES) THRESHOLD MARKINGS X 2 RUNWAY END MARKINGS X 42M2 ARROWS X 4 NUMBERS X 4 HOLD LINE X 30M TAXI LINE MARKING X 150M EDGE LINE X 200M | 1 | 31,460.00 | 31,460.00 | |
| EFT29141 | 23/02/2018 | ROYAL LIFE SAVING SOCIETY WA | WATCH-AROUND WATER REGISTRATION | 1 | | 300.00 | |
| INV 77610 | 07/02/2018 | ROYAL LIFE SAVING SOCIETY WA | WATCH-AROUND WATER REGISTRATION | 1 | 300.00 | | |
| EFT29142 | 23/02/2018 | SHIRE OF TOODYAY | UNDERSTANDING FINANCIAL REPORTS AND BUDGETS | 1 | | 376.00 | |
| INV 17185 | 31/01/2018 | SHIRE OF TOODYAY | TRAINING (CR MECSHELYI AND CR ANTONIO) UNDERSTANDING FINANCIAL REPORTS AND BUDGETS TRAINING (CR MECSHELYI AND CR ANTONIO) | 1 | 376.00 | | |
| EFT29143 | 23/02/2018 | SLATER-GARTRELL SPORTS | 2X ULTRA BLACK LINE MARKING PAINT 10L FOR | 1 | | 246.40 | |
| INV SG25498 | 8/01/02/2018 | SLATER-GARTRELL SPORTS | JUBILEE OVAL. 2X ULTRA BLACK LINE MARKING PAINT 10L FOR JUBILEE OVAL. | 1 | 246.40 | | |
| EFT29144 | 23/02/2018 | SOURCE MY PARTS PTY LTD | PART NUMBER 5D9553C - GRADER BLADE | 1 | | 2,376.00 | |
| INV 404681 | 08/02/2018 | SOURCE MY PARTS PTY LTD | PART NUMBER 5D9553C - GRADER BLADE | 1 | 2,376.00 | | |





USER: Kathy Scholz PAGE: 47

| Cheque /EFT No | Date | Name | Invoice Description | Bank Code | INV Amount | Amount |
|-------------------|---------------|--------------------------------------------------|------------------------------------------------------------------------------------------------------|--------------|---------------|----------|
| EFT29145 | 23/02/2018 | SOUTHERN CROSS AUSTEREO PTY LTD | AUSTRALIA DAY RADIO ADVERTS | 1 | | 1,544.40 |
| INV 7060132 | 2731/01/2018 | SOUTHERN CROSS AUSTEREO PTY LTD | AUSTRALIA DAY RADIO ADVERTS | 1 | 975.70 | |
| | 2931/01/2018 | SOUTHERN CROSS AUSTEREO PTY LTD | ADVERTISING ON RADIO FOR SEWER EXTENSION WORKS ACROSS MINSON AVENUE COMMENCING MONDAY 29/01/18 | 1 | 490.60 | |
| INV 7060132 | 3031/01/2018 | SOUTHERN CROSS AUSTEREO PTY LTD | AROUND THE TOWNS INTERVIEWS 2017/18 JANUARY 2018. | 1 | 78.10 | |
| EFT29146 | 23/02/2018 | SPORTSPOWER NORTHAM | UNIFORMS FOR POOL STAFF. | 1 | | 1,654.90 |
| INV 2463 | 24/12/2017 | SPORTSPOWER NORTHAM | RED AND WHITE LIFEGUARD SHIRTS (LIFEGUARD ON BACK AND SHIRE LOGO ON FRONT) | 1 | 65.80 | |
| INV 2463 | 24/12/2017 | SPORTSPOWER NORTHAM | UNIFORMS FOR POOL STAFF. | 1 | 1,089.90 | |
| INV 2472 | 31/01/2018 | SPORTSPOWER NORTHAM | REC CENTRE UNIFORMS | 1 | 53.20 | |
| INV 2477 | 31/01/2018 | SPORTSPOWER NORTHAM | BLACK CAPS WITH SHIRE OF NORTHAM LOGO | 1 | 150.00 | |
| INV 2474 | 31/01/2018 | SPORTSPOWER NORTHAM | WHISTLES WITH BLACK CORD | 1 | 66.00 | |
| INV 2475 | 31/01/2018 | SPORTSPOWER NORTHAM | REC CENTRE EQUIPMENT | 1 | 230.00 | |
| EFT29147 | 23/02/2018 | ST JOHN AMBULANCE AUSTRALIA (WA) INC. | FIRST AID SERVICES FOR 2017 XMAS ON FITZGERALD'S FROM 1600-2100 | 1 | | 623.70 |
| INV CYINV | 0017/01/2018 | INC. ST JOHN AMBULANCE AUSTRALIA (WA) INC. | FIRST AID SERVICES FOR 2017 XMAS ON FITZGERALD'S FROM 1600-2100 | 1 | 346.50 | |
| INV CYINV | 0014/02/2018 | ST JOHN AMBULANCE AUSTRALIA (WA) INC. | AMBULANCE WITH STAFF FOR 2018 AUSTRALIA DAY CONCERT | 1 | 277.20 | |
| EFT29148 | 23/02/2018 | STEWART & HEATON CLOTHING CO.PTY LTD | CESM UNIFORM FOR BRENDON RUTTER. | 1 | | 69.76 |
| INV SIN-283 | 30/22/01/2018 | STEWART & HEATON CLOTHING CO.PTY LTD | CESM UNIFORM FOR BRENDON RUTTER. | 1 | 69.76 | |
| EFT29149 | 23/02/2018 | THE WORKWEAR GROUP | UNIFORM FOR BEV JONES. | 1 | 8 N.S. 1 | 231.20 |
| INV 1022114 | 4705/02/2018 | THE WORKWEAR GROUP | UNIFORM FOR BEV JONES. | 1 | 231.20 | |
| EFT29150 | 23/02/2018 | VINCELEC | REPLACE FAULTY SECURITY SMOKE ALARM AT KILLARA DAY CENTRE | 1 | | 253.00 |





 Date:
 01/03/2018
 Shire of Northam
 USER:
 Kathy Scholz

 Time:
 8:10:34AM
 PAGE:
 48

| Cheque /EFT No | Date | Name | Invoice Description | Bank Code | INV Amount | Amount |
|-------------------|--------------|----------------------------------------------------|-------------------------------------------------------------------------------------------------------------------------------|--------------|---------------|----------|
| INV 497 | 06/02/2018 | VINCELEC | REPLACE FAULTY SECURITY SMOKE ALARM AT KILLARA DAY CENTRE | 1 | 253.00 | |
| EFT29151 | 23/02/2018 | VISIMAX SAFETY PRODUCTS | ASSORTED SNAKE CAPTURING TOOLS FOR RANGER SERVICES. | 1 | | 432.25 |
| INV 0000551 | 812/02/2018 | VISIMAX SAFETY PRODUCTS | ASSORTED SNAKE CAPTURING TOOLS FOR RANGER SERVICES. | 1 | 432.25 | |
| EFT29152 | 23/02/2018 | WA CONTRACT RANGER SERVICES | CONTRACT RANGER RELIEF WORK, 8/02/18 - 18/02/18 INCLUSIVE. | 1 | | 1,397.00 |
| INV 01391 | 19/02/2018 | WA CONTRACT RANGER SERVICES | CONTRACT RANGER RELIEF WORK, 8/02/18 - 18/02/18 INCLUSIVE. | 1 | 1,397.00 | |
| EFT29153 | 23/02/2018 | WARRICKS NEWSAGENCY | STATIONERY FOR ADMIN | 1 | | 2,414.47 |
| INV 48596 | 19/01/2018 | WARRICKS NEWSAGENCY | STATIONERY FOR ADMIN | 1 | 525.16 | |
| INV 48612 | 19/01/2018 | WARRICKS NEWSAGENCY | STATIONERY FOR ADMIN. | 1 | 511.66 | |
| INV 48183 | 18/01/2018 | WARRICKS NEWSAGENCY | STATIONERY FOR ADMIN OFFICE. | 1 | 437.98 | |
| INV SN0000 | 6131/01/2018 | WARRICKS NEWSAGENCY | NEWSPAPERS FOR THE SHIRE ADMIN BUILDING FOR JANUARY 2018. | 1 | 81.00 | |
| INV SN0001 | 7:31/01/2018 | WARRICKS NEWSAGENCY | COPIES OF THE WEST AUSTRALIAN FOR KILLARA JANURARY 2018. | 1 | 37.00 | |
| INV 49062 | 02/02/2018 | WARRICKS NEWSAGENCY | ASSORTED STATIONERY ITEMS FOR KILLARA | 1 | 309.85 | |
| INV SN0001 | 7:31/01/2018 | WARRICKS NEWSAGENCY | NEWSPAPER & MAGAZINES FOR LIBRARY - JANUARY 2017. | 1 | 150.02 | |
| INV 48899 | 02/02/2018 | WARRICKS NEWSAGENCY | STATIONERY FOR SHIRE ADMIN | 1 | 361.80 | |
| EFT29154 | 23/02/2018 | WESTERN AUSTRALIAN LOCAL GOVERNMENT ASSOCIATION | PROCUREMENT SERVICES FOR DESIGN OF NORTHAM AQUATIC CENTRE | 1 | | 693.00 |
| INV I3069134 | 425/01/2018 | WESTERN AUSTRALIAN LOCAL GOVERNMENT ASSOCIATION | PROCUREMENT SERVICES FOR DESIGN OF NORTHAM AQUATIC CENTRE | 1 | 693.00 | |
| EFT29155 | 23/02/2018 | WESTWIDE AUTO ELECTRICS AND AIR CONDITIONING | SUPPLY & INSTALL TWO IMITATION CCTV CAMERAS AT THE SHIRE DEPOT SHED AND SUPPLY 20M HEAVY DUTY EXTENSION CORD 15-10.AMP. | 1 | 4.23 | 1,785.50 |
| INV 7523 | 31/01/2018 | WESTWIDE AUTO ELECTRICS AND AIR CONDITIONING | SUPPLY & INSTALL TWO IMITATION CCTV CAMERAS AT THE SHIRE DEPOT SHED AND SUPPLY 20M HEAVY DUTY EXTENSION CORD 15-10.AMP. | 1 | 886.50 | |





USER: Kathy Scholz

PAGE: 49

| Cheque /EFT No | Date | Name | Invoice Description | Bank Code | INV Amount | Amount |
|-------------------|--------------|-------------------------------------------------|-----------------------------------------------------------------------------------------------------------------------------------------------------------------------------------------------|--------------|---------------|----------|
| INV 7525 | 31/01/2018 | WESTWIDE AUTO ELECTRICS AND AIR CONDITIONING | ASSESS AND JUMPSTART TRUCK PN1222 | 1 | 586.50 | |
| INV 7524 | 31/01/2018 | WESTWIDE AUTO ELECTRICS AND AIR CONDITIONING | REPAIR WIRING FOR JOHN DEERE GATOR (6 NOVEMBER 2017) | 1 | 312.50 | |
| EFT29156 | 23/02/2018 | WHEATBELT SAFETYWEAR | BOOTS FOR NADEEM GULL | 1 | - A.J. | 150.00 |
| INV 8000 | 24/01/2018 | WHEATBELT SAFETYWEAR | BOOTS FOR NADEEM GULL | 1 | 150.00 | |
| EFT29157 | 23/02/2018 | WINC AUSTRALIA PTY LIMITED | SPIRAX A4 ZIPPERED COMPENDIUM FOR BUSHFIRES BRIGADES. | 1 | | 353.32 |
| INV 9023184 | 611/01/2018 | WINC AUSTRALIA PTY LIMITED | AVERY CLEAR SOFT COVER PLASTIC DISPLAY BOOK - 20 POCKETS | 1 | 141.33 | |
| INV 9023258 | 919/01/2018 | WINC AUSTRALIA PTY LIMITED | SPIRAX A4 ZIPPERED COMPENDIUM FOR BUSHFIRES BRIGADES. | 1 | 211.99 | |
| EFT29158 | 23/02/2018 | WUNDOWIE PROGRESS ASSOCIATION | AUSTRALIA DAY CELEBRATIONS YEARLY SUPPORT. | 1 | | 1,331.66 |
| INV 0000006 | 08/02/2018 | WUNDOWIE PROGRESS ASSOCIATION | AUSTRALIA DAY CELEBRATIONS YEARLY SUPPORT. | 1 | 1,331.66 | |
| EFT29159 | 23/02/2018 | WUNDOWIE SPRINGS PTY LTD WUNDOWIE ONE STOP | WUNDOWIE LIBRARY - 4 COPIES OF THE AVON ADVOCATE & 4 COPIES OF THE COUNTRYMAN (ONE | 1 | | 182.00 |
| INV 32 | 23/01/2018 | WUNDOWIE SPRINGS PTY LTD WUNDOWIE ONE STOP | COPY OF EACH PER WEEK) FOR JULY 2017 - JUNE 2018 WUNDOWIE LIBRARY - 4 COPIES OF THE AVON ADVOCATE & 4 COPIES OF THE COUNTRYMAN (ONE COPY OF EACH PER WEEK) FOR JULY 2017 - JUNE 2018 | 1 | 182.00 | |
| EFT29160 | 23/02/2018 | YVONNE KICKETT | NORTHAM ABORIGINAL & ENVIRONMENTAL INTERPRETIVE CENTRE ABORIGINAL ELDER MEETING FEES. | 1 | | 100.00 |
| INV JW0802 | 2(08/02/2018 | YVONNE KICKETT | NORTHAM ABORIGINAL & ENVIRONMENTAL INTERPRETIVE CENTRE ABORIGINAL ELDER MEETING FEES. | 1 | 100.00 | |
| 34888 | 09/02/2018 | SHIRE OF NORTHAM | FOOD BUSINESS REGISTRATION HIGH RISK | 1 | | 142.50 |
| INV 19481 | 19/01/2018 | SHIRE OF NORTHAM | FOOD BUSINESS REGISTRATION HIGH RISK | 1 | 142.50 | |
| 34889 | 09/02/2018 | SHIRE OF NORTHAM SOCIAL CLUB | Payroll deductions | 1 | | 135.00 |
| INV DEDUC | T06/02/2018 | SHIRE OF NORTHAM SOCIAL CLUB | Payroll deductions | | 135.00 | |
| | | | | | | |





USER: Kathy Scholz PAGE: 50

| Cheque /EF No | T Date | Name | Invoice Description | Bank Code | INV Amount | Amount |
|------------------|----------------|---------------------|-----------------------------------------------------------------------------------------------------------------------------------|--------------|---------------|----------|
| 34890 | 09/02/2018 | SYNERGY | ELECTRICITY ACCOUNT FOR LOC 2 WITHERS ST NORTHAM (AIRPORT) FOR THE PERIOD 08/11/17 TO 11/01/18. | 1 | | 6,769.45 |
| INV 93560 | 001425/01/2018 | SYNERGY | ELECTRICITY ACCOUNT FOR LOT 85 U 3 MINSON AVE NORTHAM (VISITOR CENTRE CONFERENCE ROOM) FOR THE PERIOD 23/11/17 TO 25/01/18. | 1 | 616.20 | |
| INV 16485 | 520325/01/2018 | SYNERGY | ELECTRICITY ACCOUNT FOR WELLINGTON ST NORTHAM (OLD GIRLS SCHOOL) FOR THE PERIOD 23/11/17 TO 25/01/18. | 1 | 30.45 | |
| INV 33559 | 069225/01/2018 | SYNERGY | ELECTRICITY ACCOUNT FOR LOT 85 U 1 MINSON AVE NORTHAM (VISITORS CENTRE) FOR THE PERIOD 23/11/17 TO 25/01/18. | 1 | 1,866.00 | |
| INV 13653 | 377423/01/2018 | SYNERGY | ELECTRICITY ACCOUNT FOR LOC 2 WITHERS ST NORTHAM (AIRPORT) FOR THE PERIOD 08/11/17 TO 11/01/18. | 1 | 2,726.85 | |
| INV 11276 | 595029/01/2018 | SYNERGY | ELECTRICITY CHARGES FOR 87 DUKE ST NORTHAM (OLD FIRE STATION) FOR THE PERIOD 24/11/17 TO 29/01/18. | 1 | 257.80 | |
| INV 27950 | 023329/01/2018 | SYNERGY | ELECTRICITY CHARGES FOR U TS 2 GREY ST NORTHAM (AEIC) FOR THE PERIOD 23/11/17 TO 29/01/18. | 1 | 507.80 | |
| INV 18199 | 945018/01/2018 | SYNERGY | ELECTRICITY CHARGES FOR U 1 2 BURGOYNE ST NORTHAM (KILLARA NEW BUILDING) FOR THE PERIOD 21/12/17 TO 18/01/18. | 1 | 646.15 | |
| INV 15390 | 25124/01/2018 | SYNERGY | ELECTRICITY ACCOUNT FOR 67 BYFIELD ST NORTHAM (OLD SHIRE DEPOT BUILDING) FOR THE PERIOD 22/11/2017 TO 24/01/2018. | 1 | 118.20 | |
| 34891 | 09/02/2018 | TELSTRA CORPORATION | SHIRE MOBILE PHONE ACCOUNT TO 27/01/2018. | 1 | | 4,035.95 |
| INV 20000 | 049018/01/2018 | TELSTRA CORPORATION | BIGPOND BROADBAND FOR NORTHAM DISTRICT SES FOR THE PERIOD 15/12/2017 TO 14/01/2018. | 1 | 39.95 | |
| INV 63053 | 302927/01/2018 | TELSTRA CORPORATION | BUSINESS LINE ACCOUNT FOR BAKERS HILL BFB TO 22/01/2018. | 1 | 25.66 | |
| INV 27260 | 008928/01/2018 | TELSTRA CORPORATION | SHIRE MOBILE PHONE ACCOUNT TO 27/01/2018. | 1 | 3,970.34 | |
| 34893 | 12/02/2018 | SYNERGY | AVON YOUTH PARK 27/11/2017 TO 30/01/2018 | 1 | | 32.30 |
| INV 23610 | 98030/01/2018 | SYNERGY | AVON YOUTH PARK 27/11/2017 TO 30/01/2018 | 1 | 32.30 | |
| | | | | | | |





Shire of Northam

| Cheque /EF No | T Date | Name | Invoice Description | Bank Code | INV Amount | Amount |
|------------------|----------------|-------------------|------------------------------------------------------------------------------------------------------------------------------|--------------|---------------|-----------|
| 34894 | 12/02/2018 | WATER CORPORATION | WATER USE & SERVICE CHARGES FOR SWIMMING POOL AT 55 MITCHELL AV NORTHAM FOR THE PERIOD 18/01/17 TO 18/01/18. | 1 | 100 | 22,201.56 |
| INV 90220 | 053218/01/2018 | WATER CORPORATION | WATER USE & SERVICE CHARGES FOR STANDPIPE AT CLARKE ST NORTHAM FOR THE PERIOD 16/11/17 TO 17/01/18. | 1 | 3,733.06 | |
| INV 90079 | 945311/01/2018 | WATER CORPORATION | WATER USE & SERVICE CHARGES FOR LA STANDPIPE AT MEENAAR T/S GREAT EASTERN HWY FOR THE PERIOD 09/11/17 TO 10/01/18. | 1 | 76.34 | |
| INV 90214 | 199419/01/2018 | WATER CORPORATION | WATER USE & SERVICE CHARGES FOR SWIMMING POOL AT 55 MITCHELL AV NORTHAM FOR THE PERIOD 18/11/17 TO 18/01/18. | 1 | 10,048.53 | |
| INV 90079 | 938923/01/2018 | WATER CORPORATION | WATER USE & SERVICE CHARGES FOR LA STANDPIPE AT BODEGUERO WAY WUNDOWIE FOR THE PERIOD 18/11/17 TO 22/01/18. | 1 | 73.94 | |
| INV 90105 | 596323/01/2018 | WATER CORPORATION | WATER USE & SERVICE CHARGES FOR RESERVE AT 34 WOOD DR NORTHAM (GEORGE NUICH PARK) FOR THE PERIOD 21/11/17 TO 22/01/18. | 1 | 1,217.02 | |
| INV 90079 | 951311/01/2018 | WATER CORPORATION | WATER USE & SERVICE CHARGES FOR LA STANDPIPE AT MEENAR SOUTH RD FOR THE PERIOD 09/11/17 TO 10/01/18. | 1 | 47.64 | |
| NV 90191 | 79330/01/2018 | WATER CORPORATION | WATER USE & SERVICE CHARGES FOR SHARED FIRE SERVICE AT CHITTY RD FOR THE PERIOD 25/11/17 TO 29/01/2018. | 1 | 52.43 | |
| INV 90079 | 027522/01/2018 | WATER CORPORATION | WATER USE & SERVICE CHARGES FOR RUBBISH DEPOT AT OLD QUARRY RD NORTHAM FOR THE PERIOD 18/11/17 TO 19/01/2018. | 1 | 102.81 | |
| INV 90125 | 562922/01/2018 | WATER CORPORATION | WATER USE & SERVICE CHARGES FOR ROAD VERGE AT MITCHELL AV NORTHAM FOR THE PERIOD 18/11/17 TO 19/01/2018. | 1 | 188.89 | |
| INV 90079 | 938729/01/2018 | WATER CORPORATION | WATER USE & SERVICE CHARGES FOR STANDPIPE AT LOCKYER RD CLACKLINE FOR THE PERIOD 23/11/17 TO 25/01/2018. | 1 | 1,632.71 | |
| INV 90079 | 25918/01/2018 | WATER CORPORATION | WATER USE & SERVICE CHARGES FOR RESERVE AT NEWCASTLE RD NORTHAM FOR THE PERIOD 17/11/17 TO 17/01/2018. | 1 | 863.15 | |



Shire of Northam

| Cheque /El No | FT Date | Name | Invoice Description | Bank Code | INV Amount | Amount |
|------------------|----------------|-------------------|--------------------------------------------------------------------------------------------------------------------------------------------|--------------|---------------|-----------|
| INV 9007 | 917218/01/2018 | WATER CORPORATION | WATER USE & SERVICE CHARGES FOR SPORTS GROUND (BERT HAWKE OVAL) AT SUBURBAN RD NORTHAM FOR THE PERIOD 16/11/17 TO 17/01/2018. | 1 | 1,257.67 | |
| INV 9007 | 918419/01/2018 | WATER CORPORATION | WATER USE & SERVICE CHARGES FOR PLAYGROUND AT PERINA WAY NORTHAM FOR THE PERIOD 17/11/17 TO 18/01/2018. | 1 | 1,386.78 | |
| INV 9007 | 923519/01/2018 | WATER CORPORATION | WATER USE & SERVICE CHARGES FOR MEDIAN STRIP AT NEWCASTLE RD NORTHAM FOR THE PERIOD 18/11/17 TO 18/01/2018. | 1 | 88.47 | |
| INV 9007 | 923619/01/2018 | WATER CORPORATION | WATER USE & SERVICE CHARGES FOR HOUSE AT 55 MITCHELL AVE NORTHAM (SWIMMING POOL HOUSE) FOR THE PERIOD 18/11/17 TO 18/01/2018. | 1 | 227.23 | |
| INV 9007 | 925922/01/2018 | WATER CORPORATION | WATER USE & SERVICE CHARGES FOR ANIMAL POUND AT OLD QUARRY RD NORTHAM FOR THE PERIOD 18/11/17 TO 19/01/2018. | 1 | 157.81 | |
| NV 9007 | 926022/01/2018 | WATER CORPORATION | WATER USE & SERVICE CHARGES FOR SPORTS GROUND AT COLEBATCH ST NORTHAM FOR THE PERIOD 21/11/17 TO 19/01/2018. | 1 | 2.39 | |
| NV 9007 | 840308/02/2018 | WATER CORPORATION | WATER USE & SERVICE CHARGES FOR SHED AT 6103L KEANE ST GRASS VALLEY (GRASS VALLEY BFB SHED) FOR THE PERIOD 05/12/2017 TO 05/02/2018. | 1 | 112.03 | |
| NV 9007 | 840305/12/2017 | WATER CORPORATION | WATER USE & SERVICE CHARGES FOR SHED AT 6103L KEANE ST GRASS VALLEY (GRASS VALLEY BFB SHED) FOR THE PERIOD 13/10/2017 TO 04/12/2017. | 1 | 506.89 | |
| NV 9007 | 938529/01/2018 | WATER CORPORATION | WATER USE & SERVICE CHARGES FOR HALL AT 40 DYER ST CLACKLINE (CLACKLINE HALL) FOR THE PERIOD 23/11/2017 TO 25/01/2018. | 1 | 13.52 | |
| NV 9007 | 938523/11/2017 | WATER CORPORATION | WATER USE & SERVICE CHARGES FOR HALL AT 40 DYER ST CLACKLINE (CLACKLINE HALL) FOR THE PERIOD 03/10/2017 TO 22/11/2017. | 1 | 412.25 | |
| 34895 | 16/02/2018 | PETTY CASH | PETTY CASH REIMBURSEMENT FOR KILLARA - 23/11/2017 TO 02/02/2018. | 1 | | 478.80 |
| INV P/C F | KILL02/02/2018 | PETTY CASH | PETTY CASH REIMBURSEMENT FOR KILLARA - 23/11/2017 TO 02/02/2018. | 1 | 478.80 | |
| 34896 | 16/02/2018 | SYNERGY | ELECTRICITY CHARGES FOR VARIOUS PROPERTIES - 05/01/2018 TO 05/02/2018. | 1 | | 61,496.50 |





Shire of Northam

| Cheque /EFT No | Date | Name | Invoice Description | Bank Code | INV Amount | Amount |
|-------------------|-------------|------------------------------|-----------------------------------------------------------------------------|--------------|---------------|----------|
| INV 1578225 | 605/02/2018 | SYNERGY | IRISHTOWN HALL 01/12/2017 TO 05/02/2018. | 1 | 325.80 | |
| INV 9152416 | 401/02/2018 | SYNERGY | AUXILLARY LIGHTING CHARGES - 02/01/2018 TO 01/02/2018. | 1 | 124.50 | |
| INV 1686149 | 901/01/2018 | SYNERGY | STREET LIGHTS 02/01/2018 TO 01/02/2018. | 1 | 23,440.60 | |
| INV 7921766 | 205/02/2018 | SYNERGY | ELECTRICITY CHARGES FOR VARIOUS PROPERTIES - 05/01/2018 TO 05/02/2018. | 1 | 37,605.60 | |
| 34897 | 16/02/2018 | WATER CORPORATION | STANDPIPE AT KEANE ST BAKERS HILL - 28/11/2017 TO 31/01/2018. | 1 | | 5,582.34 |
| INV 9007892 | 505/02/2018 | WATER CORPORATION | BAKERS HILL OVAL - 28/11/2018 TO 31/01/2018. | 1 | 262.83 | |
| INV 9007892 | 001/02/2018 | WATER CORPORATION | BRIGADES SHED AT BAKERS HILL - 28/11/2017 TO 31/01/2018. | 1 | 31.08 | |
| INV 9007891 | 701/02/2018 | WATER CORPORATION | HOOPER PARK 28/11/2018 TO 31/01/2018. | 1 | 109.99 | |
| INV 9007891 | 801/02/2018 | WATER CORPORATION | STANDPIPE AT KEANE ST BAKERS HILL - 28/11/2017 TO 31/01/2018. | 1 | 5,178.44 | |
| 34898 | 23/02/2018 | CORNERSTONE LEGAL | TO DRAW UP THE LEASE FOR NORTHAM EQUESTRIAN CENTRE | 1 | | 1,980.00 |
| INV 14923 | 14/02/2018 | CORNERSTONE LEGAL | TO DRAW UP THE LEASE FOR NORTHAM EQUESTRIAN CENTRE | 1 | 1,980.00 | |
| 34899 | 23/02/2018 | SHIRE OF NORTHAM SOCIAL CLUB | Payroll deductions | 1 | | 135.00 |
| INV DEDUC | T20/02/2018 | SHIRE OF NORTHAM SOCIAL CLUB | Payroll deductions | | 135.00 | |
| 34900 | 23/02/2018 | SYNERGY | SHIRE ADMIN BUILDING - 21/12/2017 TO 18/01/2018. | 1 | | 1,549.40 |
| INV 7968413 | 418/01/2018 | SYNERGY | SHIRE ADMIN BUILDING - 21/12/2017 TO 18/01/2018. | 1 | 1,549.40 | |
| 34901 | 23/02/2018 | TELSTRA CORPORATION | MAINLINE PHONE ACCOUNT 04/02/2018 TO 04/03/2018. | 1 | | 4,883.56 |
| INV 3864754 | 812/02/2018 | TELSTRA CORPORATION | HENRY ST OVAL - 05/01/2018 TO 04/02/2018. | 1 | 72.32 | |
| INV 9026075 | 012/02/2018 | TELSTRA CORPORATION | MAINLINE PHONE ACCOUNT 04/02/2018 TO 04/03/2018. | | 4,811.24 | |
| 34902 | 23/02/2018 | WATER CORPORATION | STANDPIPE AT 116 PEEL TERRACE - 10/11/2017 TO | 1 | | 1,218.09 |
| INV 9007913 | 512/01/2018 | WATER CORPORATION | 11/01/2018. STANDPIPE AT 116 PEEL TERRACE - 10/11/2017 TO 11/01/2018. | 1 | 1,218.09 | |
| | | | | | | |





| Date: 01/03/2018 Time: 8:10:34AM | | | USER: Kathy Scholz PAGE: 54 | | | |
|-------------------------------------|----------------------------|----------------------------------------------------------------------------------------------------------------------------------|--------------------------------|---------------|-----------|--|
| Cheque /EFT No Date | Name | Invoice Description | Bank Code | INV Amount | Amount | |
| 34903 23/02/2018 | WATER CORPORATION | C-S23510-DL-02 CONTRIBUTION TO SEWER | 1 | | 50,000.00 | |
| INV 9010515905/02/2018 | WATER CORPORATION | RE-ALIGNMENT AT NORTHAM RECREATION CENTRE. C-S23510-DL-02 CONTRIBUTION TO SEWER RE-ALIGNMENT AT NORTHAM RECREATION CENTRE. | 1 | 50,000.00 | | |
| DD12139.1 01/02/2018 | WESTNET PTY LTD | HOSTING EMAIL PROTECTION RECURRING FOR 31/12/17 | 1 | | 119.00 | |
| INV 9680301401/02/2018 | WESTNET PTY LTD | TO 31/12/2018 HOSTING EMAIL PROTECTION RECURRING FOR 31/12/17 TO 31/12/2018 | 1 | 119.00 | | |
| DD12146.1 01/02/2018 | FINES ENFORCEMENT REGISTRY | LODGEMENT FEE FOR REGISTERING 37 UNPAID | 1 | | 2,183.00 | |
| INV 2181652201/02/2018 | FINES ENFORCEMENT REGISTRY | INFRINGEMENTS - FER3531537 -1/2/2018 LODGEMENT FEE FOR REGISTERING 37 UNPAID INFRINGEMENTS - FER3531537 -1/2/2018 | 1 | 2,183.00 | | |
| DD12167.1 06/02/2018 | WA SUPER | Payroll deductions | 1 | | 23,352.01 | |
| INV SUPER 06/02/2018 | WA SUPER | Superannuation contributions | 1 | 20,523.81 | | |
| INV DEDUCT06/02/2018 | WA SUPER | Payroll deductions | 1 | 1,703.54 | | |
| NV DEDUCT06/02/2018 | WA SUPER | Payroll deductions | 1 | 92.00 | | |
| INV DEDUCT06/02/2018 | WA SUPER | Payroll deductions | 1 | 37.23 | | |
| NV DEDUCT06/02/2018 | WA SUPER | Payroll deductions | 1 | 295.73 | | |
| NV DEDUCT06/02/2018 | WA SUPER | Payroll deductions | 1 | 25.00 | | |
| NV DEDUCT06/02/2018 | WA SUPER | Payroll deductions | 1 | 103.88 | | |
| NV DEDUCT06/02/2018 | WA SUPER | Payroll deductions | 1 | 44.40 | | |
| INV DEDUCT06/02/2018 | WA SUPER | Payroll deductions | 1 | 325.00 | | |
| INV DEDUCT06/02/2018 | WA SUPER | Payroll deductions | 1 | 201.42 | | |
| DD12167.2 06/02/2018 | NETWEALTH SUPERANNUATION | Superannuation contributions | 1 | | 258.59 | |
| INV SUPER 06/02/2018 | NETWEALTH SUPERANNUATION | Superannuation contributions | 1 | 258.59 | | |
| DD12167.3 06/02/2018 | BENDIGO SMART START SUPER | Superannuation contributions | 1 | | 190.09 | |
| INV SUPER 06/02/2018 | BENDIGO SMART START SUPER | Superannuation contributions | 1 | 190.09 | | |





 Date:
 01/03/2018
 Shire of Northam
 USER:
 Kathy Scholz

 Time:
 8:10:34AM
 PAGE:
 55

| Cheque /EFT No | Date | Name | Invoice Description | Bank Code | INV Amount | Amount |
|-------------------|--------------|----------------------------------------------------------------------|--------------------------------------------------------|--------------|---------------|----------|
| DD12167.4 | 06/02/2018 | SUNSUPER | Superannuation contributions | 1 | | 450.81 |
| INV SUPER | 06/02/2018 | SUNSUPER | Superannuation contributions | 1 | 450.81 | |
| DD12167.5 | 06/02/2018 | VISION SUPER | Superannuation contributions | 1 | | 187.21 |
| INV SUPER | 06/02/2018 | VISION SUPER | Superannuation contributions | 1 | 187.21 | |
| DD12167.6 | 06/02/2018 | HOSTPLUS SUPER | Superannuation contributions | 1 | | 335.33 |
| INV SUPER | 06/02/2018 | HOSTPLUS SUPER | Superannuation contributions | 1 | 335.33 | |
| DD12167.7 | 06/02/2018 | MACQUARIE SUPER MANAGER | Superannuation contributions | 1 | | 137.86 |
| NV SUPER | 06/02/2018 | MACQUARIE SUPER MANAGER | Superannuation contributions | 1 | 137.86 | |
| DD12167.8 | 06/02/2018 | KINETIC SUPER | Superannuation contributions | 1 | | 144.30 |
| NV SUPER | 06/02/2018 | KINETIC SUPER | Superannuation contributions | 1 | 144.30 | |
| DD12167.9 | 06/02/2018 | ESSENTIAL SUPER | Superannuation contributions | 1 | | 102.16 |
| NV SUPER | 06/02/2018 | ESSENTIAL SUPER | Superannuation contributions | 1 | 102.16 | |
| DD12171.1 | 06/02/2018 | IOOF PORTFOLIO SERVICE | Superannuation contributions | 1 | | 18.68 |
| NV SUPER | 09/02/2018 | SUPERANNUATION FUND IOOF PORTFOLIO SERVICE SUPERANNUATION FUND | Superannuation contributions | 1 | 18.68 | |
| DD12176.1 | 09/02/2018 | BANKWEST | CHADD HUNT MASTERCARD 21/12/2017 TO 22/1/2018 | 1 | | 5,453.39 |
| NV D HEND | 0109/02/2018 | BANKWEST | DANIEL HENDRIKSEN MASTERCARD 21/12/17 TO 22/1/2018 | 1 | 294.91 | |
| NV C KLEY | 109/02/2018 | BANKWEST | CLINTON KLEYNHANS MASTERCARD -21/12/17 TO 22/1/2018 | 1 | 464.55 | |
| NV C YOUN | 1/09/02/2018 | BANKWEST | COLIN YOUNG MASTERCARD -21/12/17 TO 22/1/2018 | 1 | 1,287.85 | |
| NV R RAYS | 609/02/2018 | BANKWEST | ROSS RAYSON MASTERCARD -21/12/17 TO 22/1/2018 | 1 | 3,346.08 | |
| INV C HUNI | 09/02/2018 | BANKWEST | CHADD HUNT MASTERCARD 21/12/2017 TO 22/1/2018 | 1 | 60.00 | |





 Date:
 01/03/2018
 Shire of Northam
 USER:
 Kathy Scholz

 Time:
 8:10:34AM
 PAGE:
 56

| Cheque /EFT No | Date | Name | Invoice Description | Bank Code | INV Amount | Amount |
|-------------------|-------------|---------------------------|------------------------------|--------------|---------------|-----------|
| DD12185.1 | 06/02/2018 | WA SUPER | Superannuation contributions | 1 | | 146.92 |
| INV SUPER | 14/02/2018 | WA SUPER | Superannuation contributions | 1 | 146.92 | |
| DD12185.2 | 14/02/2018 | WA SUPER | Payroll deductions | 1 | | 50.66 |
| INV DEDUC | T14/02/2018 | WA SUPER | Payroll deductions | 1 | 50.66 | |
| DD12216.1 | 20/02/2018 | WA SUPER | Payroll deductions | 1 | | 23,541.72 |
| INV SUPER | 20/02/2018 | WA SUPER | Superannuation contributions | 1 | 20,810.80 | |
| INV DEDUC | T20/02/2018 | WA SUPER | Payroll deductions | 1 | 1,596.61 | |
| INV DEDUC | T20/02/2018 | WA SUPER | Payroll deductions | 1 | 96.70 | |
| INV DEDUC | T20/02/2018 | WA SUPER | Payroll deductions | 1 | 41.93 | |
| INV DEDUC | T20/02/2018 | WA SUPER | Payroll deductions | 1 | 295.73 | |
| INV DEDUC | T20/02/2018 | WA SUPER | Payroll deductions | 1 | 25.00 | |
| INV DEDUC | T20/02/2018 | WA SUPER | Payroll deductions | 1 | 104.13 | |
| INV DEDUC | T20/02/2018 | WA SUPER | Payroll deductions | 1 | 44.40 | |
| INV DEDUC | T20/02/2018 | WA SUPER | Payroll deductions | 1 | 325.00 | |
| INV DEDUC | T20/02/2018 | WA SUPER | Payroll deductions | 1 | 201.42 | |
| DD12216.2 | 20/02/2018 | NETWEALTH SUPERANNUATION | Superannuation contributions | 1 | | 258.59 |
| INV SUPER | 20/02/2018 | NETWEALTH SUPERANNUATION | Superannuation contributions | 1 | 258.59 | |
| DD12216.3 | 20/02/2018 | BENDIGO SMART START SUPER | Superannuation contributions | 1 | | 187.21 |
| INV SUPER | 20/02/2018 | BENDIGO SMART START SUPER | Superannuation contributions | 1 | 187.21 | |
| DD12216.4 | 20/02/2018 | SUNSUPER | Superannuation contributions | 1 | | 450.81 |
| INV SUPER | 20/02/2018 | SUNSUPER | Superannuation contributions | 1 | 450.81 | |
| DD12216.5 | 20/02/2018 | VISION SUPER | Superannuation contributions | 1 | | 191.61 |
| INV SUPER | 20/02/2018 | VISION SUPER | Superannuation contributions | 1 | 191.61 | |
| | | | | | | |



Date:01/03/2018Shire of NorthamUSER:Kathy ScholzTime:8:10:34AMPAGE:57

| Cheque /EFT No | Date | Name | Invoice Description | Bank Code | INV Amount | Amount |
|-------------------|------------|-------------------------------------------------------------------------------|------------------------------|--------------|---------------|----------|
| DD12216.6 | 20/02/2018 | HOSTPLUS SUPER | Superannuation contributions | 1 | | 409.26 |
| INV SUPER | 20/02/2018 | HOSTPLUS SUPER | Superannuation contributions | 1 | 409.26 | |
| DD12216.7 | 20/02/2018 | MACQUARIE SUPER MANAGER | Superannuation contributions | 1 | | 171.99 |
| INV SUPER | 20/02/2018 | MACQUARIE SUPER MANAGER | Superannuation contributions | 1 | 171.99 | |
| DD12216.8 | 20/02/2018 | KINETIC SUPER | Superannuation contributions | 1 | | 144.30 |
| INV SUPER | 20/02/2018 | KINETIC SUPER | Superannuation contributions | 1 | 144.30 | |
| DD12216.9 | 20/02/2018 | ESSENTIAL SUPER | Superannuation contributions | 1 | | 115.54 |
| INV SUPER | 20/02/2018 | ESSENTIAL SUPER | Superannuation contributions | 1 | 115.54 | |
| DD12167.10 | 06/02/2018 | ANZ SMART CHOICE SUPER (ONEPATH MASTERFUND) | Superannuation contributions | 1 | | 205.05 |
| INV SUPER | 06/02/2018 | ANZ SMART CHOICE SUPER (ONEPATH MASTERFUND) | Superannuation contributions | 1 | 205.05 | |
| DD12167.11 | 06/02/2018 | CBUS | Superannuation contributions | 1 | - 5,5,5 | 141.89 |
| INV SUPER | 06/02/2018 | CBUS | Superannuation contributions | 1 | 141.89 | |
| DD12167.12 | 06/02/2018 | AUSTRALIAN SUPER PTY LTD | Superannuation contributions | 1 | - | 1,768.99 |
| INV SUPER | 06/02/2018 | AUSTRALIAN SUPER PTY LTD | Superannuation contributions | 1 | 1,768.99 | |
| DD12167.13 | 06/02/2018 | DO NOT USE - (SEE WA SUPER)CONCEPT ONE THE INDUSTRY SUPERANNUATION FUND | Superannuation contributions | 1 | | 299.02 |
| INV SUPER | 06/02/2018 | DO NOT USE - (SEE WA SUPER)CONCEPT ONE THE INDUSTRY SUPERANNUATION FUND | Superannuation contributions | 1 | 299.02 | |
| DD12167.14 | 06/02/2018 | REST INDUSTRY SUPER | Superannuation contributions | 1 | | 515.07 |
| INV SUPER | 06/02/2018 | REST INDUSTRY SUPER | Superannuation contributions | 1 | 515.07 | |
| DD12167.15 | 06/02/2018 | ZURICH AUSTRALIA LIMITED | Superannuation contributions | 1 | | 254.29 |
| 0012107.15 | 00/02/2010 | LORON AUSTRALIA LIMITED | oupermandation contributions | | | |



 Date:
 01/03/2018
 Shire of Northam
 USER:
 Kathy Scholz

 Time:
 8:10:34AM
 PAGE:
 58

| Cheque /EFT No | Date | Name | Invoice Description | Bank Code | INV Amount | Amount |
|-------------------|------------|--------------------------------------------------------------------|------------------------------|--------------|---------------|----------|
| INV SUPER | 06/02/2018 | ZURICH AUSTRALIA LIMITED | Superannuation contributions | 1 | 254.29 | |
| DD12167.16 | 06/02/2018 | IOOF PORTFOLIO SERVICE SUPERANNUATION FUND | Superannuation contributions | 1 | | 298.26 |
| INV SUPER | 06/02/2018 | IOOF PORTFOLIO SERVICE SUPERANNUATION FUND | Superannuation contributions | 1 | 298.26 | |
| DD12167.17 | 06/02/2018 | (THE QUEENSLAND LOCAL GOVERNMENT SUPERANNUATION BOARD) LG SUPER | Superannuation contributions | 1 | | 518.82 |
| INV SUPER | 06/02/2018 | (THE QUEENSLAND LOCAL GOVERNMENT SUPERANNUATION BOARD) LG SUPER | Superannuation contributions | 1 | 518.82 | |
| DD12167.18 | 06/02/2018 | AMP LIFE LIMITED | Superannuation contributions | 1 | | 390.64 |
| INV SUPER | 06/02/2018 | AMP LIFE LIMITED | Superannuation contributions | 1 | 390.64 | |
| DD12167.19 | 06/02/2018 | AMG UNIVERSAL SUPER | Superannuation contributions | 1 | | 174.72 |
| INV SUPER | 06/02/2018 | AMG UNIVERSAL SUPER | Superannuation contributions | 1 | 174.72 | |
| DD12216.10 | 20/02/2018 | ANZ SMART CHOICE SUPER (ONEPATH MASTERFUND) | Superannuation contributions | 1 | | 204.38 |
| INV SUPER | 20/02/2018 | ANZ SMART CHOICE SUPER (ONEPATH MASTERFUND) | Superannuation contributions | 1 | 204.38 | |
| DD12216.11 | 20/02/2018 | HESTA SUPER FUND | Superannuation contributions | 1 | | 54.60 |
| INV SUPER | 20/02/2018 | HESTA SUPER FUND | Superannuation contributions | 1 | 54.60 | |
| DD12216.12 | 20/02/2018 | AUSTRALIAN SUPER PTY LTD | Superannuation contributions | 1 | | 1,759.82 |
| INV SUPER | 20/02/2018 | AUSTRALIAN SUPER PTY LTD | Superannuation contributions | 1 | 1,759.82 | |
| DD12216.13 | 20/02/2018 | REST INDUSTRY SUPER | Superannuation contributions | 1 | | 516.29 |
| INV SUPER | 20/02/2018 | REST INDUSTRY SUPER | Superannuation contributions | 1 | 516.29 | |
| DD12216.14 | 20/02/2018 | ZURICH AUSTRALIA LIMITED | Superannuation contributions | 1 | | 254.29 |
| INV SUPER | 20/02/2018 | ZURICH AUSTRALIA LIMITED | Superannuation contributions | 1 | 254.29 | |





| Date: 01/03/2018 Time: 8:10:34AM | Shire of Northam | USER: Kathy Scholz PAGE: 59 |
|-------------------------------------|------------------|--------------------------------|
| | | |

| Cheque /EFT No | Date | Name | Invoice Description | Bank Code | INV Amount | Amount |
|-------------------|------------|--------------------------------------------------------------------|------------------------------|--------------|---------------|--------|
| DD12216.15 | 20/02/2018 | IOOF PORTFOLIO SERVICE SUPERANNUATION FUND | Superannuation contributions | 1 | | 276.55 |
| INV SUPER | 20/02/2018 | IOOF PORTFOLIO SERVICE SUPERANNUATION FUND | Superannuation contributions | 1 | 276.55 | |
| DD12216.16 | 20/02/2018 | (THE QUEENSLAND LOCAL GOVERNMENT SUPERANNUATION BOARD) LG SUPER | Superannuation contributions | 1 | | 518.82 |
| INV SUPER | 20/02/2018 | (THE QUEENSLAND LOCAL GOVERNMENT SUPERANNUATION BOARD) LG SUPER | Superannuation contributions | 1 | 518.82 | |
| DD12216.17 | 20/02/2018 | AMP LIFE LIMITED | Superannuation contributions | 1 | 1.2.7 | 390.64 |
| INV SUPER | 20/02/2018 | AMP LIFE LIMITED | Superannuation contributions | 1 | 390.64 | |
| DD12216.18 | 20/02/2018 | AMG UNIVERSAL SUPER | Superannuation contributions | 1 | | 175.14 |
| INV SUPER | 20/02/2018 | AMG UNIVERSAL SUPER | Superannuation contributions | 1 | 175.14 | |
| | | | | | | |

REPORT TOTALS

| Bank Code | Bank Name | TOTAL |
|-----------|------------|--------------|
| 1 | MUNI FUND | 1,581,547.14 |
| 2 | TRUST FUND | 42,597.80 |
| TOTAL | | 1,624,144.94 |





Attachment 2

Payment dates 01st of February 2018 to 28th February 2018

- Municipal Fund payment cheque numbers 34888 to 34903 total \$160,640.45.
- Trust Fund payment cheque numbers 2036 to 2038 total \$16,810.25.

Electronic Funds Transfer

- Municipal Fund EFT28889 to EFT29160 total \$1,353,588.37.
- Trust Fund \$25,787.55.

Direct Debits total \$67,318.32.

All have been made in accordance with delegated authority reference number (M/F/F/Regs LGA 1995 \$5.42)

| Month | Cheques | EFT Payments Direct Debits | | Payroll | Total Payments | |
|-----------|---------------|----------------------------|--------------|----------------|-----------------|--|
| | 2017/2018 | 2017/2018 2017/2018 | | 2017/2018 | 2017/2018 | |
| July | \$ 145,110.71 | \$2,083,341.31 | \$ 59,063.47 | \$ 391,344.81 | \$ 2,678,860.30 | |
| August | \$ 120,443.60 | \$1,945,745.15 | \$ 59,266.02 | \$ 367,520.50 | \$ 2,492,975.27 | |
| September | \$ 92,808.84 | \$1,797,504.44 | \$ 63,419.26 | \$ 377,666.43 | \$ 2,331,398.97 | |
| October | \$ 115,632.21 | \$2,241,443.48 | \$ 65,410.08 | \$ 384,440.60 | \$ 2,806,926.37 | |
| November | \$ 85,610.37 | \$1,744,644.75 | \$ 68,807.75 | \$ 610,482.28 | \$ 2,509,545.15 | |
| December | \$ 111,140.95 | \$2,011,540.63 | \$ 64,220.44 | \$ 403,021.15 | \$ 2,589,923.17 | |
| January | \$ 89,143.32 | \$1,855,660.63 | \$ 62,806.40 | \$ 403,816.88 | \$ 2,411,427.23 | |
| February | \$ 177,450.70 | \$1,379,375.92 | \$ 67,318.32 | \$ 414,622.25 | \$ 2,038,767.19 | |
| March | | | | | \$- | |
| April | | | | | \$- | |
| May | | | | | \$- | |
| June | | | | | \$- | |
| Total | \$937,340.70 | \$15,059,256.31 | \$510,311.74 | \$3,352,914.90 | \$19,859,823.65 | |



The Following table presents all payments made for the month from Council Credit cards paid by Direct Debit 12176.1

| Summary Credit Card Payments | \$ | Total |
|---------------------------------------------------------------------------------------------------|---------|----------------|
| Executive Manager Engineering Services | | |
| CALTEX SWAN VIEW 21/12/17 | 61.89 | |
| OZRUSS TRADING - CALTEX JERRAMUNGUP 22/12/17 | 85.70 | |
| BP BREMER BAY 6681 - 26/12/17 | 84.21 | |
| PUMA ARTHUR RIVER - 28/12/17 | 70.47 | |
| PUMA ENERGY EL CABALLO - 2/1/18 | 99.48 | |
| NORTHERN ESTORE - DOMINO'S PIZZA - STAFF LUNCH FOR ICS | 62.80 | 464.55 |
| MEETING 10/1/2018 | | |
| | | |
| CESM | /- | |
| PUMA ENERGY EL CABALLO - HUNTER FIRE REFRESHMENTS | 275.41 | |
| PUMA ENERGY EL CABALLO - HUNTER FIRE REFRESHMENTS | 19.50 | 294.91 |
| Eve cutive Manager Comparate Semilare | | |
| Executive Manager Corporate Services LEEMAN ROADHOUSE - LUCKY PRINCESS PTY LTD - LEEMAN | 67.85 | |
| LOCAL GOVERNMMENT MANAGEMENT - LG PROFESSIONALS | 1220.00 | |
| FINANCE CONFERENCE 2018 C YOUNG | 1220.00 | 1,287.85 |
| | | 1,207.05 |
| Executive Manager Community Services | | |
| BALLANTYNE JEWELLERS - STAFF GIFT VOUCHERS | 100.00 | |
| BALLANTYNE JEWELLERS - STAFF GIFT VOUCHERS | 150.00 | |
| BALLANTYNE JEWELLERS - STAFF GIFT VOUCHERS | 450.00 | |
| BALLANTYNE JEWELLERS - STAFF GIFT VOUCHERS | 100.00 | |
| BALLANTYNE JEWELLERS - STAFF GIFT VOUCHERS | 50.00 | |
| EVERLASTINGS - STAFF GIFT VOUCHERS | 50.00 | |
| EVERLASTINGS - STAFF GIFT VOUCHERS | 200.00 | |
| EVERLASTINGS - STAFF GIFT VOUCHERS | 200.00 | |
| EVERLASTINGS - STAFF GIFT VOUCHERS | 100.00 | |
| FACEBOOK XMAS ON FITZGERALD | 130.14 | |
| ADOBE PS CREATIVE CLOUD - MOUNTHLY SUBSCRIPTION | 270.54 | |
| PANDA CHINESE CATERING | 325.40 | |
| LOCAL GOVERNMENT MANAGEMENT - LG PROFESSIONALS | 1220.00 | |
| FINANCE CONFERENCE 2018 ROSS RAYSON | | 3,346.08 |
| Executive Manager Development Services | | |
| SAFFRON WAY PTY LTD MEETING - RIVERSIDE CAFE | 60.00 | 60.00 |
| | 00.00 | |
| Total Credit Card Expenditure | | \$ 5,453.39 |



CERTIFICATION OF THE PRESIDENT

I hereby certify that this schedule of account covering vouchers and electronic fund transfer payments as per above and totalling \$2,038,767.19 was submitted to the Ordinary Meeting of Council on Wednesday, 21 March 2018.

CERTIFICATION OF THE PRESIDENT

CERTIFICATE OF THE CHIEF EXECUTIVE OFFICER

This schedule of accounts paid covering vouchers \$2,038,767.19 was submitted to each member of the Council on Wednesday, 21 March 2018, has been checked and is fully supported by vouchers and invoices which are submitted herewith and which have been duly certified as to the receipt of goods and the rendition of services and as to prices, computations and casting and the amounts shown are due for payment.

_ CHIEF EXECUTIVE OFFICER



12.4.2 Financial Statement for the period ending 31st January 2018

| Address: | N/A |
|----------------------|--------------------------------------|
| Owner: | N/A |
| File Reference: | 2.1.3.4 |
| Reporting Officer: | Zoe Macdonald |
| | Accountant |
| Responsible Officer: | Colin Young |
| | Executive Manager Corporate Services |
| Voting Requirement | Simple Majority |

BRIEF

For Council to receive the Financial Statement for the period ending 31st January 2018.

ATTACHMENTS

Attachment 1: Financial Statement for the period ending 31st January 2018.

BACKGROUND / DETAILS

The reporting of monthly financial information is a requirement under section 6.4 of the Local Government Act 1995, and Regulation 34 of the Local Government (Financial Management) Regulations.

The Statement of Financial Activity for the period ending 31st January 2018 is included as Attachment 1 to this Agenda and includes the following reports:

- Statement of Financial Activity;
- Operating Statements;
- Balance Sheet;
- Acquisition of Assets;
- Disposal of Assets;
- Information on Borrowings;
- Reserves; and
- Net Current Assets;
- Rating Information

The report includes a summary of the financial position along with comments relating to the statements. If Councillors wish to discuss the report contents or any other matters relating to this please contact Council Finance staff prior to the meeting.





Notes to the Financial Statements (items in bold represent new notes)

Operating Income

1. General Purpose Funding is under budget \$54,680 predominantly due to the timing for raising interim rates. The new shopping centre will have interim rates raised once the valuations are received from Landgate.

- 2. Law, Order and Public safety is under budget by \$27,402 predominantly due to the timing of DFES and, SEMC grants.
- 3. Community Amenities is \$30,996 under budget predominantly due to the timing of septage disposal fees of \$9,799, Planning Development Fees of \$29,150
- 4. Transport is under budget by \$119,216 due to the timing of the submission of the progressive claims for Carter Road and Katrine Road with Mainroads.

Operating Expenditure

- 5. Governance is under budget by \$112,728 due to salaries and wages of \$35,399, the timing of expenditure of Consultants \$60,811.
- 6. General Purpose Funding is under budget by \$27,696 due to the timing legal costs recoverable of \$15,158 and Valuations/ Title searches of \$13,832.
- 7. Law Order and Public Safety is under budget by \$29,963, due to Grade Fire Breaks \$11,926 and Crime Prevention of \$19,856. The lock and light program is due to commence February 2018
- 8. Education and Welfare is under budget by \$69,630 due to Killara salaries and super of \$28,781, training of \$5,142, vehicle expenses of \$7,072, nonrecurrent expenses on furniture and equipment of \$4,375, lower depreciation of \$5,953, admin allocation of \$8,737, consultancy of \$2,584, Youth Services of \$2,212 and Bernard Park Play Centre of \$4,280.
- 9.Community Amenities is under budget by \$272,752 predominantly due to the timing of expenditure on the items presented below;
 - Refuse Site maintenance of \$130,588
 - Green Waste of \$8,333
 - Regional Verge Bins of \$26,002
 - Septage Pond maintenance of \$56,346
 - Septage Pond dividends of \$21,631
 - Consultants of \$20,961
 - Town Planning Salaries of \$20,952
- 10. Recreation and Culture is \$258,290 under budget, predominantly due to the items disclosed below;
 - Wundowie and Northam pool salaries of \$14,639 (timing)
 - Wundowie and Northam pool operating expenditure of \$21,279
 - Wundowie pool utilities \$9,207
 - Northam pool plant maintenance \$11,662(timing)
 - Northam pool stock purchases \$7,294
 - Water Park \$5,735

Page | 441



- Recreation control of \$20,022
- Public parks and gardens of \$117,493
- Jubilee Pavilion maintenance of \$5,212
- Wundowie Oval building of \$17,696
- Public Halls of \$21,324.
- 11. Transport is over budget by \$262,495 due to the items listed below
 - Street trees is over budget by \$56,682
 - Storm Damage \$23,005
 - Roadworks maintenance by \$138,563
 - Depot Yard maintenance by \$12,691
 - Depreciation for maintenance by \$35,530
- 12.Economic Services is under budget by \$133,645 due to the items listed below
 - Festivals and events is \$19,758 (timing)
 - Australia Day Celebrations \$21,930(timing)
 - Main Street Heritage \$32,924
 - Aboriginal Environmental Interpretative Centre operating expenses
 \$71,170
- 13. Other Property & Services is over budget \$142,838 due predominantly to public works overhead costing and recovery timing allocation.

Operating Income by Nature and Type

No reportable exceptions

Operating Expenditure by Nature and Type

- 14. Materials and contracts are under budget by 19%, due to a timing issues between budget and actual expenditure as disclosed in the notes 10 to 16 as presented above.
- 15. Other expenditure is over budget by \$167,775 due to timing of internal overhead and plant recovery.
- •

Non Operating Grants and Subsidies

• 16. Non-operating grants are under budget by \$80,945 due to point 4 above less the receipt of the Town Hall Remedial works of \$40,205 (timing)

Capital Expenditure Item reporting

- 17. Trimmer Road expenditure was \$200,781, year to date budget was \$131,822.This was additional labour and overhead costs.
- 18. The Art Collection has now been brought to account as a Council Asset (non-cash adjustment, initial valuation)

CONSIDERATIONS

Strategic Community / Corporate Business Plan

Theme Area 6: Governance & Leadership.





Outcome 6.3: The Shire of Northam council is a sustainable, responsive, innovative and transparent organisation.

Financial / Resource Implications

The Financial Statements have been prepared in accordance with Council's 2017/18 Budget.

Legislative Compliance

Section 6.4 and 6.26(2)(g) of the Local Government Act. Local Government (Financial Management) Regulations 1996.

Policy Implications

Nil.

Stakeholder Engagement / Consultation

N/A.

Risk Implications Nil.

OFFICER'S COMMENT

Nil.

RECOMMENDATION / COUNCIL DECISION

Minute No: C.3309

Moved: Cr Ryan Seconded: Cr Della

That Council receive the Financial Statements, prepared in accordance with the Local Government (Financial Management) Regulations, for the period ending 31st January 2018.

CARRIED 9/0



Attachment 1

| | Shire of North | n a m |
|--------------|-----------------------------------|--------------------|
| | SHIRE OF NO | RTHAM |
| | MONTHLY STATEMENT OF | FINANCIAL ACTIVITY |
| | FOR THE PERIOD ENDING | 31 JANUARY 2017 |
| | | |
| | | |
| | | |
| | TABLE OF CON | ITENTS |
| | | Page |
| Stateme | ent of Financial Activity | 2 |
| Notes to | and Forming Part of the Statement | |
| 1 | Acquisition of Assets | 3 to 6 |
| 2 | Disposal of Assets | 7 to 8 |
| | Information on Borrowings | 9 to 10 |
| | Reserves | 11 to 16 |
| | Net Current Assets | 17 |
| | Rating Information Trust Funds | 18 to 19 20 |
| | Operating Statement | 20 |
| | Balance Sheet | 22 |
| 8 | Financial Ratio | 23 |
| 8 9 | | 24 to 25 |
| 8 9 10 | Material Variances Notes | |

NOTE





SHIRE OF NORTHAM STATEMENT OF FINANCIAL ACTIVITY FOR THE PERIOD ENDING 31 JANUARY 2017

Variances

| Shire of Northam | Shi | re | of | NO | o r | t h | a m | |
|------------------|-----|----|----|----|-----|-----|-----|--|
|------------------|-----|----|----|----|-----|-----|-----|--|

| | Shire of Northam Operating | NOTE | 17/18 Budget | Ytd Budget | Ytd Actual | Variances Actuals to Budget | Variances Actuals to Budget |
|------|--------------------------------------------------------------|---------|--------------------------|------------------------|---------------------------|-----------------------------------|-----------------------------------|
| | operating | | \$ | \$ | S | S | % |
| | Revenues | | | | | | |
| | Governance | | 67,288 | 62,598 | 60,072 | (2,526) | (4.04%) |
| | General Purpose Funding Other | | 2,058,265 | 1,057,439 | 1,062,250 | 4,811 | 0.45% |
| | General Purpose Funding Rates | 1 | 9,704,740 | 9,641,321 | 9,586,641 | (54,680) | (0.57%) |
| | Law, Order, Public Safety | 2 | 564,353 | 252,952 | 225,550 | (27,402) | (10.83%) |
| | Health | | 56,000 | 42,772 | 24,847 | (17,925) | (41.91%) |
| | Education and Welfare | | 1,333,027 | 946,288 | 957,284 | 10,996 | 1.16% |
| | Housing | | 40,842 | 23,774 | 27,596 | 3,822 | 16.07% |
| | Community Amenities | 3 | 2,536,847 | 2,032,661 | 2,001,665 | (30,996) | (1.52%) |
| | Recreation and Culture | | 9,220,744 | 3,159,553 | 3,158,054 | (1,499) | (0.05%) |
| | Transport | 4 | 1,973,789 | 406,938 | 287,722 | (119,216) | (29.30%) |
| | Economic Services | | 567,648 | 317,045 | 314,072 | (2,973) | (0.94%) |
| | Other Property and Services | - | 105,200 | 85,355 | 90,522 | 5,167 | 6.05% |
| | Total Operating Revenue | | 28,228,744 | 18,028,696 | 17,796,275 | (232,421) | (1.29%) |
| | Expenses | 5 | (1 212 704) | (004 750) | (700.004) | 110 700 | 12 500/ |
| | Governance General Purpose Funding | 5 | (1,313,794) | (834,752) | (722,024) | 112,728 27,696 | 13.50% |
| | | 7 | (268,267) | (159,171) | (131,475) | | 17.40% 4.00% |
| | Law, Order, Public Safety Health | 1 | (1,207,854) (301,754) | (748,180) (176,065) | (718,217) (159,072) | 29,963 16,993 | 9.65% |
| | Education and Welfare | 8 | (1,421,256) | (798,555) | (728,925) | 69,630 | 8.72% |
| | Housing | 0 | (70,533) | (42,317) | (50,069) | (7,752) | (18.32%) |
| | Community Amenities | 9 | (3,530,457) | (1,919,553) | (1,646,801) | 272.752 | 14.21% |
| | Recreation & Culture | 10 | (4,683,105) | (2,729,147) | (2,470,857) | 258,290 | 9.46% |
| | Transport | 11 | (5,040,164) | (2,962,453) | (3,224,948) | (262,495) | (8.86%) |
| | Economic Services | 12 | (2,266,912) | (1,422,933) | (1,289,287) | 133,645 | 9.39% |
| | Other Property and Services | 13 | 18,828 | (184,543) | (327,381) | (142,838) | (77.40%) |
| | Total Operating Expenses | - | (20,085,267) | (11,977,668) | (11,469,055) | 508,613 | 4.25% |
| | Removal of Non-Cash Items | | | | | | |
| | (Profit)/Loss on Asset Disposals | | (75,622) | 103.116 | 114,953 | 11.837 | |
| | Movement in Employee Benefit Prov | isions | (29,403) | 0 | 0 | 0 | |
| | Depreciation on Assets | 1010110 | 4,035,413 | 2,353,890 | 2,520,490 | 166,600 | (7.08%) |
| | Non Operating Items | | .,, | -,, | _,, | , | (|
| | Purchase Land Held for Resale | | 0 | 0 | 0 | 0 | |
| | Purchase Land and Buildings | | (5,946,151) | (4,246,838) | (3,580,832) | 666,006 | 15.68% |
| | Purchase Plant and Equipment | | (1,572,284) | (816,018) | (496,536) | 319,482 | 39.15% |
| | Purchase Furniture and Equipment | | (67,090) | (2,037) | (175,330) | (173,293) | (8507.27%) |
| | Purchase Bush Fire Equipment | | 0 | 0 | 0 | 0 | (|
| | Purchase Playground Equipment | | 0 | 0 | 0 | 0 | |
| | Purchase Infrastructure Assets - Roa | | (3,610,138) | (2,691,625) | (505,530) | 2,186,095 | 81.22% |
| | Purchase Infrastructure Assets - Brid | | 0 | 0 | 0 | 0 | |
| | Purchase Infrastructure Assets - For | | (442,344) | (257,971) | (7,226) | 250,745 | 97.20% |
| | Purchase Infrastructure Assets - Dra | | (2,184,080) | (1,474,541) | (1,169,730) | 304,811 | 20.67% |
| | Purchase Infrastructure Assets - Par | | (1,362,006) | (788,229) | (101,242) | 686,987 | 87.16% |
| | Purchase Infrastructure Assets - Air | | (50,000) | (29,162) | (17,000) | 12,162 | |
| | Purchase Infrastructure Assets - Str | | (178,500) | (104,125) | 0 | 104,125 | 100.00% |
| | Purchase Infrastructure Assets - Oth | ier | (8,369,356) | (227,032) | (88,326) | 138,706 | 61.10% |
| | Proceeds from Disposal of Assets | | 793,139 | 419,791 | 106,451 | (313,340) | 74.64% |
| | Repayment of Debentures | | (227,611) | (172,612) | (170,688) | 1,924 0 | 1.11% |
| | Proceeds from New Debentures Advances to Community Groups | | 2,800,000 | 0 | 0 | 0 | |
| | Self-Supporting Loan Principal Incon | 00 | 24,073 | 14.043 | 11,912 | (2,131) | 15.17% |
| | Transfers to Restricted Assets (Rest | | (1.546,211) | (51,971) | (58,068) | (6,097) | 13.17 % |
| | Transfers from Restricted Asset (Re | | 3,071,085 | 740,850 | (740,850) | (1,481,700) | |
| | | | | | | | |
| | Net Current Assets July 1 B/Fwd | | 6,793,609 | 6,793,609 | 6,793,607 | (2) | |
| LESS | Net Current Assets Year to Date Surplus | - | (0) | 6,143,566 (529,400) | 10,340,017 (1,675,821) | 4,196,451 (1,146,421) | |
| | ouplus | - | (0) | (525,400) | (1,010,021) | (1,140,421) | |

This statement is to be read in conjunction with the accompanying notes. The Budget Review approvals will be incorporated in January's Financial Report



NOTES TO AND FORMING PART OF THE STATEMENT OF FINANCIAL ACTIVITY

FOR THE PERIOD ENDING 31 JANUARY 2017

1. OPERATING STATEMENT

| | | | | | Variances | Variances | |
|----------------------------------------------|------|-----------------|---------------|---------------|----------------------|-------------|--|
| | Note | 17/18 Budget | Ytd Budget | Ytd Actual | Actuals to Budget | Actual to | |
| OPERATING REVENUES | Note | \$ | Budget | \$ | \$ | Budget % | |
| Rates | | 9,704,740 | 9,641,238 | 9,586,641 | (54,597) | -1% | |
| Operating Grants Subsidies and Contributions | | 3,958,699 | 2,042,014 | 2,024,775 | (17,239) | -1% | |
| Fees and Charges | | 3,740,078 | 2,776,119 | 2,657,927 | (118, 192) | -4% | |
| Proceeds from Sale of Assets | | | | | 0 | | |
| Service Charges | | 0 | - | 0 | 0 | | |
| Interest Earnings | | 380,000 | 208,743 | 223,694 | 14,951 | 7% | |
| Other Revenue | | 731,507 | 396,758 | 421,129 | 24,371 | 6% | |
| TOTAL OPERATING REVENUE | | 18,515,024 | 15,064,872 | 14,914,166 | (150,707) | -1% | |
| OPERATING EXPENSES | | | | | | | |
| Employee Costs | | (7,914,485) | (4,659,688) | (4,499,075) | 160,613 | 3% | |
| Materials and Contracts | 14 | (6,174,911) | (3,682,499) | (2,984,470) | 698,029 | 19% | |
| Utility Charges | | (851,187) | (475,575) | (497,661) | (22,086) | -5% | |
| Depreciation of Non Current Assets | | (4,035,413) | (2,353,890) | (2,520,490) | (166,600) | -7% | |
| Interest Expenses | | (148,149) | (49,773) | (57,405) | (7,632) | -15% | |
| Insurance Expenses | | (471,331) | (471,284) | (446,151) | 25,133 | 5% | |
| Other Expenditure | 15 | (346,042) | (180,520) | (348,295) | (167,775) | -93% | |
| TOTAL OPERATING EXPENSE | | (19,941,518) | (11,873,228) | (11,353,548) | 519,681 | -4% | |
| Non Operating Grants Subsidies and | | | | | | | |
| Contributions | 16 | 9,493,449 | 2,962,500 | 2,881,555 | | 3% | |
| Profit on Asset Disposals | | 221,271 | 1,323 | | (1,323) | 100% | |
| Loss on Asset Disposals | | (144,749) | (104,439) | (114,953) | (10,514) | -10% | |
| RESULTING FROM OPERATIONS | | 8,143,477 | 6,051,028 | 6,327,220 | 276,192 | 5% | |



SHIRE OF NORTHAM

NOTES TO AND FORMING PART OF THE STATEMENT OF FINANCIAL ACTIVITY

FOR THE PERIOD ENDING 31 JANUARY 2017

2. BALANCE SHEET

| | | Actual |
|-------------------------------|---------------|-------------|
| | Ytd | 2016/2017 |
| | Actual | Actual |
| | \$ | \$ |
| CURRENT ASSETS | | |
| Cash Assets | 9,545,398 | 11,700,546 |
| Receivables | 6,155,670 | 2,441,368 |
| Inventories | 631 | 631 |
| TOTAL CURRENT ASSETS | 15,701,699 | 14,142,545 |
| NON-CURRENT ASSETS | | |
| Receivables | 547,356 | 547,356 |
| Inventories | 0 | 0 |
| Land and Buildings | 53,162,733 | 50,003,006 |
| Property, Plant and Equipment | 6,415,526 | 5,830,177 |
| Infrastructure | 145, 182, 487 | 145,527,705 |
| TOTAL NON-CURRENT ASSETS | 205,308,102 | 201,908,244 |
| TOTAL ASSETS | 221,009,801 | 216,050,789 |
| CURRENT LIABILITIES | | |
| Payables | 143,690 | 1,516,537 |
| Interest-bearing Liabilities | 53,922 | 224,611 |
| Provisions | 1,049,953 | 1,049,952 |
| TOTAL CURRENT LIABILITIES | 1,247,565 | 2,791,100 |
| NON-CURRENT LIABILITIES | | |
| Interest-bearing Liabilities | 2,011,062 | 2,011,062 |
| Provisions | 248,832 | 248,832 |
| TOTAL NON-CURRENT LIABILITIES | 2,259,894 | 2,259,894 |
| TOTAL LIABILITIES | 3,507,459 | 5,050,994 |
| NET ASSETS | 217,502,342 | 210,999,795 |
| EQUITY | | |
| Retained Surplus | 91,255,299 | 84,238,303 |
| Reserves - Cash Backed | 4,783,008 | 5,472,789 |
| Reserves - Asset Revaluation | 121,464,035 | 121,288,703 |
| TOTAL EQUITY | 217,502,342 | 210,999,795 |







NOTES TO AND FORMING PART OF THE STATEMENT OF FINANCIAL ACTIVITY

FOR THE PERIOD ENDING 31 JANUARY 2017

| 3. ACQUISITION OF ASSETS | 17/18 Budget \$ | Ytd Actual \$ |
|-------------------------------------------------------------------------------------------|-----------------------|---------------------|
| The following assets have been acquired during the period under review: By Program | · | · |
| Governance | Note | |
| Admin Building | 337,500 | 0 |
| New Telephone System | 42,096 | 0 |
| Intramaps GIS | - | 0 |
| Law, Order & Public Safety | | |
| CESM Vehicle | 89,363 | 0 |
| Grass Valley Fire shed Earthworks | 35,000 | 0 |
| Electronic Conversion of Standpipe | 12,500 | 0 |
| CCTV - Fitzgerald St & Peel Tce | 91,838 | 35,722 |
| Education & Welfare | | |
| Fluffy Ducks | 232,954 | 226,881 |
| Killara Commuter Bus | 73,539 | 0 |
| Killara Bus | 141,809 | |
| Housing | | |
| Kurringal Units Upgrade | 19,000 | 1,750 |
| Community Amenities | | |
| Cemetery Toilet | 53,972 | 0 |
| Community Coaster Bus | 120,903 | 0 |
| King Creek Drainage | 790,307 | 647,209 |
| Area Drainage | 186,669 | 0 |
| Design of Recycling Station Inkpen | 10,000 | 6,095 |
| Inkpen Site Drainage | 110,000 | 0 |
| Upgrade Riverbank Fencing | 36,318 | 36,193 |
| NRM Grant Capital Expenditure | 40,100 | 0 |
| Exec Mgr Development Services Vehicle | 45,000 | 44,690 |
| Cemetery Lot development | 28,600 | 0 |
| Cemetery Car Parking | 40,000 | 0 |
| CBD Works - Street Scaping | 75,000 | 0 |
| Avon Mall Upgrade & Street Scaping | 90,000 | 0 |



NOTES TO AND FORMING PART OF THE STATEMENT OF FINANCIAL ACTIVITY

FOR THE PERIOD ENDING 31 JANUARY 2017

| ACQUISITION OF ASSETS (Continued) | Note | 17/18 Budget | 2017 Actual |
|------------------------------------------------|--------|-----------------|----------------|
| By Program (Continued) | | \$ | \$ |
| Recreation & Culture | | | |
| Paint Eaves & Fascia Wundowie Halll | | 5,500 | |
| Replace Veranda Ceilings Wundowie Hall | | 2,200 | |
| Town Hall Render Remedial Works cfwd | | 98,423 | 40,1 |
| Painting Window Frrames Northam Town Hall | | 3,200 | |
| Painting and Patching Internal Walls Town Hall | Ê- | 4,200 | |
| External Turnstil Outdoor Courts Northam Rec | Centre | 7,450 | |
| Downlights Hospitality Area Northam Rec Cent | re | 4,800 | |
| Rec Centre Scoreboard & Safety Latches | | 9,790 | |
| Replace Lights Stadium, Northam Rec Centre | | 6,000 | |
| Install Security Screens to Club Office Window | s | 5,865 | 4,8 |
| Bert Hawke Pavilion - Upgrade, Including Kitch | en | | |
| C/fwd | | 40,000 | |
| Replace Sewer Line Wundowie Library C/fwd | | 14,300 | |
| Repairs to Exterior Steps Northam Library | | 20,000 | |
| Old Railway Station Precinct Upgrade C/fwd | | 63,000 | |
| AVVVA - Roof Replacement | | 145,000 | |
| Northam Library Server Cabinet | | 3,500 | |
| Executive Manager Community Services Vehic | le | 45,000 | 44,6 |
| Recreation Manager Vehicle | | 35,000 | |
| Purchase of Land Boulevard Shopping Centre | | 175,000 | 20,3 |
| Bernard Park Bridge Refurbishment | | 15,000 | |
| Wundowie Basketball Surface Upgrade | | 80,000 | |
| Upgrade Bernard Park Reticulation | | 22,578 | 14,20 |
| Bridge Crossing Fixings | | 10,000 | |
| POS Playground Improvements | | 140,017 | 51,43 |
| BMX Lighting | | 0 | |
| Bert Hawke - Drainage | | 40,000 | |
| Bert Hawke - Lighting | | 20,000 | |
| Northam Youth Space | | 859,411 | 15,24 |
| Swimming Pool Redevelopment | | 8,000,000 | 10,31 |



NOTES TO AND FORMING PART OF THE STATEMENT OF FINANCIAL ACTIVITY

FOR THE PERIOD ENDING 31 JANUARY 2017

| ACQUISITION OF ASSETS (Continued) | Note | 17/18 Budget \$ | 2017 Actual \$ |
|----------------------------------------------|-------|-----------------------|----------------------|
| By Program (Continued) | | Ŷ | Ť |
| Transport | | | |
| Northam Depot Redesign | | 10,000 | |
| Jennapullin Road | | 94,465 | 55,65 |
| Irishtown Road | | 105,193 | 43 |
| Irishtown Road | | 133,216 | |
| Spencers Brook Road | | 157,825 | 3,26 |
| Spencers Brook Road | | 304,215 | |
| Maintenance Capitalised | | 100,000 | |
| GEH BS Contribution | | 64,500 | |
| Bedford Street C/fwd | | 109,280 | 14,32 |
| Fermoy Avenue | | 126,133 | |
| Trimmer Road C/fwd | 17 | 131,822 | 200,78 |
| Rushton Crescent | | 97,130 | |
| Katrine Road | | 221,593 | |
| Carter Road | | 222,151 | 45,50 |
| Mitchell Avenue C/fwd | | 96,247 | 58,68 |
| Chidlow/Hawes/Burgoyne Street C/fwd | | 118,598 | |
| Newman Road - Spray Seal C/fwd | | 116,258 | 84,28 |
| O'Neill Road C/fwd | | 286,229 | 2,86 |
| Mount Ommanney Road C/fwd | | 10,600 | 46 |
| Rockett Street | | 149,914 | |
| Thomas Street C/fwd | | 20,735 | 19,67 |
| Coates Road/ Cfwd | | 155,317 | 20 |
| Queen Street | | 3,000 | 33 |
| Werribee Road 0.56-2.8 slk - 15/16 Blackspot | C/fwd | 24,889 | 2,20 |
| Spencers Brook 1020 C/fwd | | 39,223 | |
| Spencers Brook Road | | 224,680 | 47 |
| Kerb Renewal | | 134,238 | 16,00 |
| Chinanning Road | | 80,086 | 37 |
| Chedaring | | 223,365 | |
| Laneway Land Acquisition | | 57,000 | |
| Mitchell Avenue | | 188,782 | 7,19 |
| Fitzgerald Street | | 84,127 | 3 |
| Lobellia Avenue | | 108,882 | |
| Lance Street | | 60,553 | |



NOTES TO AND FORMING PART OF THE STATEMENT OF FINANCIAL ACTIVITY

FOR THE PERIOD ENDING 31 JANUARY 2017

| | | 17/18 | 2017 |
|----------------------------------------|------|------------|-----------|
| 3. ACQUISITION OF ASSETS (Continued) | Note | Budget | Actual |
| | | \$ | \$ |
| Drainage - Rural | | 1,182,104 | 522,521 |
| Culvert Renewal | | 59,238 | C |
| Airport Line Marking | | 30,000 | C |
| Drop Down Gate Airstrip | | 20,000 | 17,000 |
| PN1218 Mitsubishi Fuso | | 120,000 | C |
| PN1706 Volvo Grader | | 299,000 | 299,273 |
| PN1221 4T Truck | | 92,135 | C |
| PN1302 Ferris Mower | | 26,950 | 28,000 |
| PN1222 3.5T Truck | | 78,745 | C |
| PN1505, 4X4 Ute | | 40,000 | (|
| Posi Truck Attachment C/fwd | | 25,000 | (|
| 4T Excavator (drainage crew) | | 95,000 | 78,460 |
| Grader Blade (Pozitrac) | | 10,800 | (|
| Profiler Attachment (Pozitrac) | | 18,600 | (|
| Flocon Spraybar | | 14,259 | |
| Single Axel Trailer Traffic Management | | 0 | 1,43 |
| Economic Services | | | |
| Visitors Centre CCTV | | 11,704 | |
| AEIC Building | | 4,747,054 | 3,307,234 |
| AEIC Drainage | | 33,733 | |
| Waste Water Pump Station | | 201,181 | |
| Bakers Drainage | | 25,000 | |
| Upgrade Caravan Dump Site | | 3,500 | |
| Signage Tower GEH Mitchell Avenue | | 10,000 | |
| Art Collection | 18 | - | 175,330 |
| | - | 23,781,949 | 6,141,752 |



NOTES TO AND FORMING PART OF THE STATEMENT OF FINANCIAL ACTIVITY

FOR THE PERIOD ENDING 31 JANUARY 2017

| 3. ACQUISITION OF ASSETS (Continued) | Note | 17/18 Budget \$ | 2017 Actual \$ |
|--------------------------------------------|------|-----------------------|----------------------|
| By Class | | | |
| Land Held for Resale | | 0 | 0 |
| Land and Buildings | | 5,946,151 | 3,580,832 |
| Plant and Equipment | | 1,572,284 | 496,536 |
| Furniture and Equipment | | 67,090 | 175,330 |
| Bush Fire Equipment | | 0 | 0 |
| Playground Equipment | | 0 | 0 |
| Infrastructure Assets - Roads | | 3,610,138 | 505,530 |
| Infrastructure Assets - Footpaths | | 442,344 | 7,226 |
| Infrastructure Assets - Bridges & Culverts | | 0 | 0 |
| Infrastructure Assets - Drainage | | 2,184,080 | 1,169,730 |
| Infrastructure Assets - Parks & Ovals | | 1,362,006 | 101,242 |
| Infrastructure Assets - Airfields | | 50,000 | 17,000 |
| Infrastructure Assets - Streetscape | | 178,500 | - |
| Infrastructure Assets - Other | | 8,369,356 | 88,326 |
| | | 23,781,949 | 6,141,752 |







NOTES TO AND FORMING PART OF THE STATEMENT OF FINANCIAL ACTIVITY

FOR THE PERIOD ENDING 31 JANUARY 2017

4. DISPOSALS OF ASSETS

The following assets have been disposed of during the period under review:

| | Written Do | wn Value | Sale Pro | ceeds | Profit(Loss) | | |
|----------------------------------------|-----------------------|-----------------------------------------------------------------------------------------------------------------------------------------------------------------------------------------------------------------------------------------------------------------------------------------------------------------------------------------------------------------------------------------------------------------------------------------------------------------------------------------------------------------------------------------------------------------------------------------------------------------------------------------------------------------------------------------------------|-----------------------|---------------------|-----------------------|---------------------|--|
| <u>By Program</u> | 17/18 Budget \$ | Ytd Actual \$ | 17/18 Budget \$ | Ytd Actual \$ | 17/18 Budget \$ | Ytd Actual \$ | |
| Governance | | | | | | | |
| Admin Photocopier (written off) | 0 | 3,085 | 0 | 0 | 0 | (3,085) | |
| Law, Order, Public Safety | | | | | | | |
| Mitsubishi Challenger 2015 | 27,145 | | 22,727 | | (4,418) | 0 | |
| Education & Welfare | | | | | | | |
| Killara Toyota Hiace Commuter | 27,061 | | 23,000 | | (4.061) | 0 | |
| Killara Bus | 24.181 | | 68,181 | | 44,000 | | |
| Community Amenities | | | | | | | |
| Toyota Coaster Bus Community | 51,721 | | 45,000 | | (6,721) | 0 | |
| Isuzu Mu-X Silver Stsdn Diesel | 35,332 | 35,384 | 30,000 | 31,436 | (5,332) | (3,948) | |
| Recreation & Culture | | | | | | | |
| Toyota Hilux T Top 2015 white | 23,491 | 10000 | 19,000 | | (4,491) | 0 | |
| Mitsubishi Outlander Phev 2015 Silver | 33,933 | 34,158 | 25,000 | 17,273 | (8.933) | (16,885) | |
| Sale of Land Boulevard Shopping Centre | 175,000 | | 350,000 | | 175,000 | 0 | |
| Transport | | | | | | | |
| Mitsubishi Fuso | 43,000 | | 45,000 | | 2,000 | 0 | |
| Hino 500 Series 4T | 61,410 | | 45,000 | | (16,410) | 0 | |
| Ferris Mower | 10,775 | 10,835 | 5,500 | 6,500 | (5,275) | (4,335) | |
| Hino 300 Series 3.5T | 42,729 | | 43,000 | | 271 | 0 | |
| Procut Mower | | 4,036 | | 1,364 | | (2,673) | |
| Ferris Mower | 10,775 | 10,835 | 5,500 | 6,500 | (5,275) | (4,335) | |
| Bobcat Trailer 4T | 0 | 1,400 | 0 | 783 | 0 | (617) | |
| Volvo Grader PN0806 | 121,670 | 121,670 | 42,595 | 42,595 | (79,075) | (79,075) | |
| Ford Ranger Ute XI 4X4 2015 | 29,294 | and the second se | 23,636 | | (5,658) | 0 | |
| | 717,517 | 221,404 | 793,139 | 106,451 | 75,622 | (114,953) | |







NOTES TO AND FORMING PART OF THE STATEMENT OF FINANCIAL ACTIVITY

FOR THE PERIOD ENDING 31 JANUARY 2017

4. DISPOSALS OF ASSETS

The following assets have been disposed of during the period under review:

| | Written Do | wn Value | Sale Pro | ceeds | Profit(Loss) | |
|--------------------------------------------|-----------------------|---------------------|-----------------------|---------------------|-----------------------|---------------------|
| <u>By Class</u> | 17/18 Budget \$ | Ytd Actual \$ | 17/18 Budget \$ | Ytd Actual \$ | 17/18 Budget \$ | Ytd Actual \$ |
| Land & Buildings | | | | | | |
| Sale of Land Tfr to community recreation & | | | | | | |
| Facilities Reserve | 175,000 | 0 | 350,000 | 0 | 175,000 | C |
| Plant & Equipment | | | | | | |
| Admin Photocopier (written off) | | 3,085 | | 0 | | (3,085) |
| Mitsubishi Challenger 2015 | 27,145 | 0 | 22,727 | 0 | (4,418) | C |
| Killara Toyota Hiace Commuter | 27,061 | 0 | 23,000 | 0 | (4,061) | C |
| Killara Bus | 24,181 | | 68,181 | | 44,000 | |
| Toyota Coaster Bus Community | 51,721 | 0 | 45,000 | 0 | (6,721) | C |
| lsuzu Mu-X Silver Stsdn Diesel | 35,332 | 35,384 | 30,000 | 31,436 | (5,332) | (3,948) |
| Toyota Hilux T Top 2015 white | 23,491 | 0 | 19,000 | 0 | (4,491) | C |
| Mitsubishi Outlander Phev 2015 Silver | 33,933 | 34,158 | 25,000 | 17,273 | (8,933) | (16,885) |
| Mitsubishi Fuso | 43,000 | 0 | 45,000 | 0 | 2,000 | C |
| Hino 500 Series 4T | 61,410 | 0 | 45,000 | 0 | (16,410) | C |
| Procut Mower | 0 | 4,036 | 0 | 1,364 | 0 | (2,673) |
| Ferris Mower | 10,775 | 10,835 | 5,500 | 6,500 | (5,275) | (4,335) |
| Hino 300 Series 3.5T | 42,729 | 0 | 43,000 | 0 | 271 | C |
| Ferris Mower | 10,775 | 10,835 | 5,500 | 6,500 | (5,275) | (4,335) |
| Bobcat Trailer 4T | 0 | 1,400 | 0 | 783 | 0 | (617) |
| Volvo Grader PN0806 | 121,670 | 121,670 | 42,595 | 42,595 | (79,075) | (79,075) |
| Ford Ranger Ute XI 4X4 2015 | 29,294 | 0 | 23,636 | 0 | (5,658) | 0 |
| | 717,517 | 221,404 | 793,139 | 106,451 | 75,622 | (114,953) |
| | | | | | 17/18 | Ytd |
| | | | | | Budget | Actual |
| Summary | | | | | \$ | \$ |
| Profit on Asset Disposals | | | | | 221,271 | |
| Loss on Asset Disposals | | | | | (145,649) | (114,953) |
| | | | | | 75,622 | (114,953) |







NOTES TO AND FORMING PART OF THE STATEMENT OF FINANCIAL ACTIVITY

FOR THE PERIOD ENDING 31 JANUARY 2017

5 INFORMATION ON BORROWINGS

(a) Debenture Repayments

| Particulars | | Principal New 1-Jul-17 Loans | | | Princ Repay | | Principal Outstanding | | Interest Repayments | |
|-------------------------------------|-------|---------------------------------|-----------------------|---------------------|-----------------------|---------------------|--------------------------|---------------------|------------------------|---------------------|
| | | | 17/18 Budget \$ | Ytd Actual \$ | 17/18 Budget \$ | Ytd Actual \$ | 17/18 Budget \$ | Ytd Actual \$ | 17/18 Budget \$ | Ytd Actual \$ |
| Recreation & Culture | | | | | | | | | | |
| Loan 208 - Northam Country Club ** | 7.36% | 15,059 | 0 | 0 | 5,695 | 2,795 | 9,364 | 12,264 | 1,092 | 358 |
| Loan 219A - Northam Bowling Club ** | 3.18% | 200,386 | 0 | 0 | 18,378 | 9,117 | 182,007 | 191,269 | 7,503 | 3,436 |
| Loan 223 - Recreation Facilities | 6.06% | 367,975 | 0 | 0 | 115,413 | 115,412 | 252,562 | 252,563 | 22,920 | 12,543 |
| Loan 224 - Recreation Facilities | 6.48% | 901,436 | 0 | 0 | 41,165 | 20,254 | 860,271 | 881,182 | 63,740 | 22,358 |
| Loan New - Swimming Pool | | 0 | 1,000,000 | 0 | 0 | 0 | 1,000,000 | 0 | 0 | C |
| Loan New - Youth Space | | 0 | 500,000 | 0 | 0 | 0 | 500,000 | 0 | 0 | C |
| Transport | | | | | | | | | | |
| Loan 221 - Airstrip Upgrade | 6.22% | 13,280 | 0 | 0 | 13,280 | 6,538 | 0 | 6,742 | 743 | 417 |
| Economic Services | | | | | | | | | | |
| Loan 225 - Victoria Oval Purchase | 6.48% | 737,539 | 0 | 0 | 33,680 | 16,572 | 703,858 | 720,967 | 52,151 | 18,293 |
| | E | 2,235,675 | 1,500,000 | 0 | 227,611 | 170,688 | 3,508,063 | 2,064,987 | 148,149 | 57,405 |

Note: ** indicates self - supporting loans

All other debenture repayments are to be financed by general purpose revenue.

Loan 221 - No longer a self supporting loan to Northam Aero Club now financed by general purpose revenue.



200



SHIRE OF NORTHAM

NOTES TO AND FORMING PART OF THE STATEMENT OF FINANCIAL ACTIVITY

FOR THE PERIOD ENDING 31 JANUARY 2017

| | 17/18 Budget | | | | | Ytd Actual | | | | |
|---------------------------------------------|--------------|----------|-------------------|---------------------|-----------|-------------|----------|-------------------|---------------------------------------|---------|
| | Opening Bal | Interest | Tfr To Reserve | Tfr From Reserve | Total | Opening Bal | Interest | Tfr To Reserve | Tfr From Reserve | Total |
| . RESERVES - CASH BACKED | | | | | | | | | | |
| Aged Accomodation Reserve | 224,877 | 4,958 | 5.000 | (19,000) | 215,835 | 216,265 | 2,399 | | - | 218,6 |
| Employee Liability Reserve | 453.025 | 9,988 | | (47,246) | 415.767 | 469,890 | 4.832 | | 47.246 | 521,9 |
| Housing Reserve | 252,463 | 5,566 | - | | 258,029 | 248.079 | 2,691 | | | 250,7 |
| Reticulation Scheme Reserve | 57.515 | 1.268 | 10,000 | | 68,783 | 89.816 | 613 | | | 90.4 |
| Office Equipment Reserve | 96.818 | 2,135 | - | (42,276) | 56.677 | 125,130 | 1,676 | | | 126,8 |
| Plant & Equipment Reserve | 282,150 | 6,221 | 365.000 | (544,565) | 108,806 | 524,607 | 3.025 | | 179.565 | 707.1 |
| Road & Bridgeworks Reserve | 63,549 | 1.401 | 10.000 | | 74,950 | 99.675 | 702 | | | 100.3 |
| Refuse Site Reserve | 352.842 | 7,779 | 114,662 | | 475,283 | 363.859 | 3,756 | | | 367,6 |
| Regional Development Reserve | 85,149 | 1,877 | | (80,000) | 7.026 | 892,704 | 949 | | | 893.6 |
| Speedway Reserve | 140,349 | 3,094 | | - | 143,443 | 137,911 | 1,496 | | 1 1 1 1 1 1 1 1 1 1 1 1 1 1 1 1 1 1 1 | 139,4 |
| Community Bus Replacement Reserve | 52,381 | 1,155 | 10,000 | (62,000) | 1,536 | 31,817 | 557 | | 62,000 | 94,3 |
| Septage Pond Reserve | 310,701 | 6,850 | | (126,500) | 191,051 | 357,491 | 3,313 | | 126,500 | 487,3 |
| Killara Reserve | 235,896 | 5,201 | 133,929 | (124,166) | 250,860 | 149,297 | 2,512 | | 50,539 | 202,3 |
| Stormwater Drainage Projects Reserve | 28,536 | 629 | 100,000 | | 129,165 | 28,040 | 304 | | | 28,3 |
| Recreation and Community Facilities Reserve | 1,679,933 | 34,834 | 382,210 | (1,555,817) | 441,160 | 772,149 | 16,806 | | 260,000 | 1,048,9 |
| Administration Office Reserve | 673,723 | 14.854 | - | (337,500) | 351,077 | 662,257 | 6,540 | | | 668,7 |
| Council Buildings & Amenities Reserve | 8,149 | 180 | 341,785 | (77,015) | 273,099 | 33,038 | 93 | | | 33,1 |
| River Town Pool Dredging Reserve | 294,999 | 6,505 | | | 301,504 | 289,875 | 3,145 | | | 293,0 |
| Parking Facilities Construction Reserve | 192,597 | 4,247 | 53,625 | (40,000) | 210,469 | 120,488 | 2,050 | | | 122,5 |
| Art Collection Reserve | 22,065 | 486 | - | - | 22,551 | 21,682 | 235 | | | 21,1 |
| Election Reserve | 15,001 | 331 | | (15,000) | 332 | | 159 | | 15,000 | 15,1 |
| Revaluation Reserve | 20,002 | 441 | 20,000 | | 40,443 | | 212 | | | 2 |
| Total Cash Backed Reserves | 5,442,720 | 120,000 | 1.546.211 | (3,071,085) | 4,037,846 | 5.634.070 | 58,068 | | 740.850 | 6,432,9 |

All of the above reserve accounts are to be supported by money held in financial institutions.

Shi



SHIRE OF NORTHAM

NOTES TO AND FORMING PART OF THE STATEMENT OF FINANCIAL ACTIVITY

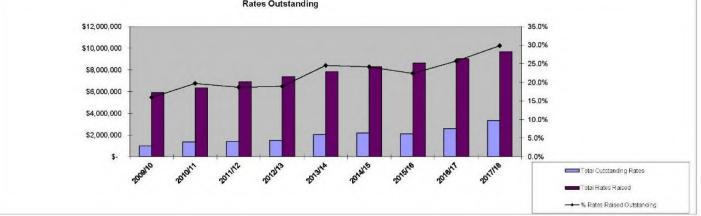
FOR THE PERIOD ENDING 31 JANUARY 2017

| FOR THE PERIOD ENDIN | FOR THE PERIOD ENDING 31 JANUARY 2017 | | | | | | |
|----------------------------------------------------------------|---------------------------------------|------------------------|--------------------------------------------|--|--|--|--|
| | 17/18 Budget | Ytd Actual | Actual 2016/2017 Financial Report | | | | |
| | \$ | \$ | \$ | | | | |
| 7. NET CURRENT ASSETS | | | | | | | |
| Composition of Estimated Net Current Asset Po | sition | | | | | | |
| CURRENT ASSETS | | | | | | | |
| Cash - Unrestricted | 200,000 0 | 3,680,721 | 4,102,486 | | | | |
| Cash - Restricted Unspent Grants Cash - Restricted Reserves | 4,037,846 | 1,074,669 4,790,008 | 2,125,271 5,472,790 | | | | |
| Self Supporting Loan | 4,007,040 | 3,187 | 15,099 | | | | |
| Sundry Debtors | 2,170,316 | 2,785,200 | 478,800 | | | | |
| Rates - Current | 0 | 3,457,379 | 1,890,598 | | | | |
| Pensioners Rates Rebate | 0 | 31,575 | 0 | | | | |
| Provision for Doubtful Debts | 0 | (151,505) | (151,505) | | | | |
| GST Receivable | 0 | 0 | 178,542 | | | | |
| Accrued Income/Prepayments | 0 | 29,834 | 29,834 | | | | |
| Inventories | 10,000 | 631 | 631 | | | | |
| | 6,418,162 | 15,701,699 | 14,142,545 | | | | |
| LESS: CURRENT LIABILITIES | | | | | | | |
| Sundry Creditors | (3,320,940) | (352,318) | (1,224,306) | | | | |
| Rates Income in Advance | 0 | 87,178 | (2,944) | | | | |
| GST Payable | 0 | 0 | 0 | | | | |
| Accrued Salaries & Wages | 0 | 0 | (63,173) | | | | |
| Accrued Interest on Debentures | 0 | 240 | (35,666) | | | | |
| Payroll Creditors | 0 | 0 | 0 | | | | |
| Accrued Expenditure | 0 | 0 | (190,449) | | | | |
| Withholding Tax Payable | 0 | 0 | 0 | | | | |
| Payg Payable | 0 | 121,210 | 0 | | | | |
| Loan Liability Provision for Annual Leave | 0 | (53,922) | (224,611) (563,236) | | | | |
| Provision for Long Service Leave | 0 | (563,236) (486,716) | (486,716) | | | | |
| Other Payables | 0 | (400,710) | (400,710) | | | | |
| | (3,320,940) | (1,247,564) | (2,791,101) | | | | |
| NET CURRENT ASSET POSITION | 3,097,222 | 14,454,135 | 11,351,444 | | | | |
| Less: Cash - Reserves - Restricted | (4,037,846) | (4,790,008) | (5,472,790) | | | | |
| Less: Cash - Unspent Grants - Restricted | 0 | 0 | 0 | | | | |
| Less: Land for resale - Cost of acquisition | | | 0 | | | | |
| Less: Loans receivable - clubs/institutions | | | (15,099) | | | | |
| Add: Current Loan Liability | 227,611 | 53,922 | 224,611 | | | | |
| Add: Leave Liability Reserve | 415,767 | 521,968 | 455,441 | | | | |
| Add: Budgeted Leave | 297,246 | 100,000 | 250,000 | | | | |
| ESTIMATED SURPLUS/(DEFICIENCY) C/FWD | 0 | 10,340,017 | 6,793,607 | | | | |



SHIRE OF NORTHAM RATING REPORT FOR THE PERIOD ENDED 31 JANUARY 2018

| | 2009/10 | <u>2010/11</u> | 2011/12 | 2012/13 | 2013/14 | 2014/15 | <u>2015/16</u> | 2016/17 | 2017/18 |
|---------------------|-------------|-----------------------|-------------|-------------|-----------------------|-------------|----------------|------------------|----------------|
| Key Rating Dates | | | | | | | | | |
| RATES ISSUED | 28/07/09 | 04/08/10 | 08/08/2011 | 5/08/2012 | 4/09/2013 | 14/08/14 | 14/08/15 | about the second | 1/08/2017 |
| RATES DUE | 9/09/2009 | 13/09/2010 | 22/09/2011 | 24/09/2012 | 23/10/2013 | 8/10/2014 | 25/09/2015 | 30/09/2016 | 14/09/2017 |
| 2nd INSTALMENT DUE | 9/11/2009 | 12/11/2010 | 22/11/2011 | 16/11/2012 | 23/12/2013 | 8/12/2014 | 25/11/2015 | 30/11/2016 | 14/11/2017 |
| 3rd INSTALMENT DUE | 11/01/2010 | 11/01/2011 | 23/01/2012 | 29/01/2013 | 24/02/2014 | 9/02/2015 | 25/01/2016 | 30/01/2017 | 15/01/2018 |
| 4th INSTALMENT DUE | 11/03/2010 | 14/03/2011 | 22/03/2012 | 29/03/2013 | 24/04/2014 | 9/04/2015 | 28/03/2016 | 30/03/2017 | 15/03/2018 |
| Outstanding1st July | \$405,172 | \$540,290 | \$521,194 | \$562,531 | \$568,647 | \$716,120 | \$873,686 | \$1,116,220 | \$1,492,068.00 |
| Rates Levied | \$5,879,217 | \$6,268,889 | \$6,851,706 | \$7,312,029 | \$7,758,147 | \$8,222,616 | \$8,552,189 | \$8,931,257 | \$9,564,551.00 |
| Interest, Ex gratia | \$52,427 | \$75,632 | \$63,079 | \$68,857 | \$73,630 | \$80,154 | \$83,173 | \$91,384 | \$108,986.81 |
| Rates Paid by month | | a subscription of the | | | and the second second | 10.48 | | | |
| 1 July | 48,247 | 24,586 | 51,948 | 38,805 | 47,443 | 62,554 | 29,105 | 43,333 | 59,120 |
| 2 August | 1,402,457 | 1,272,790 | 1,120,912 | 1,043,163 | 23,961 | 119,840 | 700,198 | 367,776 | 1,887,693 |
| 3 September | 2,241,533 | 2,736,315 | 3,251,815 | 3,604,324 | 1,152,416 | 2,650,420 | 4,519,842 | 4,243,288 | 3,585,868 |
| 4 October | 627,550 | 374,463 | 318,701 | 443,703 | 3,790,646 | 2,550,091 | 630,886 | 1,166,136 | 481,840 |
| 5 November | 494,773 | 600,065 | 689,461 | 680,522 | 444,497 | 506,022 | 842,856 | 908,844 | 1,005,937 |
| 6 December | 179,425 | 158,023 | 172,178 | 160,665 | 685,338 | 654,900 | 214,507 | 336,154 | 186,182 |
| 7 January | 333,075 | 362,368 | 441,740 | 469,219 | 194,157 | 295,629 | 441,681 | 464,526 | 625,220 |
| 8 February | 101,317 | 99,165 | 112,296 | 166,351 | 502,176 | 508,828 | 148,327 | 260,963 | |
| 9 March | 304,264 | 404,575 | 438,277 | 448,126 | 176,270 | 256,379 | 601,416 | 589,684 | |
| 10 April | 60,140 | 202,155 | 105,463 | 261,010 | 517,451 | 484,165 | 166,567 | 182,282 | |
| 11 May | 26,615 | 162,815 | 101,999 | 119,726 | 110,851 | 87,473 | 102,660 | 91,433 | |
| 12 June | 69,843 | 88,639 | 87,525 | 30,530 | 120,455 | 59,527 | 115,947 | 109,069 | |
| Total YTD | 5,327,060 | 5,528,610 | 6,046,755 | 6,440,401 | 6,338,458 | 6,839,456 | 7,379,076 | 7,530,056 | 7,831,859 |
| % Rates Outstanding | 15.9% | 19.7% | 18.7% | 18.9% | 24.5% | 24.2% | 22.4% | 25.7% | 29.9% |
| | 1,009,756 | 1,356,202 | 1,389,224 | 1,503,017 | 2,061,966 | 2,179,433 | 2,129,971 | 2,608,806 | 3,333,747 |



Page | 458



The Chief Executive Officer advised that agenda item 12.4.3 - Outstanding Debt, Railways Football Club has been withdrawn as a payment agreement has been reached.

Cr A J Mencshelyi declared an "Impartiality" interest in item 12.4.3 -Outstanding Debt, Railways Football Club as he knows the Treasurer of the Club and has discussed the debt issue while he has been a customer in his business. The extent of his interest is minimal and is seeking to participate in the matter under section 5.68 of the Act.

Cr C R Antonio declared an "Impartiality" interest in item 12.4.3 - Outstanding Debt, Railways Football Club as the Executives of Railways Football Club are known to him. He is distantly related to the author of the email from Railways Football Club.

| Address: | Henry Street Oval |
|----------------------|--------------------------------------|
| Owner: | Railways Football Club |
| File Reference: | 8.2.3.2 |
| Reporting Officer: | Colin Young |
| | Executive Manager Corporate Services |
| Responsible Officer: | Colin Young |
| | Executive Manager Corporate Services |
| Voting Requirement | Simple Majority |

12.4.3 ITEM WITHDRAWN - Outstanding Debt, Railways Football Club

BRIEF

Railways Football Club use the facilities at Henry Street Oval, including the oval, change room facilities and the Hospitality Room at the Northam Recreation Centre on a seasonal basis. The club currently has an outstanding debt to Council of \$13,481.00. Railways Football Club are disputing the outstanding debt and are requesting a waiver of some of the outstanding debt.



12.4.4 Proposed Dogs Amendment Local Law 2018

| Address: | N/A |
|--------------------------------------------------------------------|-----------------------------------------|
| Owner: | Shire of Northam |
| File Reference: | 2.3.2.6 |
| Reporting Officer: | Cheryl Greenough |
| _ | Coordinator Governance & Administration |
| Responsible Officer: Colin Young Manager Corporate Services | |
| Voting Requirement | Simple Majority |

BRIEF

To seek Council approval, pursuant to section 3.12 of the Local Government Act 1995, to initiate the process of amendment to the Shire of Northam Dogs Local Law 2008.

ATTACHMENTS

Attachment 1: Shire of Northam Amendment Local Law 2018.

BACKGROUND / DETAILS

In accordance with s.3.16 of the Local Government Act 1995 (the Act), the Shire completed a statutory review of the Shire's Dogs Local Law 2008.

During the statutory review process, the Department of Local Government, Sport and Cultural Industries (formerly Department of Local Government and Communities) (the Department) advised their recommendations for amendment of this Local Law.

Council resolved at its Ordinary Council meeting 17 January 2018 to recommence the amendment stage of s3.12 of the Act.

Section 3.12 of the Act prescribes the statutory procedures for making an amendment local law, requiring the Shire President to read aloud:

- The purpose and effect of the proposed amendment local law is to be included in the agenda and the minutes of the meeting at which they are considered.
- For the Shire to commence a Statewide and Local public notice of the proposed amendment local law is to be published, detailing:
 - The purpose and effect of the proposed amendment local law;
 - Where a copy of the proposed amendment local law may be inspected; and
 - A minimum 6 weeks public submission period.

Page | 460



- A copy of the notice and the proposed amendment local law is to be provided to the Minister for Local Government and any other Minister responsible for administering the Act/s under which the Local Law is proposed to be made.
- After the close of the public submission period, a further report will be presented to Council to enable Council's consideration of any public submissions and, where the consequentially proposed local law is not substantially different from that advertised in the public notice, the Council may then resolve by absolute majority to make the amendment local law.
- The amendment local law must then be published in the Government Gazette and a copy of the gazetted amendment local law is to be provided to the relevant Minister/s and the Parliamentary Joint Standing Committee on Delegated Legislation.
- A Local Public Notice must then be given stating the title of the amendment local law, a summary of its purpose and effect and advising where copies may be inspected or obtained.

This report seeks to re-commence the s.3.12 process, as the local law is recommencing and coming to Council in 2018 it will now be known as the Shire of Northam Dogs Amendment Local Law 2018.

| 2008 Local Laws | Stage 1 | s3.16 | Council adopted to review Local Law & advertise for 6 weeks | Stage 2 | s3.12 | Council adopted to make changes to the local law and advertise changes | Stage 3 | Council adopt the new local law, advertise & send for Gazettal |
|----------------------------------------------|------------|-------|----------------------------------------------------------------------------|------------|-------|---------------------------------------------------------------------------------------|------------|-------------------------------------------------------------------------------|
| Dogs Local Law 2008 | | | | | | | | |
| Cemeteries Local law 2008 | | | | | | | | Local Law passed 15/11/17 |
| Activities on Thoroughfares Extractive | | | | | | 18/10/17 | | Local Law passed 21/2/18 |
| Industries | | | | | | March meeting | | |
| Standing Orders | | | | | | | | April meeting |
| Operation of Waste Facilities | | | | | | 20/12/17 | | No change required |
| Parking and Parking Facilities | | | | | | 20/12/17 | | April |
| Health Local Law 2008 | | | | | | | | |
| Keeping Control of cats | | | | | | | | |
| Local Government Property | | | | | | | | |

Below is a table advising where all local laws are at:

Page | 461



CONSIDERATIONS

Strategic Community / Corporate Business Plan

Theme Area 6: Governance & Leadership

- Outcome 6.3: The Shire of Northam council is a sustainable, responsive, innovative and transparent organisation.
 - Implement systems and processes which deliver quality outcomes for our community;
 - Maintain a high standard of corporate governance;
 - Encourage active community participation in our local government; and
 - Undertake our regulatory roles in a safe, open, accountable and respectful manner.

Financial / Resource Implications

Commencing an amendment local law process will incur:

- Advertising costs in the West Australian Approximate cost \$400
- Gazettal of the adopted amendment local law. Approximate cost \$212 per page.
- Advertising in the Avon Advocate relating to the adoption of the amendment local law. Approximate cost \$200

Legislative Compliance

Section 3.12 of the Local Government Act 1995 which outline the procedures for making local laws.

- (1) In making a local law a local government is to follow the procedure described in this section, in the sequence in which it is described.
- (2A) Despite subsection (1), a failure to follow the procedure described in this section does not invalidate a local law if there has been substantial compliance with the procedure.
- (2) At a council meeting the person presiding is to give notice to the meeting of the purpose and effect of the proposed local law in the prescribed manner.
- (3) The local government is to
 - (a) give Statewide public notice stating that
 - (i) the local government proposes to make a local law the purpose and effect of which is summarized in the notice; and
 - (ii) a copy of the proposed local law may be inspected or obtained at any place specified in the notice; and
 - (iii) submissions about the proposed local law may be made to the local government before a day to be specified in the notice, being a day that is not less than 6 weeks after the notice is given; and



- (b) as soon as the notice is given, give a copy of the proposed local law and a copy of the notice to the Minister and, if another Minister administers the Act under which the local law is proposed to be made, to that other Minister; and
- (c) provide a copy of the proposed local law, in accordance with the notice, to any person requesting it.
- (3a) A notice under subsection (3) is also to be published and exhibited as if it were a local public notice.
- (4) After the last day for submissions, the local government is to consider any submissions made and may make the local law* as proposed or make a local law* that is not significantly different from what was proposed.

*Absolute majority required.

- (5) After making the local law, the local government is to publish it in the Gazette and give a copy of it to the Minister and, if another Minister administers the Act under which the local law is proposed to be made, to that other Minister.
- (6) After the local law has been published in the Gazette the local government is to give local public notice
 - (a) stating the title of the local law; and
 - (b) summarizing the purpose and effect of the local law (specifying the day on which it comes into operation); and
 - (c) advising that copies of the local law may be inspected or obtained from the local government's office.
- (7) The Minister may give directions to local governments requiring them to provide to the Parliament copies of local laws they have made and any explanatory or other material relating to them.

Section 9.17, Notice, content of

(3) Unless otherwise prescribed by regulation, the modified penalty that a local law may prescribe for an offence is not to exceed 10% of the maximum fine that could be imposed for that offence by a court

Policy Implications

Nil.

Stakeholder Engagement / Consultation

Statewide and local notification in the newspaper providing 6 weeks for community consultation including notices at the Shire and in the two libraries

Risk Implications

Potential breach of legislation

OFFICER'S COMMENT

Page | 463

Page | 464



The proposed Dogs Amendment Local Law 2017 was drafted to address the matters raised by the Department as well as other minor amendments. As Council requested changes to the main penalties, it is a requirement to recommence the process.

In accordance with the provisions of the Act it is necessary to initiate the amendment process which requires the Shire to give State wide public notice of the proposed amendment local law for public inspection. This also includes displaying copies of the amendments local law at the Shire office and both of the Shire's library services.

A copy of the proposed amendment local law, this report and a copy of the public notice advertisements, will also be sent to the Minister for Local Government Sport and Cultural Industries for review. At the expiry of the comment period (minimum of six weeks) all submissions will be reported back to Council prior to the amendment local law being considered for adoption.

Initially during preliminary discussion about this local law, staff considered that PART 5 – Dogs in Public Places may not be relevant as it is covered by legislation, however on further consideration, staff believe keeping PART 5 would be more advantageous and in line with the Model Local law.

| Change | Clause | Reason |
|--------|--------------------------------------------------------------------------------------------------------------------------------------------------------------------------------------------------------------------------------------------------------------------------------------------------------------------------------------------------------------------------------------------------------------------------------------------------------------------------------------------|---------------------------------------------------------------------------------------|
| Amend | Clause 1.2 Insert definitions nuisance means (a) an activity or condition which is harmful or annoying and which gives rise to legal liability in the tort of public or private nuisance at law; (b) an unreasonable interference with the use and enjoyment of a person of his or her ownership of occupation of land; or (c) interference which causes material damage to land or other property on the land affected by the interference. | To make it clearer what constitutes a nuisance and the definition of a townsite |
| | owner in relation to a dog means – (a) the person by whom the dog is ordinarily kept; or (b) a person who is deemed by subsection (2) to be the owner of the dog; person liable for the control of the dog means each of the following – (a) the registered owner of the dog; (b) the owner of the dog; | |

Latest changes requested by Council are highlighted in green.



| | | · · · · · · · · · · · · · · · · · · · |
|--------|-----------------------------------------------------------------------------------------------------------------------------------------------------------------------------------------------------------------------------------------------------------------------------------------------------------------------------------------------------------------------------------------------------------------------------------------------------------------------------------------------------------------------------------------------------------------------------------------------------------------------------------------------------------------------------------------------------------------------------------------------------------------------------------------------------------------------------------------------|----------------------------------------------|
| | (c) the occupier of any premises where the dog is ordinarily kept or ordinarily permitted to live; or (d) a person who has the dog in his possession or under his control, but does not include – (e) a registered veterinary surgeon, or a person acting on his behalf, in the course of his professional practice; or (f) a police officer or other person acting under statutory duty or in the administration of this Act; premises shall, for the purpose of determining who is the occupier, be taken to refer to any land or building, or part of any land or building, that is or is intended to be occupied as a separate residence from any adjacent tenement; townsite means an area zoned as residential. | |
| Amend | Clause 1.2 Amended In the definition of "Regulations:" Delete Dog Regulations 1976 and Insert Dog Regulations 2013 | To give correct legislation |
| Amend | Clause 2.4 delete old penalty and insert amended penalty of \$4,000 for dangerous dog and \$2,000 otherwise Clause 2.4(a)(b) delete (a) and (b) and insert after the words 'so, is' to read "releasing or attempting to release a dog from a pound, or interfering with any pound or vehicle used for the purpose of catching, holding or conveying dogs" | To allow for higher modified penalties |
| Amend | Clause 3.1 Amended In sub clause (1)(c) after the words "dog is on the premises" and before the words "and is fitted" insert the words "(unless the gate is temporarily opened in a manner that ensures the dog remains confined)" | |
| Amend | Clause 3.1(2) insert 'Penalty: where the dog kept is a dangerous dog \$2000, otherwise \$1000 | |
| Insert | Clause 3.1(3) "Notwithstanding subclause (1) and (2), the confinement of dangerous dogs is dealt with in the Act and Regulations" | |
| Amend | Clause 4.9 Delete the Penalty clause and Insert the words "penalties apply as per the Act and Regulations" | |
| Amend | Clause 4.13(2)(c) Delete the words "if the licensee is not a fit and proper person" and | To provide a clearer understanding of the |



| | Insert the words "if the local government is dissatisfied with the conduct of the establishment" | conduct of a Kennel establishment. |
|-------|-----------------------------------------------------------------------------------------------------------------------------------------------------------------------------------------------------------------------------|--------------------------------------------|
| Amend | Clause 5.1 Delete 'Health (Food Hygiene) Regulations 1993 and insert the words 'with the exceptions as provided under the Food Regulations 2009.' | |
| Amend | Clause 5.2(b) Delete 'Victoria Oval being Reserves 3294 and 3996 and lots 189 and 190 Duke Street Northam' and insert 'Portion of Reserve 3303 contained within Lot 557 Clarke Street, Northam. | To provide correct areas for dog exercise. |
| Amend | Clause 6.1 Delete 'Penalty \$200' and insert 'Penalty: \$500' | To increase the severity. |
| Amend | Schedule 3. offence 2.4(a) and (b) to read "releasing or attempting to release a dog from a pound, or interfering with any pound or vehicle used for the purpose of catching, holding or conveying dogs" | |

| Offence | Nature of offence | Modified Penalty \$ | Dangerous Dog Modified Penalty \$ |
|---------|-----------------------------------------------------------------------------------------------------------------------------------------------------------------------------|------------------------|--------------------------------------|
| 2.4 | releasing or attempting to release a dog from a pound, or interfering with any pound or vehicle used for the purpose of catching, holding or conveying dogs" | 200 | <mark>400</mark> |
| 6.1(2) | Dog excreting in prohibited place | <mark>50</mark> | <mark>50</mark> |



RECOMMENDATION / COUNCIL DECISION

Minute No: C.3310

Moved: Cr Ryan Seconded: Cr Pollard

That Council:

- 1. Pursuant to section 3.12 of the Local Government Act 1995 review the Shire of Northam Dogs Amendment Local Law 2018.
- 2. Authorise the CEO to give Statewide public notice that the Shire intends to modify the Shire of Northam Dogs Amendment Local Law 2018 with the purpose and effect of this local law being as follows:
 - Purpose: The Shire of Northam Dogs Amendment Local Law 2018 makes amendments to the Shire of Northam Dogs Local Law 2008 which provides for the orderly management Kennels and dogs within the Shire of Northam.
 - Effect: Inserts additional definitions and deletes some definitions to enhance the operation of the Local Law and clarifies the drafting and operation of some clauses including increases to penalties for prescribed offences.
- 3. Request the CEO complete the local law process inviting public submissions on the proposal as described in s3.12(3) of the Local Government Act 1995.

CARRIED 9/0

The Shire President read aloud the purpose and effect of the proposed amended local law.



Attachment 1

DOG ACT 1976 LOCAL GOVERNMENT ACT 1995

SHIRE OF NORTHAM

DOGS AMENDMENT LOCAL LAW 2018



DOGS AMENDMENT LOCAL LAW 2018

TABLE OF CONTENTS

Part 1 – Preliminary

- 1.1 Citation
- 1.2 Definitions
- 1.3 Application
- 1.4 Repeal

Part 2 – Impounding of Dogs

- 2.1 Charges and costs
- 2.2 Attendance of pound keeper at pound
- 2.3 Release of impounded dog
- 2.4 No breaking into or destruction of pound

Part 3 – Requirements and Limitations on the Keeping of Dogs

- 3.1 Dogs to be confined
- 3.2 Limitation on the number of dogs

Part 4 – Approved Kennel Establishments

- 4.1 Definitions
- 4.2 Application for licence for approved kennel establishment
- 4.3 Notice of proposed use
- 4.4 Exemption from notice requirements
- 4.5 When application can be determined
- 4.6 Determination of application
- 4.7 Where application cannot be approved
- 4.8 Conditions of approval
- 4.9 Compliance with conditions of approval
- 4.10 Fees
- 4.11 Form of licence
- 4.12 Period of licence
- 4.13 Variation or cancellation of licence
- 4.14 Transfer
- 4.15 Notification
- 4.16 Inspection of kennel

Part 5 – Dogs in Public Places

- 5.1 Places where dogs are prohibited absolutely
- 5.2 Places which are dog exercise areas

Part 6 – Miscellaneous

6.1 Offence to excrete



Part 7 – Enforcement

7.1 Definitions
7.2 Modified penalties
7.3 Issue of infringement notice
7.4 Failure to pay modified penalty
7.5 Payment of modified penalty
7.6 Withdrawal of infringement notice
7.7 Service

Schedule 1 Application for a licence for an approved kennel establishment

Schedule 2 Conditions of a licence for an approved kennel establishment

Schedule 3 Offences in respect of which modified penalty applies





DOG ACT 1976 LOCAL GOVERNMENT ACT 1995

SHIRE OF NORTHAM

DOGS AMENDMENT LOCAL LAWS 2018

Under the powers conferred by the *Dog Act 1976* and under all other powers enabling it, the Council of the Shire of Northam resolved on to make the following local law.

PART 1 - PRELIMINARY

1.1 Citation

This local law may be cited as the Shire of Northam Dogs Amendment Local Law 2018.

1.2 Definitions

In this local law unless the context otherwise requires -Act means the Dog Act 1976;

> authorised person means a person authorised by the local government to perform all or any of the functions conferred on an authorised person under this local law;

CEO means the Chief Executive Officer of the local government;

district means the district of the Shire of Northam;

local government means the Shire of Northam;

nuisance means

- (a) an activity or condition which is harmful or annoying and which gives rise to legal liability in the tort of public or private nuisance at law;
- (b) an unreasonable interference with the use and enjoyment of a person of his or her ownership of occupation of land; or
- (c) interference which causes material damage to land or other property on the land affected by the interference.

owner in relation to a dog means -

- (a) the person by whom the dog is ordinarily kept; or
- (b) a person who is deemed by subsection (2) to be the owner of the dog;

person liable for the control of the dog means each of the following -

- (a) the registered owner of the dog;
- (b) the owner of the dog;
- (c) the occupier of any premises where the dog is ordinarily kept or ordinarily permitted to live; or
- (d) a person who has the dog in his possession or under his control, but does not include –





- (e) a registered veterinary surgeon, or a person acting on his behalf, in the course of his professional practice; or
- (f) a police officer or other person acting under statutory duty or in the administration of this Act;

pound keeper means a person authorised by the local government to perform all or any of the functions conferred on a "pound keeper" under this local law;

premises shall, for the purpose of determining who is the occupier, be taken to refer to any land or building, or part of any land or building, that is or is intended to be occupied as a separate residence from any adjacent tenement;

"Regulations" means the Dog Regulation 2013;

thoroughfare has the meaning given to it in section 1.4 of the Local Government Act 1995;

town planning scheme means a town planning scheme made by the local government under the *Planning and Development Act 2005* which applies throughout the whole or a part of the district;

townsite means an area zoned as residential;

1.3 Application

This local law applies throughout the district.

1.4 Repeal

The following local laws are repealed-

- The Shire of Northam By-laws Relating to Dogs published in the Government Gazette on 2 April 1982 and as amended and published in the Government Gazette on 7 July 1989.
- The Town of Northam By-law No. 50—Dogs published in the Government Gazette on 22 May 1942.
- The Town of Northam By-laws Relating to Dogs published in the Government Gazette on 12 June 1981 and as amended and published in the Government Gazette on 2 April 1982, 4 March 1988, 25 November 1988, 28 July 1989 and 12 December 1995.

PART 2 - IMPOUNDING OF DOGS

2.1 Charges and costs

The following are to be imposed and determined by the local government under sections 6.16 - 6.19 of the Local Government Act 1995 -

- the charges to be levied under section 29(4) of the Act relating to the seizure and impounding of a dog;
- (b) the additional fee payable under section 29(4) of the Act where a dog is released at a time or on a day other than those determined under clause 2.2; and
- (c) the costs of the destruction and the disposal of a dog referred to in section 29(15) of the Act.

2.2 Attendance of pound keeper at pound

The pound keeper is to be in attendance at the pound for the release of dogs at the times and on the days of the week as are determined by the CEO.

2.3 Release of impounded dog

(1) A claim for the release of a dog seized and impounded is to be made to the pound keeper or in the absence of the pound keeper, to the CEO.

(2) The pound keeper is not to release a dog seized and impounded to any person unless that person has produced, to the satisfaction of the pound keeper, satisfactory evidence –





- (a) of her or his ownership of the dog or of her or his authority to take delivery of it; or
- (b) that he or she is the person identified as the owner on a microchip implanted in the dog.

2.4 No breaking into or destruction of pound

A person who -

unless he or she is the pound keeper or a person authorised to do so, is releasing or attempting to release a dog from a pound, or interfering with any pound or vehicle used for the purpose of catching, holding or conveying dogs commits an offence.

Penalty: Where the dog is a dangerous dog, \$4,000; otherwise \$2,000

PART 3 - REQUIREMENTS AND LIMITATIONS ON THE KEEPING OF DOGS

3.1 Dogs to be confined

- (1) An occupier of premises on which a dog is kept must -
 - (a) cause a portion of the premises on which the dog is kept to be fenced in a manner capable of confining the dog;
 - (b) ensure the fence used to confine the dog and every gate or door in the fence is of a type, height and construction which having regard to the breed, age, size and physical condition of the dog is capable of preventing the dog at all times from passing over, under or through it;
 - (c) ensure that every gate or door in the fence is kept closed at all times when the dog is on the premises, unless the gate is temporarily opened in a manner that ensures the dog remains confined, and is fitted with a proper latch or other means of fastening it;
 - (d) maintain the fence and all gates and doors in the fence in good order and condition; and
 - (e) where no part of the premises consists of open space, yard or garden or there is no open space or garden or yard of which the occupier has exclusive use or occupation, ensure that other means exist on the premises (other than the tethering of the dog) for effectively confining the dog within the premises.

(2) Where an occupier fails to comply with subclause (1), he or she commits an offence. Penalty: where the dog kept is a dangerous dog, \$2,000, otherwise \$1,000

(3) Notwithstanding subclause (1) and (2), the confinement of dangerous dogs is dealt with in the Act and Regulations

3.2 Limitation on the number of dogs

- (1) This clause does not apply to premises which have been -
 - (a) licensed under Part 4 as an approved kennel establishment; or
 - (b) granted an exemption under section 26(3) of the Act.
- (2) The limit on the number of dogs which may be kept on any premises is, for the purpose of section 26(4) of the Act—
 - (a) two dogs over the age of 3 months and the young of those dogs under that age if the premises are situated within a townsite; or





(b) two dogs over the age of 3 months and the young of those dogs under that age if the premises is situated outside a townsite, if the subject property is less than 40 hectares, or 4 dogs over the age of 3 months and the young of those dogs under that age if the premises is situated outside a townsite and is greater than 40 hectares in area.

PART 4 - APPROVED KENNEL ESTABLISHMENTS

4.1 Definitions

In this Part and in Schedule 1 -

"licence" means a licence to keep an approved kennel establishment on premises; "licensee" means the holder of a licence;

"premises", in addition to the meaning given to it in section 3 of the Act, means the premises described in the application for a licence; and

"transferee" means a person who applies for the transfer of a licence to her or him under clause 4.14.

4.2 Application for licence for approved kennel establishment

An application for a licence must be made in the form as determined by the local government from time to time, and must be lodged with the local government together with -

- (a) plans and specifications of the kennel establishment, including a site plan;
- (b) copies of the notices to be given under clause 4.3;
- (c) written evidence that either the applicant or another person who will have the charge of the dogs, will reside on the premises or, in the opinion of the local government, sufficiently close to the premises so as to control the dogs and so as to ensure their health and welfare;
- (d) a written acknowledgement that the applicant has read and agrees to comply with any code of practice relating to the keeping of dogs nominated by the local government; and
- (e) the fee for the application for a licence referred to in clause 4.10(1).

4.3 Notice of proposed use

(1) An applicant for a licence must give notice of the proposed use of the premises as an approved kennel establishment after the application for a licence has been lodged –

- (a) once in a newspaper circulating in the district; and
- (b) to the owners and occupiers of any premises adjoining the premises.

(2) The notices in subclause (1) must specify that -

- (a) any written submissions as to the proposed use are to be lodged with the CEO within 14 days of the date the notice is given; and
- (b) the application and plans and specifications may be inspected at the offices of the local government.
- (3) Where -
 - (a) the notices given under subclause (1) do not clearly identify the premises; or
 - (b) a notice given under subclause (1)(a) is of a size or in a location in the newspaper which, in the opinion of the local government, would fail to serve the purpose of notifying persons of the proposed use of the premises,

then the local government may refuse to determine the application for a licence until the notices or notice, as the case may be, is given in accordance with its directions.

4.4 Exemption from notice requirements

Where an application for a licence is made in respect of premises on which an approved kennel establishment is either a –





- (a) permitted use; or
- (b) use which the local government may approve subject to compliance with specified notice requirements,

under a town planning scheme, then the requirements of clauses 4.2(b), 4.3 and 4.5(a) do not apply in respect of the application for a licence.

4.5 When application can be determined

An application for a licence is not to be determined by the local government until -

- (a) the applicant has complied with clause 4.2;
 - (b) the applicant submits proof that the notices referred to in clause 4.3(1) have been given in accordance with that clause; and
 - (c) the local government has considered any written submissions received within the time specified in clause 4.3(2)(a) on the proposed use of the premises.

4.6 Determination of application

In determining an application for a licence, the local government is to have regard to -

- (a) the matters referred to in clause 4.7;
- (b) any written submissions received within the time specified in clause 4.3(2)(a) on the proposed use of the premises;
- (c) any economic or social benefits which may be derived by any person in the district if the application for a licence is approved;
- (d) the effect which the kennel establishment may have on the environment or amenity of the neighbourhood;
- (e) whether the approved kennel establishment will create a nuisance for the owners and occupiers of adjoining premises; and
- (f) whether or not the imposition of and compliance with appropriate conditions of a licence will mitigate any adverse effects of the approved kennel establishment identified in the preceding paragraphs.

4.7 Where application cannot be approved

The local government cannot approve an application for a licence where -

- (a) an approved kennel establishment cannot be permitted by the local government on the premises under a town planning scheme; or
- (b) an applicant for a licence or another person who will have the charge of the dogs will not reside on the premises, or, in the opinion of the local government, sufficiently close to the premises so as to control the dogs and so as to ensure their health and welfare.

4.8 Conditions of approval

(1) The local government may approve an application for a licence subject to the conditions contained in Schedule 1 and to such other conditions as the local government considers appropriate.

(2) In respect of a particular application for a licence, the local government may vary any of the conditions contained in Schedule 1.

4.9 Compliance with conditions of approval

A licensee who does not comply with the conditions of a licence commits an offence.

Penalty: As per the Act and Regulations.

4.10 Fees

Page | 475



(1) On lodging an application for a licence, the applicant is to pay a fee to the local government.

(2) On the issue or renewal of a licence, the licensee is to pay a fee to the local government.

(3) On lodging an application for the transfer of a valid licence, the transferee is to pay a fee to the local government.

(4) The fees referred to in subclauses (1) to (3) are to be imposed and determined by the local government under sections 6.16 – 6.19 of the *Local Government Act 1995*.

4.11 Form of licence

The licence is to be in the form determined by the local government and is to be issued to the licensee.

4.12 Period of licence

(1) The period of effect of a licence is set out in section 27(5) of the Act.

(2) A licence is to be renewed if the fee referred to in clause 4.10(2) is paid to the local government prior to the expiry of the licence.

(3) On the renewal of a licence the conditions of the licence at the time of its renewal continue to have effect.

4.13 Variation or cancellation of licence

(1) The local government may vary the conditions of a licence.

(2) The local government may cancel a licence -

- (a) on the request of the licensee;
- (b) following a breach of the Act, the Regulations or this local law; or
- (c) if the local government is dissatisfied with the conduct of the establishment.
- (3) The date a licence is cancelled is to be, in the case of -
 - (a) paragraph (a) of subclause (2), the date requested by the licensee; or
 - (b) paragraphs (b) and (c) of subclause (2), the date determined under section 27(6) of the Act.
- (4) If a licence is cancelled the fee paid for that licence is not refundable for the term of the licence that has not yet expired.

4.14 Transfer

 An application for the transfer of a valid licence from the licensee to another person must be –

- (a) made in the form determined by the local government;
- (b) made by the transferee;
- (c) made with the written consent of the licensee; and
- (d) lodged with the local government together with -
 - written evidence that a person will reside at or within reasonably close proximity to the premises the subject of the licence; and
 - the fee for the application for the transfer of a licence referred to in clause 4.10(3).
- (2) The local government is not to determine an application for the transfer of a valid licence until the transferee has complied with subclause (1).
- (3) The local government may approve, whether or not subject to such conditions as it considers appropriate, or refuse to approve an application for the transfer of a valid licence.
- (4) Where the local government approves an application for the transfer of a valid licence, then on the date of approval, unless otherwise specified in the notice issued under



clause 4.15(b), the transferee becomes the licensee of the licence for the purposes of this local law.

4.15 Notification

The local government is to give written notice to -

- (a) an applicant for a licence of the local government's decision on her or his application;
- (b) a transferee of the local government's decision on her or his application for the transfer of a valid licence;
- (c) a licensee of any variation made under clause 4.13(1);
- (d) a licensee when her or his licence is due for renewal and the manner in which it may be renewed;
- (e) a licensee when her or his licence is renewed;
- (f) a licensee of the cancellation of a licence under clause 4.13(2)(a); and
- (g) a licensee of the cancellation of a licence under paragraphs (b) or (c) of clause 4.13(2), which notice is to be given in accordance with section 27(6) of the Act.

4.16 Inspection of kennel

With the consent of the occupier, an authorised person may inspect an approved kennel establishment at any time.

PART 5 - DOGS IN PUBLIC PLACES

5.1 Places where dogs are prohibited absolutely

- (1) Subject to section 8 of the Act and section 66J of the *Equal Opportunity Act 1984*, dogs are prohibited absolutely from entering or being in any of the following places
 - (a) a public building, unless permitted by a sign;
 - (b) a theatre or picture gardens;
 - (c) all premises or vehicles classified as food premises or food vehicles with the exceptions as provided under the *Food Regulations 2009*.
 - (d) a public swimming pool;
 - (e) a house of worship; and
 - (f) Northam Airfield.
- (2) If a dog enters or is in a place specified in subclause (1), every person liable for the control of the dog at that time commits an offence.

Penalty: Where the dog is a dangerous dog, \$2,000; otherwise \$1,000.

5.2 Places which are dog exercise areas

- (1) Subject to clause 5.1 and subclause (2) of this clause, for the purposes of sections 31 and 32 of the Act, the following are dog exercise areas –
 - (a) Reserve 33673 lot 401 Wundowie Townsite;
 - (b) Jubilee Oval being Reserve 217;
 - (c) Bert Hawke Sporting Complex being Suburban Locations P29, P30, P31, P32, P33, P34, Lot 2 of P37, Lot 100 of P38, Lot 100 of P39, Lot 100 of P40, Lot 100 of P41, Lot 100 of P42, Lot 100 of P43, Lot 100 of P44, and Lot 1 of P44;





- (d) Henry Street Oval being Location N74; and
- (e) Bakers Hill Oval being portion Reserve 4200 being the area occupied by the sports oval.
- (f) Portion of Reserve 3303 contained within Lot 557 Clarke Street, Northam.

(2) Subclause (1) does not apply to -

- (a) land which has been set apart as a children's playground;
- (b) an area being used for sporting or other activities, as permitted by the local government, during the times of such use; or
- (c) a car park.

PART 6 - MISCELLANEOUS

6.1 Offence to excrete

- (1) A dog must not excrete on -
 - (a) any thoroughfare or other public place; or
 - (b) any land which is not a public place without the consent of the occupier.
- (2) Subject to subclause (3), if a dog excretes contrary to subclause (1), every person liable for the control of the dog at that time commits an offence.

Penalty: \$500.

(3) The person liable for the control of the dog does not commit an offence against subclause (2) if any excreta is removed immediately by that person.

PART 7 - ENFORCEMENT

7.1 Definitions

In this Part -

"infringement notice" means the notice referred to in clause 7.3; and "notice of withdrawal" means the notice referred to in clause 7.6(1).

7.2 Modified penalties

- The offences contained in Schedule 2 are offences in relation to which a modified penalty may be imposed.
- (2) The amount appearing in the third column of Schedule 2 directly opposite an offence is the modified penalty payable in respect of that offence if -
 - (a) the dog is not a dangerous dog; or
 - (b) the dog is a dangerous dog, but an amount does not appear in the fourth column directly opposite that offence.
- (3) The amount appearing in the fourth column of Schedule 2 directly opposite an offence is the modified penalty payable in respect of that offence if the dog is a dangerous dog.

7.3 Issue of infringement notice

Where an authorised person has reason to believe that a person has committed an offence in respect of which a modified penalty may be imposed, he or she may issue to that person a notice in the form of Form 7 of the First Schedule of the Regulations.



7.4 Failure to pay modified penalty

Where a person who has received an infringement notice fails to pay the modified penalty within the time specified in the notice, or within such further time as may in any particular case be allowed by the CEO, he or she is deemed to have declined to have the offence dealt with by way of a modified penalty.

7.5 Payment of modified penalty

A person who has received an infringement notice may, within the time specified in that notice or within such further time as may in any particular case be allowed by the CEO, send or deliver to the local government the amount of the penalty, with or without a reply as to the circumstances giving rise to the offence, and the local government may appropriate that amount in satisfaction of the penalty and issue an acknowledgment.

7.6 Withdrawal of infringement notice

- (1) Whether or not the modified penalty has been paid, the CEO may withdraw an infringement notice by sending a notice in the form of Form 8 of the First Schedule of the Regulations.
- (2) A person authorised to issue an infringement notice under clause 7.3 cannot sign or send a notice of withdrawal.

7.7 Service

An infringement notice or a notice of withdrawal may be served on a person personally, or by leaving it at or posting it to her or his address as ascertained from her or him, or as recorded by the local government under the Act, or as ascertained from inquiries made by the local government.



Schedule 1 (clause 4.2) SHIRE OF NORTHAM Dogs Amendment Local Law 2018

APPLICATION FOR A LICENCE FOR AN APPROVED KENNEL ESTABLISHMENT

| I/we (full name) | |
|----------------------------------------------------------------------------------------------------------------------------------------------------------------------------------------------------------------------------------------------------------------------------------------------------------------------------------------------------------------------------------------------------------------------------------------------------------------------------------------------------------------------------------------------------------------------------------------------------------------------------------------------------------------------------------------------------------------------------------------------------------------------------------------------------------------------------------------------------------------------------------------------------------------------------------------------------------------------------------------------------------------------------------------------------------------------------------------------------------------------------------------------------------------------------------------------------------------------------------------------------------------------------------------------------------------------------------------------------------------------------------------------------------------------------------------------------------------------------------------------------------------------------------------------------------------------------------------------------------------------------------------------------------------------------------------------------------------------------------------------------------------------------------------------------------------------------------------------------------------------------------------------------------------------------------------------------------------------------------------------------------------------------------------------------------------------------------------------------------------------------------|-------------------------------------------|
| of (postal address) | |
| (telephone number) | |
| (facsimile number) | |
| (E-mail address) | |
| Apply for a licence for an approved kennel establishment | at (address of premises) |
| | |
| For (number and breed of dogs) | |
| * (insert name of person) | will be residing at the premises |
| on and from (insert date) | |
| * (insert name of person) | will be residing (sufficiently |
| close to the premises so as to control the dogs and | so as to ensure their health and welfare) |
| at | (insert address of |
| residence) on and from | (insert date). |
| Attached are— (a) a site plan of the premises showing the location of the ke | much and useds and all other |
| buildings and structures and fences; | ernels and yards and an other |
| (b) plans and specifications of the kennel establishment; | |
| (c) copy of notice of proposed use to appear in newspaper; (d) copy of notice of proposed use to be given to adjoining proposed use to be given to adjoin proposed use to ad | remises |
| (e) written evidence that a person will reside— | |
| (i) at the premises; or | |
| (ii) sufficiently close to the premises so as to control the dog health and welfare; and | s and so as to ensure their |
| (f) if the person in item (e) is not the applicant, written evider | nce that the person is a person in |
| charge of the dogs. | |
| I confirm that I have read and agree to comply with the Code | |
| kennel establishment. | , in the keeping of dogo at the proposed |
| (Signature of applicant/s) | |
| (Date) | |
| Note: a licence if issued will have effect for a period of 12 m | onths—section 27.5 of the Dog Act. |
| | |

OFFICE USE ONLY

Application fee paid on [insert date].



Schedule 2

(clause 4.8(1))

Shire of Northam Dogs Local Law 2018

Conditions of a licence for an approved kennel establishment

An application for a licence for an approved kennel establishment may be approved subject to the following conditions -

- (a) each kennel, unless it is fully enclosed, must have a yard attached to it;
- (b) each kennel and each yard must be at a distance of not less than -
 - (i) 25m from the front boundary of the premises and 5m from any other boundary of the premises;
 - (ii) 10m from any dwelling; and
 - (iii) 25m from any church, school room, hall, factory, dairy or premises where food is manufactured, prepared, packed or stored for human consumption;
- (c) each yard for a kennel must be kept securely fenced with a fence constructed of link mesh or netting or other materials approved by the local government;
- (d) the minimum floor area for each kennel must be calculated at 2.5 times the length of the breed of dog (when it is fully grown), squared, times the number of dogs to be housed in the kennel and the length of the dog is to be determined by measuring from the base of the tail to the front of its shoulder;
- the floor area of the yard attached to any kennel or group of kennels must be at least twice the floor area of the kennel or group of kennels to which it is attached;
- (f) the upper surface of the kennel floor must be -
 - (i) at least 100mm above the surface of the surrounding ground;
 - (ii) smooth so as to facilitate cleaning;
 - (iii) rigid;
 - (iv) durable;
 - (v) slip resistant;
 - (vi) resistant to corrosion;
 - (vii) non-toxic;
 - (viii) impervious;
 - (ix) free from cracks, crevices and other defects; and
 - (x) finished to a surface having a fall of not less than 1 in 100 to a spoon drain which in turn must lead to a suitably sized diameter sewerage pipe which must be properly laid, ventilated and trapped in accordance with the health requirements of the local government;
- (g) all kennel floor washings must pass through the drain in item (f)(x) and must be piped to approved apparatus for the treatment of sewage in accordance with the health requirements of the local government;
- (h) the kennel floor must have a durable upstand rising 75mm above the floor level from the junction of the floor and external and internal walls, or internal walls must be so constructed as to have a minimum clearance of 50mm from the underside of the bottom plate to the floor;
- where a yard is to be floored, the floor must be constructed in the same manner as the floor of any kennel;
- (j) from the floor, the lowest internal height of a kennel must be, whichever is the lesser of -
 - (i) 2m; or
 - 4 times the height of the breed of dog in the kennel, when it is fully grown, measured from the floor to the uppermost tip of its shoulders while in a stationary upright position;

Page | 481



- (k) the walls of each kennel must be constructed of concrete, brick, stone or framing sheeted internally and externally with good quality new zincalume or new prefinished colour coated steel sheeting or new fibrous cement sheeting or other durable material approved by the local government;
- (I) all external surfaces of each kennel must be kept in good condition;
- (m) the roof of each kennel must be constructed of impervious material;
- (n) all kennels and yards and drinking vessels must be maintained in a clean condition and must be cleaned and disinfected when so ordered by an authorised person;
- (o) all refuse, faeces and food waste must be disposed of daily into the approved apparatus for the treatment of sewage;
- (p) noise, odours, fleas, flies and other vectors of disease must be effectively controlled;
- suitable water must be available at the kennel via a properly supported standpipe and tap; and
- (r) the licensee or the person nominated in the application for a licence, must, in accordance with the application for the licence, continue to reside -
 - (i) at the premises; or
 - (ii) in the opinion of the local government, sufficiently close to the premises so as to control the dogs, and to ensure their health and welfare.



Schedule 3 (clause 7.2)

(clause 7.2) Shire of Northam Dogs Local law 2018 Offences in respect of which modified penalty applies

| Offence | Nature of offence | Modified penalty \$ | Dangerous Dog Modified Penalty \$ |
|---------------------|----------------------------------------------------------------------------------------------------------------------------------------------------------------------|---------------------------|-----------------------------------------------|
| 2.4 | Releasing or attempting to release a dog from a pound, or interfering with any pound or vehicle used for the purpose of catching, holding or conveying dogs | <mark>200</mark> | <mark>400</mark> |
| 3.1(2) | Failing to comply with subclause 1 | <mark>100</mark> | <mark>200</mark> |
| 4.9 | Failing to comply with the conditions of a licence | 100 | 200 |
| 5.1 | Places where dogs are prohibited absolutely | 100 | 200 |
| <mark>6.1(2)</mark> | Dog excreting in prohibited place | <mark>50</mark> | <mark>50</mark> |

Dated this day of 2018

The Common Seal of the Shire of Northam was affixed by authority of a resolution of the Council in the presence of:

Cr CHRISTOPHER RICHARD ANTONIO, President

JASON BRIAN WHITEAKER, Chief Executive Officer



12.4.5 Extractive Industries Amendment Local Law 2018

| Address: | N/A |
|----------------------|---------------------------------------|
| Owner: | Shire of Northam |
| File Reference: | 2.3.2.15 |
| Reporting Officer: | Cheryl Greenough |
| _ | Coordinator Governance/Administration |
| Responsible Officer: | Chadd Hunt |
| Voting Requirement | Simple Majority |

BRIEF

This report is for Council to consider the changes made to the Amended Local Law after recommencement of the amendment process to the Shire of Northam Extractive Industries Amendment Local Law 2018.

ATTACHMENTS

Attachment 1: Updated 2018 Amendment Local Law.

BACKGROUND / DETAILS

In accordance with s.3.16 of the Local Government Act 1995 (the Act), the Shire commenced a statutory review of the Shire's Extractive Industries Local Law 2008.

During the statutory review process, the Department of Local Government, Sport and Cultural Industries (formerly the Department of Local Government and Communities) (the Department) advised their recommendations for amendment of this Local Law.

Council, at its meeting held 17 January 2018, resolved to recommence the review of the Shire's Extractive Industries Local Law 2008 and make further amendments to the main penalties in the 2008 local law.

In accordance with Section 3.12 of the Act which prescribes the statutory procedures for making a local law we have recommenced the process:

- The Shire President to read aloud the purpose and effect of the proposed amended local law is to be included in the agenda and the minutes of the meeting at which they are considered.
- A Statewide and Local public notice of the proposed amended local law is to be published, detailing:
 - The purpose and effect of the proposed amended local law;





- Where a copy of the proposed amended local law may be inspected; and
- A minimum 6 weeks public submission period.
- A copy of the notice and the proposed amended local law is to be provided to the Minister for Local Government and any other Minister responsible for administering the Act/s under which the Local Law is proposed to be made.
- After the close of the public submission period, a further report will be presented to Council to enable Council's consideration of any public submissions and, where the consequentially proposed local law is not substantially different from that advertised in the public notice, the Council may then resolve by absolute majority to make the amended local law.
- The amended local law must then be published in the Government Gazette and a copy of the gazetted amendments is to be provided to the relevant Minister/s and the Parliamentary Joint Standing Committee on Delegated Legislation.
- A Local Public Notice must then be given stating the title of the amended local law, a summary of its purpose and effect and advising where copies may be inspected or obtained.

This report seeks to re-commence the s.3.12 process (highlighted above).

The following table outlines what stage of the process each local law is currently at:

| 2008 Local Laws | Stage 1 | s3.16 | Council adopted to review Local Law & advertise for 6 weeks | Stage 2 | s3.12 | Council adopted to make changes to the local law and advertise changes | Stage 3 | Council adopt the new local law, advertise & send for Gazettal |
|-----------------------------------|------------|-------|-------------------------------------------------------------------------|------------|-------|---------------------------------------------------------------------------------------|------------|----------------------------------------------------------------------------|
| Dogs Local Law 2008 | | | | | | March meeting | | |
| Cemeteries Local law 2008 | | | | | | | | Local Law passed 15/11/17 |
| Activities on Thoroughfares | | | | | | 18/10/17 | | Local Law passed 21/2/18 |
| Extractive Industries | | | | | | March meeting | | |
| Standing Orders | | | | | | 20/12/17 | | April |
| Operation of Waste Facilities | | | | | | 20/12/17 | | No change required |
| Parking and Parking Facilities | | | | | | 20/12/17 | | April |
| Health Local Law 2008 | | | | | | | | |
| Keeping Control of cats | | | | | | | | |
| Local Government Property | | | | | | | | |





CONSIDERATIONS

Strategic Community / Corporate Business Plan

Theme Area 6: Governance & Leadership

- Outcome 6.3: The Shire of Northam council is a sustainable, responsive, innovative and transparent organisation.
 - Implement systems and processes which deliver quality outcomes for our community;
 - Maintain a high standard of corporate governance;
 - Encourage active community participation in our local government; and
 - Undertake our regulatory roles in a safe, open, accountable and respectful manner.

Financial / Resource Implications

Commencing an amendment to a local law process will incur:

- Advertising costs in the West Australian Approximate cost of \$400.00
- Gazettal of the adopted amended local law. Approximate cost of \$212.00 per page.
- Advertising in the Avon Advocate relating to the adoption of the amended local law. Approximate cost of \$200.00

Legislative Compliance

Section 3.12 of the Local Government Act 1995 which outline the procedures for making local laws.

- (2) In making a local law a local government is to follow the procedure described in this section, in the sequence in which it is described.
- (2A) Despite subsection (1), a failure to follow the procedure described in this section does not invalidate a local law if there has been substantial compliance with the procedure.
- (2) At a council meeting the person presiding is to give notice to the meeting of the purpose and effect of the proposed local law in the prescribed manner.
- (3) The local government is to —

(a) give Statewide public notice stating that —

- (i) the local government proposes to make a local law the purpose and effect of which is summarized in the notice; and
- (ii) a copy of the proposed local law may be inspected or obtained at any place specified in the notice; and
- (iii) submissions about the proposed local law may be made to the local government before a day to be



specified in the notice, being a day that is not less than 6 weeks after the notice is given; and

- (b) as soon as the notice is given, give a copy of the proposed local law and a copy of the notice to the Minister and, if another Minister administers the Act under which the local law is proposed to be made, to that other Minister; and
- (c) provide a copy of the proposed local law, in accordance with the notice, to any person requesting it.
- (3a) A notice under subsection (3) is also to be published and exhibited as if it were a local public notice.
- (4) After the last day for submissions, the local government is to consider any submissions made and may make the local law* as proposed or make a local law* that is not significantly different from what was proposed.

*Absolute majority required.

- (5) After making the local law, the local government is to publish it in the Gazette and give a copy of it to the Minister and, if another Minister administers the Act under which the local law is proposed to be made, to that other Minister.
- (6) After the local law has been published in the Gazette the local government is to give local public notice
 - (a) stating the title of the local law; and
 - (b) summarizing the purpose and effect of the local law (specifying the day on which it comes into operation); and
 - (c) advising that copies of the local law may be inspected or obtained from the local government's office.
- (7) The Minister may give directions to local governments requiring them to provide to the Parliament copies of local laws they have made and any explanatory or other material relating to them.

Section 9.17, Notice, content of

(3) Unless otherwise prescribed by regulation, the modified penalty that a local law may prescribe for an offence is not to exceed 10% of the maximum fine that could be imposed for that offence by a court

Policy Implications

Nil.

Stakeholder Engagement / Consultation

Statewide and local notification was undertaken in the newspaper providing six (6) weeks for community consultation including notices at the Shire and in the two libraries.

Risk Implications





Failure to comply with the process would cause a potential breach of legislation.

OFFICER'S COMMENT

The proposed Extractive Industries Amendment Local Law 2018 has been drafted to address the minor grammatical and formatting errors raised by the Department.

As the amendment local law 2018 was presented to Council in January 2018 and Council resolved to re-commence the procedure and alter some of the penalties, the local law must now be known as the Extractive Industries Amendment Local Law 2018.

After consideration of this local law, State wide public notice is to be given that the Shire intends to amend the Local Law, the purpose and effect of the proposed Amended Local Law and have it available for public inspection. This includes displaying copies of the Amended Local Law at the Shire office and both of the Shire's library services.

Below is a table of the amendments to the local law for easier perusal and understanding. The hi-lighted green denotes the 2nd group of changes requested at the meeting held on 17th January 2018.

| Modified/Removed/ Inserted/Replaced | Clause | Reason |
|----------------------------------------|-----------------------------------------------------------------------------------------------------------------------------------------------------------------------------------------------------------------------------------------------------------------------|------------------------------------------------------------------------|
| Modify | 1.1 Citation – to be updated | To give correct Local Law name and date |
| | 1.2 Do not replace local government with Shire of Northam | DLGC advised that the reference is made later in the definitions |
| Delete | 2.2 Delete entire clause relating to advertising | The advertising process is covered in the planning approval |
| | 2.3 delete (f)- (f) evidence that the requirements of subclauses 2.2(1) and (2) have been carried out; | As clause 2.2 has been deleted, this is no longer relevant |
| Insert | 3.3 Transport of materials (1) The local government may, from time to time, prescribe by giving written notice to the licensee- (a) that if the proposed routes are not suitable for the proposed haulage, the local government | |





| | may determine alternative routes to be taken by the licensee for the transport of materials from the site through the roads in the district: (b) the tonnage limits to be transported along a particular route: and (c) the times during which materials from the site may be transported through the roads in the district. (2) The licensee must pay to the local government, as and when required by the local government, the costs or estimated costs, as determined by the local government, of repairs and maintenance to any road that are required as a result of the transport of the materials from the site. (3) If a road on a route prescribed under the subclause (1) is inadequate for the transport of materials from the site, the local government may require the licensee to pay all or part of the costs or estimated costs, as determined by the local government for the standard required by the local government for these purposes. (4) Each licence is to be taken to be subject to a condition requiring the licensee to comply with this clause. | |
|--------|-----------------------------------------------------------------------------------------------------------------------------------------------------------------------------------------------------------------------------------------------------------------------------------------------------------------------------------------------------------------------------------------------------------------------------------------------------------------------------------------------------------------------------------------------------------------------------------------------------------------------------------------------------------------------------------------------------------------------------------------------------------------------------------------------------------------------------------------------------------------------------------------------------------------------------------------------------------------------------------------------------------------------------------------------------------------------------------------------------------------------------------------------------------------------------------|--|
| Insert | 6.1 Delete 'penalty \$2,000 and insert 'penalty \$2,500' | |
| Insert | 6.4(2) Delete 'penalty \$2,000' and insert 'Penalty \$5,000' | |



| | SCHEDULE 1 MODIFIED PENALTIES | | |
|---------------------|-----------------------------------------------------------------|-------------------|------------------|
| CLAUSE | DESCRIPTION | MOE PEN/ \$ | DIFIED ALTY |
| New Penalty 2.1 | Excavate without a valid and current licence | | <mark>500</mark> |
| Modified in red | | | |
| <mark>6.1</mark> | Excavating near a boundary | 200 | 250 |
| 6.2(a) | Gateways not kept locked where required | 350 | 500 |
| 6.2(b) | Warning signs not erected or maintained as required | 350 | 500 |
| 6.2(C) | Excavation not drained as required | 350 | 500 |
| 6.3(a) | Remove trees or shrubs near boundary without approval | 300 | 500 |
| <mark>6.3(b)</mark> | Store without required approval explosives or explosive devices | 350 | 500 |
| 6.3(c) | Fill or excavate in breach of licence | 350 | 500 |
| <mark>6.4(2)</mark> | Blasting on Saturday, Sunday or Public Holiday | 200 | 500 |

To comply with the provisions of section 3.12 of the Act, when proposing to make a local law, the presiding person is to read aloud the Purpose and Effect of the Extractive Industries Amendment Local Law 2018.



RECOMMENDATION / COUNCIL DECISION

Minute No: C.3311

Moved: Cr Ryan Seconded: Cr Proud

That Council:

- 1. Pursuant to section 3.12 of the Local Government Act 1995 amend the Extractive Industries Amendment Local Law 2018.
- 2. Authorise the CEO to give Statewide public notice that the Shire intends to modify the Shire of Northam Extractive Industries Amendment Local Law 2018 with the purpose and effect of this local law being as follows:
 - Purpose: The Shire of Northam Extractive Industries Amendment Local Law 2018 makes amendments to the Shire of Northam Extractive Industries Local Law 2008 which provides for the orderly management of such industries.
 - Effect: Inserts additional definitions and deletes some definitions to enhance the operation of the Local Law and clarifies the drafting and operation of some clauses including increases to penalties for prescribed offences.
- 3. Request the CEO complete the local law process inviting public submissions on the proposal as described in s3.12(3) of the Local Government Act 1995.

CARRIED 9/0

The Shire President read aloud the purpose and effect of the proposed amended local law.



Attachment 1

LOCAL GOVERNMENT ACT 1995

SHIRE OF NORTHAM

EXTRACTIVE INDUSTRIES AMENDMENT LOCAL LAW 2018



Local Government Act 1995

SHIRE OF NORTHAM

EXTRACTIVE INDUSTRIES AMENDMENT LOCAL LAW 2018

TABLE OF CONTENTS

Part 1 - Preliminary

- 1.1 Citation
- 1.2 Definitions
- 1.3 Application
- 1.4 Repeal

Part 2 - Licensing Requirements for an Extractive Industry

- 2.1. Extractive Industries Prohibited Without Licence
- 2.2 Applicant To Advertise Proposal
- 2.3 Application For Licence

Part 3 - Determination of Application

- 3.1 Determination Of Application
- 3.2 Payment Of Annual Licence Fee

Part 4 - Transfer, Cancellation and Renewal of Licence

- 4.1 Transfer Of Licence
- 4.2 Cancellation Of Licence
- 4.3 Renewal Of Licence

Part 5 - Secured Sum and Application Thereof

- 5.1Security For Restoration And Reinstatement
- 5.2 Use By The Local Government Of Secured Sum

Part 6 – Limitations, Obligations of the Licensee and Prohibitions

- 6.1 Limits On Excavation Near Boundary
- 6.2 Obligations Of The Licensee
- 6.3 Prohibitions
- 6.4 Blasting

Part 7 - Miscellaneous Provisions

- 7.1 Public Liability
- 7.2 Mines Safety and Inspection Act and Environmental Protection Act
- 7.3 Notice Of Cessation Of Operations
- 7.4 Works To Be Carried Out On Cessation Of Operations

Page | 493



Part 8 - Objections & Appeals

8.1 Objections and Appeals

Part 9 – Modified Penalties

9.1 Prescribed Offence9.2 Modified Penalty9.3 Forms

SCHEDULE 1 Prescribed Offences



LOCAL GOVERNMENT ACT 1995

SHIRE OF NORTHAM

EXTRACTIVE INDUSTRIES AMENDMENT LOCAL LAW 2018

Under the powers conferred by the *Local Government Act 1995* and by all other powers enabling it, the Council of the Shire of Northam resolved on to make the following local law.

Part 1 - Preliminary

1.1 Citation

This local law may be cited as the *Shire of Northam Extractive Industries Amendment Local Law 2018*.

1.2 Definitions

In this local law, unless the context otherwise requires -

"Act" means the Local Government Act 1995;

"carry on an extractive industry" means quarrying and excavating for stone, gravel, sand, and other material;

"CEO" means the Chief Executive Officer of the local government;

"Council" means the Council of the Shire of Northam;

"district" means the district of the Shire of Northam

"excavation" includes quarry;

"extractive industry" means quarrying and excavating for any stone, gravel, sands, clay, limestone, loam or other material;

"infrastructure" means any building, treatment works, screening device, tank or structure;

"land", unless the context otherwise requires, means the land on which the applicant proposes carrying on the extractive industry to which the licence application relates;

"licence" means a licence issued under this local law;

"licensee" means the person named in the licence as the licensee;

"local government" means the Shire of Northam;

"occupier" has the meaning given to it in the Act;

"owner" has the meaning given to it in the Act;

"person" does not include the local government;

"secured sum" means the sum required to be paid or the amount of a bond, guarantee or other security under clause 5.1;

"site" means the land specified by the local government in a licence.

1.3 Application

(1) The provisions of this local law -

- (a) subject to paragraphs (b), (c), (d) and (e);
 - (i) apply and have force and effect throughout the whole of the district; and
 - (ii) apply to every excavation whether commenced prior to or following the coming into operation of this local law;
- (b) do not apply to the extraction of minerals under the Mining Act 1978;
- (c) do not apply to the carrying on of an extractive industry on Crown land;



- (d) do not apply to the carrying on of an extractive industry on land by the owner or occupier of that land for use on that land; and
- (e) do not affect the validity of any licence issued under the local law repealed by clause 1.4 of this local law if that licence is currently in force at the date of gazettal of this local law.

(2) In subclause (1)(d) land includes adjoining lots or locations in the same occupation or ownership of the owner or occupier referred to in subclause (1)(d).

1.4 Repeal

The following local laws are repealed -

- Shire of Northam Extractive Industries Local Law 2004 published in the Government Gazette of 8 February 2005.
- Town of Northam Local Government Model By-laws (Extractive Industries) No 9
 published in the Government Gazette on 12 March 1963 and as amended and
 published in the Government Gazette on 4 August 1965.

Part 2 - Licensing Requirements for an Extractive Industry

2.1.Extractive Industries Prohibited Without Licence

A person must not carry on an extractive industry -

- (a) unless the person is the holder of a valid and current licence; and
- (b) otherwise than in accordance with any terms and conditions set out in, or applying in respect of, the licence.

Penalty \$5000 and a daily penalty not exceeding a fine of \$500 in respect of each day or part of a day during which an offence has continued.

2.2 Deleted

2.3 Application For Licence

(1) Subject to subclause (3), a person seeking the issue of a licence in respect of any land shall apply in the form determined by the local government from time to time and must forward the application duly completed and signed by each of the applicant, the owner of the land and any occupier of the land to the CEO together with –

- (a) 3 copies of a plan of the excavation site to a scale of between 1:500 and 1:2000 showing –
 - the existing and proposed land contours based on the Australian Height Datum and plotted at 1 metre contour intervals;
 - (ii) the land on which the excavation site is to be located;
 - (iii) the external surface dimensions of the land;
 - (iv) the location and depth of the existing and proposed excavation of the land;
 - (v) the location of existing and proposed thoroughfares or other means of vehicle access to and egress from the land and to public thoroughfares in the vicinity of the land;
 - (vi) the location of buildings, treatment plant, tanks and other improvements and developments existing on, approved for or proposed in respect of the land;
 - (vii) the location of existing power lines, telephone cables and any associated poles or pylons, sewers, pipelines, reserves, bridges, railway lines and registered grants of easement or other encumbrances over, on, under or adjacent to or in the vicinity of the land;



- (viii) the location of all existing dams, watercourses, drains or sumps on or adjacent to the land;
- (ix) the location and description of existing and proposed fences, gates and warning signs around the land; and
- the location of the areas proposed to be used for stockpiling excavated material, treated material, overburden and soil storage on the land and elsewhere;
- (b) 3 copies of a works and excavation programme containing -
 - the nature and estimated duration of the proposed excavation for which the licence is applied;
 - the stages and the timing of the stages in which it is proposed to carry out the excavation;
 - details of the methods to be employed in the proposed excavation and a description of any on-site processing works;
 - (iv) details of the depth and extent of the existing and proposed excavation of the site;
 - (v) an estimate of the depth of and description of the nature and quantity of the overburden to be removed;
 - (vi) a description of the methods by which existing vegetation is to be cleared and topsoil and overburden removed or stockpiled;
 - (vii) a description of the means of access to the excavation site and the types of thoroughfares to be constructed;
 - (viii) details of the proposed number and size of trucks entering and leaving the site each day and the route or routes to be taken by those vehicles;
 - (ix) a description of any proposed buildings, water supply, treatment plant, tanks and other improvements;
 - details of drainage conditions applicable to the land and methods by which the excavation site is to be kept drained;
 - (xi) a description of the measures to be taken to minimise sand drift, dust nuisance, erosion, watercourse siltation and dangers to the general public;
 - (xii) a description of the measures to be taken to comply with the Environmental Protection (Noise) Regulations 1997;
 - (xiii) a description of the existing site environment and a report on the anticipated effect that the proposed excavation will have on the environment in the vicinity of the land;
 - (xiv) details of the nature of existing vegetation, shrubs and trees and a description of measures to be taken to minimise the destruction of existing vegetation; and
 - (xv) a description of the measures to be taken in screening the excavation site, or otherwise minimising adverse visual impacts, from nearby thoroughfares or other areas;
- (c) 3 copies of a rehabilitation and decommissioning programme indicating -
 - the objectives of the programme, having due regard to the nature of the surrounding area and the proposed end-use of the excavation site;
 - (ii) whether restoration and reinstatement of the excavation site is to be undertaken progressively or upon completion of excavation operations;
 - (iii) how any face is to be made safe and batters sloped;
 - (iv) the method by which topsoil is to be replaced and revegetated;
 - (v) the numbers and types of trees and shrubs to be planted and other landscaping features to be developed;
 - (vi) how rehabilitated areas are to be maintained; and



- (vii) the programme for the removal of buildings, plant, waste and final site clean up;
- (d) evidence that a datum peg has been established on the land related to a point approved by the local government on the surface of a constructed public thoroughfare or such other land in the vicinity;
- (e) a certificate from a licensed surveyor certifying the correctness of -
 - (i) the plan referred to in paragraph (a); and
 - (ii) the datum peg and related point referred to in paragraph (d);
- (f) Deleted
- (g) copies of all land use planning approvals required under any planning legislation;
- (h) copies of any environmental approval required under any environmental legislation;
- (i) copies of any geotechnical information relating to the excavation site;
- (j) the consent in writing to the application from the owner of the excavation site;
- (k) the licence application fee specified by the local government from time to time; and
- (I) any other information that the local government may reasonably require.

(2) All survey data supplied by an applicant for the purpose of subclause (1) shall comply with Australian Height Datum and Australian Map Grid standards.

(3) Where in relation to a proposed excavation -

- (a) the surface area is not to exceed 2000m²; and
- (b) the extracted material is not to exceed 2000m³;

the local government may exempt a person making application for a licence under subclause (1) from supplying any of the data specified in paragraphs (b), (d), (e) and (i) of subclause (1).

Part 3 - Determination of Application

3.1 Determination Of Application

(1) The local government may refuse to consider an application for a licence that does not comply with the requirements of clause 2.3, and in any event shall refuse an application for a licence where planning approval for an extractive industry use of the land has not first been obtained.

(2) The local government may, in respect of an application for a licence -

- (a) refuse the application; or
- (b) approve the application -
 - (i) over the whole or part of the land in respect of which the application is made; and
 - (ii) on such terms and conditions, if any, as it sees fit.

(3) Where the local government approves an application for a licence, it shall -

- (a) determine the licence period, not exceeding 10 years from the date of issue; and
- (b) approve the issue of a licence in the form determined by the local government from time to time.
- (4) Where the local government approves the issue of a licence, the CEO upon receipt by the local government of -
 - (a) payment of the annual licence fee, or the relevant proportion of the annual licence fee to 30 June, determined by the local government from time to time;
 - (b) payment of the secured sum, if any, imposed under clause 5.1;
 - the documents, if any, executed to the satisfaction of the CEO, under clause 5.1; and



- (d) a copy of the public liability insurance policy required under subclause 7.1(1) shall issue the licence to the applicant.
- (5) Without limiting subclause (2), the local government may impose conditions in respect of the following matters -
 - (a) the orientation of the excavation to reduce visibility from other land;
 - (b) the appropriate siting of access thoroughfares, buildings and plant;
 - (c) the stockpiling of material;
 - (d) the hours during which any excavation work may be carried out;
 - the hours during which any processing plant associated with, or located on, the site may be operated;
 - (f) requiring all crushing and treatment plant to be enclosed within suitable buildings to minimise the emission of noise, dust, vapour and general nuisance to the satisfaction of the local government;
 - (g) the depths below which a person shall not excavate;
 - (h) distances from adjoining land or thoroughfares within which a person must not excavate;
 - (i) the safety of persons employed at or visiting the excavation site;
 - (j) the control of dust and wind-blown material;
 - (k) the planting, care and maintenance of trees, shrubs and other landscaping features during the time in which the extractive industry is carried out in order to effectively screen the area to be excavated and to provide for progressive rehabilitation;
 - (I) the prevention of the spread of dieback, declared plants or other disease;
 - (m) the drainage of the excavation site and the disposal of water;
 - the restoration and reinstatement of the excavation site, the staging of such works, and the minimising of the destruction of vegetation;
 - the provision of retaining walls to prevent subsidence of any portion of the excavation or of land abutting the excavation;
 - (p) requiring the licensee to furnish to the local government a surveyor's certificate each year, prior to the renewal fee being payable, to certify the quantity of material extracted and that material has not been excavated below the final contour levels outlined within the approved excavation programme;
 - (q) requiring the licensee to enter into an agreement with the local government by which it agrees to pay any extraordinary expenses incurred by the local government in repairing damage caused to thoroughfares in the district by heavy or extraordinary traffic conducted by or on behalf of the licensee under the licence;
 - (r) requiring the licensee to enter into an agreement with the local government in respect of any condition or conditions imposed under this local law; and
 - (s) any other matter for properly regulating the carrying on of an extractive industry.

3.2 Payment Of Annual Licence Fee

On or before 30 June in each year, a licensee shall pay to the local government the annual licence fee determined by the local government from time to time.

3.3 Transport of materials

(1) The local government may, from time to time, prescribe by giving written notice to the licensee-

(a) that if the proposed routes are not suitable for the proposed haulage, the local government may determine alternative routes to be taken by the licensee for the transport of materials from the site through the roads in the district:



- (b) the tonnage limits to be transported along a particular route: and
- (c) the times during which materials from the site may be transported through the roads in the district.

(2) The licensee must pay to the local government, as and when required by the local government, the costs or estimated costs, as determined by the local government, of repairs and maintenance to any road that are required as a result of the transport of the materials from the site.

(3) If a road on a route prescribed under the subclause (1) is inadequate for the transport of materials from the site, the local government may require the licensee to pay all or part of the costs or estimated costs, as determined by the local government, of upgrading the road to the standard required by the local government for these purposes.

(4) Each licence is to be taken to be subject to a condition requiring the licensee to comply with this clause.

Part 4 - Transfer, Cancellation and Renewal of Licence

4.1 Transfer Of Licence

(1) An application for the transfer of a licence shall -

- (a) be made in writing;
- (b) be signed by the licensee and the proposed transferee of the licence;
- (c) be accompanied by the current licence;
- (d) be accompanied by the consent in writing to the transfer from the owner of the excavation site;
- (e) include any information that the local government may reasonably require; and
- (f) be forwarded to the CEO together with the fee determined by the local government from time to time.

(2) Upon receipt of any application for the transfer of a licence, the local government may;
 (a) refuse the application; or

(b) approve the application on such terms and conditions, if any, as it sees fit.

(3) Where the local government approves an application for the transfer of a licence, the local government shall transfer the licence by an endorsement on the licence in the form determined by the local government from time to time, signed by the CEO.

(4) Where the local government approves the transfer of a licence it shall not be required to refund any part of the fees paid by the former licensee in respect of the transferred licence.

4.2 Cancellation Of Licence

(1)The local government may cancel a licence where the licensee has -

- (a) been convicted of an offence against -
 - (i) this local law; or
 - (ii) any other law relating to carrying on an extractive industry; or
- (b) transferred or assigned or attempted to transfer or assign the licence without the consent of the local government;
- (c) permitted another person to carry on an extractive industry otherwise than in accordance with the terms and conditions of the licence and of the provisions of this local law;
- (d) failed to pay the annual licence fee under clause 3.2; or
- (e) failed to have a current public liability insurance policy under subclause 7.1(1) or failed to provide a copy of the policy or evidence of its renewal as the case may be, under subclause 7.1(2).
- (2) Where the local government cancels a licence under this clause -
 - (a) the local government shall advise the licensee in writing of the cancellation;



- (b) the cancellation takes effect on and from the day on which the licensee is served with the cancellation advice; and
- (c) the local government shall not be required to refund any part of the fees paid by the licensee in respect of the cancelled licence.

4.3 Renewal Of Licence

(1) A licensee who wishes to renew a licence must apply in writing to the local government at least 45 days before the date of expiry of the licence and shall submit with the application for renewal -

- (a) the fee determined by the local government from time to time;
- (b) a copy of the current licence;
- (c) a plan showing the contours of the excavation carried out to the date of that application;
- (d) details of the works, excavation and rehabilitation stages reached and of any changes or proposed changes with respect to any of the things referred to in subclauses 2.2(1) (b) and (c); and
- any other things referred to in clauses 2.2 and 3.1. (e)

(2) The local government may waive any of the requirements specified in subclause 4.3 (1) (d) or (e).

- (3) If
 - an application to renew a licence is in relation to land in respect of which the (a) current licence was issued less than 12 months prior to the date from which the new licence if granted would apply; and
 - the methods to be employed in the proposed land excavation are identical to (b) those being employed at the date of the application.

then the applicant shall not be obliged, unless otherwise required by the local government to submit details of any of the things referred to in clauses 2.2 and 3.1.

- (4) Upon receipt of an application for the renewal of a licence, the local government may; (a) refuse the application; or

 - (b) approve the application on such terms and conditions, if any, as it sees fit.

Part 5 - Secured Sum and Application Thereof

5.1 Security For Restoration And Reinstatement

(1) For the purpose of ensuring that an excavation site is properly restored or reinstated, the local government may require that -

- (a) as a condition of a licence: or
- (b) before the issue of a licence,

the licensee shall give to the local government a bond, bank guarantee or other security, of a kind and in a form acceptable to the local government, in or for a sum determined by the local government from time to time.

(2)A bond required under subclause (1) is to be paid into a fund established by the local government for the purposes of this clause.

5.2 Use By The Local Government Of Secured Sum

(1) If a licensee fails to carry out or complete the restoration and reinstatement works

- within the time specified in those conditions either -
- (a) within the time specified in those conditions; or



- (b) where no such time has been specified, within 60 days of the completion of the excavation or portion of the excavation specified in the licence conditions, then; subject to the local government giving the licensee 14 days notice of its intention to do so -
- (c) the local government may carry out or cause to be carried out the required restoration and reinstatement work or so much of that work as remains undone; and
- (d) the licensee shall pay to the local government on demand all costs incurred by the local government or which the local government may be required to pay under this clause.

(2) The local government may apply the proceeds of any bond, bank guarantee or other security provided by the licensee under clause 5.1 towards its costs under this clause.(3) The liability of a licensee to pay the local government's costs under this clause is not limited to the amount, if any, secured under clause 5.1.

Part 6 – Limitations, Obligations of the licensee and Prohibitions

6.1 Limits On Excavation Near Boundary

Subject to any licence conditions imposed by the local government, a person shall not, without the written approval of the local government, excavate within –

- (a) 20 metres of the boundary of any land on which the excavation site is located;
- (b) 20 metres of any land affected by a registered grant of easement;
- (c) 40 metres of any thoroughfare; or
- (d) 40 metres of any watercourse.

Penalty \$2,500

6.2 Obligations Of The Licensee

A licensee shall -

- (a) where the local government so requires, securely fence the excavation to a standard determined by the local government and keep the gateways locked when not actually in use in order to prevent unauthorised entry;
- (b) erect and maintain warning signs along each of the boundaries of the area excavated under the licence so that each sign -
 - (i) is not more than 200 metres apart;
 - (ii) is not less than 1.8 metres high and not less than 1 metre wide; and
 - (iii) bears the words "DANGER EXCAVATIONS KEEP OUT";
- (c) except where the local government approves otherwise, drain and keep drained to the local government's satisfaction any excavation to which the licence applies so as to prevent the accumulation of water;
- (d) restore and reinstate the excavation site in accordance with the terms and conditions of the licence, the site plans and the works and excavation programme approved by the local government;
- (e) take all reasonable steps to prevent the emission of dust, noise, vibration and other forms of nuisance from the excavation site; and
- (f) otherwise comply with the conditions imposed by the local government in accordance with clause 3.1.

Penalty \$5,000 for each offence, and if an offence is of a continuing nature, to a daily penalty not exceeding a fine of \$500.00 in respect of each day or part of a day during which the offence has continued.



6.3 Prohibitions

A licensee shall not -

- (a) remove any trees or shrubs within 40 metres (or such lesser distance as may be allowed, in writing, by the local government) of the boundary of any thoroughfare on land in respect of which a licence has been granted, except for the purpose of constructing access thoroughfares, erecting buildings or installing plant for use in connection with the excavation and then only with the express approval of the local government and subject to any conditions which the local government may impose in accordance with clause 3.1;
- (b) store, or permit to be stored, any explosives or explosive devices on the site to which the licence applies other than with the approval of the local government and the Department of Industry and Resources; or
- (c) fill or excavate, other than in accordance with the terms and conditions of the licence, the site plans and the works and excavation programme approved by the local government.

Penalty \$5,000 for each offence, and if an offence is of a continuing nature, to a daily penalty not exceeding a fine of \$500.00 in respect of each day or part of a day during which the offence has continued.

6.4 Blasting

(1) A person shall not carry out or permit to be carried out any blasting in the course of excavating unless –

- the local government has otherwise given approval in respect of blasting generally or in the case of each blast;
- (b) subject to subclause (2), the blasting takes place only between the hours of 8.00am and 5.00pm, or as determined by the local government, on Mondays to Fridays inclusive;
- (c) the blasting is carried out in strict accordance with the AS2187 SAA Explosives Code, the Mines Safety and Inspection Act 1994, the Environmental Protection Act 1986, and all relevant local laws of the local government; and
- (d) in compliance with any other conditions imposed by the local government concerning-
 - (i) the time and duration of blasting;
 - (ii) the purposes for which the blasting may be used; and
 - (iii) such other matters as the local government may reasonably require in the interests of the safety and protection of members of the public and of property within the district.

Penalty \$5,000.00 for each offence, and if the offence is of a continuing nature, to a daily penalty not exceeding a fine of \$500.00 in respect of each day or part of a day during which the offence has continued.

(2) A person shall not carry out or permit to be carried out any blasting on a Saturday, Sunday or Public Holiday except with the prior approval of the local government. Penalty: \$5,000

Part 7 - Miscellaneous Provisions

7.1 Public Liability

(1) A licensee shall have at all times a current public liability insurance policy taken out in the joint names of the licensee and the local government indemnifying the licensee and the local government for a sum of not less than \$10,000,000 in respect of any one claim relating to any of the excavation operations.



(2) The licensee shall provide to the local government a copy of the policy taken out under subclause (1), within 14 days after the issue of that policy and shall provide to the local government evidence of renewal within 14 days of each renewal date.

7.2 Mines Safety and Inspection Act and Environmental Protection Act

(1) In any case where the *Mines Safety and Inspection Act 1994* or the *Environmental Protection Act 1986* applies to any excavation carried on or proposed to be carried on at a site, the licensee in respect of that site shall –

- (a) comply with all applicable provisions of that Act or those Acts; and
- (b) provide to the local government within 14 days full particulars of any inspection or report made under that Act or those Acts.

(2) In this clause, the *Mines Safety and Inspection Act 1994* and the *Environmental Protection Act 1986* include all subsidiary legislation made under those Acts.

7.3 Notice Of Cessation Of Operations

- (1) Where a licensee intends to cease carrying on an extractive industry -
 - (a) temporarily for a period in excess of 12 months; or
 - (b) permanently,

the licensee shall, as well as complying with clause 7.4, give the local government written notice of the cessation not later than 1 week after those operations have ceased.
(2) Where a licensee has given written notice to the local government of the intention to permanently cease carrying on an extractive industry on the site to which the licence applies the licence is deemed to have expired on the date such cessation is so notified.
(3) The temporary or permanent cessation of the carrying on of an extractive industry on a site or the deemed expiration or cancellation of a licence does not entitle the licensee to any refund of any licence fee.

7.4 Works To Be Carried Out On Cessation Of Operations

Where the carrying on of an extractive industry on the site permanently ceases or on the expiration or cancellation of the licence applicable to the site, whichever first occurs, the licensee shall, as well as complying with the provisions of clause 7.3 -

- restore and reinstate the excavated site in accordance with the proposals approved by the local government or in such other manner as the local government may subsequently agree in writing with the licensee;
- ensure that any face permitted to remain upon the excavation site is left safe with all loose materials removed and where the excavation site is -
 - (i) sand, the sides are sloped to a batter of not more than 1:3 (vertical:horizontal); and
 - (ii) limestone or material other than sand, the sides are sloped to a batter which, in the opinion of the local government, would enable the site to be left in a stable condition;
- ensure that the agreed floor level of the excavation is graded to an even surface or is otherwise in accordance with the rehabilitation and decommissioning programme approved by the local government;
- ensure that all stockpiles or dumps of stone, sand or other materials are left so that no portion of that material can escape onto land not owned or occupied by the licensee nor into any stream, watercourse or drain that is not wholly situated within the land owned or occupied by the licensee;
- e) erect retaining walls where necessary to prevent subsidence of land in the vicinity of any excavation;
- f) remove from the site all buildings, plant and equipment erected, installed or used for or in relation to the carrying on of an extractive industry on the site and



fill all holes remaining after such removal to the level of the surrounding ground and compact such filled holes sufficiently to prevent settling; and

g) break up, scarify, cover with topsoil and plant with grass, trees and shrubs all parts of the site where buildings, plant and equipment were erected or installed and all areas which were used for stockpiling unless otherwise specified under this local law.

Penalty \$5,000 for each offence, and if the offence is of a continuing nature, to a daily penalty not exceeding a fine of \$500.00 in respect of each day or part of a day during which the offence has continued.

Part 8 - Objections & Appeals

8.1 Objections and Appeals

When the local government makes a decision as to whether it will -

- a) grant a person a licence under this local law; or
- b) renew, vary, or cancel a licence that a person has under this local law,

the provisions of Division 1 of Part 9 of the Act and regulation 33 of the *Local Government* (*Functions and General*) *Regulations* 1996 shall apply to that decision.

Part 9 – Modified Penalties

An offence against a clause specified in the Schedule is a prescribed offence for the purposes of section 9.16(1) of the Act.

9.2 Modified Penalty

9.1 Prescribed Offence

The amount of the modified penalty for a prescribed offence is that specified adjacent to the clause in the Schedule.

9.3 Forms

For the purposes of this local law -

- (a) the form of the infringement notice given under section 9.16 of the Act is that of Form 2 in Schedule 1 of the Local Government (Functions and General) Regulations 1996; and
- (b) the form of the notice sent under section 9.20 of the Act withdrawing an infringement notice is that of Form 3 in Schedule 1 of the *Local Government* (*Functions and General*) *Regulations 1996*.

SCHEDULE 1 Shire of Northam EXTRACTIVE INDUSTRIES LOCAL LAW 2008 PRESCRIBED OFFENCES

| CLAUSE | DESCRIPTION | MODIFIED PENALTY \$ |
|--------|-----------------------------------------------------------------------------------|---------------------------|
| 2.1 | Excavate without a valid and current licence | 500 |
| | Carry on extractive industry without licence or in breach of terms and conditions | |
| 6.1 | Excavate near boundary | 250 |



| 6.2(a) | Gateways not kept locked where required | 500 |
|-----------|------------------------------------------------------------------|-----|
| 6.2(b) | Warning signs not erected or maintained as required | 500 |
| 6.2(c) | Excavation not drained as required | 500 |
| 6.3(a) | Remove trees or shrubs near boundary without approval | 500 |
| 6.3(b) | Store without required approval explosives or explosive devices | 500 |
| 6.3(c) | Fill or excavate in breach of licence | 500 |
| 6.4(1)(a) | Blasting without approval of the local government | 500 |
| 6.4(1)(b) | Blasting outside times authorised | 500 |
| 6.4(1)(d) | Blasting in breach of conditions imposed by the local government | 500 |
| 6.4(2) | Blasting without approval on Saturday, Sunday or public holiday | 500 |

Dated:

The Common Seal of the Shire of Northam was affixed by authority of a resolution of the Council in the presence of:

CR CHRISTOPHER R ANTONIO, Shire President

JASON WHITEAKER Chief Executive Officer



12.5 COMMUNITY SERVICES

Nil.

13. MATTERS BEHIND CLOSED DOORS

RECOMMENDATION / COUNCIL DECISION

Minute No: C.3312

Moved: Cr Menschelyi Seconded: Cr Della

That Council meet behind closed doors to consider the following agenda items in accordance with section 12.5 of the Shire of Northam Standing Orders Local Law 2008 and Section 5.23 (2) (c) of the Local Government Act 1995:

- 13.1 Proposed Purchase of Lot 1 Great Eastern Highway, Northam; and
- An urgent matter presented as item 13.2 Potential Disposal of Land / Commonwealth Regional Growth Funds.

CARRIED 9/0

The Gallery departed the Council Chambers at 6:40pm.

13.1 PROPOSED PURCHASE OF LOT 1 GREAT EASTERN HIGHWAY, NORTHAM

RECOMMENDATION / COUNCIL DECISION

Minute No: C.3313

Moved: Cr Ryan Seconded: Cr Little

That Council:

- 1. Authorise the Chief Executive Officer to negotiate the purchase of the land up to a maximum purchase price of \$220,000;
- 2. Authorise settlement to occur post 1st August 2018; and
- 3. Withhold the decision from public record until negotiations have finalised.

CARRIED 9/0 BY ABSOLUTE MAJORITY



13.2 POTENTIAL DISPOSAL OF LAND / COMMONWEALTH REGIONAL GROWTH FUNDS

RECOMMENDATION / COUNCIL DECISION

Minute No: C.3314

Moved: Cr Ryan Seconded: Cr Mencshelyi

That Council:

- 1. Authorise the Chief Executive Officer to;
 - a. Obtain an independent valuation on Lot 881 Yilgarn Avenue, Malabaine;
 - b. Based on the valuation, enter into negotiations for the disposal of Lot 881 Yilgarn Avenue, Malabaine by private treaty, with a development condition associated with it to ensure development commences within eighteen months of disposal; and
 - c. Subject to agreement from Procon Development, proceed with the preparation and submission of an application for grant funding to the Federal Regional Growth Fund, focusing on the delivery of projects identified within the Councils Strategic Community Plan and Long Term Financial Plan (to 2021), with Councils commitment to not exceed \$2.6m plus the valuation of Lot 881 Yilgarn Avenue, Malabaine.
- 2. Requires the Chief Executive Officer to provide a further report to Council on the outcomes of negotiations, prior to final terms being accepted;
- 3. Requires the Chief Executive Officer to develop, and present to Full Council, a business plan for the proposed disposal in the event it exceeds the legislative thresholds that constitute a major trading undertaking or major land transaction; and
- 4. Withhold the decision from public record until negotiations have finalised.

CARRIED 6/3

RECOMMENDATION / COUNCIL DECISION

Minute No: C.3315

Moved: Cr Mencshelyi Seconded: Cr Proud

That Council move out from behind closed doors

CARRIED 9/0



The Gallery returned to the Council Chambers at 7:10pm.

The Shire President advised that Council resolved to withhold the decisions from public record until negotiations had finalised and therefore did not advise the Gallery of the decisions made behind closed doors.

14. MOTIONS OF WHICH PREVIOUS NOTICE HAS BEEN GIVEN

Nil.

15. URGENT BUSINESS APPROVED BY PERSON PRESIDING OR BY DECISION

Urgent business was dealt with at agenda item 13.2.

16. DECLARATION OF CLOSURE

There being no further business, the Shire President, Cr Chris Antonio declared the meeting closed at 7:12pm.

"I certify that the Minutes of the Ordinary Meeting of Council held on Wednesday, 21st March 2018 have been confirmed as a true and correct record."

_____ President

____ Date

The Shire President thanked the Council, staff and gallery for attending the meeting.